

Form No. 10-301a (Rev. 10-74)

#### UNITED STATES DEPARTMENT OF THE INTERIOR NATIONAL PARK SERVICE

## NATIONAL REGISTER OF HISTORIC PLACES PROPERTY PHOTOGRAPH FORM

FOR NP	s use (	DNLY			
		<b>bR</b> 1	1975		
RECEIV	ED <sup>MI</sup>	- N			
	NTERED	MAY	2 2	7.5	

VICIV

ARCHIVES

0

SEE INSTRUCTIONS IN HOW TO COMPLETE NATIONAL REGISTER FORMS TYPE ALL ENTRIES ENCLOSE WITH PHOTOGRAPH NAME

HI	ST	0	RI	С

Old Slave Mart


024

AND/OR COMMON

Ryan's Mart, The Mart, Slave Mart

## 2 LOCATION

1	CITY, TOWN SCharleston	COUNTY Charleston	state South Carolina	
3	PHOTO REFERENCE			
	PHOTO CREDIT Elias Bull	DATE OF PHOTO	973	
	NEGATIVE FILED AT private files of photographer			-
4	IDENTIFICATION			
	DESCRIBE VIEW, DIRECTION, ETC. IF DISTRICT, GIVE BUILDING NAME & STREET Front of building facing north.		РНОТО NO.	



24-2

Form No. 10-301a (Rev. 10-74)

#### UNITED STATES DEPARTMENT OF THE INTERIOR NATIONAL PARK SERVICE


## NATIONAL REGISTER OF HISTORIC PLACES PROPERTY PHOTOGRAPH FORM

FOR NPS USE	ONIY		
	100	1075	
RECEIVED	(interaction)	1010	
DATE ENTERE	MAY 8	1075	
DATE ENTERE	3	A	

#### SEE INSTRUCTIONS IN HOW TO COMPLETE NATIONAL REGISTER FORMS TYPE ALL ENTRIES ENCLOSE WITH PHOTOGRAPH

1	NAME							
	HISTORIC	01d Slave Mart	:	•				
	AND/OR COMMON	Ryan's Mart, T	he Mart, Sla	ve Mart			s.	
2	LOCATIC	N						
	CITY, TOWN	Charleston	VICINITY (	DF	county Charleston		state South Caroli	na
ັ3ູ	PHOTO CREDIT	EFERENCE William H. Bra South Carolin		of Arch		рното 19 огу	975	
4	IDENTIFI DESCRIBE VIEW, D	CATION	T, GIVE BUILDING NA	ME & STREET			ΡΗΟΤΟ ΝΟ.	4
	#27	Facing north. 54	Old Slave M	art and	adjacent bui	lding,	German Fire	Company.

PROPERTY OF THE NATIONAL



Form No. 10-301a (Rev. 10-74)

#### UNITED STATES DEPARTMENT OF THE INTERIOR NATIONAL PARK SERVICE

## NATIONAL REGISTER OF HISTORIC PLACES PROPERTY PHOTOGRAPH FORM

	Drossessing
	FOR NPS USE ONLY
	RECEIVED APR 1 1975
٠	RECEIVED APR 1 1975
	DATE ENTERED MAY 2 1975
	And and a second s

### SEE INSTRUCTIONS IN HOW TO COMPLETE NATIONAL REGISTER FORMS TYPE ALL ENTRIES ENCLOSE WITH PHOTOGRAPH


1 NAME		
HISTORIC Old Slave Mart		
AND/OR COMMON Ryan's Mart, The mart, Slave Mart	·	, 
2 LOCATION		
CITY, TOWNVICINITY OFVICINITY OF	COUNTY Charleston	<sub>state</sub> South Carolina
PHOTO REFERENCE		
PHOTO CREDIT William H. Brabham	DATE OF PHOTO <b>1975</b>	
NEGATIVE FILED AT S.C. Department of Archives & History		
IDENTIFICATION		
describe view, direction, etc. if district. give building name & street Rear of building facing south		РНОТО NO. 2
#384		

# PROPERTY OF THE NATIONAL REGISTER



UNITED STATES DEPARTMENT OF THE INTERIOR NATIONAL PARK SERVICE

## NATIONAL REGISTER OF HISTORIC PLACES PROPERTY PHOTOGRAPH FORM



#### SEE INSTRUCTIONS IN HOW TO COMPLETE NATIONAL REGISTER FORMS TYPE ALL ENTRIES ENCLOSE WITH PHOTOGRAPH

1 NAME		
HISTORIC Old Slave Mart		
AND/OR COMMON Ryan's Mart, The Mart, Slave M	lart	
2 LOCATION		
city, townvicinity c	of county Charleston	state South Carolina
3 PHOTO REFERENCE PHOTO CREDIT William H. Brabham NEGATIVE FILED AT S.C. Department of Archive	DATE OF PHO es & History	ro 1975
4 <b>IDENTIFICATION</b> DESCRIBE VIEW, DIRECTION, ETC. IF DISTRICT, GIVE BUILDING NA Interior of building (upstairs)	AME & STREET	рното по. З
#4 84		
	¥	

PROPERTY OF THE NATIONAL REGISTER