# NATIONAL REGISTER OF HISTORIC PLACES REGISTRATION FORM

This form is for use in nominating or requesting determinations of eligibility for See instructions in "Guidelines for Completing National Register Forms" (National A indi each item by marking "x" in the appropriate box or by entering the requested informatio to the property being documented, enter "N/A" for "not applicable." For functions, sty significance, enter only the categories and subcategories listed in the instructions. Цf continuation sheets (Form 10-900a). Type all entries. 1. Name of Property 1995 historic name Macon Historic District (revised INTERAGENCY RESOURCES DIVISION other names/site number n/a NATIONAL PARK SERVICE NATIONAL REGISTER BRANCH

#### 2. Location

street & number Roughly bounded by Walnut, Broadway, Oglethorpe, Central of Georgia Railroad, Edgewood, Interstate 75, and Madison Avenue. (n/a) vicinity of

city, town Macon code GA 021 Bibb county state Georgia code GA zip code 31201

(n/a) not for publication

Classification 3.

# Revised National Register nomination form:

This National Register nomination form revises the original Macon Historic District National Register nomination form (the Macon Historic District was listed in the National Register on December 31, The purpose of this revised nomination form is: 1974).

to enlarge the boundaries of the Macon Historic District to include previously unrecognized historic properties which relate to the historic district (note: no previously listed property is being excluded from the revised historic district, and the original district boundaries are nowhere being reduced; the original boundaries of the Macon National Register Historic District are "grandfathered" by the National Historic Preservation Act Amendments of 1980);

to expand the period of significance of the Macon Historic District to include the previously undocumented period from 1924 to 1942;

to add new areas of significance to the district nomination, reflecting recent research and evaluation;

to provide an accurate, up-to-date count of the number of contributing and noncontributing resources in the district;

to provide accurate and up-to-date figures for the acreage of the district.

OMB No. 1024-0018

National Register of Historic Places Continuation Sheet

Section 3

# Information for "National Register Information System" only

# **Boundary Increase**

This revised Macon Historic District National Register nomination form expands the boundaries of the original Macon Historic District in several areas:

#### Central Business District area expansion:

This area is located south/southwest of the historic central business district and consists of all or portions of approximately nine city blocks, adjoining the original historic district along Poplar Street, and bounded approximately by Broadway, Oak Street, Pine Street, Second Street Lane, and Plum Street. Also added is a small parcel of land on First Street behind City Hall. (Precise boundaries are drawn to scale on the attached historic district map.)

The area consists of commercial development which extended southwest from the original central business district in the late 19th and early 20th centuries, expanding the commercial area from Poplar Street roughly to Arch Street and out along Broadway. During the 1920s to 1940s, this area became the center of the retail automobile business in Macon. Many of the existing historic buildings here were constructed as retail showrooms, service garages, and other support facilities related to retail auto sales and service. Development in this expanded area is not as dense as in the original central business district. Both attached and freestanding commercial buildings are located here. Most of these buildings are smaller and simpler in design than those in the original commercial area. One- to four-story brick buildings from the late 19th and early 20th centuries have commercial storefronts, upper rows of windows, and brick corbeled cornices (photo #17, 21). Early 20th-century buildings associated with the retail auto business are generally designed in the architectural styles of the period that evoked a more "modern" and streamlined image such as Stripped Classical (photo #18, 22) and Art Deco (photo #16). These brick buildings have large areas of windows and garage-type entrances on their front facades that identify them as auto-related buildings. Several historic gas stations are located in this area as well (photo #19) and were designed in the revival styles popular in the 1920s and 1930s. Also in this area are warehouse-type buildings, particularly in the blocks on the southeastern side of Broadway. These warehouse buildings are generally long, rectangular, oneto two-story brick buildings that were used to store industrial products to be shipped by rail. The commercial and warehouse

National Register of Historic Places Continuation Sheet

Section 3

buildings southeast of Broadway are also included in the Macon Railroad Industrial District (listed in the National Register). They are included in this district as well because of their developmental relationship to the adjacent historic commercial area. A unique building in this expanded area is the Coca-Cola Bottling Company building at the corner of Oak Street and Broadway, the southeasternmost end of the district (photo #20). This two-story, brick, warehouse-type building has Art Deco stylistic details that feature Coca-Cola-related motifs.

This area is essentially an extension of the previously listed historic central business district portion of the Macon Historic District. As such, it shows how commercial development grew in downtown Macon during the early 20th century. It contains a majority of early 20th-century commercial buildings, in contrast to the older portion of the business district which contains more 19th-century commercial buildings; some of these 20th-century buildings introduced new architectural styles (such as Art Deco) and methods of construction (such as reinforced concrete), while others continued commercial architectural traditions.

This area of the expanded historic district contains approximately 37 acres. Of these 37 acres, approximately 10 acres are also included in the previously listed Macon Railroad Industrial District (1987) which is overlapped by a small portion of the revised Macon Historic District; thus 27 acres in this area of the expanded Macon Historic District are "newly added" to the National Register.

This area includes 41 contributing buildings and 15 noncontributing buildings. 12 of these contributing buildings (and 3 noncontributing buildings) were previously listed in the Macon Railroad Industrial District (1987) which is overlapped by a portion of the revised Macon Historic District in this area. Thus the number of "newly listed" resources in this area of the expanded Macon Historic District is 29 contributing buildings and 12 noncontributing buildings.

Applicable National Register criteria are (A) and (C).

Areas of significance are architecture, commerce, community planning and development, and transportation.

The level of significance, like that of the entire revised district, is state.

The period of significance, like that of the entire revised district, is 1823-1942.

National Register of Historic Places Continuation Sheet

Section 3

Historic and current functions include COMMERCE/business; professional; financial institution; specialty store; department store; warehouse; and TRANSPORTATION/rail-related; road-related.

Property ownership in this area is private.

Supporting documentation for the applicable criteria, areas of significance, level of significance, period of significance is contained in the following Sections 7 and 8 of this nomination form.

# Mercer University-Tattnall Square (Huguenin Heights) Residential Neighborhood area expansion:

This area is located between Mercer University-Tattnall Square and Interstate 75, along the west-southwest boundary of the original historic district, and consists of all or portions of approximately 15 city blocks, adjoining the original historic district along Adams Street, and bounded approximately by Winship Street, Carling Street, Linden Avenue, Johnson Avenue, and Chestnut Street. (Precise boundaries are drawn to scale on the attached historic district map.)

Residential development began in this area after the 1871 establishment of Mercer University in Macon and continued into the 1910s and 1920s. Houses in the area range from fairly modest (photo #72) to larger, more stylistic (photo #98). The largest houses in the area are those closest to Tattnall Square (photo #91), while the more modest houses are in the area bisected by the railroad and south of the Mercer campus (photo #104). The majority of houses were constructed during the 1880s and 1890s in the Italianate, Queen Anne, and Folk Victorian architectural styles. Early 20th-century styles are also present and include Colonial Revival and Craftsman. The terrain in the area is much flatter than that found in the adjacent neighborhoods, and the grid pattern of streets is more regular. The historic Central of Georgia Railroad skirts the area to the east; Interstate 75 forms the western boundary of the historic district. The area between Tattnall Square and Interstate 75 was part of a neighborhood once known as Huguenin Heights. It was a white middle-class neighborhood that developed from the 1880s into the 1910s. The neighborhood was divided by the construction of Interstate 75. Landscaping in this area continues the New South landscaping trends of the adjacent residential neighborhoods. The residential yards consist of grassed lawns planted with trees and shrubs that blend together along the street. Some retaining walls, steps, and terraced slopes are present, though not as many as in the adjacent neighborhoods due to the flatter terrain (photo #72, 102). Street trees line some streets (photo #105). Granite curbs still exist along most streets. Also included in

National Register of Historic Places Continuation Sheet

Section 3

this area are five historic buildings associated with Mercer University--two gymnasia and three dormitories. These are brick masonry structures with modest Academic Gothic and Neoclassical Revivial details built during the early 20th century as the Mercer campus expanded toward the southwest.

This area is an extension of the previously listed residential neighborhood around Tattnall Square and Mercer University, and of the previously listed portion of the Mercer University campus. Its architecture, landscaping, and development plan, its period of development, and its degree of integrity all are similar to the surrounding residential development in the district. (Indeed, it is not at all clear why this area was not included in the original Macon National Register Historic District.)

This area of the expanded historic district contains approximately 59 acres, all "newly added" to the National Register.

It includes 149 contributing buildings and 26 noncontributing buildings, all "newly added" to the National Register.

Applicable National Register criteria are (A) and (C).

Areas of significance are architecture, community planning and development, and landscape architecture, and education.

The level of significance, like that of the entire revised district, is state.

The period of significance, like that of the entire revised district, is 1823-1942.

Historic and current functions include DOMESTIC/single dwelling, and EDUCATION/college.

Property ownership in this area is private.

Supporting documentation for the applicable criteria, areas of significance, level of significance, period of significance is contained in the following Sections 7 and 8 of this nomination form.

### Orange Street extension

This small area is located along Orange Street northeast of Walnut Street at the northernmost point of the Macon Historic District. NPS Form 10-900-a

United States Department of the Interior National Park Service

National Register of Historic Places Continuation Sheet

Section 3

It contains several historic houses dating from the late 19th and early 20th centuries. These houses are virtually identical to those in the adjacent portions of the original Macon Historic District. Apparently they were excluded from the original district only because the original boundary line was drawn so closely along Walnut Street.

This area of the expanded historic district contains approximately 1 acre, "newly added" to the National Register.

It includes 5 contributing buildings and 1 noncontributing building, all "newly added" to the National Register.

Applicable National Register criteria are (A) and (C).

Areas of significance are architecture, community planning and development, and landscape architecture.

The level of significance, like that of the entire revised district, is state.

The period of significance, like that of the entire revised district, is 1823-1942.

Historic and current functions are DOMESTIC/single dwelling.

Property ownership in this area is private.

Supporting documentation for the applicable criteria, areas of significance, level of significance, period of significance is contained in the following Sections 7 and 8 of this nomination form.

#### Spring Street-Pine Street area

This small area is located on either side of Pine Street just south of Spring Street between Macon's central business district and Tattnall Square-Mercer University.

It contains a turn-of-the-century brick church (photo #39, right) and an early 20th century brick hospital. (It is unclear why these two community landmark buildings were excluded from the original Macon Historic District.)

This area of the expanded historic district contains approximately 2 acres, "newly added" to the National Register.

It includes 2 contributing buildings and 2 noncontributing buildings, all "newly added" to the National Register.

6

National Register of Historic Places Continuation Sheet

Section 3

Applicable National Register criteria are (A) and (C).

Areas of significance are architecture, community planning and development, and landscape architecture.

The level of significance, like that of the entire revised district, is state.

The period of significance, like that of the entire revised district, is 1823-1942.

Historic and current functions are RELIGION/religious facility and HEALTH CARE/hospital.

Property ownership in this area is private.

Supporting documentation for the applicable criteria, areas of significance, level of significance, period of significance is contained in the following Sections 7 and 8 of this nomination form.

# Cotton Avenue

This area is located on the south side of Cotton Avenue between Plum Street and the alley between Plum and Poplar Streets.

It contains five historic commercial buildings and one vacant lot (photo #37). These buildings are 1-2 story brick commercial storefront structures dating from the late 19th and early 20th centuries. They are similar in size, design, material, date, and historic function to buildings on the other side of Cotton Avenue which were included in the original Macon Historic District.

This area of the expanded historic district contains approximately 2 acres, "newly added" to the National Register.

It includes 5 contributing buildings, all "newly added" to the National Register.

Applicable National Register criteria are (A) and (C).

Areas of significance are architecture, community planning and development, and landscape architecture, and commerce.

The level of significance, like that of the entire revised district, is state.

The period of significance, like that of the entire revised district, is 1823-1942.

National Register of Historic Places Continuation Sheet

Section 3

Historic and current functions are COMMERCE/specialty store, and COMMERCE/business.

Property ownership in this area is private.

Supporting documentation for the applicable criteria, areas of significance, level of significance, period of significance is contained in the following Sections 7 and 8 of this nomination form.

# Additional Documentation

This revised Macon Historic District National Register nomination form provides additional documentation about the entire historic district. It expands the period of significance and adds areas of significance. It also provides a more accurate estimate of the number of contributing and noncontributing resources in the original Macon Historic District, and it clarifies how the district is overlapped by three other National Register districts in Macon.

#### Period of Significance

The expanded period of significance for the revised Macon Historic District is **1823-1942**. 1823 is the date of the original town plan from which Macon developed and which is still evident in the street and lot layout throughout much of the historic district. 1942 was the 50-year cut-off (based on continuous development and use) when the additional documentation for the district was compiled. Supporting information for this period of significance is provided in the following Sections 7 and 8.

# Areas of Significance

When the Macon Historic District was originally listed in the National Register, the areas of significance included architecture and education. Based on recent research and field survey, new areas of significance for the expanded district include commerce, community planning and development, politics/government, landscape architecture, and transportation. Supporting information for these areas of significance is provided in the following Section 8.

National Register of Historic Places Continuation Sheet

Section 3

# Contributing/Noncontributing Resources--Original Historic District ("previously listed" historic resources)

NOTE: The report of contributing/noncontributing resources for the original Macon Historic District National Register nomination is faulty because no guidelines for counting resources were in effect at the time the district was nominated and no count was required as part of the nomination process.

Following is a best estimate of the number of contributing and noncontributing resources in the Macon Historic District at the time it was listed (these should be considered as <u>"previously listed"</u> resources for this revised nomination):

Contributing buildings = Contributing structures = Contributing objects =	1047 2 1
Total "previously listed" contributing resources =	1050
Noncontributing buildings =	236
Total "previously listed" noncontributing resources =	236

Thirty-four properties within the original historic district were individually listed in the National Register when the original Macon Historic District was listed in the National Register in 1974 (these properties are also included in the "contributing" resources count, above). Following is a list of those properties:

Anderson, Judge Clifford, House Anderson, Captain R. J., House Baber, Ambrose, House Burke, Thomas C., House Cannonball House Christ Episcopal Church Cowles House Dasher-Stevens House Domingos House Emerson-Holmes Building First Presbyterian Church Goodall House Grand Opera House Green-Poe House Hatcher-Groover-Schwartz House Holt-Peeler-Snow House Johnston-Hay House Lanier, Sidney, Cottage

NPS Form 10-900-a

United States Department of the Interior National Park Service

National Register of Historic Places Continuation Sheet

Section 3

Lassiter House Lee, W. G., Alumni House Mercer University Administration Building Militia Headquarters Building Monroe Street Apartments Municipal Auditorium Munroe-Dunlap-Snow House Old Macon Library Old U.S. Post Office and Federal Building Raines-Carmichael House Randolph-Whittle House Rogers, Rock House Slate House Solomon-Curd House St. Joseph's Catholic Church Willingham-Hill-O'Neal Cottage

# Contributing/Noncontributing Resources--Revised Historic District

Following is a report of the <u>total number</u> of contributing and noncontributing resources in the <u>revised</u> Macon Historic District:

Contributing buildings = Contributing structures = Contributing objects =	1209 5 5
Total contributing resources =	1219
Noncontribuing buildings =	280
Total noncontributing resources =	280

# "Newly Added" Historic Resources

Following is a report of the contributing and noncontributing resources <u>newly added</u> to the Macon Historic District as a result of this revised nomination (these numbers were determined by subtracting the "previously listed" resources, above, from the "total number" of resources in the revised historic district, above):

"Newly added" contributing buildings = "Newly added" contributing structures = "Newly added" contributing objects =	150 3 4
Total number of "newly added" contributing resources =	157
"Newly added" noncontributing buildings =	41

National Register of Historic Places Continuation Sheet

Section 3

#### Acreage

The original Macon Historic District contained 587 acres.

NOTE: The original National Register nomination form reported 420 acres which was not correct.

The <u>revised</u> (expanded) Macon Historic District contains 688 acres.

A portion of the revised (expanded) Macon Historic District overlaps 10 acres of the previously listed Macon Railroad Industrial District. Therefore, 91 acres are <u>"newly added"</u> to the National Register through this revised district nomination.

# Overlap with the Tindall Heights National Register Historic District

The original Macon Historic District, listed in 1974, was overlapped by a small portion of the Tindall Heights National Register Historic District, listed in 1993 (<u>after</u> the original Macon Historic District was listed). These overlapped properties--late 19th and early 20th century historic houses, for the most part--still contribute to the character and significance of the Macon Historic District, as originally listed, and they cannot be removed from this district because its boundaries are "grandfathered" by the National Historic Preservation Act Amendments of 1980. They are counted in the current estimate of contributing/noncontributing resources in the original Macon Historic District, above.

### Overlap with the Pleasant Hill Historic District

The original Macon Historic District, listed in 1974, was overlapped by a very small portion of the Pleasant Hill National Register Historic District, listed in 1986 (<u>after</u> the original Macon Historic District was listed). These overlapped properties--small historic houses for the most part--still contribute to the character and significance of the Macon Historic District, as originally listed, and they cannot be removed from this district because its boundaries are "grandfathered" by the National Historic Preservation Act Amendments of 1980. They are counted in the current estimate of contributing/noncontributing resources in the original Macon Historic District, above.

National Register of Historic Places Continuation Sheet

Section 3

#### Overlap with the Macon Railroad and Industrial District

The original Macon Historic District, listed in 1974, was overlapped by a very small portion of the Macon Railroad and Industrial District, listed in 1987 (after the original Macon Historic District was listed). These overlapped properties-commercial and warehouse structures--still contribute to the character and significance of the Macon Historic District, as originally listed, and they cannot be removed from this district because its boundaries are "grandfathered" by the National Historic Preservation Act Amendments of 1980. They are counted in the current estimate of contributing/noncontributing resources in the original Macon Historic District, above.

A small area of the <u>newly expanded</u> Macon Historic District overlaps a small portion of the previously listed Macon Railroad Industrial district. This acreage (10 acres) and these properties (12 contributing, 3 noncontributing) are included in the "previously listed" totals above and are not "double-counted" in the figures for the "newly listed" resources and acreage in the revised Macon Historic District.

# 4. State/Federal Agency Certification

As the designated authority under the National Historic Preservation Act of 1966, as amended, I hereby certify that this nomination meets the documentation standards for registering properties in the National Register of Historic Places and meets the procedural and professional requirements set forth in 36 CFR Part 60. In my opinion, the property meets the National Register criteria. () See continuation sheet.

Signatur

Mark R. Edwards State Historic Preservation Officer, Georgia Department of Natural Resources

6/22/95

In my opinion, the property () meets () does not meet the National Register criteria. () See continuation sheet.

Signature of commenting or other official

State or Federal agency or bureau

# 5. National Park Service Certification

I, hereby, certify that this property is:

( ) entered in the National Register

() determined eligible for the National Register

( ) determined not eligible for the National Register

( ) removed from the National Register

() other, explain:

( ) see continuation sheet

Entered in C iante. Burn. 0

Date

Signature, Keeper of the National Register

Date

# 6. Function or Use

# Historic Functions (revised district):

DOMESTIC/single dwelling; multiple dwelling; hotel COMMERCE/business; professional; financial institution; specialty store; department store; warehouse SOCIAL/meeting hall GOVERNMENT/city hall; government office; post office; courthouse; fire station EDUCATION/school; college; education-related RELIGION/religious facility RECREATION AND CULTURE/theater; auditorium; monument/marker LANDSCAPE/park TRANSPORTATION/rail-related; road-related

# Current Functions (revised district):

DOMESTIC/single dwelling; multiple dwelling COMMERCE/business; professional; financial institution; specialty store; department store; restaurant; warehouse SOCIAL/meeting hall GOVERNMENT/city hall; government office; courthouse; fire station EDUCATION/school; college; education-related RELIGION/religious facility RECREATION AND CULTURE/theater; auditorium; monument/marker LANDSCAPE/park

# 7. Description

#### Architectural Classification (revised district):

Other: Folk Victorian Queen Anne Italianate Bungalow/Craftsman Classical Revival Colonial Revival Greek Revival Commercial Style Tudor Revival Italian Renaissance Late Gothic Revival Romanesque Skyscraper Moderne Art Deco Gothic Beaux Arts

### Materials (revised district):

foundation brick, stone
walls weatherboard, brick, stone, stucco
roof asphalt, slate, terra cotta, metal
other wood, cast iron, metal, brick, stone

National Register of Historic Places Continuation Sheet

Section 7

# Description of present and historic physical appearance (revised district):

The Macon Historic District consists of the city's intact historic central business district, some of the city's earliest and largest residential areas, and the historic Mercer University campus. Most of the district developed from the city's original 1823 town plan, and the original grid pattern remains largely intact. The central business district contains blocks of attached commercial buildings as well as a number of prominent governmental buildings. The residential areas consist of a wide range of housing from large, very stylistic houses for the upper class, to more modest middle-class housing, apartment buildings, and smaller worker housing. A large number of institutional buildings are located within the district, including educational buildings on the Mercer University campus and neighborhood schools as well as religious buildings found throughout both the downtown commercial and residential areas. Extensive landscaping exists in residential neighborhoods, in street medians along downtown streets, and in several parks.

#### Downtown Commercial Area

The easternmost section of the historic district is the city's historic central business district. This historic commercial area consists of an approximately 20-block area that includes the original downtown laid out in 1823 at the city's founding as well as expanded commercial areas to the southwest and northwest that developed from the late 19th to the early 20th century. The commercial area is located on a relatively low and flat plain adjacent to the Ocmulgee River to the northeast and a lower flood plain to the southeast.

The original commercial section is in an area bounded by First, Walnut, Fifth, and Poplar Streets that still retains the city's original grid pattern of streets from 1823. This area is densely developed and is generally characterized by blocks of attached commercial buildings separated by broad avenues, several of which have landscaped medians. A number of prominent, freestanding "landmark" buildings are also part of this commercial area.

The majority of buildings in the original commercial area are attached, masonry commercial buildings that generally range from one to five stories in height and line the streets to form commercial blocks. Most of these buildings are constructed of brick with brick facades. Several buildings are faced with other materials such as stone or stucco. Typical of historic downtown commercial buildings, these buildings have commercial facades that relate to their internal business functions. Their first floors have transparent commercial storefronts with large display windows and entrances that identify where the buildings' main commercial activity took place. Upper NPS Form 10-900-a

United States Department of the Interior National Park Service

National Register of Historic Places Continuation Sheet

Section 7

floors contain rows of windows that light separate floors used for office and storage space. The building exteriors are ornamented with a variety of details that emphasize their commercial facades. These details include storefront supports and piers of cast iron, brick, and stone; window sills and hoods of brick, stone, and pressed metal; and storefront and building cornices of elaborately detailed pressed metal, corbeled brick, molded terra cotta, and cast concrete.

Several historic tall commercial buildings are found in the area, typical of a medium-sized Georgia city such as Macon. These buildings are part of the late-19th- and early 20th-century movement to push commercial buildings upwards by means of new structural innovations. Examples include the twelve-story Bankers Insurance Building constructed in 1941 at the intersection of First and Cherry Streets and Cotton Avenue (photo #29 on right), a ten-story building on Mulberry between Second and Third Streets (photo #10 on left), and a nine-story former hotel building at the corner of Third and Cherry Streets (photo #1, 2).

These historic commercial buildings were constructed from the mid-19th to the mid-20th century and represent the variety of stylistic influences that characterized commercial buildings during this period. These include Italianate, Romanesque Revival, Folk Victorian, Queen Anne, Neoclassical Revival, Italian Renaissance Revival, Stripped Classical, and Art Deco styles.

A number of prominent historic governmental and institutional buildings remain within the original commercial area and its extension to the northwest between First and New Streets. These landmark buildings are generally freestanding, monumental, and highly stylistic, and date from the early 20th century. Many are constructed of stone, while others are brick or stuccoed. The governmental buildings are symmetrical Neoclassical and Colonial Revival designs with porticoes, columns, cupolas, and other classical details. These include the 1908 Old U.S. Post Office and Federal Building located on Mulberry Street at Third (photo #9); the 1924 Bibb County Courthouse, remodeled in 1940, located on Second Street at Mulberry (photo #12); the Macon City Hall, originally constructed in 1836 as the main office and bank of the Monroe Railroad and Banking Company, converted to city hall and police barracks in 1860, and remodeled in 1935 to its present appearance, located on Poplar Street at First (photo #28); and the 1925 City Auditorium located on Cherry Street at First (photo #29, 31 on left).

A landmark transportation-related building in the district is Terminal Station, located on Fifth Street at the end of Cherry Street (photo #6, 3 in center background). This very large and imposing former railroad station was constructed in 1916 to serve the large number of passenger trains traveling through Macon. It is built of stone in the

National Register of Historic Places Continuation Sheet

Section 7

Beaux Arts style. The recently restored building now serves as offices and a museum.

A number of historic religious buildings remain as part of the downtown area (photo #32, 33). These buildings are freestanding, monumental structures constructed of stone or brick, or covered with stucco. Their rectangular shapes with front-facade spires and towers and their use of such styles as Gothic Revival and Richardsonian Romanesque identify them as religious buildings. They generally sit back from the street on landscaped lots with grassed areas, planted trees and shrubs, and ornamental fences.

Other freestanding institutional buildings such as the Shriners' Temple and Masonic Lodge also remain. The 1930 Shriners' Temple is a stone, Art Deco-style building on Poplar between Cotton and New Streets (photo #26 on left). The 1926 Masonic Lodge is a brick, Neoclassical Revival-style building on Mulberry at New Street (photo #35).

The central business district has a variety of historic landscape features. These include landscaped street medians, street trees, and landscaped areas around landmark buildings. Several broad streets have center landscaped medians that provide park-like areas throughout the downtown (photo #8, 25, 32). These streets include Mulberry, Poplar, and Third Streets. The medians are landscaped with grassed areas, trees, shrubs, flowers, and ground covers. Sidewalks cut through the medians at various intervals, and some areas are covered with paving materials. A number of historic monuments and a fountain are incorporated into these landscapes (photo #4, 10). Other streets, such as Cherry, have street trees that line the street and provide a landscape feature (photo #2). Several small parks are found at street intersections, such as the one at the intersection of Cotton Avenue and Second Street (photo #14). This triangular-shaped park is landscaped and contains a historic monument. The majority of freestanding landmark buildings in the area are set within a landscaped "yard", predominantly between the building's front facade These landscapes are generally grassed areas with and the street. planted trees and shrubs arranged around them and with paved sidewalks leading to the building entrances.

Development on Walnut Street along the district's northeastern edge is now almost all nonhistoric. The street once contained a large number of historic houses, and a few of these remain in the block between Second and Third Streets (photo #11). These houses are included in the district and are now occupied by businesses.

The commercial area also extends west along Cotton Avenue from Poplar to Spring Street. One- and two-story attached masonry commercial

National Register of Historic Places Continuation Sheet

Section 7

buildings and several freestanding religious buildings are located in this area (photo #37, 38, 39).

Commercial development extended southwest of the original central business district in the late 19th and early 20th centuries, expanding the commercial area from Poplar Street roughly to Arch Street and out along Broadway. During the 1920s to 1940s, this area became the center of the retail automobile business in Macon. Many of the existing historic buildings here were constructed as retail showrooms, service garages, and other support facilities related to retail auto sales and service.

Development in this expanded area is not as dense as in the original central business district. Both attached and freestanding commercial buildings are located here. Most of these buildings are smaller and simpler in design than those in the original commercial area. One- to four-story brick buildings from the late 19th and early 20th centuries have commercial storefronts, upper rows of windows, and brick corbeled cornices (photo #17, 21). Early 20th-century buildings associated with the retail auto business are generally designed in the architectural styles of the period that evoked a more "modern" and streamlined image such as Stripped Classical (photo #18, 22) and Art Deco (photo #16). These brick buildings have large areas of windows and garage-type entrances on their front facades that identify them as auto-related buildings. Several historic gas stations are located in this area as well (photo #19) and were designed in the revival styles popular in the 1920s and 1930s.

Also in this area are warehouse-type buildings, particularly in the blocks on the southeastern side of Broadway. These warehouse buildings are generally long, rectangular, one- to two-story brick buildings that were used to store industrial products to be shipped by rail. The commercial and warehouse buildings southeast of Broadway are already included in the Macon Railroad Industrial District. They are included in this district as well because of their developmental relationship to the adjacent historic commercial area.

A unique building in this expanded area is the Coca-Cola Bottling Company building at the corner of Oak Street and Broadway, the southeasternmost end of the district (photo #20). This two-story, brick, warehouse-type building has Art Deco stylistic details that feature Coca-Cola-related motifs.

National Register of Historic Places Continuation Sheet

Section 7

#### College Hill Neighborhood

Northwest of Macon's downtown commercial area and on the north side of the district is a large residential area known as College Hill. The neighborhood is roughly bounded by New, Walnut, Madison, and Forsyth Streets. It was the first residential area to develop in Macon and is located on a hill overlooking the city. This hilltop site with its sweeping view of the city made the area a popular residential location for the upper class early on in Macon's development. The hill was also originally the home of Wesleyan College, a women's college chartered in 1836. The street plan of the neighborhood is an irregular grid pattern that is angled from the regular grid of the downtown area and that follows the area's hilly topography.

The College Hill neighborhood contains a wide range of residential buildings as well as community and institutional buildings and landscaped parks. The area's residential buildings were constructed from the 1830s into the 1930s. The majority are wood-framed structures, while some are masonry construction and many are brickveneered. A number of these are large, high-style houses, many of them architect-designed, that were home to Macon's white upper class. Also in the area are many "medium-sized" houses, both one- and twostory houses with stylistic features. More modest houses are found in the area as well, including shotgun type houses that housed servants of the area's upper-class residents. Several historic apartment buildings are also located in the neighborhood.

Throughout College Hill's development, very large, high-style, and often "landmark" houses have been built in the neighborhood. These houses are high-style examples of residential architectural styles popular during the 19th and early 20th centuries in Georgia. One of the earliest that still remains is the Cowles House ("Overlook") constructed in 1836 on Bond Street on the top of the hill with a splendid view of the city below (photo #45). The house is a good example of the Greek Revival style as the style was often built in Georgia - a large symmetrical block with low-pitched, hipped roof and sheltering colonnades. The Greek Revival-style Raines-Carmichael House (NHL) on Georgia Avenue at College Street was constructed in the late 1840s with an unusual Greek cross floor plan - rooms branch out in four directions from an octagonal hallway topped with a cupola (photo #59). Perhaps the premier "landmark" house in Macon, the P. L. Hay House (NHL) was constructed between 1855 and 1860 in an elaborate Italianate/ Renaissance Revival style (photo #46). It is on a prominent location on Georgia Avenue across from Coleman Hill Park, a large park in the College Hill neighborhood. From the late 19th century, several large, elaborately detailed, Queen Anne-style houses exist, such as the one on College Street at Forsyth illustrated in photo #64. Massive Neoclassical Revival-style houses from the turn of

National Register of Historic Places Continuation Sheet

Section 7

the 20th century are also present, such as the house on College Street illustrated in photo #55.

The majority of the neighborhood's houses are medium-sized, one- and two-story, wood-framed structures. Stylistic influences include Greek Revival, Gothic Revival, Italianate, Queen Anne, Colonial Revival, Neoclassical Revival, English Vernacular Revival, and Craftsman. A large number of these houses are two-story with a side-hallway floor plan and Colonial Revival stylistic details (photo #49, 50). The Lanier Cottage on High Street, birthplace of poet Sidney Lanier, was constructed in 1840 and remodeled in 1880 to its current Gothic Revival appearance (photo #41).

More modest houses are scattered throughout the neighborhood. These generally include examples of Folk Victorian and Craftsman stylistic influences (photo #61). There are several rows of shotgun-type houses with no stylistic influence, such as the ones located on the interior of the block bounded by Monroe, Hardeman, Arlington, and Forsyth Streets (photo #68), and the row along Madison Avenue.

Several historic apartment buildings are located in College Hill and range from mid-19th-century tenement row houses to early 20th-century high-rise apartment buildings. The c.1860 Monroe Street apartments are one-story, brick row houses that were built to house servants of nearby College Hill residents (photo #71). The brick duplexes across the street date from the same period and were constructed for the same purpose (photo #70, on the right). The Slate House is also a mid-19th-century apartment house with distinctive slate-covered Mansard roof (photo #52). A late-19th-century, two-story, brick apartment building with Italianate details stands at the corner of Orange and Forsyth Streets (photo #63). An early 20th-century apartment building on Orange Street is a two-story, brick structure with Spanish Colonial Revival details (photo #62). The 1925 Massee Apartments is an unusual example of a high-rise apartment building in the neighborhood. It is an eight-story, brick-veneered building with limestone details in the Colonial Revival style (photo #56, in left background).

Several historic neighborhood religious buildings remain, such as the church at the corner of High and Orange Streets (photo #62, on the right). It is a rectangular brick building with Victorian Gothic details. Two elaborate High Victorian Gothic church buildings remain on the edge of the College Hill neighborhood (photo #27, 36).

A historic firehouse remains on Monroe Street at Hardeman Avenue (photo #69). It is a two-story, Italian Renaissance Revival-style building constructed c.1920. Its exterior is brick, stone, and stucco, and it is topped with a hipped roof with widely overhanging eaves supported by decorative wooden brackets. The first-floor facade

National Register of Historic Places Continuation Sheet

Section 7

has large rounded-arched openings that identify the building as a firehouse.

Landscaping in the College Hill neighborhood is characteristic of the New South type of landscaping popular during the late 19th and early 20th centuries. The landscaping consists of informally landscaped front yards blended together along the streets as well as the "streetscapes" with street trees, sidewalks, curbs, and the streets themselves. Most houses in the neighborhood have a uniform setback. Their front yards are landscaped with grassed lawns planted with a variety of trees and shrubs. These yards blend into each other and form a neighborhood landscape (photo #40, 49). Because of the hilly terrain, many yards have retaining walls and steps. These are constructed of a variety of materials, including stone, brick, castconcrete block, and poured concrete (photo #41, 60, 66). Other yards have a terraced slope that curves down to the sidewalk (photo #55, Some streets in the neighborhood have street trees planted along 57). the edges of the sidewalks (photo #47, 60). The majority of sidewalks are poured concrete, but in a number of places brick sidewalks remain intact (photo #40, 51, 62). Granite curbing is intact along most of the street curbs as well. Several streets retain their brick paving (photo #40, 48, 62). Street lights in the neighborhood are reproductions.

Several historic city parks exist in College Hill and add to the overall landscaped environment. The largest of these is Coleman Hill Park, prominently located at Bond Street and Georgia Avenue on the hill that overlooks downtown Macon (photo #44). The two-acre park was designated as a park by the city in 1891. The park is landscaped with a broad expanse of grassed lawn and a variety of ornamental trees and shrubs. Several smaller parks are also located in College Hill. The two small parks at Orange and High Streets and at High Street and High Place are triangular in shape due to the irregular street pattern (photo #62, on right). These parks are also landscaped with grassed lawns and planted trees and shrubs.

#### Orange Terrace Neighborhood

South of College Hill and roughly bounded by Columbus, Hemlock, First, and Maple Streets is a historic neighborhood known as Orange Terrace. The neighborhood largely consists of medium-sized, stylistic houses dating from the late 19th and early 20th centuries. Late-19thcentury, Victorian houses predominate. A number of houses are Queen Anne and Folk Victorian in style (photo #83), as well as Italianate (photo #89). Early 20th-century Neoclassical Revival, Colonial Revival, and Craftsman-style houses are also present (photo #84, 86, 87).

National Register of Historic Places Continuation Sheet

Section 7

Several community buildings exist in Orange Terrace. An example is the historic school building at the corner of Columbus and Orange Streets (photo #88). The school building is a turn-of-the-century, two-story, brick building with Gothic Revival-style influence. Frontgabled wings project forward slightly at each end of the building's front facade, and a central pavilion with gabled parapet contains the main entrance.

Landscaping in the Orange Terrace neighborhood is very similar to that in College Hill. It consists of grassed lawns with planted trees and shrubs that blend together from house to house, typical of late-19thand early 20th-century New South landscaping (photo #86). Due to the hilly terrain, some yards have retaining walls and concrete steps that lead down to the neighborhood's sidewalks (photo #84). Most of the sidewalks and many of the streets are concrete, and granite curbs are intact throughout the area (photo #85). Several streets and a few sidewalks are still surfaced with brick (photo #87).

A group of more modest houses exists in the blocks between Oglethorpe and Maple Streets directly adjacent to and southwest of Orange Terrace (photo #79, 80, 81). These include modest pyramidal cottages as well as shotgun and gabled ell house types. As in the College Hill neighborhood, these houses probably housed workers and servants for residents of the adjacent upper-class neighborhoods.

#### Mercer University Campus and Tattnall Square

A large portion of the southwestern corner of the district consists of the historic Mercer University campus and Tattnall Square Park. The historic core of the Mercer University campus covers an approximately four-block area and is bounded by College and Adams Streets and Edgewood and Coleman Avenues. Mercer University moved to Macon in 1871, and its first campus building - the administration building was constructed from 1872 to 1874 (photo #93). This building is a very prominent landmark in this part of the city. It is a four-story, Victorian Gothic-style, brick building with a prominent corner tower. The building was designed by architect Gurdon P. Randall of Chicago, who was a specialist in the design of college and church buildings.

The Mercer campus is a park-like setting with a grassed lawn planted with a large number of mature trees and shrubs. A system of concrete walkways crisscrosses the campus. The remaining buildings were constructed from the 1890s into the 1950s, and most of these are historic buildings. The majority of the historic buildings are some variation of the Academic Gothic Revival style popular in the early 20th century for collegiate buildings. Examples are the 1926 former Economics Building (photo #95 on the left) and the 1930 Law School Building (photo #95 on the right). The former Science Hall shown on

National Register of Historic Places Continuation Sheet

Section 7

the left in photo #96 is an example of the use of the early 20thcentury Neoclassical Revival style on the campus.

Adjacent to the Mercer campus is a large historic park known as Tattnall Square (photo #91 on left, 94 foreground). The City of Macon designated the land as a park in 1852, making it the oldest park in the city. It continues to serve as a park today. The park encompasses a four-block area bounded by College, Coleman, Oglethorpe, and Adams Streets. The park is relatively flat and the majority of it is landscaped with grassed lawn planted with large shade trees, smaller ornamental trees, and shrubs. A number of improvements have been made to the park recently, including the addition of tennis courts, a pavilion, children's playground, and new sidewalks.

### Development Around Mercer University and Tattnall Square

The development of the residential areas surrounding Mercer University and Tattnall Square was a result of the 1871 establishment of the Mercer University campus in Macon. The presence of the university made the area attractive for upper-middle-class residential development. This area is in the southwesternmost part of the It is southwest of Forsyth Avenue and the College Hill district. neighborhood and west of the Orange Terrace neighborhood. The terrain in the area is much flatter than that found in the adjacent neighborhoods, and the grid pattern of streets is more regular. The historic Central of Georgia Railroad bisects the area between Forsyth Avenue and Tattnall Square. The area between Tattnall Square and Interstate 75 was part of a neighborhood once known as Huguenin Heights. It was a white middle-class neighborhood that developed from the 1880s into the 1910s. The neighborhood was divided by the construction of Interstate 75.

Residential development began in this Mercer University/Tattnall Square area after the 1871 establishment of the university campus and continued into the 1910s and 1920s. Houses in the area range from fairly modest (photo #72) to larger, more stylistic houses (photo #98). The largest houses in the area are those closest to Tattnall Square (photo #91, 97), while the more modest houses are in the area bisected by the railroad. The majority of houses were constructed during the 1880s and 1890s so that the residential architectural styles popular during this late-19th-century period predominate. These styles include Italianate, Queen Anne, and Folk Victorian. Early 20th-century styles are also present and include Colonial Revival and Craftsman.

A number of community institutional buildings are located in this area. They include several schools and churches. Two late-19thcentury brick church buildings are located on College Street at Forsyth Avenue - St. Paul's Episcopal Church (photo #78 on left) and a

National Register of Historic Places Continuation Sheet

Section 7

Victorian Gothic-style church with steeple (photo #78 right background, #64 left background). A large brick church building with Beaux Arts-style elements and a prominent central tower is located across from the southeastern corner of Tattnall Square (photo #94).

The Alexander School #2 is located on College Street near Oglethorpe and across from Tattnall Square (photo #92). The building is a large two-story brick building with Neoclassical Revival-style details constructed around the turn of the century.

A few neighborhood commercial buildings are located in this area. An example is the two-story brick building on College Street between the railroad and Oglethorpe (photo #75). This late-19th-century commercial building has Italianate-style details such as segmental-arched second-story windows with hoods and a corbeled brick cornice.

Landscaping in this area continues the New South landscaping trends of the adjacent residential neighborhoods. The residential yards consist of grassed lawns planted with trees and shrubs that blend together along the street. Some retaining walls, steps, and terraced slopes are present, though not as many as in the adjacent neighborhoods due to the flatter terrain (photo #72, 76, 102). Street trees line some streets (photo #105). Granite curbs still exist along most streets, and a number of streets still have poured concrete surfacing (photo #76, 77).

Southeast of Tattnall Square and Mercer University are several blocks of a larger historic neighborhood known as Tindall Heights. Roughly bounded by Elm, Calhoun, and Hazel Streets, this area was included in the original Macon Historic District. It contains a concentration of late 19th and early 20th century woodframed single-family houses on small lots. Historically this was part of a large white middle and working class neighborhood with pockets of African-American housing. Although this area is more directly associated with the Tindall Heights Historic District, listed in the National Register in 1993, the northwest portion of this neighborhood was also associated with Mercer University and the Tattnall Square neighborhood. Thus this area has been retained in the revised Macon Historic District.

#### 8. Statement of Significance

Certifying official has considered the significance of this property in relation to other properties:

() nationally (x) statewide () locally

Applicable National Register Criteria:

(x) **A** () **B** (x) **C** () **D** 

Criteria Considerations (Exceptions): (x) N/A

() A () B () C () D () E () F () G

Areas of Significance (revised district):

Architecture Commerce Community Planning and Development Politics/Government Landscape Architecture Education Transportation

#### Period of Significance (revised district):

1823-1942

# Significant Dates (revised district):

1823 - Macon's town plan surveyed and laid out
1838 - First railroad line to Macon established, the Monroe Railroad
1843 - Central Railroad line from Savannah reached Macon
1871 - Relocation of Mercer University to Macon

#### Significant Person(s):

n/a

# Cultural Affiliation:

n/a

National Register of Historic Places Continuation Sheet

Section 8

# Architect(s)/Builder(s):

Architects:

Alexander, Elam Ayres, James B. Carter, Elias U.S. Treasury Dunwody, William Elliot IV Dennis and Dennis Ellis, Curran R. Swarthout, Edgerton Dunwody and Oliphant Reid, Neel Fellheimer, Alfred Randall, Gurdon P. Blair, Alexander Fuss, Jere Brown, A. Sidney

Builders:

Jones, Charles W. Cornell, John J.

National Register of Historic Places Continuation Sheet

Section 8

Significance of property, justification of criteria, criteria considerations, and areas and periods of significance noted above:

# Narrative statement of significance (areas of significance) (revised district):

The Macon Historic District, as revised by this nomination form, is the historic commercial, residential, and institutional development that grew out of Macon's original town plan and forms the city's historic core. The district's development began in 1823 when the town plan was first laid out and continued into the 1940s. The district is significant in the areas of <u>architecture</u>, <u>commerce</u>, <u>community planning</u> <u>and development</u>, <u>politics/government</u>, <u>landscape architecture</u>, <u>education</u>, and <u>transportation</u>. These areas of significance support National Register eligibility under Criteria A and C.

In the area of <u>architecture</u>, the revised district is significant for its large, intact collection of commercial, governmental, institutional, and residential buildings constructed from the 1830s into the 1940s. These buildings represent the wide range of buildings built and used by upper-, middle-, and working-class residents of Macon during the 19th and 20th centuries for their commercial, governmental, institutional, and residential purposes. They also represent the types of buildings historically built in a medium-sized, central Georgia city such as Macon.

The historic commercial area contains blocks of attached commercial buildings as well as freestanding commercial, governmental, and institutional buildings. The majority of the blocks of attached commercial buildings form the densely developed original central business district at the core of the commercial area. These attached buildings are typical of historic downtown commercial buildings with first-floor commercial storefronts and upper floors with rows of windows. They generally range in height from one to five stories and are constructed of masonry. Several examples of historic tall commercial buildings are found in the commercial area as well, including buildings up to 12 stories, characteristic of a medium-sized city such as Macon. Stylistic influences include Italianate, Romanesque Revival, Folk Victorian, Queen Anne, Neoclassical Revival, Italian Renaissance Revival, Stripped Classical, and Art Deco. These historic commercial buildings were constructed from the mid-19th to the mid-20th century and represent the types and styles of commercial buildings that were constructed in Georgia cities during this period.

The expanded commercial area to the southwest of the original central business district is less densely developed and contains examples of late-19th- and early 20th-century commercial and warehouse buildings. These buildings are smaller and more modest in design than those in the older commercial area. A number of buildings in this area were

National Register of Historic Places Continuation Sheet

Section 8

constructed for use by the retail auto business from the 1920s to 1940s and are examples of early 20th-century architectural styles such as Stripped Classical and Art Deco that promoted a more "modern" streamlined image.

A number of prominent governmental buildings identify the central business district as the historic seat of both the city and county governments. These are freestanding landmark buildings that are highly stylistic and monumental. The majority of them date from the early 20th century and are typically classical in design, specifically Neoclassical Revival and Colonial Revival. These buildings are representative of the large and stylistic historic governmental buildings typically found in medium-sized Georgia cities.

The historic Terminal Station is an exceptional example of monumental architecture in downtown Macon. The former railroad station was designed in the Beaux Arts style and with Beaux Arts planning principles. It sits in a highly visible position on axis with one of the main streets in the commercial area, with emphasis given to its spacial relationship to other downtown buildings in a formal hierarchy of spaces. This relationship of the station to downtown is based on the Beaux Arts principles of formal city planning that provided the basis for the turn-of-the-century City Beautiful movement. In the building's design as well, the Beaux Arts hierarchy of spaces is seen in the emphasis on the central monumental entrance bay with graduating emphasis on the symmetrical side wings.

Historic community institutional buildings are another group of prominent freestanding buildings located throughout the district. These include religious and educational buildings. The religious buildings in particular tend to be highly stylistic and monumental and are examples of such styles as Gothic Revival, Richardsonian Romanesque, and High Victorian Gothic. They represent the styles and types of historic religious buildings constructed in Georgia's urban areas during the 19th and early 20th centuries. The educational buildings are large masonry structures constructed during the late 19th and early 20th centuries. These school buildings have Gothic Revival and Neoclassical Revival stylistic influences. Mercer University represents a historic collection of academic buildings from The majority of campus buildings are some variation of this period. the Academic Gothic Revival style, while Victorian Gothic and Neoclassical Revival styles are also represented.

The district contains a significant and varied collection of residential buildings that range from landmark mansions to small worker houses. The neighborhoods in the district contain some of the earliest residential development in the city, including College Hill, the earliest and most prominent neighborhood in Macon. A number of landmark houses in College Hill were constructed by Macon's upper-

National Register of Historic Places Continuation Sheet

Section 8

class, white citizens. These houses are very large and highly stylistic houses that generally date from the 19th century. Some of these houses are excellent examples of the Greek Revival, Italianate/Renaissance Revival, Queen Anne, and Neoclassical Revival styles, and many are the work of prominent Macon architects.

The other neighborhoods within the district developed largely after the Civil War, from the 1870s, 1880s, and 1890s into the early 20th century. The majority of houses in the district are medium-sized, wood-framed buildings with stylistic features. There are examples of both masonry and masonry-veneered houses as well. The majority of residential architectural styles popular during the 19th and early 20th centuries are represented in the district, including Greek Revival, Gothic Revival, Italianate, Queen Anne, Folk Victorian, Colonial Revival, Neoclassical Revival, English Vernacular Revival, and Craftsman styles. More modest houses are scattered throughout the district as well and are generally Folk Victorian and Craftsman in There are small groups of worker housing in various parts of style. the district, many of which housed those who worked in the area's larger houses. These houses include several rows of shotguns as well as other modest house types such as pyramidal cottages and gabled ells.

Several historic apartment buildings are located in the district. These include mid-19th-century tenement row houses and brick duplexes that housed workers, an 1850s apartment house, several two-story brick apartment houses from the late 19th century, and a 1925 high-rise apartment building.

In the area of <u>commerce</u>, the revised district is significant for the historic central business district that served the commercial needs of the city and surrounding region. This is represented by the large collection of remaining commercial buildings. The central business district was part of the original town plan laid out in 1823. The streets in this area are lined with blocks of attached masonry commercial buildings that identify the area as the city's commercial These buildings historically contained mostly retail stores center. on the first floors and professional offices on the floors above. Commercial development later grew to the southwest and represents the late-19th- to mid-20th-century expansion of the original central business district. A number of commercial and auto-related buildings remain in this area as evidence of commercial activity. Warehouses in this area near the rail lines also represent the wholesaling activity that took place.

This part of the district is also significant in commerce for its early 19th-century origins as a state-chartered center of trade for middle Georgia. This is discussed more fully in the section on community planning and development significance. The central business

National Register of Historic Places Continuation Sheet

Section 8

district has historically served and continues to serve as a strong commercial center in Macon.

In the area of <u>community planning and development</u>, the revised district is significant for its inclusion of Macon's original town plan and the city's development from this plan from 1823 into the 1940s. Macon was one of three Georgia cities specifically planned by the state legislature in the early 19th century as a center of trade for a new area of settlement. A large portion of the original town plan is included within the district and represents Macon's role in Georgia town planning. Subsequent historic development that resulted from the city's growth to the northwest and west is represented by the various other historic street patterns remaining in the adjacent residential areas.

Between 1803 and 1828, as the Creek Indians gave up their lands and moved west, state government planned three major cities to be centers of trade for the new areas of settlement in middle and western Georgia. Milledgeville, Macon, and Columbus were located at the fall line, or "head of navigation," on the Oconee, Ocmulgee, and Chattahoochee Rivers, respectively. From these points, agricultural products could be easily shipped downriver to ports on the coast. Also, goods could be brought upriver to these locations for distribution throughout the interior of the state.

Following the Creek cession of 1823, the General Assembly reserved 21,000 acres of land along both sides of the Ocmulgee River for the city of Macon. In 1823 the town's plan was laid out in a grid pattern by surveyor James Webb. Macon's plan called for 60 city blocks, each covering four acres. A block was divided into one-half acre town lots for building houses or businesses. Along the river were partial lots. The original plan extended west to Pine Street, north to First Street, and south to Seventh Street. Macon's plan also included garden lots on the edge of town and a public common reserved for the city's future Macon was named for North Carolina statesman Nathaniel Macon. growth. As planned, Macon became a center of trade for middle Georgia, with cotton as the basis of its prosperity. In addition to shipping and trading companies, manufacturing companies, retail stores, banks, and hotels thrived in Macon. The first railroad line came to Macon in 1838, the Monroe Railroad from Forsyth located to the northwest. The Central Railroad from Savannah reached Macon in 1843 and provided an important link for shipping to coastal ports. The arrival of rail lines provided the impetus for the tremendous growth of the city over the next two decades. The upper-class citizens of Macon began building fine houses on the large hill to the northwest of the commercial center in the 1830s to take advantage of the cooler higher elevation and the splendid view of the city below. In 1839 the Greek Revival-style building for the Georgia Female Academy was constructed

National Register of Historic Places Continuation Sheet

Section 8

here. The neighborhood became known as College Hill and quickly became the cultural and social center of Macon.

The Civil War brought little military action to Macon, but the Confederate Arsenal was moved from Atlanta to Macon in 1862 because of Macon's more secure location. The arsenal was moved to the already existing Findlay's Iron Foundry on Oglethorpe Street. After a general cessation of development during and shortly after the Civil War, Macon began to grow again during the 1870s. Residential development moved southwest of College Hill to the Orange Terrace area. The relocation of Mercer University to Macon in 1871 prompted residential development in the area around Tattnall Square during the late 19th century and into the early 20th century. Following World War I, the majority of residential development shifted from downtown areas to the outlying suburbs.

In the area of <u>politics/government</u>, the revised district is significant for the role of the central business district as the governmental center of Macon and Bibb County. The central business district has served the governmental needs of the city and the county Bibb County was created by the state legislature since its founding. in 1822, and the creation of the city of Macon as the county seat was authorized in 1823. Macon's original town plan laid out in 1823 included a courthouse square for the prominent location of the county The courthouse square was located at Mulberry and Fifth courthouse. Streets, but no longer exists. The historic role of county, city, and federal governments is represented by the governmental buildings that remain within the central business district. These include the former U.S. Post Office and Federal Building, the Bibb County Courthouse, the Macon City Hall, and the City Auditorium.

In the area of <u>landscape architecture</u>, the revised district is significant for its residential and institutional landscaping and landscaped parks and street medians that remain intact throughout the area. The large majority of landscaping in the district's residential areas is characteristic of the New South type of landscaping popular in Georgia during the late 19th and early 20th centuries, as defined in <u>Georgia's Living Places</u>, <u>Historic Houses in Their Landscaped</u> <u>Settings</u>. This historic landscaping consists of informally landscaped yards of grassed lawns and planted trees and shrubs blended together along the streets to form an overall neighborhood landscape.

Several historic landscaped parks exist in the district, including Coleman Hill Park in the College Hill neighborhood and the four-block Tattnall Square Park. Landscaped parks have been an important element of Macon's city plan throughout the majority of the city's history. When the original town plan was laid out in 1823, green buffer areas called Commons were set aside around the city as recreational space. Tattnall Square was designated as a city park around 1852, and Coleman

National Register of Historic Places Continuation Sheet

Section 8

Hill Park in 1891. A number of smaller neighborhood parks are also located throughout the district.

The large majority of governmental and institutional buildings in the district are set within landscaped yards including the religious buildings, schools, and city and county buildings. The Mercer University campus is the largest area of institutional landscaping. The campus provides a park-like setting of grassed lawn and mature trees and shrubs for the university's educational buildings.

A number of the central business district's broad avenues have landscaped medians and street trees. These areas provide park-like green spaces throughout the downtown. The medians are landscaped with grassed areas, trees, shrubs, flowers, and ground covers. Several streets are lined with mature street trees, and a number of small parks exist at various intersections.

In the area of <u>education</u>, the revised district is significant for the historic educational complex of the Mercer University campus and several historic school buildings. Mercer University was relocated to Macon from the small town of Penfield in northeastern Georgia in 1871. The university's administration building was the first campus building to be constructed and was built from 1872 to 1874. Other campus buildings were constructed from the 1890s into the 1940s. These historic buildings set on the four-block landscaped campus represent the educational significance of this institution within the community. Also in the district are several historic school buildings located throughout the residential areas. These buildings are large masonry structures that represent the educational institutions that historically served to educate the children of the surrounding neighborhoods.

In the area of transportation, the revised district is significant for the important role of transportation in the city's growth and development, particularly rail transportation. Macon was founded on the banks of the Ocmulgee River in the early 19th century. At the time, the Ocmulgee River was the main artery of trade in the state, providing the route for shipping agricultural products to coastal The first railroad line reached Macon in 1838, the Monroe ports. In 1843, the Central Railroad from Savannah Railroad from Forsyth. arrived, and Macon began to grow into an important rail center. The presence of the rail lines and the commercial activity they generated provided the impetus for Macon's tremendous growth during the 19th This transportation significance is best represented by the century. remaining Terminal Station. This railroad depot was constructed in 1916 to serve the large number of passenger and freight trains traveling through Macon.

National Register of Historic Places Continuation Sheet

Section 8

#### National Register Criteria

The revised district is eligible under Criterion A for its development as the historic central business district and adjacent residential and institutional areas that formed a large portion of the city of Macon. The district is eligible under Criterion C for its very large and intact collection of historic commercial, governmental, institutional, and residential buildings constructed from the 1830s into the 1940s, as well as its historic residential and institutional landscaping and landscaped parks and street medians and also for the intact portion of the original gridiron city plan.

# Criteria Considerations (if applicable)

n/a

#### Period of significance (justification) (revised district)

The period of significance is 1823 to 1942. 1823 is the date of the original town plan from which historic Macon developed. 1942 was the 50-year cut-off date when the documentation for this district was completed.

# Contributing/Noncontributing Resources (explanation, if necessary) (revised district)

Contributing resources in this district are those constructed between 1823 and 1942 that retain their historic integrity. Noncontributing resources are those constructed after 1942 and those that have lost their historic integrity. The contributing structures are historic landscaped parks and street medians. The contributing objects are historic monuments and a fountain. The noncontributing object is a nonhistoric monument.

#### 9. Major Bibliographic References

Carithers, Julie. <u>National Register Nomination Amendment and</u> <u>Expansion</u>, June 1989. On file at the Historic Preservation Division, Georgia Department of Natural Resources, Atlanta, Georgia.

Stavrolakis, Kristalia. "Macon Historic District." <u>National Register</u> <u>Nomination Form</u>, August 1, 1974. On file at the Historic Preservation Division, Georgia Department of Natural Resources, Atlanta, Georgia.

Anderson, Nancy Briska. <u>Macon, A Pictorial History</u>. Virginia Beach: Donning Company, 1979.

Butler, John C. <u>Historical Record of Macon and Central Georgia</u>. Macon: J. W. Burke Company, 1958 and 1960.

Feiss, Carl, Russell Wright, et al. <u>A Guide to Macon's Architectural</u> <u>and Historical Heritage</u>. Macon: Middle Georgia Historical Society, Inc., 1972.

Hepburn, Lawrence R. <u>The Georgia History Book</u>. Athens: Institute of Government, University of Georgia, 1982.

Previous documentation on file (NPS): () N/A

- () preliminary determination of individual listing (36 CFR 67) has been requested
- (x) previously listed in the National Register
- () previously determined eligible by the National Register
- () designated a National Historic Landmark
- ( ) recorded by Historic American Buildings Survey #
- () recorded by Historic American Engineering Record #

Primary location of additional data:

(x) State historic preservation office

- () Other State Agency
- () Federal agency
- () Local government
- () University
- () Other, Specify Repository:

Georgia Historic Resources Survey Number (if assigned):

Bi-M-1 through -496 (Existing District)

#### 10. Geographical Data

Acreage of Revised Historic District Approximately 688 acres (see explanatory note in Section 3).

#### UTM References for Revised (expanded) Historic District

A) Zone 17 Easting 253185 Northing 3637165

B) Zone 17 Easting 254650 Northing 3636025

C) Zone 17 Easting 254000 Northing 3635160

D) Zone 17 Easting 251140 Northing 3635190

#### Verbal Boundary Description for Revised Historic District

The district boundary encompasses the intact historic central business district and adjacent historic residential and institutional resources in an area roughly bounded by Walnut Street to the northeast, Fifth Street to the southeast, Oglethorpe Street and Edgewood Avenue to the southwest, and Interstate 75 and Monroe Street to the northwest. Outside of the district boundaries to the northeast is nonhistoric development along Walnut Street and Riverside Drive. To the northwest of the district north of Forsyth Street is the Pleasant Hill National Register Historic District. South of Forsyth Street on the northwest side is the right-of-way for Interstate 75 that forms a definitive Southwest of the historic Mercer University area is modern break. development associated with the university. South of Tattnall Square and Orange Terrace is the Tindall Heights National Register Historic District. To the southwest of the historic commercial area is nonhistoric commercial and institutional development. To the southeast of the historic commercial area is the Macon Railroad Industrial National Register Historic District.

#### Boundary Justification for Revised Historic District

The district boundary encompasses the contiguous intact historic central business district and adjacent historic residential and institutional resources of the city of Macon.

#### 11. Form Prepared By

name/title Debbie Curtis, Architectural Historian
organization Historic Preservation Division, Georgia Department of
Natural Resources
street & number 205 Butler Street, S.E., Suite 1462
city or town Atlanta state Georgia zip code 30334
telephone (404) 656-2840 date June 22, 1995

(HPS form version 10-29-91)

National Register of Historic Places Continuation Sheet

Photographs

```
Name of Property:Macon Historic DistrictCity or Vicinity:MaconCounty:BibbState:GeorgiaPhotographer:James R. LockhartNegative Filed:Georgia Department of Natural ResourcesDate Photographed:June 1992
```

# Description of Photograph(s):

1 of 105: Third Street at Cherry; photographer facing northeast.

2 of 105: Cherry Street at Third; photographer facing northwest.

3 of 105: Cherry Street between Third and Fifth, Terminal Station in center background; photographer facing southeast.

4 of 105: Third Street between Cherry and Poplar, with landscaped median; photographer facing southwest.

5 of 105: Broadway at Cherry Street; photographer facing southwest.

6 of 105: Terminal Station, Fifth Street at Cherry; photographer facing south.

7 of 105: Martin Luther King, Jr. Boulevard at Mulberry; photographer facing north.

8 of 105: Mulberry Street between Broadway and Third, Old U.S. Post Office and Federal Building on the right; photographer facing northwest.

9 of 105: Old U.S. Post Office and Federal Building, Mulberry Street; photographer facing northeast.

10 of 105: Mulberry Street between Third and Second, with landscaped median; photographer facing northwest.

11 of 105: Walnut Street between Third and Second; photographer facing northwest.

12 of 105: Second Street at Mulberry, Bibb County Courthouse on the right; photographer facing southwest.

National Register of Historic Places Continuation Sheet

Photographs

13 of 105: Second Street at Cotton and Mulberry; photographer facing southwest.

14 of 105: Cotton Avenue at Second; photographer facing west.

15 of 105: Second Street at Poplar; photographer facing southwest.

16 of 105: Second Street between Plum and Poplar; photographer facing northeast.

17 of 105: Third Street at Pine; photographer facing south.

18 of 105: Third Street between Pine and Plum, historic automobilerelated buildings; photographer facing northeast.

19 of 105: Pine Street at Broadway, historic gas stations; photographer facing south.

20 of 105: Coca-Cola Bottling Company building, Oak Street at Broadway; photographer facing south.

21 of 105: Broadway at Pine; photographer facing north.

22 of 105: Plum Street at Third; photographer facing northwest.

23 of 105: Poplar Street at Broadway, with landscaped median; photographer facing west.

24 of 105: Broadway at Poplar; photographer facing northeast.

25 of 105: Poplar Street at Third; photographer facing northwest.

26 of 105: Cotton Avenue at Poplar, Shriners' Temple on the left; photographer facing east.

27 of 105: Poplar Street at New, historic religious buildings; photographer facing northwest.

28 of 105: Poplar Street at First and Cotton, Macon City Hall; photographer facing south.

29 of 105: First Street at Cotton, Bankers Insurance Building on the right, City Auditorium on the left; photographer facing northeast.

30 of 105: First Street at Poplar and Cotton; photographer facing south.

31 of 105: Cherry Street at First; photographer facing northwest.

National Register of Historic Places Continuation Sheet

Photographs

32 of 105: Mulberry Street at First, with landscaped median; photographer facing southeast.

33 of 105: Mulberry Street at First, historic religious building; photographer facing east.

34 of 105: Mulberry Street at New; photographer facing west.

35 of 105: Mulberry Street at New, Masonic Lodge on the right; photographer facing north.

36 of 105: New Street at Cherry; photographer facing west.

37 of 105: Cotton Avenue at New; photographer facing east.

38 of 105: Forsyth Street between Spring and New; photographer facing northeast.

39 of 105: Forsyth Street at Spring, historic religious buildings; photographer facing southeast.

40 of 105: High Street between Spring and Orange; photographer facing west.

41 of 105: High Street between Orange and High Place, Sidney Lanier birthplace; photographer facing northeast.

42 of 105: Spring Street between Washington and Cherry; photographer facing northeast.

43 of 105: Cherry Street between Spring and Nisbet; photographer facing northwest.

44 of 105: Coleman Hill Park overlooking historic commercial area; photographer facing southeast.

45 of 105: Cowles House ("Overlook") on Bond Street; photographer facing north.

46 of 105: Hay House, Georgia Avenue at Spring; photographer facing southwest.

47 of 105: Georgia Avenue at Coleman Hill Park, nonhistoric Insurance Company of North America building in background, now Mercer Law School; photographer facing northwest.

48 of 105: Orange Street between Georgia and Bond; photographer facing north.

Macon Historic District (revised), Bibb County, Georgia

National Register of Historic Places Continuation Sheet

Photographs

49 of 105: Orange Street between Georgia and Bond; photographer facing north.

50 of 105: Bond Street at Orange; photographer facing east.

51 of 105: Walnut Street at Franklin; photographer facing east.

52 of 105: Slate House apartments, Walnut Street at Spring; photographer facing east.

53 of 105: Spring Street between Walnut and Coleman Hill Park; photographer facing west.

54 of 105: Walnut Street at College; photographer facing east.

55 of 105: College Street between Walnut and Georgia; photographer facing southwest.

56 of 105: College Street between Walnut and Georgia, Massee Apartments in background; photographer facing southwest.

57 of 105: College Street between Walnut and Georgia; photographer facing southeast.

58 of 105: Jefferson Terrace at Georgia; photographer facing west.

59 of 105: Raines-Carmichael House, Georgia Avenue at College; photographer facing north.

60 of 105: Orange Street between Georgia and Magnolia; photographer facing southwest.

61 of 105: Magnolia Street at Orange; photographer facing southeast.

62 of 105: Orange Street at High, historic apartment building on the left; photographer facing northeast.

63 of 105: Orange Street at Forsyth, historic apartment building on the left; photographer facing north.

64 of 105: College Street at Forsyth; photographer facing southwest.

65 of 105: College Street at Hardeman; photographer facing north.

66 of 105: Arlington Place between Hardeman and Forsyth; photographer facing southeast.

National Register of Historic Places Continuation Sheet

Photographs

67 of 105: Arlington Place between Hardeman and Forsyth; photographer facing northwest.

68 of 105: Row of shotguns in block bounded by Monroe, Hardeman, Arlington, and Forsyth; photographer facing north.

69 of 105: Monroe Street at Hardeman, historic firehouse in right background; photographer facing north.

70 of 105: Monroe Street between Hardeman and Forsyth, historic duplex apartments in right background; photographer facing south.

71 of 105: Monroe Street Apartments, Monroe Street between Hardeman and Forsyth; photographer facing southwest.

72 of 105: Adams Street at Chestnut; photographer facing west.

73 of 105: Monroe Street at Chestnut; photographer facing northeast.

74 of 105: Monroe Street between Chestnut and Oglethorpe; photographer facing south.

75 of 105: College Street between Oglethorpe and Chestnut; photographer facing north.

76 of 105: Appleton Street at College; photographer facing northwest.

77 of 105: Progress Street between Forsyth and Appleton; photographer facing southwest.

78 of 105: Saint Paul's Episcopal Church, College Street between Appleton and Forsyth; photographer facing northeast.

79 of 105: Columbus Street between Ross and the Central of Georgia Railroad; photographer facing southwest.

80 of 105: Shotgun houses on Maple Street between Ross and Park Place; photographer facing southwest.

81 of 105: Shotgun houses on Oglethorpe between Ross and Calhoun; photographer facing east.

82 of 105: Oglethorpe Street at Calhoun; photographer facing northwest.

83 of 105: Cole Street between Orange Terrace and Maple; photographer facing south.

NPS Form 10-900-a

United States Department of the Interior National Park Service

National Register of Historic Places Continuation Sheet

Photographs

84 of 105: Orange Terrace at New Street; photographer facing south.

85 of 105: Maple Street between Cole and Calhoun; photographer facing northeast.

86 of 105: Orange Terrace between Spring and New; photographer facing southeast.

87 of 105: Orange Terrace at Spring Street; photographer facing northwest.

88 of 105: Historic school on Columbus Street between Orange Terrace and Appleton Avenue; photographer facing north.

89 of 105: Park Place between Spring and Orange Terrace; photographer facing northeast.

90 of 105: Park Place at Spring and Maple; photographer facing southwest.

91 of 105: North corner of Tattnall Square Park at Adams and Oglethorpe; photographer facing southwest.

92 of 105: Historic school on College Street between Oglethorpe and College Place; photographer facing south.

93 of 105: Mercer University administration building, Coleman Avenue between Adams and College; photographer facing southwest.

94 of 105: South corner of Tattnall Square at College and Coleman; photographer facing south.

95 of 105: Mercer University campus; photographer facing west.

96 of 105: Mercer University campus; photographer facing west.

97 of 105: Mercer University campus on College between Coleman and Elm; photographer facing south.

98 of 105: Coleman Avenue at Linden; photographer facing north.

99 of 105: Linden Avenue between Coleman and Lawton; photographer facing north.

100 of 105: Linden Avenue at Oglethorpe; photographer facing southwest.

101 of 105: Lawton Avenue at Linden; photographer facing northwest.

Macon Historic District (revised), Bibb County, Georgia

١

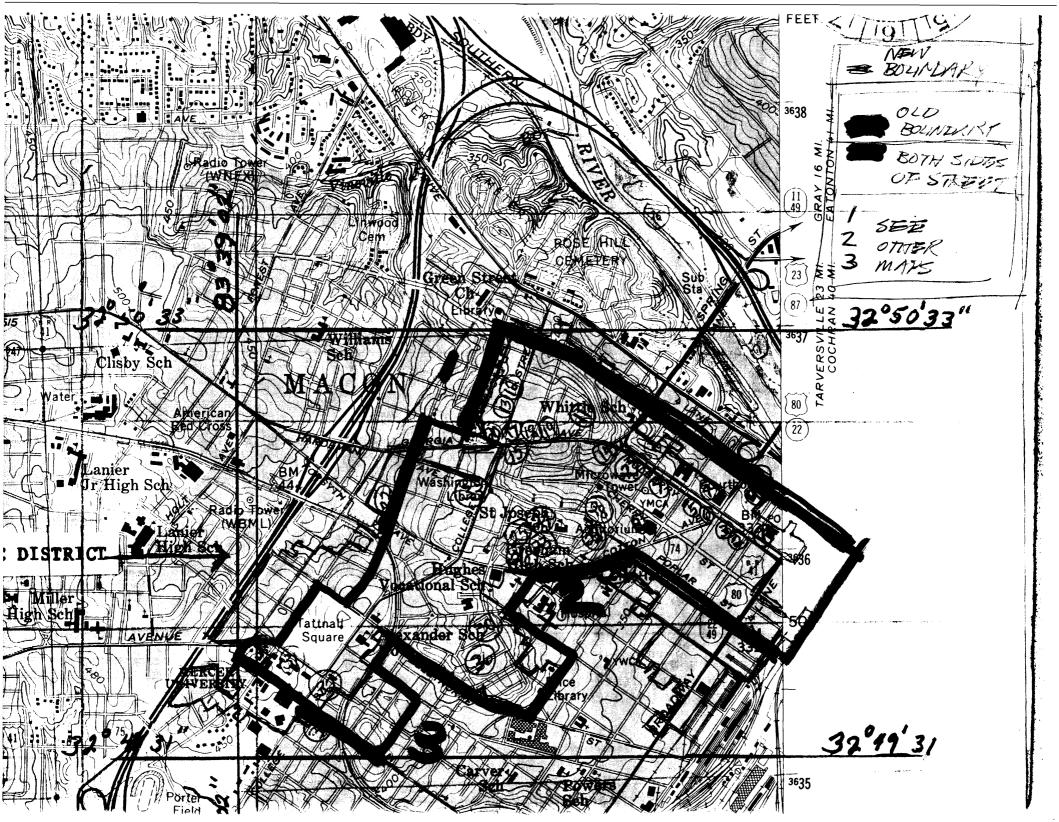
NPS Form 10-900-a

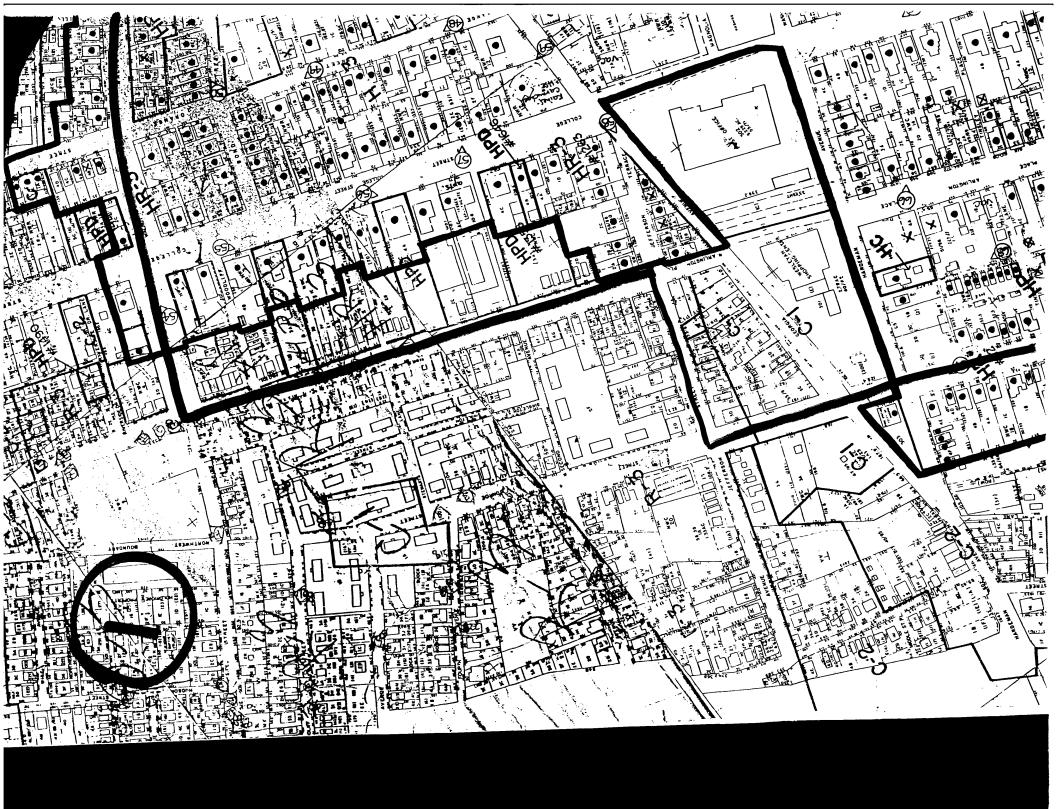
United States Department of the Interior National Park Service

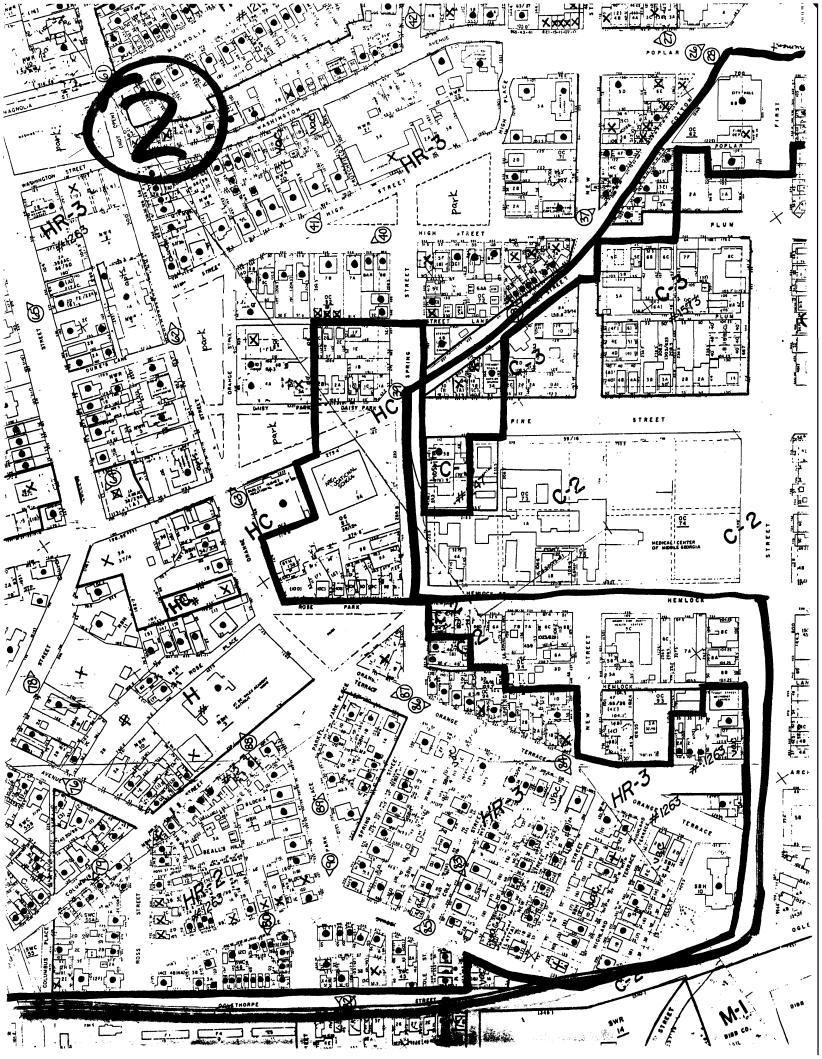
National Register of Historic Places Continuation Sheet

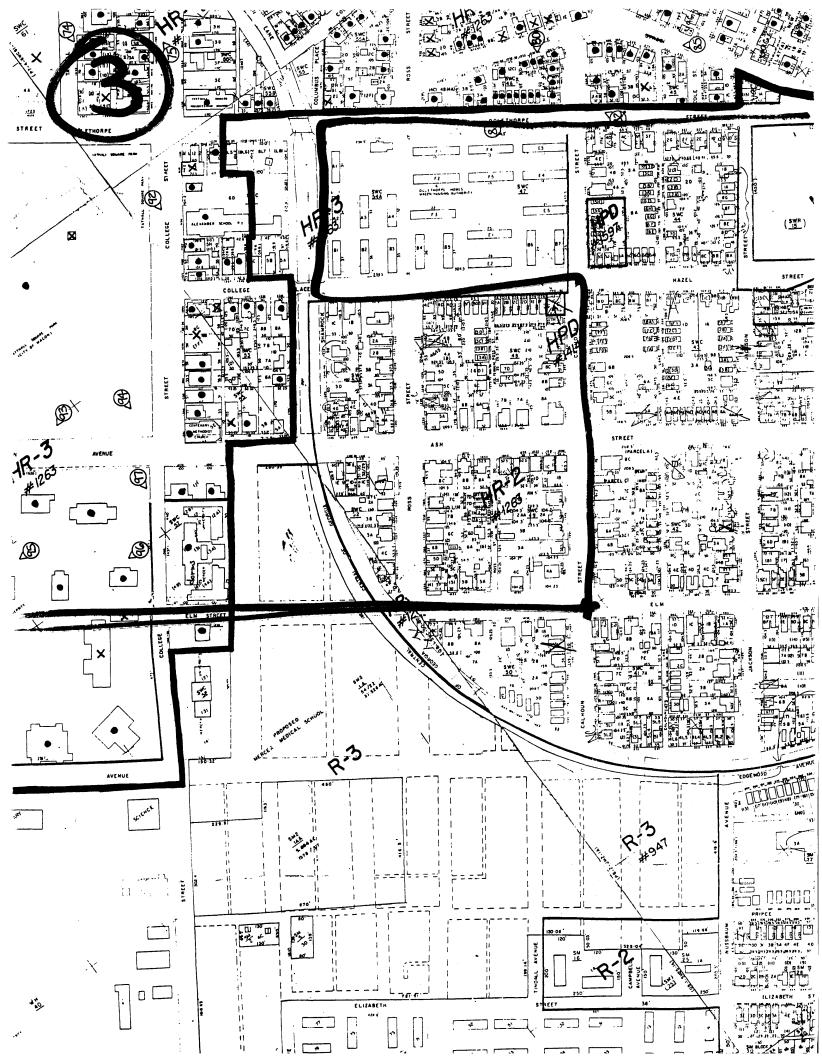
Photographs

102 of 105: Coleman Avenue at Johnson; photographer aphe 103 of 105: West End Avenue between Johnson and Int photographer facing southwest. 104 of 105: Edgewood Avenue between Winship and Adar facing northwest. 105 of 105: Belmont Avenue at Winship; photographer









Macon Historic Bistrict -- previously-listed resources

GEORGIA 144

# NATIONAL REGISTER OF HISTORIC PLACES 1966 TO 1994

#### **Bartow County--Continued**

- Jones, Sam, Memorial United Methodist Church, 100 W. Church St., Cartersville, 9/05/85, A, C, a, 85001972
- Noble Hill School, Gaddis Rd., Cassville vicinity, 7/02/87, A, C, 87001103
- Old Bartow County Courthouse [Georgia County Courthouses TR], 4 E. Church St., Cartersville, 9/18/80, A, C, 80000972
- Pine Log Methodist Church, Campground, and Cemetery, GA 140, W of US 411, Rydal vicinity, 9/09/88, A, C, a, d, 86002176
- Roselawn, 244 Cherokee Ave., Cartersville, 1/12/73, B, C, a, 73000607
- Carterville vicinity, 5/08/74, C, 74000657

#### **Ben Hill County**

- Ben Hill County Courthouse [Georgia County Courthouses TR], E. Central Ave., Fitzgerald, 9/18/80, A, C, 80000973
- Ben Hill County Jail [County Jails of Ben Hill, Berrien. Brooks, and Turner Counties TR; Georgia County Courthouses TR], Pine St., Fitzgerald, 8/26/82, A, C, 82002383
- Fitzgerald Commercial Historic District, Roughly bounded by Ocmulgee, Thomas, Magnolia and Lee Sts., Ben Hill, 4/28/92, A, C, 92000383
- Holtzendorf Apartments, 105 W. Pine St., Fitzgerald, 1/12/88, C, 87001905
- South Main-South Lee Streets Historic District, Roughly bounded by Magnolia St., S. Main St., Roanoke Dr., and S. Lee St., Fitzgerald, 4/13/89, A, C, a, 89000294

#### **Berrien** County

- Berrien County Courthouse, Town Square, Nashville, 12/09/77, A. C. 77000409
- Berrien County Jail [County Jails of Ben Hill, Berrien, Brooks, and Turner Counties TR; Georgia County Courthouses TR], N. Jefferson St., Nashville, 8/26/82, A, C, 82002384

#### **Bibb** County

- 🎽 Anderson, Capt. R. J., House, 1730 West End Ave., Macon, 5/27/71, C, 71000246
- Anderson, Judge Clifford, House, 642 Orange St., Macon, 7/14/71, B, C, 71000247
- Baber, Ambrose, House, 577-587 Walnut St., Macon, 8/14/73, B, C, 73000608
- Burke, Thomas C., House, 1085 Georgia Ave., Macon, 6/21/71, B, C, 71000248
- Cannonball House, 856 Mulberry St., Macon, 5/27/71, A, C, 71000249
  - Central City Park Bandstand, Central City Park, 🛪 Macon, 3/16/72, A, C, 72000361

Cherokee Heights District, Pio Nono, Napier, Inverness, and Suwanee Aves., Macon, 7/08/82, A, C, 82002385

- ✓ Christ Episcopal Church, 538–566 Walnut St., Macon, 7/14/71, C, a, 71000250
- Collins-Odom-Strickland House, 1495 2nd St., Macon, 1/22/79, A, C, 79000698
- ✤Cowles House, 988 Bond St., Macon, 6/21/71, B, C. 71000251
- Cowles, Jerry, Cottage, 4569 Rivoli Dr., Macon, 6/21/71, B, C, b, 71000252
- A Dasher-Stevens House, 904 Orange Ter., Macon, 10/18/72, A, C, 72000362
- Davis-Guttenberger-Rankin House, 134 Buford Pl., Macon, 11/30/73, B, C, b, 73000609
- Valley View, Euharlee Rd., SW of Cartersville, 🕊 Domingos House, 1261 Jefferson Ter., Macon, 6/21/71, B, C, 71000253
  - East Macon Historic District, Roughly bounded by Emery Hwy., Coliseum Dr., and Clinton, Fletcher and Fairview Sts., Macon, 4/01/93, A, C. 93000281
  - ✗ Emerson-Holmes Building, 566 Mulberry St., Macon, 6/21/71, A, C, 71000254
    - Findlay, Robert, House, 785 2nd St., Macon, 1/20/72, B, C, 72000363
  - First Presbyterian Church, 690 Mulberry St., Macon, 9/14/72, A, C, a, 72000364
  - Fort Hawkins Archeological Site, Address Restricted, Macon vicinity, 11/23/77, A, D, 77000410
  - Fort Hill Historic District, Roughly bounded by Emery Hwy., Second St. Ext., Mitchell and Morrow Sts. and Schaeffer Pl., Macon, 4/16/93, A, C, 93000313
  - ★ Goodall House, 618 Orange St., Macon, 5/27/71, A, C, 71000255
  - ⇐ Grand Opera House, 651 Mulberry St., Macon, 6/22/70, A, C, 70000196
  - ✗ Green-Poe House, 841–845 Poplar St., Macon, 7/14/71, B, C, 71000256
  - ➤ Hatcher-Groover-Schwartz House, 1144-1146 Georgia Ave., Macon, 6/21/71, B, C, 71000257
  - ✤ Holt-Peeler-Snow House, 1129 Georgia Ave., Macon. 6/21/71. B. C. 71000258
  - ➤ Johnston-Hay House, 934 Georgia Ave., Macon, 5/27/71, C, NHL, 71000259
  - → Lanier, Sidney, Cottage, 935 High St., Macon, 1/31/72, C, 72000365
  - ★ Lassiter House, 315 College St., Macon, 4/11/72, B, C, 72000366
  - ¥ Lee, W. G., Alumni House, 1270 Ash (Coleman) St., Macon, 7/14/71, B, C, 71000260
    - Macon Historic District, Roughly bounded by Riverside Dr., Broadway, Elm, and I-75, Macon, 12/31/74, A, C, 74000658
    - Macon Railroad Industrial District, Roughly bounded by Fifth, Sixth, and Seventh Sts., Central of Georgia, Southern, and Seaboard RR tracks, Macon, 6/12/87, A, C, 87000977
    - McCrary, DeWitt, House, 320 Hydrolia St., Macon, 3/22/74, A, C, 74000659
    - Mechanics Engine House No. 4, 950 Third St., Macon, 9/13/90, A, C, 90001434
  - Mercer University Administration Building, Coleman Ave., Macon, 8/26/71, A, C, 71000261

- ➤ Militia Headquarters Building, 552-564 Mulberry St., Macon, 4/11/72, A, C, 72000367
- X Monroe Street Apartments, 641-661 Monroe St., Macon, 3/16/72, A, C, 72000368
- \* Municipal Auditorium, 415-435 1st St., Macon. 6/21/71, A, C, g, 71000262
- \* Munroe-Dunlap-Snow House, 920 High St., Macon, 7/14/71, A, C, 71000263
  - Munroe-Goolsby House, 159 Rogers Ave., Macon 1/20/72, A, C, 72000369
- Napier, Leroy, House, 2215 Napier Ave., Macon. 5/27/71, B, C, b, 71000264
- North Highlands Historic District, Roughly bounded by Nottingham Dr., Boulevard and Clinton Rd., Macon, 11/22/93, A, C, 93000297
- Ocmulgee National Monument, 1207 Emory Hwy., E of Macon, Macon, 10/15/66, A, C, D, NPS. 66000099
- Old Macon Library, 652-662 Mulberry St., Macon, 11/26/73, A, C, 73000610
- LOID U.S. Post Office and Federal Building, 475 Mulberry St., Macon, 1/20/72, C, 72000370
- Pleasant Hill Historic District, Roughly bounded by Sheridan Ave. and Schofield St., Madison, Jefferson and Ferguson, and Galliard Sts., Macon, 5/22/86, A, C, a, 86001130
- Railroad Overpass at Ocmulgee, Off GA 49, Macon, 12/18/79, A, C, 79000699
- 🔆 Raines-Carmichael House, 1183 Georgia Ave., Macon, 6/21/71, C, NHL, 71000265
- ✗ Randolph-Whittle House, 1231 Jefferson Ter., Macon. 2/01/72, B, C, b, 72000371
  - Riverside Cemetery, 1301 Riverside Dr., Macon, 4/28/83, C, D, c, d, 83000183
- ★ Rogers, Rock, House, 337 College St., Macon, 1/20/72, B, C, 72000372
  - Rose Hill Cemetery, Riverside Dr., Macon, 10/09/73, A, C, d, 73000611
  - Shirley Hills Historic District, Roughly Senate Pl., Parkview Dr., Curry Dr., Briarcliff Rd., Nottingham Dr., and the Ocmulgee River, Macon, 8/17/89, A, C, g, 89001093
- ✤ Slate House, 931–945 Walnut St., Macon, 1/21/74, A, C, 74000660
  - Small House, 156 Rogers Ave., Macon, 5/27/71, C, b, 71000266
- ¥ Solomon-Curd House, 770 Mulberry St., Macon, 5/27/71, C, 71000267
  - Solomon-Smith-Martin House, 2619 Vineville Ave., Macon, 7/14/71, C, 71000268
- \* St. Joseph's Catholic Church, 812 Poplar St., Macon, 7/14/71, A, C, a, 71000269
  - Tindall Heights Historic District, Roughly bounded by Broadway, Eisenhower Pkwy., Felton and Nussbaum Aves., Central of Georgia RR tracks and Oglethorpe St, Macon, 7/01/93, A, C, 93000587
  - Villa Albicini, 150 Tucker Rd., Macon, 5/16/74, C, 74000661
- Vineville Historic District, GA 247 and U.S. 41, Macon, 11/21/80, A, C, 80000974
- Willingham-Hill-O'Neal Cottage, 535 College St., ¥ Macon, 7/14/71, B, C, 71000270