United States Department of the Interior National Park Service

National Register of Historic Places Registration Form



NATIONAL REGISTER

This form is for use in nominating or requesting determinations of eligibility for individual properties or districts. See instructions in Guidelines for Completing National Register Forms (National Register Bulletin 16). Complete each item by marking "x" in the appropriate box or by entering the requested information. If an item does not apply to the property being documented, enter "N/A" for "not applicable." For functions, styles, materials, and areas of significance, enter only the categories and subcategories listed in the instructions. For additional space use continuation sheets (Form 10-900a). Type all entries. Name of Property <u>Rispin Mansion</u> historic name other names/site number 2. Location N/A not for publication street & number 2200 Wharf Road city, town Capitola zip code 95010 state California Santa Cruz 3. Classification Number of Resources within Property Category of Property Ownership of Property building(s) Contributing private Noncontributing public-local X district buildings site public-State SILES public-Federal structure structures object objects Tota! Name of related multiple property listing: Number of contributing resources previously N/A listed in the National Register _____0_ State/Federal Agency Certification As the designated authority under the National Historic Preservation Act of 1966, as amended, I hereby certify that this nomination literates for determination of eligibility meets the documentation standards for registering properties in the flational Register of Historic Places and meets the procedural and professional requirements set forth in 36 CFR Part 60. In my opinion, the property X meets I rices not meet the National Register criteria. See continuation sheet. California State Historic Preservation Officer State or Federal agency and bureau In my opinion, the property __ meets __ does not meet the National Register criteria. __ See continuation sheet. Signature of commenting or other official Data State or Federal agency and bureau entered in the National Park Service Certification I, hereby, certify that this property is: entered in the National Register. See continuation sheet. determined eligible for the National Register. See continuation sheet. determined not eligible for the National Pegister. removed from the National Register. other. (explain:) Signature of the Keeper Data of Action

6. Function or Use					
Historic Functions (enter categories from instructions)	Current Fund	Current Functions (enter categories from instructions)			
Domestic: Mansion	Vacant/Not in Use				
7. Description					
Architectural Classification (enter categories from instructions)	Materials (en	iter categories from instructions)			
	foundation _	Concrete			
Mission/ Spanish Colonial Revival	walls	Concrete			
		Plaster			
	roof	Tile			
	other				

Describe present and historic physical appearance.

The Rispin Mansion is a 22-room, 10,000-square foot house on a 6.5-acre estate located on the banks of Soquel Creek in the community of Capitola. The house was constructed in 1921 in a Mission/Spanish Colonial Revival style for Henry Allen Rispin, a wealthy oil baron who was responsible for much of the development of Capitola during the 1920s. Built into the side of a hill, the four level house is distinguished by concrete walls with plaster finish, hip and gabled tiled roofs, balustraded terraces, arched portico, and a massive chimney with six flues. The grounds include a concrete pool and fountain, and rock walls and steps. There is also a well house located along Wharf Road at the southwest corner of the property. The mansion was left vacant by one of its owners over 30 years ago, and since that time vandals have stripped off or otherwise destroyed interior features. The grounds have not been maintained and are overgrown with poison oak, weeds, berry bushes, and other vegetation. The building, nevertheless, retains its integrity for the purposes of the National Register. The essential features of the exterior design are intact having suffered no significant alterations or additions.

Major physical characteristics of the mansion include a large bay window which extends from the basement to the fourth level, a gracious entry portico, and ornamental Mediterranean-style windows. The Rispin grounds include a concrete pool and fountain, and rock walls and steps. There is also a well house located along Wharf Road at the southwest corner of the property. The 750 square foot well house has wood shingle siding and was built ca. 1922 in conjunction with the construction of the mansion.

Construction of the mansion was part of Rispin's dream of making Capitola the "Riviera of the New World". Comprised of four levels and two wings, the structure features one main vertical bay extending from the basement to the fourth floor. The exterior is concrete with plaster finish in typical Mediterranean style. The roof is low pitched Spanish tile with hip and gable. The structural system of the building is reinforced concrete.

United States Department of the Interior National Park Service

Section number _____7 Page ____1__

National Register of Historic Places Continuation Sheet

An ent	ry portico	with two patio	s flanking the	living room	and library still
					co on the founth

exists on the third (ground) level. Above the entry portico on the fourth level is a terrace in fair condition. The mansion has several Mediterraneanstyle windows, with ornaments typical of this vernacular.

One of the singular features of the mansion is the chimney with six flues, although there are only five fireplaces. The sixth flue led to a mysterious room - without a fireplace - in the basement, and there is speculation that it was used as a still - a theory consistent with rumors of bootlegging in the mansion.

The mansion's decorative exterior features include rock walls and steps, along with walkways leading to the once exquisitely landscaped grounds. Mediterranean-style pillars surround the portico and balcony above. The courtyard and terraces separate the stairs leading from the portico to the upper garden with its concrete pool and ornamental fountain. Ornate stonework surrounds the windows and arched entryways.

Significant interior features include arched and tiled entries, herringbone patterned oak floors, carved banisters, tiled bathrooms, and massive French windows. Rooms in the four-level floor plan include a living room, dining room, library, kitchen, screened porch, servants' quarters, bedrooms, basement; sub-basement, and secret rooms. These impressive interior features have been either removed, destroyed, or severely damaged by incessant vandalism over the years. The mansion was left vacant by one of its subsequent owners over 30 years ago, and since that time, vandals have stripped off or otherwise destroyed its interior features. The grounds have not been maintained and are overgrown with poison oak, weeds, berry bushes, and other vegetation.

In 1986, the City of Capitola purchased the mansion and began the process of clearing out the weeds and garbage left by vandals. The City has determined that, even with the severe deterioration of the property due to years of neglect, the mansion is structurally sound, and the ravages of time and abuse have had little impact on its historical integrity.

8. Statement of Significance		
Certifying official has considered the significance of this p	roperty in relation to other properties: Statewide Tocally	
Applicable National Register Criteria A XB	C D	
Criteria Considerations (Exceptions)	C D DE DF DG	
Areas of Significance (enter categories from instructions)	Period of Significance	Significant Dates
Development	1921–1929	N/A
	Cultural Affiliation	
	N/A	
Significant Person Rispin, Henry Allen	Architect/Builder	
Magani nens j maari	Unknown	

State significance of property, and justify criteria, criteria considerations, and areas and periods of significance noted above. The Rispin Mansion is significant in the development history of the community of Capitola under Criterion B for the association with Henry Allen Rispin, who resided in the house from 1921 until 1929. Rispin made his first land purchase in Capitola in 1918 and would eventually own and control nearly all of the community until his economic collapse in 1929. He was responsible for transforming a sleepy little summer campground into a year-round seaside tourist attraction.

The Rispin Mansion property represents a period in the historical development of Capitola as a beach resort town. Capitola is strategically located along the state's coastal highway, and Rispin foresaw the potential of this seaside community for year-round tourism and weekend excursions. The 1920s saw the development of better roads, better cars, greater availability of gasoline, and, most importantly, the completion of the Glenwood Highway (Highway 17) in 1923 connecting Santa Cruz County to the valley areas. In fact, street names in Capitola (San Jose, Stockton, Sacramento, Hollister, and Oakland - to name a few) pay tribute to the valley towns and their weekend visitors to Capitola. Henry Rispin had the vision to see the potential of Capitola as a resort community and the resources to provide those amenities which make Capitola such an enjoyable resort area.

"Camp Capitola" existed since 1869 as a simple cottage and tent colony founded by Frederick A. Hihn. Rispin acquired Hihn's holdings in 1918, which included an 18-hole golf course, the beach bandstand and bathhouse, as well as the markets and shops along the Esplanade.

Rispin was a native to Canada and found Capitola through his investments in Denver and San Francisco. He was already familiar with the development potential of this community through his association with the Capitola Heights subdivision, one of the earliest land divisions intended for year-round residents.

United States Department of the Interior National Park Service

National Register of Historic Places Continuation Sheet

Section r	number	8	Page	1
-----------	--------	---	------	---

Rispin was well admired in this seasonal resort town that had grown accustomed to ownership by the wealthy. Katherine Cope Henderson, Hihn's eldest daughter and executor of his estate, felt that it would require "a mastermind, like that of her father," to make Capitola a great success.

The "Rispin Years" began with Rispin's dream of transforming Capitola into the "Riviera of the New World". Rispin promptly renamed the town Capitola-by-the-Sea and soon commenced construction on the 10,000 square foot mansion, a significant architectural landmark located on the banks of Soquel Creek - a site from which Rispin could observe his wharf and beach area.

Rispin quickly made many public improvements, then began to subdivide and sell residential lots. The development of many new cottages attracted more people, with a deeper interest in the town. Rispin was also instrumental in the creation of the Venetian Courts, recognized as the first coastal condominum in the state (constructed in 1925).

Rispin's fortune fell apart with the crash of the stock market and the Great Depression. Rispin sold the resort properties and his personal estate at an auction on Capitola Beach, August 16, 1929. Though his financial reign ended abruptly, Rispin's legacy lives on in the very visible transformation of a sleepy beach camp into the thriving year-round resort that exists today.

9. Major Bibliographical References				
Ponnelicus John C · Chambers S Allen J	r · Schwartz Nancy B. What Style			
Poppelicus, John C.; Chambers, S., Allen Jr.; Schwartz, Nancy B. What Style Is It? A Guide to American Architecture. Washington, D.C.:				
The Preservation Press National Trust for				
the preservation press national trust for	nistoric Preservation, 1903.			
Blumensen, John J G. Identifying Ameri to Styles and Terms, 1600 - 1945. Nashvil State and Local History, 1981.				
Lydon, Sandy; Swift, Carolyn. Soquel Land San Francisco, CA: Lon Litho, Inc., 1978.				
Santa Cruz Sentinel, 1862 to present.				
Previous documentation on file (NPS): preliminary determination of individual listing (36 CFR 67) has been requested previously listed in the National Register previously determined eligible by the National Register designated a National Historic Landmark recorded by Historic American Buildings Survey # recorded by Historic American Engineering Record # 10. Geographical Data Acreage of property 6.5 Acres UTM References A 1.0 59.29.00 4.09.28.20 Zone Easting Northing	Primary location of additional data: State historic preservation office Other State agency Federal agency Local government University Other Specify repository: Zone Easting Northing			
Victor between the test of the	Library Library Library			
See continuation sheet				
Verbal Boundary Description				
	See continuation sheet			
Boundary Justification				
The boundary includes the mansion and surr portion of Soquel Creek which has historic Mansion site.				
(See Legal Description)	See continuation sheet			
11. Form Prepared By				
name/title Robert L. Rivers, Associate Planner				
organization City of Capitola	date 9/15/90			
street & number 420 Capitola	telephone 408-475-7300			
city or townCapitola	0,5010			
5117 VI 1VITII	state <u>CA</u> zip code <u>95010</u>			

Revised by OHP 1/4/91

United States Department of the Interior National Park Service

National Register of Historic Places Continuation Sheet

Section number	9	Page	1				
						 	
Maior Ribl	ingraphic	al Re	ferences	- continued.			

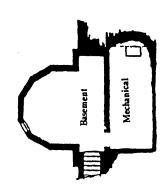
Major Bibliographical References - continued:

Swift, Carolyn. "Rispin: The Myth and the Mystery." The Mid-County Post. September 25, 1990, 23-25.

Watsonville Pajaronian, 1868 to 1925.

2200 Whay Rd.

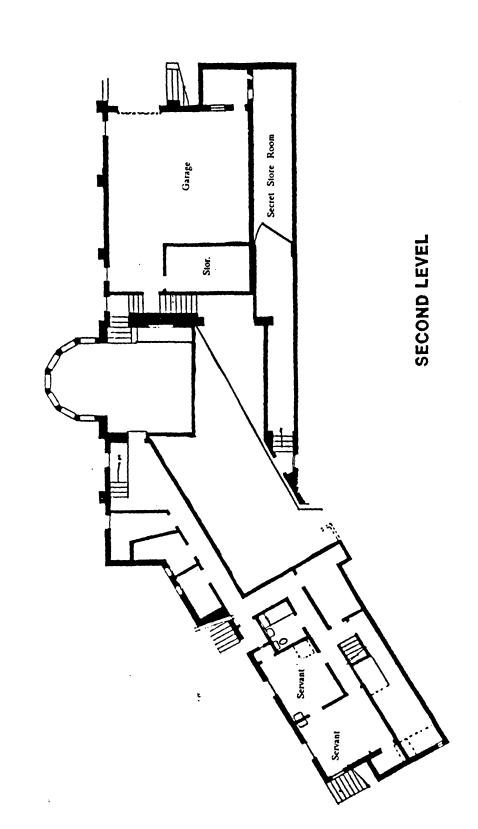
Rispin Mansion Capitola, California



FIRST LEVEL

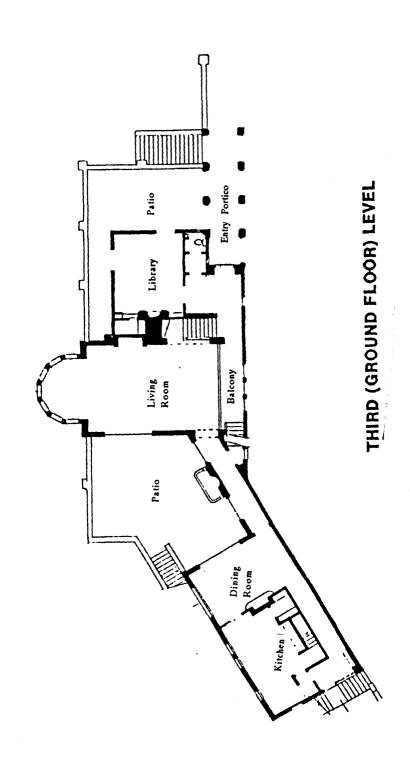
2200 Tellery Ch. Santa Caunty

Rispin Mansion



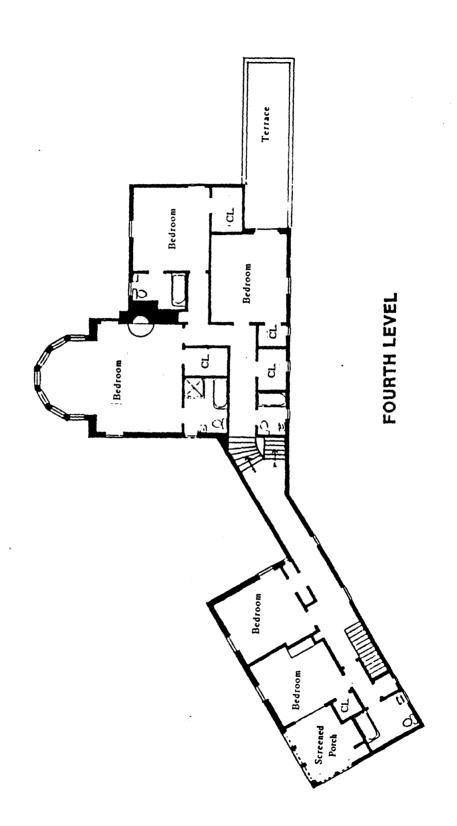
2300 Whay Rd. Santa Cruz County

Rispin Mansion



3300 Ethay Rd. santa Cruz County

Rispin Mansion



Capitola, California

sour coray ra.

GILROY 3 DR. (2) Tox Area Code 3-000 (8) OR. CITY OF CAPITOLA 6 **®** 8 3 CENTER ST

CITY OF CAPITOLA 420 CAPITOLA AVENUE CAPITOLA, CA 95010

Assessor's Map No 35-04
Note - Assessor's Parcel Block 8
City of Capitala
Lot Numbers Shown in Circles. County of Santa Cruz, Calif.
Apr. 1950

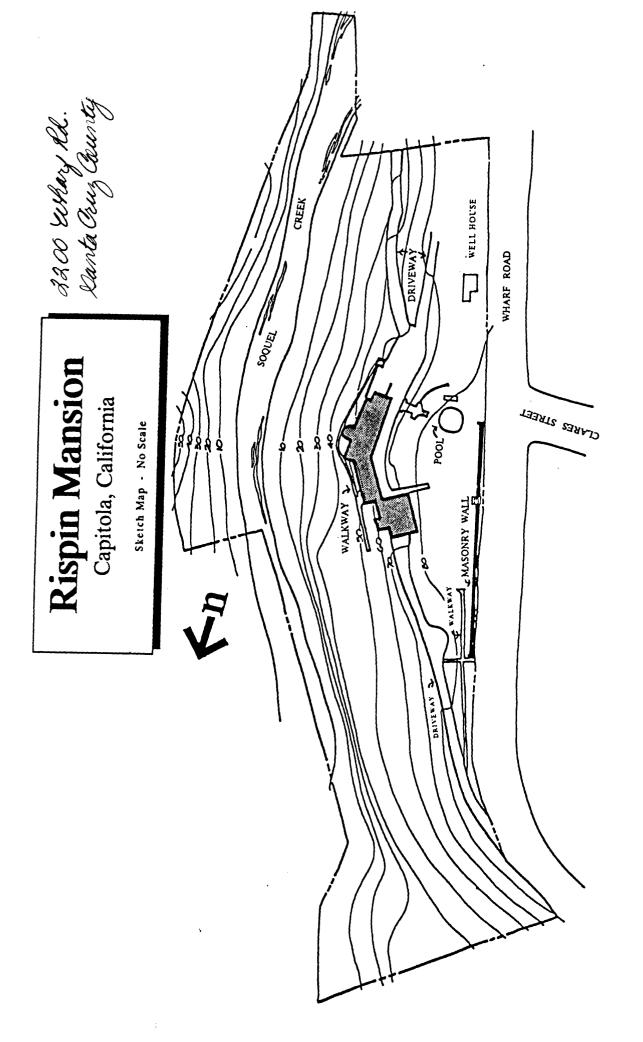
 \equiv

Pack King

35-03 PARCEL MAP V 3-25 6-2-71 (<u>)</u> Assessors Map No. 35-03 City of Capitola County of Santa Cruz, Calif Apr. 1950 Tox Areo Code 3-000 3-004 80,40 /® @/ Note - Assessor's Porcel Block B Lot Numbers Shown in Circles CAPITOLA HEIGHTS ANNO 22230 (2) (B) (3) Q. (8k34) CITY OF CAPITOLA Ser is Silvery City States (3) 8 Bk.33 04 OR TAX PURPOSES ONLY Solution CITY OF CAPITOLA 420 CAPITOLA AVENUE CAPITOLA, CA 95010 KERRELLAND

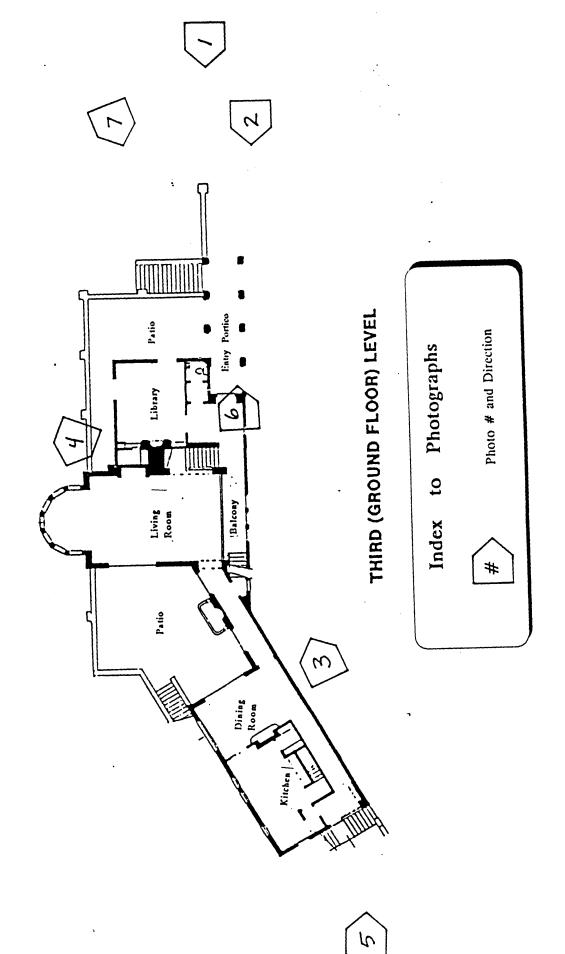
1300 Whay he.

Rispin Mansion Capitola, California



3300 Elbay Rd. Lank Cruz Ceunty

Rispin Mansion



330 Whay ld. WELL HOUSE WHARF RO. Attachment to Thoto Index Rispin Mansion Capitola, California Hachment to The Inches CLARES STREET WALKWAY MASONRY WALL