1. Name of Property

other names/site number

historic name

### United States Department of the Interior National Park Service

DCT 04 1983

REGISTER

## National Register of Historic Places Registration Form

This form is for use in nominating or requesting determinations of eligibility for individual properties or districts. See instructions in *Guidelines* for Completing National Register Forms (National Register Bulletin 16). Complete each item by marking "x" in the appropriate box or by entering the requested information. If an item does not apply to the property being documented, enter "N/A" for "not applicable." For functions, styles, materials, and areas of significance, enter only the categories and subcategories listed in the instructions. For additional space use continuation sheets (Form 10-900a). Type all entries.

Minneapolis Warehouse Historic District

treet & number					
rieer & Hulliber	See Continuat	ion Sheet 2:1		not for publication N/A	
ity, town	Minneapolis			vicinity N/A	
tate Minnesota	code MN	county Hennep	in code 05	zip code 55401	
. Classification					
wnership of Property	Category	of Property	Number of Reso	urces within Property	
x private	build	ing(s)	Contributing	Noncontributing	
public-local	x distri	ct	139	buildings	
public-State	site		-	sites	
public-Federal	struc	ture	3_	structures	
	Object	t		objects	
			142	20 Total	
ame of related multiple pro	operty listing:		Number of contr	buting resources previously	
N/A			listed in the National Register _2		
State/Federal Agency	v Certification				
			Act of 1966, as amended,		
Signature of certifying official Minnesota State H State or Federal agency and In my opinion, the proper	istoric Preserv Dureau Minnesot	ation Officer a Historical So	ciety I Register criteria. See		
Signature of commenting or	other official			Date	
State or Federal agency and	i bureau				
. National Park Service	e Certification			4.000	
State or Federal agency and  National Park Service hereby, certify that this pre	e Certification		827		
. National Park Service	e Certification operty is: Register. ne National ation sheet.	Julius Bye	en)	11/3/49	
hereby, certify that this produced in the National Formula See continuation sheet.  determined eligible for the Register. See continuaddetermined not eligible for	e Certification operty is: Register. ne National ation sheet. or the	Julius Zze	u de la companya della companya dell	11/3/49	

## National Register of Historic Places Continuation Sheet

Minneapolis Warehouse	Historic District,	Hennepin County, MN
Section number2	Page1	

2. LOCATION, street and number.

Roughly bounded by 1st Avenue North, 1st Street North, 10th Avenue and 6th Street.

Historic Functions (enter categories from instructions)	Current Functions (enter categories from instructions) COMMERCE/TRADE/warehouse	
COMMERCE/TRADE/warehouse		
COMMERCE/TRADE/specialty store	COMMERCE/TRADE/specialty store	
INDUSTRY/PROCESSING/EXTRACTION/	INDUSTRY/PROCESSING/EXTRACTION/	
manufacturing facility	manufacturing facility	
7. Description		
Architectural Classification (enter categories from instructions)	Materials (enter categories from instructions)	
		Stone
	foundation _	Stone
Classical Revival	foundation _ walls	Brick
Classical Revival Romanesque		
211111111111111111111111111111111111111		Brick

Describe present and historic physical appearance.

See Continuation Sheets

## National Register of Historic Places Continuation Sheet

Minneapolis Warehouse Historic District, Hennepin County, MN

A STATE OF THE STATE OF	Z	Dogo	1	
Section number .		Page .	_	_

The Minneapolis Warehouse Historic District is a 30 block area located immediately west of downtown Minneapolis and south of the Mississippi River. The district contains 159 buildings and 3 structures and is roughly bounded by 1st Avenue North on the east, 1st Street North on the north, 10th Avenue North on the west and 6th Street North on the south. Only 20 of these 160 buildings have been categorized as noncontributing and of these, 14 are modest one-story structures which do not detract from the overall appearance of the district.

The oldest buildings constructed in the warehouse district were small commercial structures, typically three stories tall. Many were built with storefronts on the 1st floor and hotels or manufacturing space above. As the area developed into the city's warehouse and wholesale district in the 1880s, the size of the buildings dramatically increased and were normally 5 to 7 stories with mill or semi-mill construction. After the turn of the century, massive utilitarian structures were built employing reinforced concrete and structural steel. The Warehouse District has retained its original sense of time and place with four steel bridges still in place, many streets paved with bricks or cobblestones, and with trains passing through daily on original track beds around which the area first developed. Architecturally the buildings include every major architectural style popular during the period of significance from Italianate, Queen Anne and Richardsonian Romanesque to the Classical Revivals and early 20th century Commercial Styles.

The boundaries for the district were determined by the highest concentrated areas of wholesale/warehouse structures as well as by several vacant expanses of land which no longer retain any historic associations. These vacant areas include a large area south of the Mississippi River, a rectangular area south of North 1st Street which once served as a railroad yard, and a vacant "L"-shaped area south of 3rd Street North and west of 2nd Avenue.

For purposes of this description, the buildings and structures in the Minneapolis Warehouse District are arranged numerically in sequence according to their street addresses, first on the streets which run north and south (Hennepin Avenue, 1st Avenue North through 6th Avenue North) and secondly on the streets which run east and west (1st and 2nd Streets North, Washington Avenue North, and 3rd through 6th Streets North). Within this order for those streets that run north and south, the buildings on the west side of the street are listed first, then those on the east side of the street; while for the east—west streets the buildings on the north side of the street are listed first then those on the south side. All properties are considered contributing unless otherwise noted.

# National Register of Historic Places Continuation Sheet

Minneapolis Warehouse Historic District, Hennepin County, MN

Section number \_\_\_7 Page \_\_\_2

Hennepin Avenue -- West side at 1st Street North

1. Historic Name: Wisconsin Central Freight Station

Common Name: Zip Sort
Address: 10 Hennepin Avenue

Architect: Leipold & Turner Date: 1907

Constructed initially for the Wisconsin Central Railroad, this building was later acquired by the Chicago Great Western Railroad. The large rectangular brick and reinforced concrete structure features three stories with a full basement opening directly onto the adjacent railroad tracks. The northern facade curves gently in response to the position of these nearby tracks. A sign advertising the Chicago Great Western Freight Station is still visible on the northern and eastern facades. C.A.P. Turner, noted for his innovative designs in reinforced concrete, served as consulting engineer.

 Historic Name: Seymour Hotel Common Name: 24 On The Avenue Address: 24 Hennepin Avenue

Architect: Christopher A. Boehme Date: 1914

The Seymour Hotel is a two-story brick building featuring a five bay principal facade covered with stone. Ornamentation is confined to decorative lintels over the third story windows and a flat slab projecting cornice with a dentil course. The original storefront has been altered.

 Historic Name: Northrup King & Co. Common Name: Berman Buckskin Company

Address: 26 Hennepin Avenue

Architect: unknown Date: 1894

This five-story warehouse building features a five bay facade designed in a commercial version of the Queen Anne Style. The building is constructed with red brick contrasted with white stone trim and is organized by brick pilasters and a projecting central entry. The window openings on the second through the fourth floors of the middle bay are capped with heavy rusticated stone lintels with carved ornamentation while the windows in the flanking bays are organized as single vertical elements within recessed panels and are capped with round arches. A brick parapet completes the building.

# National Register of Historic Places Continuation Sheet

Minneapolis Warehouse Historic District, Hennepin County, MN

Section number \_\_\_7 Page \_\_3

First Avenue North -- West side from North 1st Street to North 6th Street

4. Historic Name: The Realty Company Warehouse

Common Name: Minneapolis Van and Warehouse Company

Address: 100 1st Avenue North

Architect: Edward S. Stebbins/Cass Gilbert Date: 1889/1902-1906

This three-story orange-colored brick warehouse was first constructed in 1889 and was designed by architect Edward S. Stebbins. However, its present appearance is largely a result of an extensive remodeling done between 1902 and 1906 by Cass Gilbert, who at the time was completing the Minnesota State Capitol in St. Paul. Elements of the Gothic Revival Style are employed on the long, plain facade by organizing small window openings within recessed panels with pointed arches. The third story windows are also capped with similar pointed arches. This approach served to unify the various window heights of the original building. A low pediment completes the structure while original iron gates are still found in place on the ground level.

5. Historic Name: The Rien Tool Manufacturing Company

Common Name: 116 1st Avenue North Address: 116 1st Avenue North

Architect: unknown Date: 1887

This rectangular three-story building constructed of yellow Chaska brick, combines Italianate and Queen Anne features. It is a typical Victorian commercial building of the 1880s. The facade is divided into five bays by pilaster columns and is separated into two distinct storefronts by a slightly projecting central entry. Details include rusticated stone banding which occurs on the pilaster columns and joins the window sills and hoods, checkerboard panels between the 1st and second floor and a dentil course at the cornice. The original storefront has been extensively altered.

6. Historic Name: The Hennepin Steam Laundry Common Name: Ritter Suppes Plautz ARCHITECTS LTD

Address: 120 1st Avenue North

Architect: Orff Brothers Date: 1884

This three-story yellow brick store and warehouse was constructed at a cost of \$35,000 in 1884. The facade is divided into three bays by pilaster columns and features Romanesque and Queen Anne elements. These details include checkerboard lunettes above the third story windows and a heavy cornice with recessed brick ornamentation. The original storefront has been extensively altered.

## National Register of Historic Places Continuation Sheet

Minneapolis Warehouse Historic District, Hennepin County, MN

Section number \_\_\_7 Page \_\_4

7. Historic Name: Parke Davis & Co. Common Name: 246 1st Avenue North Address: 246 1st Avenue North

Architect: unknown Date: 1887/1910

This two-story brick store was built as a one story building in 1887 with the second story added in 1910. The building reflects the 1910 addition since the first floor has been completely altered. The second story is constructed with Roman Brick and is defined by corner quoins and contains three windows with segmental arches. A flat cornice with sawtooth corbels terminates the building.

8. Historic Name: commercial building

Common Name: Hoff-Williamson Stamp Co./Northwestern Artificial

Limb Company

Address: 248-250 1st Avenue North

Architect: unknown Date: 1886/1904

This two-story brick store building features a double store front which is largely a result of a 1904 addition. It is without ornamentation other than stone sills and lintels and a flat bracketed cornice. The storefronts have been altered.

 Historic Name: Gluek Brewing Company Common Name: Design Syndicate Inc. Address: 254 1st Avenue North

Architect: Christopher A. Boehme Date: 1912

The Gluek Brewing Company building is a two-story brick structure with simple classical details and large window openings. A semicircular transom is placed above the building's entrance which is also flanked by doric pilasters. A parapet with recessed panels is placed above a cornice which features a dentil course.

## National Register of Historic Places Continuation Sheet

Minneapolis Warehouse Historic District, Hennepin County, MN

Section number \_\_\_\_7 Page \_\_\_5

10. Historic Name: The Commercial Building Common Name: The Commercial Building

Address: 256 1st Avenue North Architect: Charles Sedgwick

Date: 1902

The four-story brick Commercial Building combines elements of the Art Nouveau Style, as seen in its entrance, with the Commercial Style as seen in the building's straightforward design with large window openings. The first story is defined by corner piers with articulated brick quoins and cast iron columns. The entrance is framed by two short octagonal columns of rather severe entasis with stylized Ionic capitals. A limestone lintel rests on the columns and the word "Commercial" is carved on the face in relief. The upper stories contain no ornamentation other than limestone sills which run unbroken across the facade to the projecting corner piers. A fifth story was removed after a 1958 fire. The building was constructed by a group of Minneapolis businessmen for rental office space and has been used continuously as such.

11. Historic Name: Langdon Building Common Name: 300 1st Avenue North Address: 300 1st Avenue North

Architect: W. H. Dennis Date: 1887

The Langdon Building is an impressive five-story brick and stone warehouse designed in the Richardsonian Romanesque Style with elaborate terra cotta ornamentation and finely detailed brickwork. The square building features two principal six bay facades with emphasis on a prominent corner pavilion with an ornate terra cotta shield. The first and second stories contain large window areas which are framed by round brick arches resting on stone piers. The arches are decorated with a terra cotta mold which includes snarling lion heads and foliated designs. A decorative letter "L" in a foliated circle also appears. The upper stories are organized by brick pilasters which extend beyond the roofline of the building. The cornice consists of a series of semi-circular corbelled arches and the parapet contains recessed brick panels and further terra cotta ornamentation.

This building was originally owned by Robert Bruce Langdon and leased for many years to the George R. Newell Company. Newell came to Minneapolis in 1866 and soon entered the grocery business. In 1870 he became a partner in the firm of Stevens, Morse and Newell, a wholesale grocery firm. After a succession of partners, the firm became the George R. Newell and Company in 1882. For years the company occupied a building at 9, 11, and 13 Washington Avenue North but in 1881 moved to Washington and First Avenue North only to again outgrow their quarters and move to the large warehouse at 300 lst Avenue North. In 1923 the firm expanded its facilities and built a warehouse at 601 North 3rd Street, also within the Warehouse District. The George R. Newell Company eventually became the Super Value Chain.

## National Register of Historic Places Continuation Sheet

Minneapolis Warehouse Historic District, Hennepin County, MN

Section number \_\_7 Page \_\_6

The building has been recently renovated to include offices and a restaurant and features an impressive five-story marble tiled atrium. The Preservation Alliance of Minnesota has accepted a facade easement donation; the first use in Minneapolis of this preservation method.

12. Historic Name: Kingman Building

Common Name: G & G Manufacturing and Souvenir Company

Address: 314 1st Avenue North

Architect: Long and Kees Date: 1886

The Kingman Building warehouse is a four-story deep red brick and stone building designed in a commercial adaption of the Queen Anne Style. Although the ground floor has been altered, the upper stories are in original condition with finely executed details in brick and stone. The upper three stories are divided into bays by five brick piers which extend their tapered ends beyond the roof line and which employ curved bricks at the pier corners. The windows, which are original 3/3 panes, are separated by decorative brick panels with inset geometric designs. The fourth story windows are rounded with glazed brick arches and above the arches is more decorative brickwork. An ornate panel of carved stone is placed on each pier and between the arches.

13. Historic Name: warehouse building Common Name: Fine-Line Music Cafe Address: 318-322 1st Avenue North

Architect: William Channing Whitney Date: 1903

This brick building was first designed as a four-story wholesale store in 1903. Two stories were added in 1910 and a one-story addition was made to the north in 1912. The second and third stories are composed of three large windows with brick surrounds while the fourth through the sixth stories consist of bands of six windows enclosed by an ornamental brick frame. A Renaissance Style cornice completes the building. The building has been recently restored.

# National Register of Historic Places Continuation Sheet

Minneapolis Warehouse Historic District, Hennepin County, MN

Section number \_\_\_\_7 Page \_\_\_\_7

14. Historic Name: Wyman Partridge & Company

Common Name: Wyman Building Address: 400 lst Avenue North

Architect: Long & Kees Date: 1896

The seven-story Wyman Partridge & Company wholesale building was built at a cost of \$250,000 and combines elements of the Renaissance Revival Style with Neo-Classical features. The ground story has large windows and fluted Doric columns and is surmounted by a Doric frieze with triglyths and metopes and a dentilated cornice. The upper stories are organized by brick pilasters that terminate in arches above the sixth story semicircular windows. The attic story is composed of Ionic columns and patterned brick areas which separate the bands of windows. Bands of ornate terra cotta decorate both the first and second stories and a broad cornice terminates the building. A similar addition extended the building to the west in 1910. The 4th Street entrance still contains an original floor mosaic with the Wyman Partridge & Company logo.

The jobbing of dry goods in Minneapolis began with the formation of the firm of Wyman and Mullen in 1874. This young concern occupied a single floor of warehouse space but quickly expanded and built facilities at 214 and 216 Hennepin Avenue. After several partnership changes the firm became the Wyman Partridge and Company in 1890 and occupied a large warehouse at 1st Avenue North and 2nd Street. In 1896 their building at 400 1st Avenue North was constructed but later construction included a warehouse at 7th Street and 3rd Avenue North, a factory on 1st Avenue North near 7th Street, the Wyman Partridge & Company Building on 5th Street North and other warehouses were leased as well. By 1908 the company operated the largest dry goods business north of Chicago.

15. Historic Name: North Star Boot & Shoe Company

Common Name: Kickernick

Address: 416-430 1st Avenue North Architect: Hayes and Spaulding

Date: 1896/1902

The North Star Boot and Shoe Company wholesale factory and warehouse building was first constructed in 1896 and designed by Hayes and Spaulding in the Renaissance Revival Style. A similar addition was made in 1902 to the northern portion of the site by F.B. & L.L. Long, although the upper stories of the addition were organized by window reveals into vertical bands. The tri-part facade features striated brick on the first and second stories and a prominent cornice. Brick voussiors are utilized in the keystoned arched entrances.

# National Register of Historic Places Continuation Sheet

Minneapolis Warehouse Historic District, Hennepin County, MN

Section number \_\_\_\_7 Page \_\_\_8

16. Historic Name: McDonald Brothers Company

Common Name: Butler North

Address: 500-514 1st Avenue North

Architect: Long and Long Date: 1900

The McDonald Brothers Building is a straightforward six-story structure designed in the Renaissance Revival Style. The heavy lower level has banded brick piers which are separated by large windows and are capped by a projecting cornice. The second through fifth floors have regular window openings decorated only by stone sills. The sixth floor rests on a projecting molding and is capped by a prominent metal cornice with dentils and modillions. An eight-story addition at 115 North 5th Street was designed by Long, Lamoreaux and Long in 1909. This building, while compatible with the Renaissance Style of the original structure, features a loggia with Doric columns on the top story.

This building was occupied for many years by the McDonald Brothers, a wholesale grocery and glassware concern.

17. Historic Name: Butler Brothers Building

Common Name: Butler Square
Address: 518 lst Avenue North

Architect: Harry Wild Jones Date: 1906

The elegant Butler Brothers Building is a large ning-story wholesale warehouse which occupies half a city block. The exterior is constructed with a deep wine-red brick with a semi-glazed finish in the basement and the parapet. A brick band is placed above and below the second story to give the building a strong horizontal expression. Above this window openings are organized as vertical elements through the use of recessed brick spandrals and pointed Gothic arches at the top floor. A corbelled parapet with geometric ornamentation caps the building. The building was the first to undergo renovation in the Warehouse District. The interior of this successful conversion is now organized around an eight-story atrium with the original heavy wood timbering cleaned and left in place. The Butler Brothers Building is listed individually on the National Register.

The Butler Brothers Company was one of the largest wholesalers of general merchandise in the United States. The firm began in Boston in 1877 and established branches in New York, Chicago, St. Louis, Minneapolis and Dallas. Apparently, the Minneapolis business community conducted negotiations with the Butler Brothers Company to attract them to Minneapolis. Their 500 page catalogue contained 40,000 items.

## National Register of Historic Places Continuation Sheet

Minneapolis Warehouse Historic District, Hennepin County, MN Section number 7 Page 9

First Avenue North -- East side from North 1st Street to North 5th Street

18. Historic Name: Martin Brothers Company

Common Name: Lerner Building Address: 241 1st Avenue North

Architect: Lindstrand Almars Date: 1917

Built on the site of an 1894 building by Long & Kees, this brick warehouse is designed in a simple Neo-Classical Revival Style. Four monumental pilasters of striated brick organize the facade into an entrance bay as well as two flanking bays. The flanking bays are further organized by column-like mullions which extend from the first floor through the second story. Recessed metal spandral panels with garlands and swags separate the first and second stories while the remaining spandrals contain patterned brick.

### National Register of Historic Places Continuation Sheet

Minneapolis Warehouse Historic District, Hennepin County, MN

Section number 7 Page 10

19. Historic Name: The Hooker Building Common Name: 315 1st Avenue North Address: 315 1st Avenue North Architect: F.B. Long & Company

Date: 1884

The first three stories of the Hooker Building wholesale store are incorporated within three archways which terminate above the third story semicircular windows. The fourth story has three groups of round windows with finely detailed arches and the fifth has corresponding groups of windows framed by decorative Queen Anne Style brickwork. A corbelled cornice terminates in a series of recessed arches. The building is currently being restored.

20. Historic Name: The Burd Building Common Name: The Burd Building Address: 319 1st Avenue North

Architect: Long & Long Date: 1907

The five-story Burd Building is a narrow, rectangular brick structure designed in a simple Commercial Style. Pilaster columns divide the upper floors of this warehouse into four bays which are further defined by recessed spandrals. The original name of the building is still in place within an inset panel above the fifth story and is emphasized by an egg and dart molding.

21. Historic Name: commercial building Common Name: Relax Sight and Sound

Address: 321 1st Avenue North

Architect: unknown Date: 1905

This two-story brick store is distinguished by simple classical detailing such as a frieze with a geometric design above the second floor windows and a dentil course below the corbelled cornice. The storefront has been infilled.

Historic Name: warehouse building 22. Common Name: 323 & 325 1st Avenue North

Address: 323 & 325 1st Avenue North

Architect: L.E. Jepson Date: 1906

Constructed as two separate buildings within a unified design, this twostory brick warehouse building features second story windows placed within recessed panels with an inset cross placed above each window. The building terminates with a corbelled cornice with a dentil course. The storefronts and windows have been infilled.

# National Register of Historic Places Continuation Sheet

Minneapolis Warehouse Historic District, Hennepin County, MN

Section number \_\_\_\_7 Page \_\_\_11

23. Historic Name: Stearn Building

Common Name: American Surplus Store

Address: 327 1st Avenue North Architect: Kees & Colburn

The Stearn Building is a two-story brick, stone and terra cotta store and office building designed in the Neo-Classical Style. The facades are divided into bays by alternating stone and brick pilasters with Ionic capitals. A pediment is placed above the entrance on 1st Avenue North. A projecting cornice completes the building.

Date: 1904

24. Historic Name: P.F. Laum & Sons Common Name: 415 1st Avenue North Address: 415 1st Avenue North

Architect: Boehme & Cordella Date: 1903

This four-story Renaissance Revival Style building features a balanced symmetrical facade of brick and stone. The arched entrance is flanked by pilasters with composite capitals and is surmounted by a broken pediment with a large cartouche. The upper stories are connected by vertical reveals and brick panels which terminate in arches over the fourth story semicircular windows. The original windows have been replaced. The first floor of this building provided retail space while the upper stories served as a cigar factory.

Second Avenue North -- West side from North 1st to North 3rd Streets

25. Historic Name: Williams Hardware Company Common Name: International Design Center

Address: 100 2nd Avenue North

Architect: F.B. Hart Date: 1890

This exuberant four-story brick and stone warehouse combines elements from the Romanesque Revival and Queen Anne Styles. The projecting entrance of the seven bay facade features a massive circular stone arch with a keystone with the year 1890. The second and third stories contain double hung windows with transoms and rusticated stone lintels while the fourth story windows are arranged in groups of three with semicircular arches and window hoods. The semicircular arches are repeated in an elaborate corbelled cornice and recessed panels are placed in the parapets. The name of one of the original owners, "Seymour", appears in relief on the cornice carved in stone. A non-contributing loading dock was added in 1952.

# National Register of Historic Places Continuation Sheet

Minneapolis Warehouse Historic District, Hennepin County, MN

Section number \_\_\_\_7 Page \_\_\_\_12

This building had been long associated with the Williams Hardware Company, wholesalers of iron and steel, carriage and wagon stock, and mine and mill supplies. The company was organized as a joint stock venture in 1896, having originated in 1861 by Joshua Williams. The building is currently occupied by the International Design Center.

26. Historic Name: Gehl Company Common Name: Gehl Company Address: 212 2nd Avenue North

Architect: E.J. Beechetti Date: 1950

This is a small one-story brick building. It does not date within the district's period of significance and is considered noncontributing.

27. Historic Name: commercial building Common Name: 254 2nd Avenue North Address: 254 2nd Avenue North

Architect: unknown Date: ca.1900

This utilitarian brick building consists of both a one-story and a twostory section. The original openings are all segmentally arched and both sections feature a corbelled cornice.

Second Avenue North -- East side from Washington Avenue to 5th Street North

28. Historic Name: Parke Davis & Company Common Name: 245 2nd Avenue North Address: 245 2nd Avenue North

Architect: Bard & Vanderbilt Date: 1936

A series of brick piers organize the facade of the Parke Davis & Company building into an entrance bay with emphasis on the vertical and three additional bays. The building does not date within the district's period of significance and is considered noncontributing.

# National Register of Historic Places Continuation Sheet

Minneapolis Warehouse Historic District, Hennepin County, MN

Section number \_\_\_\_7 Page \_\_\_\_13\_\_\_

29. Historic Name: F.B. Scott Wholesale Grocery

Common Name: 419 2nd Avenue North Address: 419 2nd Avenue North

Architect: Bertrand & Chamberlain Date: 1910

The F.B. Scott Wholesale Grocery is a simple three-story brick building distinguished by a corbelled cornice with inset Greek crosses.

Third Avenue North -- West side from 1st Street to 6th Street North

30. Historic Name: commercial building

Common Name: Renco

Address: 116 3rd Avenue North

Architect: Jepson Bros. Date: 1888

The facade of this three-story brick store building is divided into six bays by pilasters which run the full height of the building. Paired windows with stone sill courses are grouped within each bay on the second and third floors and are capped with segmental arches with molded hoods. The storefront has been altered and the upper floors obscured by a loosely constructed metal screen, thus this building is considered to be noncontributing.

31. Historic Name: warehouse building

Common Name: Hillman Mechanical Equipment Inc.

Address: 126 3rd Avenue North

Architect: None Date: 1894

This one-story utilitarian warehouse building features an irregular facade with various openings capped with segmental arches. The rectangular building terminates with a simple corbelled cornice. Several modern additions have been made to the rear although they do not detract from the overall appearance of the building.

# National Register of Historic Places Continuation Sheet

Minneapolis Warehouse Historic District, Hennepin County, MN

Section number \_\_\_\_7 Page \_\_\_\_14

32. Historic Name: The Minneapolis Street Railroad Company Common Name: Cobblestone Antiques/Colonial Warehouse

Address: 200-218 3rd Avenue North

Architect: Dunnell & Elliott Date: 1885-1909

The Minneapolis Street Railroad Company consists of a series of buildings designed between 1885 and 1909 which are integrated within a common facade. The original Romanesque Style design created a series of two-story arched bays which contain multi-paned windows and a post placed in the center of each arch. Above each bay are three round arched windows. The top two stories resulted from a later addition and added three segmentally arched windows to each bay.

33. Historic Name: Moline, Milburn & Stoddard Company

Common Name: Cobweb Antiques Address: 250 3rd Avenue North

Architect: Joseph Haley Date: 1886/1902

Listed individually on the National Register, the Moline, Milburn and Stoddard Company warehouse is a six-story, rock-faced limestone building designed in the Commercial Style. Built in 1886, this date may be found on the right hand parapet of the 3rd Avenue facade. The primary design feature of this building is the rhythmic placement of simple, unornamented windows on both the 3rd Avenue and 3rd Street facades. Sills and lintels are used as belting courses that define the storiation. The simplicity of the design is unusual for the period. A three-story addition faithful to the original design and material, was made in 1902, apparently by Kees and Colburn.

The building was originally occupied by the Moline, Milburn and Stoddard Company, wholesalers of agricultural implements. The corporation was made up of a combination of three great manufacturing concerns, The Moline Plow Company of Moline, Illinois, the Milburn Wagon Company of Toledo, Ohio and the Stoddard Manufacturing Company of Dayton, Ohio. Later the National Biscuit Company occupied the building and used it primarily as a bakery and warehouse. During this period brick bake ovens were constructed on the fifth and sixth stories. The building later served as a wholesale warehouse for the F.C. Hayer Company.

# National Register of Historic Places Continuation Sheet

Minneapolis Warehouse Historic District, Hennepin County, MN

Section number \_\_\_7 Page \_\_\_15

34. Historic Name: Crane Building

Common Name: Bauer Cycle Supply/Ruby's Cabaret

Address: 400 3rd Avenue North

Architect: F.A. Clark Date: 1885 & 1895

The Crane building consists of two separate structures, one built in 1885 and an adjacent building constructed in 1895. However, modifications to unify the facades were made in 1908 by the firm of Bertrand and Chamberlain. The resulting Romanesque Revival Style building features brick and stone pilasters on the first floor and windows with segmental arches on the second and third floors. The fourth story windows have round arches and connecting molded hoods. A medieval style corbelled cornice with a series of pointed arches completes the building. The Crane Co. was a regional distributor of plumbing supplies.

35. Historic Name: Dakota Packaging Common Name: Berg Bag Company Address: 410 3rd Avenue North

Architect: unknown Date: ca.1884

This four-story building is divided into three bays with brick pilaster strips. Decorative elements include stone lintels and recessed panels in the spandrals. A corbelled cornice and parapet complete the building. An identical two bay version of this building is found at 418 3rd Avenue North.

36. Historic Name: Luther Ford & Company

Common Name: Dublin Advertising Photography

Address: 414 3rd Avenue North

Architect: unknown Date: 1924

This four-story brick and reinforced concrete warehouse was built in 1924 but its massing and proportion were inspired by identical neighboring buildings constructed in the 1880s. The facades are all organized by pilaster strips and have identical cornices and parapets. This building retains its industrial sash.

# National Register of Historic Places Continuation Sheet

Minneapolis Warehouse Historic District, Hennepin County, MN

Section number \_\_\_\_7 Page \_\_\_\_16

37. Historic Name: Fairfax-Parson Produce Company

Common Name: 418 3rd Avenue North Address: 418 3rd Avenue North

Architect: unknown Date: 1884

This four-story brick building is a two bay version of the building at 410 3rd Avenue North. Identical design elements include brick pilasters, stone lintels, a corbelled cornice and parapet. Original cast iron beams are in place above the first story storefront.

Third Avenue North -- East side from 1st Street North to Washington Avenue

38. Historic Name: Mother's Macaroni Common Name: Nikki's Cafe and Bar

Address: 107 3rd Avenue North

Architect: F.B. Hart Date: 1889

The massing and proportion of this three-story store and tenement is typical of buildings constructed in the Warehouse District in the 1880s but its architectural details have been marginally obscured by a subsequent stucco coating.

39. Historic Name: The Minneapolis Threshing Machine Company

Common Name: Electronic Center Address: 127 3rd Avenue North

Architect: Long & Long Date: 1901

This three-story rectangular brick building retains original design integrity on the second and third floors. These upper stories are defined by paired windows set within brick frames which organize the openings into vertical elements. The first story had been infilled but is presently being restored.

# National Register of Historic Places Continuation Sheet

Minneapolis Warehouse Historic District, Hennepin County, MN

Section number \_\_\_\_\_7 Page \_\_\_\_\_17

40. Historic Name: Gluek Brewing Company

Common Name: Monte Carlo Club Address: 219 3rd Avenue North

Architect: Boehme & Cordella Date: 1910

The Gluek Brewing Company is a simple two-story brick building with a secondary cornice over the first floor and flat segmental arches with keystones over the second story windows. The original storefront has been altered and the cornice removed.

#### Fourth Avenue North

41. Historic Name: Chicago St. Paul Minneapolis and Omaha Railway

Company Depot

Common Name: Chicago St. Paul Minneapolis and Omaha Railway

Company Depot

Address: 56 Fourth Avenue North

Architect: unknown Date: 1880-1928

The Chicago St. Paul Minneapolis and Omaha Railway Company Depot was the main shipping and receiving center for "Implement Row" and grew with the city's implement trade. From a one-story structure measuring about 330 feet long in 1885, the depot expanded by 1901 into an 800-foot two-story complex. In 1928 another 270 feet was constructed at the building's northern end. This large utilitarian two-story brick building is defined by two portions, an office with three stepped gables and the freight house with large overhangs to protect cargo from the weather. The building has been converted into residential units.

42. Historic Name: Bridge No. (726) L8898
Common Name: Bridge No. (726) L8898
Address: 4th Avenue North between 1st and 2nd Streets North
Architect: Pennsylvania Steel Company
Date: 1891

The 4th Avenue North Steel Low Truss Bridge spans the Burlington Northern Railroad trackbed between 1st and 2nd Streets North. The bridge is a riveted, steel, low truss built in 1891 which rests on massive stone piers. It is 47 feet long and supports an asphalt roadway 38 feet wide.

# National Register of Historic Places Continuation Sheet

Minneapolis Warehouse Historic District, Hennepin County, MN

Section number \_\_\_\_7\_\_ Page \_\_\_18\_\_

### Sixth Avenue North

43. Historic Name: George R. Newell & Company

Common Name: Falk Paper Co. Address: 300 6th Avenue North Architect: Walter H. Wheeler

Date: 1923

The George R. Newell & Company wholesale grocery constructed this building in 1923 after outgrowing its building at 300 1st Avenue North. The exposed skeletal frame of the five-story building is essentially post and beam construction executed in concrete. This utilitarian building contains no decorative features.

### First Street North -- From Hennepin Avenue to 8th Avenue North

44. Historic Name: commercial building

Common Name: House of Forms Address: 20 1st Street North

Architect: unknown Date: 1913

This is a simple one-story brick building with minimal ornamentation. The original storefront has been infilled.

45. Historic Name: hotel/restaurant Common Name: 28 1st Street North

Address: 28 1st Street North

Architect: unknown Date: 1881

This simple two-story brick building features a Queen Anne style metal cornice with bracketed finials. Lintels above the second story windows are of cast stone with decorative designs. The original storefront remains intact.

# National Register of Historic Places Continuation Sheet

Minneapolis Warehouse Historic District, Hennepin County, MN

Section number \_\_\_7 Page \_\_\_19

46. Historic Name: Market Hotel

Common Name: 30 1st Street North Address: 30 1st Street North

Architect: Newhausen Date: 1888

The Market Hotel is the second building of the same name built on this site by John Heinrich. A two-story frame building housing a meat market was constructed in 1867 but was replaced by this four-story buff-colored brick building in 1888. The building was appropriately named the Market Hotel after the large City Market at the corner of Hennepin Avenue and 1st Street North. The major design influence is a commercial derivative of the Queen Anne Style. This is expressed in decorative brick pilaster strips which divided the facade into three bays and horizontal brick bands that indicate the floor levels. Historic photographs reveal several other Queen Anne design elements including a second floor oriel window and a curved metal parapet, both of which have been removed. Alterations have also been made on the first floor storefront and numerous window openings. The east side of the building features a dumbbell plan on the once zero lot line to allow light and ventilation. Until recently the hotel enjoyed the distinction of being the only hotel of the era to retain its original function. The building is presently being restored.

47. Historic Name: Foster House Common Name: No Name Gallery Address: 100 1st Street North

Architect: unknown Date: 1882-1886

The Foster House is a three-story brick building 30 feet wide and approximately 140 feet deep, built in the commercial Italianate Style. It features narrow windows capped by round or segmental arches which are symmetrically arranged within recessed panels. The panels are formed by slightly raised brick pilaster strips connected by belt courses. The building has undergone few alterations and retains its original storefront and windows.

S.E. Foster was advertising his trade as a blacksmith in St. Anthony newspapers as early as 1851. He erected a blacksmith shop on this site in the mid-1860s but replaced it with a three-story brick store in 1884. Two years later he converted the store into a 35-room hotel known as the Foster House. A 58-foot-long addition was made to the rear of the hotel in 1886 and first rented to a carriage manufacturer and later in 1891 to a cold storage unit. Although the Foster House remained an operating hotel until the turn of the century, by 1905 the entire building was being used for industrial purposes.

## **National Register of Historic Places** Continuation Sheet

Minneapolis Warehouse Historic District, Hennepin County, MN

Section number \_\_\_7 Page \_\_\_20

48. Historic Name: Chicago House Hotel

Common Name: The Design Partnership Ltd.

Address: 124 1st Street North

Architect: Carl F. Struck Date: 1884

The Chicago House Hotel is a three-story red brick building constructed in 1884 to provide inexpensive lodging for men. The hotel's first owner was Herman Busche, a coppersmith whose workshop once stood at the rear of the building. Built in the Queen Anne Style, the hotel's decorative elements include segmented brick and stone arches that cap the second and third floor windows, creating a polychromatic effect. These arches are connected by stone blocks to form a horizontal string course which is repeated at both the sill and meeting rail levels. Inset panels of carved stone are also placed at the second floor level. The building is topped by a gabled cornice of galvanized metal which is supported by brackets of red brick. Although the facade features its original I beam, the storefront has been replaced. The building now houses an architectural firm.

Historic Name: shop/warehouse 49.

Common Name: Raynor Overhead Doors

Address: 126 1st Street North

Date: ca.1950 Architect: unknown

This is a noncontributing one-story brick building with a stepped gable facade.

50. Historic Name: Northwestern Hide & Fur Company

Common Name: Coal Burning Distributors Company

Address: 200 1st Street North

Date: 1881, 1902 Architect: unknown

This two-story symmetrical brick building designed in a vernacular style features a five bay facade with all openings capped by segmented brick arches with projecting hoods. A brick band connects all windows on the second floor. A similar addition was constructed to the rear in 1902 with pilasters handled like quoins or stepped blocks.

## National Register of Historic Places Continuation Sheet

Minneapolis Warehouse Historic District, Hennepin County, MN

Section number \_\_\_7 Page \_\_\_21

51. Historic Name: Hennepin Hotel

Common Name: Boarman & Associates

Address: 206 1st Street North

Architect: Attributed to F. B. Hart Date: 1888

The Hennepin Hotel is a three-story brick and stone building with a four bay facade. Its principle design feature is a series of segmented arches with raised hoods executed in the Queen Anne Style. The building is currently being renovated.

52. Historic Name: Berman Brothers Common Name: Ribnick Building Address: 224 1st Street North

Architect: Kimball Date: 1884

Since its construction in 1884, this building has provided warehouse space for a variety of manufacturers including products such as farm machinery, paints and varnishes and hotel supplies. However, the building's closest association has been with the hide and fur industry having been occupied by two major firms, Berman Brothers and John Mack and Company. The design of this brick and stone building is a commercial adaption of the Queen Anne Style. The prominent features of this two bay facade are two Palladian window groups capped by elliptical segmented arches with rusticated keystones. Decorative brick banding above the second floor windows and stone courses on the pilaster strips suggest the building's original storefront which has been replaced. The original cornice appears to have been removed. A 1988 onestory addition along the west facade incorporates design features similar to the original building.

53. Bridge No. (726) L8899
Common Name: Bridge No. (7260 b8899
Address: 1st Street North between 8rd and 4th Avenues
Architect: Great Northern Railroad
Date: 1891

The 1st Avenue North Truss Bridge spans the Burlington Northern railroad tracks between 3rd and 4th Avenues North. The bridge is a steel, riveted, Pratt through truss built in 1891. It is 108 feet long and supports an asphalt roadway 36 feet wide.

## National Register of Historic Places Continuation Sheet

Minneapolis Warehouse Historic District, Hennepin County, MN

Section number \_\_\_\_7 Page \_\_22

54. Historic Name: Lindsay Brothers Building Common Name: Lindsay Brothers Building

Address: 400 1st Street North

Architect: Harry Wild Jones Date: 1895

Virtually unchanged since its construction in 1895, the Lindsay Brothers Building was the sole surviving warehouse operating on "Implement Row" until 1986 when a conversion to residential units was begun. The Lindsay Brothers Company traces its beginning to Fox Lake, Wisconsin, where the five Lindsay brothers began selling farm implements on their farm after the Civil War. William Lindsay and another brother, Edward, formed an implement wholesale business in Milwaukee in 1868 which they called Lindsay Brothers, Milwaukee. Thomas Lindsay moved to Minneapolis in 1865 and eventually worked as a salesman for the Milwaukee firm. The firm of Lindsay Brothers was formed in 1886 by Thomas, who became General Manager, and William Lindsay, who financed the business although he never moved to Minneapolis. A number of cousins joined the firm and later William's son, James, became the head of the Minneapolis firm. James' son, Hugh, is the present owner.

The first Lindsay Brothers warehouse in Minneapolis was built in 1886 at 219 Washington Avenue North. By the next year they had outgrown their quarters and built a new warehouse at 105-106 3rd Avenue North. In 1891 the warehouse and store were destroyed by fire. The building was rebuilt and business continued there until 1894 when land was purchased for their present building.

Lindsay Brothers sold an enormous variety of agricultural implements and vehicles and eventually expanded their operations to include plumbing and heating supplies. They now have branch offices in Sioux Falls, Omaha, Des Moines, Fargo, Minot, and Mason City. The firm was unique in that unlike much of their competition, they never became a branch house of a single manufacturer. By actively seeking specialized and innovative products, Lindsay Brothers has become the largest independent farm implement wholesaler in the United States.

# National Register of Historic Places Continuation Sheet

Minneapolis Warehouse Historic District, Hennepin County, MN

The Lindsay Brothers Building is a five-story brick structure whose overall composition results from a series of repetitious Gothic arches. The massing and proportions, however, were inspired by H.H. Richardson's Marshall Field Wholesale Store built in Chicago between 1885 and 1887. Elements of Richardson's style can be seen in the arrangement of window openings into vertical groups which span more than one floor as well as in their progressive decrease in size and increase in number from the first to the top floor. Yet, architect Harry Wild Jones replaced Richardson's rusticated stone and round Syrian arches with brick walls and pointed Gothic arches. A graceful brick cornice is gradually corbelled out from the fourth floor. Jones added the fifth floor in 1909. This handsome building is a particularly interesting example of Jones' work when compared with his design for the Butler Brothers Warehouse of 1906.

55. Historic Name: garage Common Name: garage

Address: 400 1st Street North

Architect: unknown

The garage building is a one-story rectangular frame structure providing space for 22 vehicles. The end walls are faced with brick. It is a noncontributing building.

Date: 1987

56. Historic Name: Champion Building Common Name: Creamette Company Address: 420 1st Street North

Architect: Long & Kees Date: 1896

The design of the Champion Building was influenced by the work of H.H. Richardson. Elements of the Richardsonian style can be found in the low Syrian entrance arch as well as the arrangement of windows in vertical bands that span more than one floor. The principal facade is divided horizontally into two major parts by a stone string course running between the first and second floors. Below this line the composition is dominated by the entrance arch and above by the groups of windows. A stone string course also separates the basement and the first floor. Below this course the walls are battered to visually tie the building to the ground. The cornice is made of gently corbelled brick, capped by a stone coping and decorated by carved stone ornaments at each corner.

This warehouse was erected by two Minneapolis financiers in 1896 and leased to the Warder, Bushnell and Glessner Company of Springfield, Ohio, which produced the Champion line of binders, mowers and reapers. The building remained a farm implement warehouse until 1916 when it was purchased by Mother's Macaroni Company (later the Creamette Company) and adapted to pasta manufacturing.

Date: 1936

#### United States Department of the Interior National Park Service

# National Register of Historic Places Continuation Sheet

Minneapolis Warehouse Historic District, Hennepin County, MN

Section number \_\_\_7 Page \_\_\_24

57. Historic Name: The Creamette Company Common Name: The Creamette Company

Address: 428 1st Street North

Architect: Shifflet, Backstrom & Carter Date: 1950

The Creamette Company Building is a three-story rectangular brick building constructed in 1950. It does not date within the district's period of significance and is considered noncontributing.

58. Historic Name: Security Warehouse

Common Name: Dasco Inc.

Address: 602 1st Street North

Architect: unknown

The Security Warehouse is a one-story concrete block building with the principle facade sheathed in brick. It does not date within the district's

period of significance and is considered noncontributing.

59. Historic Name: S.G. Cook Company

Common Name: Magnum Company Address: 614 1st Street North

Architect: unknown Date: 1892

The S.G. Cooke warehouse is a six-story brick building with the original facade intact but obscured by a metal screen. A modern one-story concrete brick addition was constructed on the eastern facade. This is a noncontributing building.

60. Historic Name: S.G. Cooke Company Common Name: 616 1st Street North

Address: 616 1st Street North

Architect: F.A. Clark Date: 1892

Only the exterior walls of this five-story brick warehouse remain after a fire gutted the interior. The surviving facade features simple Richardsonian Romanesque detailing such as rounded arches set on pilasters which organize the window openings into vertical elements. A simple corbelled cornice with recessed panels completes the building.

## National Register of Historic Places Continuation Sheet

Minneapolis Warehouse Historic District, Hennepin County, MN

Section number \_\_\_\_7 Page \_\_\_25

61. Historic Name: S.G. Cooke Company Common Name: 620 1st Street North Address: 620 1st Street North

Architect: F.A. Clark Date: 1891

This five-story brick warehouse is identical to its neighboring twin at 616 1st Street North.

62. Historic Name: Security Warehouse Common Name: 624 1st Street North Address: 624 1st Street North

Architect: unknown

Only the infilled first story remains of this once five-story warehouse

built in 1891. It is a noncontributing building.

63. Historic Name: Guthrie Laboratory Common Name: Guthrie Laboratory Address: 700 1st Street North

Architect: unknown

Date: 1987

Date: 1891

The Guthrie Laboratory is a one-story red brick building divided into four bays by pilaster strips. It is noncontributing.

64. Historic Name: The Itasca A & B Warehouse

Common Name: The Itasca

Address: 702-708 1st Street North

Architect: Long & Kees Date: 1886

The Itasca A & B Warehouse consists of two identical five-story buildings constructed with cream-colored brick. The first story of each building provides large areas for window openings and is separated from the upper stories by a stone string course. The next three stories consist of two single bays flanked by a doubled bay with Richardsonian Romanesque detailing. These three stories are incorporated within distinctive receding arches placed on corbelled pilasters. The unusual cornice features a large receding arch flanked by recessed panels and decorative brick in the parapet. The Itasca Warehouse is part of a three building complex which has been renovated into shops, offices, restaurants and condominiums.

65. Historic Name: Itasca C & D Warehouse

Common Name: The Itasca

Address: 710-722 1st Street North

Architect: Edwins & Halden

This straightforward six-story red brick warehouse has no detailing or articulation. The slightly flared cornice is the only distinguishing feature.

Date: ca.1885

### United States Department of the Interior National Park Service

## **National Register of Historic Places** Continuation Sheet

Minneapolis Warehouse Historic District, Hennepin County, MN

Section number \_\_\_\_7 Page \_\_26

66. Historic Name: Security Warehouse

Common Name: The Itasca

Address: 724 1st Street North

Date: 1892 Architect: C.C. Yost

The Security Warehouse is a six-story cream-colored brick building designed in the Romanesque Revival Style. The facade is defined by four giant pilasters which begin on the ground story and extend beyond the roof line. The windows in each bay are organized by vertical reveals which are capped with round arches. A secondary corbelled cornice is placed above the fifth story and serves as a sill for groups of three round arched windows on the sixth floor. A corbelled cornice and parapet with semicircular arches completes the building.

First Street North -- South side from 1st Avenue North to 4th Avenue North

67. Historic Name: store/hotel

Common Name: 113 1st Street North Address: 113 1st Street North

Architect: unknown

The appearance of this two-story building is a result of a recent remodeling which replaced the storefront and second floor windows. The second story brick work and stone band linking the windows are nearly the only original features. The cornice has also been removed.

68. Historic Name: hotel

> Common Name: Rubin Cordaro Design Address: 115 1st Street North

Date: 1883 Architect: Unknown

This three-story brick building is a well preserved example of the small hotel/store structures built in the area during the 1880s. The building is an adaption of the commercial Italianate Style with the 4 bay facade divided into panels defined by raised pilasters strips connected by belt courses at various levels. The original store front is in place complete with cast iron columns, a cast iron beam with decorative rosettes, and original transoms. The cornice is formed with corbelled dentils capped with an elaborate bracketed metal cornice complete with a large lunette. Additional ornamentation includes indentation in the spandral panels and polychromatic details in stone and brick visible behind deteriorated sections of stucco which is not original to the building. The building essentially retains total design integrity.

Date: 1950

Date: 1891

Date: 1955

#### United States Department of the Interior National Park Service

# National Register of Historic Places Continuation Sheet

Minneapolis Warehouse Historic District, Hennepin County, MN

Section number \_\_7 Page \_\_27

69. Historic Name: garage

Common Name: Bix-II

Address: 119 1st Street North

Architect: unknown

This one-story concrete block building was initially constructed as a garage. The facade has been infilled and now serves as an office. It is a noncontributing building.

70. Historic Name: commercial building Common Name: 121 1st Street North

Address: 121 1st Street North

Architect: J.E. Cook

This two-story brick store features a utilitarian facade with segmentally arched windows and a zig zag brick cornice. The storefront has been altered.

71. Historic Name: commercial building Common Name: The Lamprey Pass Workshop

Address: 123 1st Street North

Architect: unknown

This is a one-story concrete block building which does not date within the period of significance and is considered noncontributing.

72. Historic Name: American House Hotel/Commutator Foundry Co.

Common Name: James River Group Address: 125 1st Street North

Architect: unknown Date: 1884

The American House Hotel is a three-story rectangular brick building designed in the Queen Anne Style. The principal facade is defined by engaged pilaster strips which divide the building into three bays. Oriel windows are located in the central bay of both the second and third stories. An original cast iron beam is still in place above the first floor storefront while cast stone lintels with pressed decorations are placed above the double hung windows. The building is completed with an elaborate metal cornice with decorative rosettes. The Commutator Brass Foundry began occupying the building in 1915.

### National Register of Historic Places Continuation Sheet

Minneapolis Warehouse Historic District, Hennepin County, MN

Section number \_\_7 Page \_\_28\_\_

73. Historic Name: Britannia Hotel Common Name: 213 1st Street North Address: 213 1st Street North

Architect: unknown Date: ca.1885

This three-story brick hotel/saloon building includes Queen Anne features such as patterned brick panels and stylized stone mullions. Pilasters divide the facade into three bays while stone bands define the building horizontally. The storefront has been altered and the original cornice removed.

74. Historic Name: Williams Hardware Company Common Name: Fisher Paper Box Company

Address: 217 1st Street North

Architect: Downs & Eads Date: 1909

The Williams Hardware Company warehouse is a simple two-story brick commercial building.

75. Historic Name: Fisher Paper Box Company Common Name: Fisher Paper Box Company

Address: 221 1st Street North

Architect: J.E. Nason Date: 1905

Still occupied by its original owner, the Fisher Paper Box Company is a three-story brick building defined by four giant pilaster columns with inset stone above the 1st story. The fenestration on the second and third floors is arranged in groups of three within each bay and features stone sills and projecting segmental window hoods. The cornice is composed of recessed panels with inset stone.

76. Historic Name: Lindsay Brothers Company

Common Name: Budget Electric Inc. Address: 320 1st Street North

Architect: unknown Date: ca.1915

This one-story garage building was constructed for the Lindsay Brothers Company which was located diagonally across 1st Street North. It is a simple square building constructed with rusticated concrete block.

## National Register of Historic Places Continuation Sheet

Minneapolis Warehouse Historic District, Hennepin County, MN

Section number \_\_7 Page \_\_29\_\_\_

Second Street North -- North side from 1st Avenue to 4th Avenue North

77. Historic Name: commercial building Common Name: Arvid Elness Architects

Address: 28 2nd Street North or (133 1st Ave. N.)

Architect: F.A. Clark Date: 1889

This narrow three-story brick store is designed in a simple commercial Queen Anne Style. Stylistic elements include stone string courses between the first and second floors with decorative dentils and carved stone ornaments placed at each end and decorative brick banding connecting the rounded windows on the third floor. A checkerboard cornice completes the building.

78. Historic Name: Minneapolis Iron Store

Common Name: Industrial Lighting Supply Inc./The Whitney Block

Address: 200 2nd Street North

Architect: William Channing Whitney Date: 1896-1897

The Minneapolis Iron Store is a five-story rectangular red brick building designed in the Neo-Classical Revival Style by noted Minneapolis architect William Channing Whitney. The building was constructed in two nearly identical sections with the first portion at 206-210 2nd Street built in 1896 and the second section at 200-204 2nd Street completed in 1897. The first story was once dominated by large storefront windows, some of which have now been infilled. The second floor retains its even facade of double hung windows set within bands of striated brick and is separated from the upper stories by a prominent frieze. The third through fifth stories are divided into nine bays with paired windows and are defined by pilaster columns with Doric capitals. A frieze with circular details and a cornice with checkerboard dentils completes the building.

The Minneapolis Iron Store Company was one of the nation's largest dealers in heavy hardware, wagon makers supplies, carriage and sleigh stocks, and lumberman's needs. Later it became the first firm to offer a complete line of automobile accessories to garages and dealers. In 1916 The Minneapolis Iron Store built a larger facility at 520-528 Washington Avenue North.

## National Register of Historic Places Continuation Sheet

Minneapolis Warehouse Historic District, Hennepin County, MN

Section number \_\_7 Page \_\_30 \_\_

Historic Name: Baker Importing Company

Common Name: Campbell-Logan Bindery

Address: 212 2nd Street North

Date: 1885 Architect: William Channing Whitney

The Baker Importing Company building is a four-story curtain wall structure with a strong resemblance to the First Leiter Building constructed in Chicago in 1879. The building is organized by stone and brick pilasters and further divided by cast iron columns. The original facade consisted mainly of 2/2 double hung sash windows and large storefront windows on the first floor. Decorative terra cotta panels are placed between the second and third floors and once adorned the parapet.

The Baker Importing Company was considered one of the first firms west of Chicago doing an exclusive business in importing and preparing coffee for wholesale trade.

Historic Name: Grant Storage Battery Company

Common Name: 222 2nd Street North Address: 222 2nd Street North

Architect: Jas. A. Burner

This straightforward two-story brick building is typical of the commercial architecture of the 1920s. The large window areas of the central bays are flanked by narrow entrance bays which are capped with decorative brick arches. The building retains its original sash.

Historic Name: Bridge No. 92343 Common Name: Bridge No. 92343

Address: 2nd Street North between 3rd and 4th Avenues

Architect: unknown

Date: 1925

The 2nd Street North bridge spans the Burlington Northern Railroad tracks between 3rd and 4th Avenue. The bridge is a steel through girder built in 1928. It is 131 feet long and supports a roadway 40 feet wide.

## National Register of Historic Places Continuation Sheet

Minneapolis Warehouse Historic District, Hennepin County, MN

Section number \_\_\_\_7 Page \_\_\_31\_\_

Second Street North -- South side from 1st Avenue to 3rd Avenue North

82. Historic Name: The Sherwin Williams Company

Common Name: 119 2nd Street North Address: 119 2nd Street North Architect: Lowell A. Lamoreaux

This two-story warehouse building is constructed with Roman brick with

thin butter joints. Prominent features include a corbelled cornice with semicircular reveals and segmental arches over the second story windows with radiating brick. The original cast iron columns are still in place.

83. Historic Name: Gurley Candy Factory

Common Name: Tension Envelope Corporation

Address: 129 2nd Street North Architect: Hewitt and Brown

Date: 1915

Date: 1902

The Gurley Candy Factory is a symmetrical, four-story brick building, constructed on a stone base. Heavy corner bays flank the facades which include an arcaded first story. The only decorative features of the Commercial Style building are brick bands at the parapet and recessed brick spandral panels. Most of the original windows have been retained.

84. Historic Name: Northwestern Glass Company

Common Name: 215 2nd Street North Address: 215 2nd Street North Architect: Bertrand & Chamberlain

Date: 1918

The Northwestern Glass Company warehouse is a four bay Commercial Style brick building with Chicago windows. A segmental arch is placed over the entry which is also decorated with Craftsman details. The building is completed with a sheet metal cornice with a tile coping. This warehouse retains its original design integrity.

85. Historic Name: Northwestern Glass Company

Common Name: 219 2nd Street North Address: 219 2nd Street North Architect: Bertrand & Chamberlain

Date: 1912

This building is identical to its neighboring twin at 215 2nd Street North and was built six years earlier. The only difference in construction is the use of integral brick detailing on this building.

Date: 1925

### United States Department of the Interior National Park Service

## National Register of Historic Places Continuation Sheet

Minneapolis Warehouse Historic District, Hennepin County, MN

Section number \_\_\_7 Page \_\_\_32\_\_

Washington Avenue North -- North side from 1st Avenue North to 9th Avenue North

86. Historic Name: Bradshaw Building

Common Name: MCBA

Address: 108 Washington Avenue North

Architect: Long & Thorshov

The Bradshaw Brothers factory is a four-story Commercial Style curtain wall building with decorative stone detailing. Two entrances on the 1st floor flank a large window area while the upper stories are divided into five bays by brick pilasters capped with stylized stone capitals. The spandrel panels contain stone inserts and decorative brick detailing. The parapet contains a diamond shaped inset with the name of the original owner "Bradshaw" carved in stone.

87. Historic Name: Lowry & Morrison Block

Common name: Ace Lock & Safe/Dayis Restaurant Equipment

Address: 200-204 Washington Avenue North

Architect: Unknown Date: 1879

The Lowry and Morrison Block is a three-story brick building designed in the commercial Italianate Style. The principal facade is divided into three distinct storefronts which retain original features such as cast iron columns and a secondary cornice. The three bay second story contains groups of three tall windows set within recessed panels and capped by segmental arches with keystones. Paired windows with segmental arches are arranged on the third floor. The building retains its original bracketed cornice.

This property was purchased as a business venture by Thomas Lowry and Clinton Morrison, two prominent figures in early Minneapolis history. Lowry was to become President of the St. Paul, Minneapolis, and Sault St. Marie Railway and the developer of the street car systems in Minneapolis and St. Paul. Morrison was Vice-President of Minneapolis Harvester Works and in 1886 was named President of the Farmers and Mechanics Savings Bank. The building was constructed in 1879 and was leased to various wholesale trades dealing in products such as tobacco, mill supplies, fish, shoes and boots, and liquors. One tenant in 1879 was the North Star Boot & Shoe Company with C.B. Heffelfinger as Business Manager.

## National Register of Historic Places Continuation Sheet

Minneapolis Warehouse Historic District, Hennepin County, MN

Section number \_\_7 Page \_\_33

88. Historic Name: Auto Repair Garage

Common Name: Insty Prints

Address: 208 Washington Avenue North

Architect: Earl Rosengren Date: 1912

The appearance of this former garage which includes new windows and door openings and a new brick main facade results from a 1961 remodeling. The two-story building is noncontributing.

89. Historic Name: The Pacific Block Common Name: ACME Electronics

Address: 224 Washington Avenue North

Architect: Unknown Date: ca.1865

The Pacific Block is the oldest building in the warehouse district and is the finest example of commercial Italianate architecture from this era. The facade of this hotel/store building is divided into five panels which run the full height of the building with the original storefront still intact although it is currently boarded over. The tall windows on the upper floors of this three-story brick building are arranged in groups of three within each panel and are capped by heavy segmentally arched window hoods. The ornamental cornice is decorated with brackets and panels.

90. Historic Name: Andrews Building Common Name: Jackson Building

Address: 300-312 Washington Avenue North

Architect: Earnest Kennedy

The Washington Avenue facade of this five-story (dark brown) brick store and agricultural implement warehouse building retains its original storefront complete with transoms and exposed steel beams while the 3rd Avenue facade features round arched openings and a loading dock. The second and third story windows are segmentally arched with a darker brick which also forms quoining at the corners. The fourth story windows are round arched with elaborate brickwork forming a series of Gothic arches which rest on brick capitals. Above this are a series of inset crosses and a cornice of corbelled blind arches and brick molding. A fifth story was added in 1899 but the design is noticeably inferior to the careful composition of the original building.

Date: 1897, 1899

## National Register of Historic Places Continuation Sheet

Minneapolis Warehouse Historic District, Hennepin County, MN

Section number \_\_\_7 Page \_\_\_34

91. Historic Name: Bridge No. (727) 6992 Common Name: Bridge No. (729) 6992

Address: Washington Avenue North between 3rd and 4th Avenues
Architect: unknown Date: 1891

The Washington Avenue Truss Bridge spans the Burlington Northern railroad tracks between 3rd and 4th Avenues North. The bridge is a steel, riveted, Pratt through truss bridge built in 1891. It is 109 feet long and supports a concrete roadway 33 feet wide.

92. Historic Name: W.J. Dean Company

Common Name: Security Warehouse Company Address: 410 Washington Avenue North

Architect: Bertrand and Chamberlain Date: 1902

William J. Dean commenced the jobbing of agricultural implements in Minneapolis in 1877, a pioneer in a line which became one of the most important branches of local wholesale trade. In 1902 Dean & Company erected this seven-story brick warehouse designed in the Neo-Classical Revival Style. The facades are defined by monumental Doric pilasters which divide the building into regular bays. The lower story opens directly to the adjacent railroad tracks and consists of an arcade defined by pilasters with semicircular arches with keystones. On the second floor, window openings with segmental arches are arranged as single elements while the windows in the upper bays are grouped in pairs. Decorative brick diamonds on the facade represent the logo of Dean & Company. An original sign advertising the Rock Island Plow is still visible on the rear facade. Although the cornice has been removed on Washington Avenue and a loading dock added to the rear in 1942, the building has retained its design integrity.

93. Historic Name: Kildall Fish Company

Common Name: Minneapolis Pioneer Paper Box Company

Address: 428 Washington Avenue North

Architect: Christopher A. Boehme Date: 1914

This rectangular brick building features a symmetrical facade which emphasizes the two entries with simplified classical detailing. Windows are placed within recessed panels which span both floors and which contain subtle brick detailing. The sloping site does not disturb the even facade since the height of the entrances has been adjusted accordingly. Although the windows have been modified and a third story added in 1965, the original roofline is still marked by the original metal cornice.

#### United States Department of the Interior National Park Service

## National Register of Historic Places Continuation Sheet

Minneapolis Warehouse Historic District, Hennepin County, MN

Section number \_\_\_\_7 Page \_\_\_35\_\_

94. Historic Name: Lindsay Brothers Warehouse Common Name: 508 Washington Avenue North Address: 508 Washington Avenue North

Architect: E.L. Haley Date: 1916

This symmetrical two-story brick warehouse is divided into three bays with brick banding and corbelling forming the only decorative elements. The entire first story storefront has been infilled.

95. Historic Name: Minneapolis Iron Store Common Name: Rohde Royce

> Address: 520 Washington Avenue North Architect: Long, Lamoreaux & Long

This three-story rectangular building is divided into regular bays by tall pilaster columns. The original industrial windows have been retained in the upper stories while the large openings on the first story have been infilled with brick. The building has been stuccoed.

96. Historic Name: Minneapolis Iron Store

Common Name: Duffey Paper

Address: 528 Washington Avenue North Architect: Long, Lamoreaux & Long

This six-story warehouse building is defined by pilaster columns and features a central classical entry. The large window openings have been infilled with brick and glass block with small windows installed. The exterior has been covered with stucco. Before constructing this building, the Minneapolis Iron Store was located at 200 2nd Street North.

### National Register of Historic Places Continuation Sheet

Minneapolis Warehouse Historic District, Hennepin County, MN

Section number \_\_\_7 Page \_\_\_36

97. Historic Name: Brin Glass Company Common Name: Brin Glass Company Address: 600 Washington Avenue North

Architect: C.E. Bell Date: 1919

The Brin Glass Company building is a symmetrical brick and limestone structure with classical proportions. Limestone belt courses divide the ground and first stories and also separate the second floor and the parapet. Slightly raised brick piers emphasize the verticality of the building. The parapet is capped with limestone and features a triangular pediment on the principal facade. Although the building alludes to the coming Art Deco Style of the 1920s, the major stylistic characteristics are Medieval. These include the contrasting red brick and white limestone, window surrounds with upturned lips and a brick herringbone pattern in the spandrel panels. The name of the building is carved in stone above the entrance. This design represents a departure from C.E. Bell's usual classical compositions.

Brin Glass Company was founded in 1911 by Arthur Brin and was located at 610 North 1st Street. Land was purchased at 600 Washington Avenue North in 1916 and after their new building was completed in 1920, the business continued there until 1982. Although the company was sold in 1978, the Brin family still retains ownership of the building.

98. Historic Name: Geiser Manufacturing Company

Common Name: Britco Inc.

Address: 606 Washington Avenue North Architect: Geiser Manufacturing Company

Architect: Geiser Manufacturing Company Date: 1901

The Geiser Manufacturing Company building is a four-story brick warehouse designed in the Renaissance Revival Style. The principal facade is balanced and symmetrical and is enframed by 2 pilasters as well as corbelled detailing above the 4th floor. The major design feature is a series of dominant segmental arches over all windows and openings. A bracketed cornice completes the building. The design achieves a monumental feel with windows which decrease in size from the first to the top floors.

## National Register of Historic Places Continuation Sheet

Minneapolis Warehouse Historic District, Hennepin County, MN

Section number \_\_\_7 Page \_\_\_37

99. Historic Name: International Harvester Company of America

Common Name: A.I. Halper Box Company Address: 618 Washington Avenue North

Architect: M.D. Price Date: 1916

The International Harvester building is a five-story brick structure retaining nearly complete design integrity. The ground floor consists of a classical entry and is constructed with striated brick while the upper floors are divided into five bays by classical pilasters with Craftsman detailing. The building is capped with a stone coping. The original name of the building is still in place as are nearly all of the original windows.

The International Company was formed in 1902 through the merger of the McCormick, Deering, Plano, Milwaukee and Warder, Bushell and Glessner Companies. It remained the largest producer of harvesting machines in the United States until the 1920. In 1902 the Company controlled 90.9 percent of the sale of grain binders and 81.2 percent of the sales for mowers nationwide while in 1911 these figures were 87.2 percent and 74.6 percent respectively. Although International Harvester dominated a major portion of the market, they were also regarded as a pioneer in new product development. One such example was the development of a "practical tractor" as well as other labor saving devices. Their building at 618 Washington Avenue served as the warehouse and offices for their collections department from 1916 to 1924.

100. Historic Name: Northern Bag Company Common Name: 700 Washington Avenue North Address: 700 Washington Avenue North

Architect: Hewitt & Brown Date: 1920

This large, six-story, brick factory and warehouse building combines elements of the English Medieval Revival Style, such as its tower, with Commercial Style elements such as curtain wall construction and large industrial windows. Built at the cost of \$515,000, the visual character of the building is established by the 163-foot stepped tower which dominates and divides the facade. The front elevation is expressed by eleven 20-foot window bays which are flanked at each end by 20-foot bays recalling the building's tower. The facade is further defined by engaged pilasters with a buttress-like appearance. The Medieval character of the building is also noted in the polychromatic details in brick and stone and the large two-story arched openings on the ground level, one of which contains a lantern.

Date: 1919-1921

#### United States Department of the Interior National Park Service

## National Register of Historic Places Continuation Sheet

Minneapolis Warehouse Historic District, Hennepin County, MN

Section number \_\_\_7 Page \_\_\_38\_\_

George H. Christian, a pioneer miller and philanthropist and founder of the company, came to Minneapolis in 1867 and became identified with Cadwallader C. Washburn, Governor of Wisconsin, in the establishment of the Minneapolis flour mills. In 1871 he introduced the French purifier system into the Washburn mills and shortly afterward the Swiss system of chilled iron rollers. The Northern Bag Company manufactured burlap, jute and cotton bags and is representative of the support industries of the flour industry.

101. Historic Name: Great Northern Warehouse Company

Common Name: Printers Service Inc. Address: 716 Washington Avenue North

Architect: C.A.P. Turner

This six-story utilitarian building is divided into seven bays by brick pilaster strips. The windows in the outer bays as well as the top story are

of a typical rectangular size while the remaining windows are a large, square industrial type which fill the entire bay. The building is without ornament except for a dentil course above the sixth story windows and a simple brick

cornice. Alterations have been made on the first floor storefront.

This innovative reinforced concrete building was designed by C.A.P.
Turner, a local engineer, apparently working concurrently with Robert
Maillart, who revolutionized the use of reinforced concrete. The building's
flat slab system, with no dropped beams, is supported by octagonal concrete
columns to support massive loads.

102. Historic Name: Great Northern Warehouse Company Common Name: National Warehouse Inc./Kolorpress Inc.

Address: 730-750 Washington Avenue North

Architect: unknown Date: 1920-1922

This straightforward six-story industrial building appears to have been constructed in conjunction with its neighbor at 716 Washington Avenue North, which was designed one year earlier. The massing, proportion, fenestration and structural systems are nearly identical, while a three-story section of the later building unites the composition visually. The building at 730 Washington Avenue is entirely devoid of any form of ornamentation. Numerous windows on the first and second floors have been replaced.

## National Register of Historic Places Continuation Sheet

Minneapolis Warehouse Historic District, Hennepin County, MN

Section number \_\_\_\_7 Page \_\_\_\_39

103. Historic Name: The Deere-Webber Company Common Name: Midwest Merchandising Mart Address: 800 Washington Avenue North

Architect: Kees & Colburn Date: 1902-1910

The six-story Deere-Webber Company building is constructed with beige brick in a simplified Richardsonian Romanesque Style. The heavy exterior wall, which is battered in the first story, rises uninterruptedly to an outward curving parapet which terminates the composition. Deep window reveals emphasize the weight and solidity of the walls. The second and third story windows are unified within segmentally arched openings while the fourth through sixth story windows are organized within semicircular arched openings. The original entryway consisted of an arched opening with Sullivanesque ornamentation and two terra cotta deer heads flanking the entry. The only other ornament is a terra cotta band with scroll ends below the second and fourth story windows. Mortar joints are laid flush in a mortar slightly darker than the brick. The original entry has been replaced and numerous windows have been infilled. An adjacent nine-story addition of similar massing, proportion and fenestration was constructed in 1910. The parapet, identical to that of the six-story building, has been removed. A loading dock was constructed adjacent to this section of the building sometime after 1927.

Charles C. Webber came to Minneapolis in 1881 to establish a satellite branch for the John Deere & Company, a large farm implement company based in Moline, Illinois. Webber was an equal partner in the new concern with John Deere & Company and together they founded a company which would ultimately serve 460 dealers in Iowa, Minnesota, North Dakota, South Dakota and Wisconsin. Although he was the operating head of the Minneapolis branch for more than 60 years, Webber sold his interest to John Deere & Company in 1909. Ownership of the building was eventually transferred to the Deere Foundation in 1963 when the company relocated to Bloomington, Minnesota. Since 1963 the building has been leased to the Midwest Merchandising Mart under a 50-year lease agreement. In the 1960s, Deere & Company sales reached 1 billion dollars, finally becoming the largest of the many implement companies serving the Midwest.

## National Register of Historic Places Continuation Sheet

Minneapolis Warehouse Historic District, Hennepin County, MN

Section number \_\_\_\_7 Page \_\_\_\_40

Washington Avenue North -- South side from 1st Avenue North to 9th Avenue North

104. Historic Name: Gayety Annex

Common Name: Runyon's

Address: 107 Washington Avenue North

Architect: Unknown Date: 1895

The Gayety Annex is a formal three-story Beaux Arts commercial building. Decorative quoins flank the Chicago style windows on the second and third floors with garlands and swags placed on the second story lintels. The pediment features a baroque curve with a cartouche flanked by garlands and swags. The original storefront has been replaced.

105. Historic Name: Minnesota Loan and Trust Company

Common Name: A.G. Johnson Company

Address: 109-111 Washington Avenue North

Architect: William Channing Whitney/Downs and Eads Date: 1892, 1922

The Minnesota Loan and Trust Company was first constructed in 1892 but the building's present appearance results from a remodeling and addition in 1922 by Downs and Eads. The facade of this curtain wall building is defined by monumental pilasters as well as a patterned brick veneer and a pedimented parapet. This design is typical of the 1920s Commercial Style structure with gray stone trim.

106. Historic Name: warehouse building

Common Name: Custom Picture Framing/Home Beautiful

Address: 113-115 Washington Avenue North

Architect: unknown Date: 1900

This two-story warehouse is a brick and stone building with two distinct storefronts. It features rusticated lintels above the second floor windows and transoms as well as a stylized dentilated cornice. The storefront has been altered.

## National Register of Historic Places Continuation Sheet

Minneapolis Warehouse Historic District, Hennepin County, MN

Section number \_\_\_7 Page \_\_41\_\_

107. Historic Name: store/factory

Common Name: Yoshikos Massage Sauna Address: 117 Washington Avenue North

Architect: Christopher A. Boehme Date: 1913

This simple three-story brick store and factory building has a Chicago window on the second floor and a horizontal band of windows on the third floor. The only decorative feature is a bracketed cornice. The storefront has been altered.

108. Historic Name: store/flats Common Name: Waters Bar

Address: 119 Washington Avenue North

Architect: Christopher A. Boehme Date: 1901

This small two-story Renaissance Revival store has a balanced facade with enframed windows on the second floor capped by flat segmented arches. Bands of molding include an egg and dart series. The parapet, which is placed above a dentilated cornice, contains recessed panels similar to a balustrade.

109. Historic Name: Carl C. Schultz Building Common Name: 121-123 Washington Avenue North Address: 121-123 Washington Avenue North

Architect: unknown Date: ca.1887

The Carl C. Schultz Building is a four-story commercial Queen Anne Style structure executed in red brick and white stone. Much of the storefront is intact with cast iron columns with brackets still in place and carved stone rosettes flanking the lintels above the first floor windows. The upper stories are divided into three bays and stylized columns in brick and stone are placed between the windows on the second floor. The pattern is repeated on the third floor with the addition of a segmented arch over the central bay. The fourth story windows are organized within recessed panels. Although the cornice has been removed, a series of round arched corbels are still in place. The building once contained a water-powered freight elevator.

# National Register of Historic Places Continuation Sheet

Minneapolis Warehouse Historic District, Hennepin County, MN

Section number \_\_\_7 Page \_\_\_42

110. Historic Name: Anthony Kelly & Company

Common Name: WEWA Arts Center

Address: 125-129 Washington Avenue North

Architect: Unknown Date: 1877

The Anthony Kelly wholesale grocery warehouse is a three-story commercial Italianate building constructed with rusticated stone. The facade is divided into three bays by pilaster columns which run the full height of the building. High windows on the second floor are capped with stone arches with keystones containing carved rosettes. Windows on the third floor are capped with flat stone lintels with rosettes placed on the pilaster columns and between the windows. An elaborate bracketed cornice completes the building. An addition to the rear of the building was constructed in brick with similar rusticated pilasters in 1892.

Anthony Kelly and his brother P.H. Kelly came to Minneapolis in 1857 and opened a retail grocery in 1858. The firm turned exclusively to a wholesale operation in 1868 and is considered the second wholesale house to be established in Minneapolis. Anthony Kelly was named the one who "could most fittingly represent the wholesale interest of this city" at a banquet at the West Hotel for the Jobbers Association in November 1884. The firm directly imported teas from Yokohoma and Nagasaki as well as Norwegian herring and fish stock. They also manufactured their own spices and ground and roasted their own coffees.

111. Historic Name: Imported Car Service Common Name: Imported Car Service Address: 201 Washington Avenue North

Architect: unknown Date: 1961

This one-story concrete block building is non-contributing.

# National Register of Historic Places Continuation Sheet

Minneapolis Warehouse Historic District, Hennepin County, MN

Section number \_\_\_\_7 Page \_\_\_43\_\_

112. Historic Name: commercial building

Common Name: Instant Prints

Address: 207-209 Washington Avenue North

Architect: unknown Date: 1925

The facade of this one-story simple Commercial Style building originally incorporated two separate stores. However, the building was completely obscured by a 1987 remodeling which replaced the storefronts and covered the brick exterior with stucco. It is noncontributing.

113. Historic Name: Miller Meat Market

Common Name: 211 Washington Avenue North Address: 211 Washington Avenue North

Architect: Unknown Date: 1882

The Miller Meat Market is a three-story commercial Queen Anne Style building constructed with red brick and stone trim. The facade is flanked with brick piers containing inset carved stone panels at each floor level. These are connected to heavy window hoods by a stone band at both the second and third floors. The cornice has four decorative stone brackets. The storefront has been altered and the original windows replaced.

114. Historic Name: Pacific Hotel
Common Name: Renovation Concepts
Address: 213 Washington Avenue North

Architect: Unknown Date: 1877

The Pacific Hotel is a three-story Italianate building constructed with cream colored brick. The second story windows are connected by round segmented brick arches with keystones while the windows on the third floor are capped with decorative stone hoods. The storefront was restored during a recent renovation and the original cornice replaced. The building is now a retail outlet for restoration materials.

# National Register of Historic Places Continuation Sheet

Minneapolis Warehouse Historic District, Hennepin County, MN

Section number \_\_\_\_7 Page \_\_\_\_44\_\_

115. Historic Name: commercial building

Common Name: Northwest Mfg. Supply Inc.

Address: 215 Washington Avenue North

Architect: Unknown Date: 1889

This one-story brick building has undergone numerous alterations yet a two bay division by three pilaster columns is still visible. The original facade has been infilled.

116. Historic Name: store/flats

Common Name: J.D. Hoyts

Address: 301 Washington Avenue North

Architect: unknown Date: 1951-1952

This one-story, stucco clad, building is noncontributing.

117. Historic Name: warehouse building

Common Name: Boyd Hauser Candy & Tobacco Company

Address: 307 Washington Avenue North

Architect: Bertrand & Chamberlain Date: 1903

The facade of this three-story Neo-Classical Revival warehouse building is divided into three bays by tall pilaster columns. A formal cornice with circular medallions caps the building. The principal facade has been infilled.

118. Historic Name: Gluck Brewing Company

Common Name: Kaufman Outdoor Advertising Company

Address: 315-317 Washington Avenue North

Architect: Boehme & Cordella Date: 1907

The facade of this narrow two-story brick store is divided into three bays. Detailing includes heavy stone window surrounds, a stone sill and a broad frieze. A one-story addition was made in 1965, although it does not seriously impact the building's historic integrity.

#### United States Department of the Interior National Park Service

## National Register of Historic Places Continuation Sheet

Minneapolis Warehouse Historic District, Hennepin County, MN

Section number \_\_\_7 Page \_\_\_45

119. Historic Name: warehouse building

Common Name: S & S Development Company Address: 419 Washington Avenue North Architect: Bertrand & Chamberlain

This four-story warehouse built of glazed golden brown brick is designed in the Neo-Classical Revival Style and is divided into six bays by tall pilaster columns. Ornamentation includes raised brick rectangles in the recessed spandrel panels and a flat slab metal cornice with brackets. For the most part the original fenestration is in place, including Chicago Style windows on the second floor. The building's unusual sills are executed in metal. The remaining facades expose the building's reinforced concrete structural system. The rear of the building curves in response to the location of the railroad tracks and a portion of the building extends over a

The building was constructed as a speculative venture to provide needed warehouse space and has remained an investment property since that time.

120. Historic Name: store/flats

Common Name: Island Cycle Supply Company Address: 425 Washington Avenue North

spur track to provide a covered loading platform.

Architect: E.S. Stebbins Date: 1892

This three-story brick building, which provided space for stores and flats, combines elements of the Italianate Style such as its linked hooded windows with Romanesque features such as the corbelled roofline with semicircular arches. The first story is defined by brick pilasters and iron lintels with decorative rosettes. Rusticated stone work is found in the sills, lintels, window hoods and as decorative pieces in the pilasters. A simple two-story brick addition was made to the rear in 1916.

#### United States Department of the Interior National Park Service

## National Register of Historic Places Continuation Sheet

Minneapolis Warehouse Historic District, Hennepin County, MN

Section number \_\_\_7 Page \_\_46\_\_

121. Historic Name: bar

Common Name: Mark & Steves Comic Strip Bar & Grill

Address: 507 Washington Avenue North

Architect: Unknown Date: ca.1889

This one-story noncontributing building was first built in 1889 but its present appearance is a result of a 1934 addition and a 1946 remodeling which removed the top story.

122. Historic Name: The Maytag Company Common Name: Gardner Hardware Company Address: 515 Washington Avenue North Architect: Christopher A. Boehme

The Maytag Company warehouse is a symmetrical, four-story, three bay brick and reinforced concrete structure. The building's proportions are classical with pilaster columns, a formal entry with a stylized pediment and a small projecting cornice. A golden brown glazed brick achieves a polychromatic effect with geometric ornamentation on the pilaster columns as well as a rectangular design on the recessed spandral panels. The first story bays flanking the entry have been modified.

The company was founded by F.L. Maytag in Newton, Iowa in 1894. Begun as an implement manufacturer, Maytag started producing washing machines in 1910. Sales reach one million by 1920 and 35 million in 1925. This building served as the company's north west branch handling sales for seven states.

123. Historic Name: Laird Ludwig Paper Company Common Name: Blumberg Communication Address: 525 Washington Avenue North

Architect: McInercy & Kraft Date: 1945

This is a one-story, rectangular, noncontributing brick-faced concrete block building.

#### United States Department of the Interior National Park Service

### National Register of Historic Places Continuation Sheet

Minneapolis Warehouse Historic District, Hennepin County, MN

Section number \_\_\_7 Page \_\_\_47

124. Historic Name: Parlin & Orendorff Plow Company

Common Name: Holden Business Forms Address: 607 Washington Avenue North Architect: Bertrand & Chamberlain

The first story of this large symmetrical warehouse building consists of a cream-colored brick while the remaining six floors are of a deep wine-red. This serves to enhance a horizontal division of the facade between the first story and the next five floors while the sixth story is further separated by an ornamental band. The building is distinguished by a refined panelization of its facade with four giant raised brick panels separating the window bays on the third through fifth floors. Eight smaller panels define the sixth floor. Craftsman details consisting of geometric bands of ornamentation occur on the upper story and the cornice which terminates in a graceful curve. The large window openings on the first floor have been infilled with concrete block although two octagonal Doric columns which once flanked the original entry are still intact. The remaining fenestration is original. This structure represents the most monumental design of the numerous buildings by Bertrand and Chamberlain in the warehouse district.

125. Historic Name: Loose-Wiles Biscuit Company

Common Name: Litin Paper Company Address: 701 Washington Avenue North

Architect: E.H. Hewitt Date: 1910

This formal brick and reinforced concrete building is constructed on a limestone foundation with striated brick employed on the first story. A limestone string course separates the next five stories from the base while another horizontal band with Prairie Style ornamentation separates the top story. The facade is flanked with corner pavilions and is capped with a central tower. Ornamental colored brick in geometric patterns encloses the central five bays and decorates the spandrals. A keystone with a lions head is placed above the entry. A loading dock was added in 1945.

#### United States Department of the Interior National Park Service

# National Register of Historic Places Continuation Sheet

Minneapolis Warehouse Historic District, Hennepin County, MN

Section number \_\_\_7 Page \_\_\_48

The building was constructed by George Christian as a speculative venture and was leased by the Loose-Wiles Company until their eventual purchase of the building in 1914. The Loose-Wiles Biscuit Company, later known as the Sunshine Biscuit Company, was formed in Kansas City in 1902 with Jacob Leander Loose serving as Chairman of the Board. When the company celebrated the grand opening of its Minneapolis building in 1912, the Minneapolis Tribune reported that "the new Loose-Wiles Minneapolis bakery is considered one of the most modern and up to date in the United States. It is equipped with the latest machinery and is capable of turning out enough biscuits to supply every man, woman, and child in Minneapolis with 35 every day. The ovens are located on the highest floor, above the fly zone, and away from the dust that blows into the windows nearer the streets." The building is now occupied by the Litin Paper Company.

126. Historic Name: store/flats Common Name: Archie's Bunker

Address: 761 Washington Avenue North

Architect: E.S. Stebbins

This three-story brick building which provided space for stores and flats features a three bay facade with simple commercial Queen Anne details such as checkerboard panels placed below the corbelled cornice and flat stone detailing. Although the original storefront has been altered, the pilaster caps are still visible.

127. Historic Name: Pence Auto Company

Common Name: Beco-Helman Company/Architectural Antiques

Address: 801 Washington Avenue North

Architect: John Wunder Co. Date: 1913

The Pence Auto Company is a symmetrical three-story brick building constructed in the Neo-Classical Revival Style. Dominant pilasters define regular bays with paired windows in all but the outer bays which contain recessed panels. Although the original cornice has been removed, an ornamental Greek fret is still in place. A steel shed is located along the east facade.

## National Register of Historic Places **Continuation Sheet**

Minneapolis Warehouse Historic District, Hennepin County, MN

Section number 7 Page 49

Third Street North -- north side from Hennepin Avenue to 10th Avenue North

128. Historic Name: Lyman-Eliel Drug Company Common Name: Minnesota Center for Book Arts

> Address: 24 3rd Street North Architect: Warren H. Hayes

Date: 1892

The ground floor of this brick and stone building contains round arched corner windows and a round arched entrance with rusticated stone joining with quoins. The upper floors consist of Roman brick with a darker brick used in the window surrounds and stone quoining in the building corners. The attic story of this Renaissance Revival building features a series of round arched windows grouped in a horizontal band with a decorative brick frame.

Several tenants have occupied this building, the most notable of which was the Lyman-Eliel Drug Company. This firm had its beginning in 1869 under the name of Lyman and Tucker, the first wholesale drug house in the city. By 1907 the business had consolidated under the name of The Minneapolis Drug Company, making it the largest house in its line in the northwest.

129. Historic Name: warehouse building Common Name: Cold Side Building Address: 110 3rd Street North

Architect: A.L. Door Date: 1895

The storefront of this five-story brick warehouse has Neo-Classical Revival details such as Doric pilasters and also has its original case iron beams still in place. The upper story windows are decorated with stone sills and inset panels with the third and fourth story windows incorporated in single vertical bands.

130. Historic Name: warehouse building

Common Name: The Amsterdam Address: 112 3rd Street North

Date: 1908 Architect: F.E. Davidson

Constructed as a single building, this five-story brick warehouse is united to its neighbor by a common cornice and stone string courses. The windows of the second through the fourth stories of the tri-part facade are joined as vertical elements and feature recessed brick spandrals with integral brick ornament.

Date: 1890

Date: 1907

Date: 1916

#### United States Department of the Interior National Park Service

## National Register of Historic Places Continuation Sheet

Minneapolis Warehouse Historic District, Hennepin County, MN

Section number \_\_\_\_7 Page \_\_\_\_50

131. Historic Name: L.S. Gillette Company

Common Name: Savoie

Address: 114-122 3rd Street North

Architect: F.E. Davidson

The facade of this five-story warehouse is divided into horizontal and vertical bands and bays with stone string courses and brick pilaster strips. The first story features classical columns flanking the entry. The second through the fourth story windows are joined as a single vertical element within deeply recessed panels and are capped with corbels. The building is united to its neighbor at 112 3rd Street North through a common cornice and string courses.

132. Historic Name: Brown & Haywood Glass Common Name: William Stumpf Associates

> Address: 128 3rd Street North Architect: Edward S. Stebbins

This handsome five-story brick and stone warehouse has rusticated stone pilasters on the 1st story and its original cast iron beams with decorative rosettes. A polychromatic effect is achieved on the upper stories through the use of reddish-brown brick as well as yellow brick in the decorative window surrounds. The windows on the top story are arranged in groups of three set within recessed panels and are capped with receding arches set on stylized pilasters. The North 3rd Street facade features an unusual round medallion of an American Indian's head.

133. Historic Name: Weum Company

Common Name: 200 3rd Street North Address: 200 3rd Street North

Architect: J.I. Stene

This five-story brick wholesale/factory building is designed in the Neo-Classical Revival Style with corner piers and pilaster columns which define the facade. The entrance is flanked by Doric columns with full entablature. The cornice has been removed.

134. Historic Name: commercial building

Common Name: A.M. Graphics Address: 206 3rd Street North

Architect: Unknown

This one-story brick building was constructed to house three stories although the storefront areas have been infilled. The building is capped with a low pediment.

## National Register of Historic Places Continuation Sheet

Minneapolis Warehouse Historic District, Hennepin County, MN

Section number \_\_\_7 Page \_\_\_51\_\_

135. Historic Name: warehouse building

Common Name: Union Plaza

Address: 314 3rd Street North or 333 Washington Avenue North

Architect: Unknown Date: ca.1895

This four-story, cream-colored, brick building features simple Romanesque details such as semicircular arched windows on the second story. The remaining windows are segmentally arched. A toothed cornice completes the building. This structure was sandblasted during a recent renovation.

136. Historic Name: Creamery Package Manufacturing Company

Common Name: Union Plaza

Address: 320 3rd Street North or 333 Washington Avenue North Architect: W.H. Hayes Date: 1895

This five-story, cream colored, brick warehouse building is characterized by Romanesque design features such as its paired semicircular arched windows on the top story. The windows on the remaining floors are segmentally arched with projecting hoods on the second and third stories. Horizontal brick bands divide the building between the first and second floors and the fourth and fifth floors. The composition is completed with a stepped and corbelled cornice with a sawtooth design. The building was sandblasted during a recent renovation.

137. Historic Name: Green & DeLaittre Company

Common: Western Container Corp. Address: 500 3rd Street North Architect: C.A.P. Turner

chitect: C.A.P. Turner Date: 1908

The Green & DeLaittre Company wholesale grocery warehouse is a simple four-story rectangular brick building with a corbelled cornice. The first story has Chicago windows while the openings in the upper stories are paired in the corner bays and organized as single units in the middle bays. The trim and sills are constructed with cast stone, possibly from C.A.P. Turner's National Stone Manufacturing Company.

# National Register of Historic Places Continuation Sheet

Minneapolis Warehouse Historic District, Hennepin County, MN

Section number \_\_\_\_7 Page \_\_\_52\_\_

The building's brick facade does not reveal its revolutionary structural system. This is one of the earliest extant examples in Minneapolis of a flat slab reinforced concrete design by C.A.P. Turner. Concrete columns with mushroom capitals support a slab with no dropped beams. Considering the modest size of the building, these large closely-spaced columns suggest an experimental design.

The Green & DeLaittre Company was one of the largest wholesale grocery firms in the city.

138. Historic Name: Gust Lagerquist Company

Common Name: All Fire Test Inc./Lambert Floor Covering Service

Address: 510-520 3rd Street North

Architect: unknown Date: 1903

The central portion of this two-story brick building was constructed initially with the end portions built separately. However, the entire composition is unified by a prominent corbelled cornice and double hung windows with segmental arches. The storefront, although altered, is organized by pilasters with stone caps and still has its original I beams.

The Lagerquist Company was engaged in the manufacture of passenger, freight, and hand elevators. Many of the buildings in the warehouse district had elevator systems built by the Company. Begun in 1885 and still in operation, the firm is now located on the banks of the Mississippi River just north of the Warehouse District.

139. Historic Name: Roach Tisdale Company

Common Name: J.H. Larson Electrical Company

Address: 530 3rd Street North

Architect: unknown Date: 1910

This five-story rectangular brick warehouse/factory building is divided into three bays by recessed spandrals and deep window reveals. The building's original sign is still in place on an inset stone panel just below the cornice. The windows have been infilled with glass block. A one-story brick addition has been made to the 3rd Street facade.

# National Register of Historic Places Continuation Sheet

Minneapolis Warehouse Historic District, Hennepin County, MN

Section number \_\_\_7 Page \_\_53

140. Historic Name: Hall Hardware Company

Common Name: Duffy Paper Company Address: 618 3rd Street North Architect: Bertrand & Chamberlain

This large eight-story industrial style building was constructed in sections between 1918 and 1927. The facades are divided into bays by brick pilasters which extend beyond the roofline of the building. Geometric ornamentation consisting of inset stone panels in the Prairie Style is confined to the building's undulating parapet and large water tower.

141. Historic Name: Herschel Roth Manufacturing Company

Common Name: Herschel Company Address: 748 3rd Street North Architect: Walter H. Wheeler

This six-story curtain wall building exposes its reinforced concrete structural system on all sides except the street facade which is sheathed in brick. The central entry of the three bay building is framed in stone. Most of the original industrial windows are in place.

142. Historic Name: Gurley Candy Company Common Name: Krelitz Industries Inc.

Address: 900 3rd Street North

Architect: Tyrie & Chapman & Charles L. Pillsbury Company

Date: 1919

Date: 1915

Date: 1918-1927

The Gurley Candy Company building is a four-story rectangular structure designed in a plain Commercial Style. The facade is articulated through a series of enframed brick panels. A semicircular arch above the entry is the only other decorative feature. An addition based on the original building was constructed in 1949.

## National Register of Historic Places Continuation Sheet

Minneapolis Warehouse Historic District, Hennepin County, MN

Section number \_\_\_7 Page \_\_\_54

143. Historic Name: LaVoris Chemical Company Common Name: Flour City Brush Company

Address: 918 3rd Street North Architect: Long & Thorsov

Date: 1922

The LaVoris Chemical Company is a three-story, "L"-shaped brick building designed in the Neo-Classical Revival Style. The building rests on a sandstone base which serves as the sill for the first story windows. This material is also utilized for the central entry portico with Doric pilasters and two stone bands separating the first and second floors. The upper stories are defined by a series of eight pilaster columns flanked by paired windows in the corner bays. An architrave is placed on the third story and the cornice consists of triglyhs and metopes.

The LaVoris Company was founded in 1902 by Charles E. Leigh and William H. Levings. Leigh, a druggist at 7th Street and Nicollet Avenue, originated the mouthwash which became the firm's principal product. From humble beginnings in one room at the Masonic Temple at 5th and Hennepin, the firm became on the largest manufacturing chemists' firms in the industry. The LaVoris Co. was acquired by the Vicks Company in 1961.

North 3rd Street -- South side from Hennepin Avenue to 7th Avenue North

144. Historic Name: warehouse building

Common Name: Lakeland Floral Address: 21 3rd Street North

Architect: unknown Date: 1885

This four-story brick and stone building is an exuberant expression of the commercial Queen Anne Style. The facade is divided into three bays by brick pilasters with numerous decorative stone insets and stylized capitals. The window openings on the second floor are grouped in threes within recessed panels and capped by eliptical arches. Elaborate terra cotta panels with foliated designs are placed between the third and fourth floors. An unusual cornice with deep corbels completes the building.

## National Register of Historic Places Continuation Sheet

Minneapolis Warehouse Historic District, Hennepin County, MN

Section number \_\_7 Page \_55

145. Historic Name: Fur-Tex Building Common Name: Coldwell Building Address: 123 3rd Street North

Architect: Long, Lamoreaux and Long Date: 1909

This eight-story deep wine-colored brick and terra cotta building is designed in the Renaissance Revival Style. The principal facades are defined by a tri-part horizontal division between the heavy masonry of the first floor, the tall middle section of the building, and the attic. The corner bays of the symmetrical building feature single window units with formalized surrounds. The remaining double hung windows are arranged in pairs. A flared cornice in terra cotta completes the building. With the exception of the first story, the original sash has been retained.

146. Historic Name: Minnesota Moline Plow Company

Common Name: Designers Guild Address: 401 3rd Street North

Architect: J. Levellyn Date: 1901

The Minnesota Moline Plow Company is a six-story brick warehouse designed in the Renaissance Revival Style. Built adjacent to the railroad tracks, the lower two stories are designed with single window openings and horizontal rusticated brick. The upper stories are flanked with heavy corner bays while the paired windows of the middle bays are incorporated within single arched openings. A dominant cornice with corbels completes the building.

147. Historic Name: Security Warehouse Common Name: Jim Walters Papers Address: 505 3rd Street North

Architect: None Date: 1949

The Security Warehouse is a simple, one-story noncontributing brick building.

## National Register of Historic Places Continuation Sheet

Minneapolis Warehouse Historic District, Hennepin County, MN

Section number \_\_7 Page \_\_56\_\_

148. Historic Name: Lansing Company Common Name: Key Warehouse Address: 519 3rd Street North Architect: Tyrie & Chapman

Date: 1915

Date: 1914

Date: 1925

The dominant design feature of the five-story Lansing Company wholesale grocery building is the banded brick coursing which defines the facade. These brick patterns occur at all levels and include double brick bands at the first story, single bands at the second and third floors and soldier courses at the third and fourth floors. The top two stories are linked by metal panels between the windows which are framed by recessed brick and are capped with segmental arches of colored brick. The original industrial steel windows are still in place. This building retains total design integrity.

149. Historic Name: Slocum Bergren Company

Common Name: The Bookmen Inc. Address: 525 3rd Street North Architect: Long, Lamoreaux & Long

The Slocum Bergren Company wholesale grocery building is a five-story, five bay, brick curtain wall structure. Fenestration is organized in horizontal bands. The only decorative features are brick bands which define each floor.

150. Historic Name: S.T. McKnight Company Common Name: Office Merchandisers Address: 615 3rd Street North

Architect: Magney & Tusler

This two-story Commercial Style warehouse features simple classical elements such as pilaster strips, a stone surround enclosing the doorway and a dentilated cornice above the entrance. Decorative features include geometric ornamentation on the cornice and recessed brick panels in the entrance bay. The building has retained its original industrial steel windows.

## United States Department of the Interior National Park Service

### National Register of Historic Places Continuation Sheet

Minneapolis Warehouse Historic District, Hennepin County, MN

Section number \_\_\_7 Page \_\_\_57

151. Historic Name: Sherwin Williams Company

Common Name: 701 3rd Street North Address: 701 3rd Street North

Architect: None Date: 1913

The Sherwin Williams Company warehouse is a two-story, rectangular, brick building designed in a simple Neo-Classical Revival Style. The entry of the three bay facade contains a Tuscan portico with paired columns and a full pediment. A sculptured globe representing the Company's "Cover the Earth" logo is placed above the pediment. Decorative integral brick ornament is found on the pilaster columns.

Fourth Street North -- North side from Hennepin Avenue to 2nd Avenue North

152. Historic Name: Printers Exchange Building

Common Name: L.A. Rockler Fur Company

Address: 18 4th Street North Architect: Victor DeBrauere

The Printers Exchange is a sevem-story brick and reinforced concrete building with a curtain wall facade designed in a commercial adaptation of the Gothic Revival Style. The principal facade is executed in terra cotta with ribbed columns with foliated pendants and capitals dividing the facade into three bays. The spandrels consist of panels with Gothic arches. An ornate cornice completes the building.

With its proximity to the entertainment district, the building was designed and constructed to store movie films in large vaults.

Date: 1887, 1912

#### United States Department of the Interior National Park Service

## National Register of Historic Places Continuation Sheet

Minneapolis Warehouse Historic District, Hennepin County, MN

Section number \_\_7 Page \_\_\_58

153. Historic Name: commercial building

Common Name: American Custom Uniform Company

Address: 20 4th Street North

Architect: Long & Long Date: 1902

This three-story simple commercial brick building features window openings with stone sills and flat segmented arches and a flat projecting cornice with a dentil course.

154. Historic Name: George A. Dole Building

Common Name: Neaton Broussard and Associates/Larkspur/Geometric

Address: 118-122 4th Street North

Architect: Unknown Date: 1899

The two-story George A. Dole Building contains second story window areas framed by an arched arcade resting on brick piers. Each arch contains a keystone and an oculus window is placed above each pier. A corbelled cornice terminates in a brick parapet. Although the storefront has been altered, an original I beam is still in place.

This property was owned by Alexander M. Dole, a Canadian lumber baron who began investing in Minneapolis real estate in the 1850s. The Dole family owned several properties in the warehouse district and this building was constructed by Alexander M. Dole's son, George A. Dole.

155. Historic Name: Dole Building Common Name: The New French Cafe Address: 130 4th Street North

Architect: W. Muther/Charles A. Bergen

This two-story rectangular building of glazed white brick is largely a result of a 1912 expansion. The simple Commercial Style building features Chicago windows and a projecting cornice. The storefront has been altered.

### National Register of Historic Places Continuation Sheet

Minneapolis Warehouse Historic District, Hennepin County, MN

Section number \_\_\_\_7 Page \_\_\_59

Fourth Street North -- South side from Hennepin Avenue to 3rd Avenue North

156. Historic Name: Robitshek Building Common Name: 25 4th Street North Address: 25 4th Street North

Architect: Long, Lamoreaux and Long Date: 1919

The Robitshek Building is a five-story Beaux Arts composition constructed with brick and stylized terra cotta. An egg and dart molding frames the first floor storefront while five defined columns with ornate capitals divide the upper stories into four bays. Paired windows in each bay are organized as a vertical element within a rounded arch and are further defined by recessed spandrels. The elaborate cornice consists of projecting modilions and terra cotta medallions.

157. Historic Name: Philip Resler & Son Building

Common Name: James A. Miller Company

Address: 27 4th Street North

Architect: J.E. Nason Date: 1913, 1920

The Resler Building is a straightforward curtain wall structure with an identical three bay addition to the 1st Avenue facade constructed in 1920. This Commercial Style five-story brick building features Chicago windows on the first and second floors and simple brackets supporting a flat projecting cornice.

158. Historic Name: Winston, Farrington & Company

Common Name: Textile Building Address: 123 4th Street North

Architect: Long and Long Date: 1900

This impressive wholesale grocery warehouse for the Winston, Farrington, and Company is a five-story brick and terra cotta building designed in the Renaissance Revival Style. The first story of this tri-part facade contains pilasters constructed with striated brick and stylized capitals which divide the building into nine bays. The middle section features heavy corner bays containing single windows with flat segmented arches and keystones which flank the next three stories. The windows of the seven middle bays are paired and organized as vertical elements within a terra cotta molding. A secondary cornice separates the top story which is also organized with paired windows flanked by single window units. A flat projecting cornice with an ornamental Greek fret completes the building. A rear addition, identical to the design of the original buildings, was made in 1909 by Long, Lamoreaux & Long. This building retains total design integrity.

## National Register of Historic Places Continuation Sheet

Minneapolis Warehouse Historic District, Hennepin County, MN

Section number \_\_\_\_7 Page \_\_\_\_60

159. Historic Name: Minneapolis & St. Louis Railway Outbound Freight Depot Common Name: Minneapolis & St. Louis Railway Outbound Freight Depot

Address: 319 4th Street North

Architect: Unknown

Date: ca.1885

Of the once numerous depots which lined the railroad tracks in the warehouse district, this building, the Chicago Great Western Freight Station and the Chicago St. Paul Minneapolis and Omaha Railway Company Depot are the sole survivors. The Mpls and St. Louis Railway Outbound Freight Depot is a long rectangular building with both one- and two-story sections. The facades are organized by pilaster strips and rusticated stone provides the principal trim for the base, sills and lintels. A simple series of corbels completes the building.

Fifth Street North -- North side from 1st Avenue to 5th Avenue North

160. Historic Name: store/office

Common Name: Rosenthal Furniture Co.

Address: 22 5th Street North

Architect: Unknown Date: 1908

This two-story commercial building features a seven bay facade constructed of brick. The storefront has been altered and although the second story windows have been infilled, rusticated stone sills and flat segmented arches are still in place. The building is completed with a bracketed cornice.

161. Historic Name: Streeter Building

Common Name: Carlson Store Fixtures

Address: 26 5th Street North

Architect: Unknown Date: 1926

This three-story building was constructed with brick and reinforced concrete and built at a cost of \$40,000.00. The storefront has been altered and the upper stories covered with metal siding. It is noncontributing.

## National Register of Historic Places Continuation Sheet

Minneapolis Warehouse Historic District, Hennepin County, MN Section number \_\_\_7 Page \_\_61\_\_

162. Historic Name: Wyman Partridge & Company

Common Name: Wyman Building Address: 110 5th Street North

Architect: Kees & Colburn Date: 1916

This 12-story rectangular brick building was constructed in 1916 for the Wyman Partridge & Company, a large regional manufacturer and wholesaler of dry goods, whose headquarters was located at 400 1st Avenue North. It features a prominent Renaissance-inspired facade stating, "Wyman Partridge & Co." across the top of the building. An additional first floor entrance was added in 1934.

163. Historic Name: Booth Fisheries

Common Name: Minikahda Mini Storage

Address: 300 5th Street North

Architect: Unknown

This seven-story building was designed for cold storage and retained its original use until 1987 when it was converted to storage space. The building features a symmetrical 3 part facade with Renaissance detailing. The lower section has a rusticated base with brick striations but the emphasis is placed on the tall middle section and prominent cornice which have stylized corner pavilions and raised brick panels which divide and decorate the facade. The building has several bullseye windows.

Date: 1914

Date: 1913

164. Historic Name: The Minneapolis Ford Plant

Common Name: Ford Center Address: 420 5th Street North Architect: Kees & Colburn

The Minneapolis Ford Plant is a large, ten-story curtain wall building constructed with reinforced concrete, red pressed brick and terra cotta, and built at a cost of \$400,000. The exterior of the building expresses the structural system with pilasters, narrow spandrels, and large industrial windows. There is minimal decorative terra cotta trim at the top of the pilasters and cornice. This building retains total design integrity.

Ford had begun manufacturing automobiles in Minneapolis in 1912 in a converted warehouse at 66 South 3rd Street. Assembly at that location was not particularly efficient and this building was constructed to provide a moving assembly line for Model T cars and trucks. Nearly 600,000 Model Ts were manufactured here between 1915 and 1923 when Ford moved to larger facilities.

8. Statement of Significance		
Certifying official has considered the significance of this nationally	property in relation to other p	
Applicable National Register Criteria XA B	C D	
Criteria Considerations (Exceptions)	C D DE DF	□G
Areas of Significance (enter categories from instructions) _ARCHITECTURE	Period of Signific 1865-1930	Significant Dates
COMMERCE	- 1	
	Cultural Affiliation	1
Significant Person N/A	Architect/Builder Various	
State significance of property, and justify criteria, criteria	considerations, and areas an	d periods of significance noted above.

See Continuation Sheets

NPS Form 10-900-a (8-95)

OMB Approval No. 1024-0018

#### United States Department of the Interior National Park Service

## National Register of Historic Places Continuation Sheet

Minneapolis Warehouse Historic District, Hennepin County, MN

Section number \_\_8 Page \_\_1

The Minneapolis Warehouse Historic District is historically significant as an area of early commercial growth during the development of the City of Minneapolis and as the city's warehouse and wholesaling district which expanded during the late 19th and early 20th centuries when Minneapolis became a major distribution and jobbing center for the upper Midwest. The Minneapolis Warehouse Historic District is architecturally significant for its remarkably intact concentration of commercial buildings designed by the city's leading architects in styles which evolved from the Italianate Style of the 1860s to the curtain wall skyscrapers of the early 20th century. The district continues to play a role in the economic growth of Minneapolis with shops, restaurants, offices and residential units being developed along side longestablished commercial and industrial businesses.

The Minneapolis Warehouse Historic District developed initially as a result of its proximity to nearby St. Anthony Falls. The waterpower was first harnessed in 1823 for saw and grist mills by soldiers from the Fort Snelling garrison. By 1855, the same year the "Town of Minneapolis" was founded, sawmill production had reached 100,000 board feet a day and by 1869 12 sawmills were in operation. During the 1860s, flour mills began to replace sawmills as the principal industry using the waterfall's power. By 1880, 27 Minneapolis mills were producing over 2 million barrels of flour annually and Minneapolis became the nation's largest flour center, a position it held until 1930.

The city's first commercial center was located at Bridge Square, at the intersection of Hennepin and Nicollet Avenues, just east of the proposed historic district. This adjacent section of the warehouse district became a commercial auxiliary to the downtown area, and served the needs of the growing business district. By 1860, North First Street included a bank, a hotel, several retail establishments and taverns. These buildings were generally frame structures and during the next 20 years more hotels, stores and taverns were built as well as livery stables, blacksmith shops and carriage works. Surviving structures from this early period include the Pacific Block (89) built ca.1865 at 224 Washington Avenue North, The Anthony Kelly & Company (110) wholesale grocery built in 1877 at 125-129 Washington Avenue North, and the Lowry-Morrison Block (87) built in 1879 at 200-204 Washington Avenue North.

<sup>1.</sup> Minneapolis Riverfront Development Coordination Board, St. Anthony Falls Rediscovered (Minneapolis: 1980), P.10.

<sup>2.</sup> Ibid., p. 15

NPS Form 10-900-a

## United States Department of the Interior National Park Service

## National Register of Historic Places Continuation Sheet

Minneapolis Warehouse Historic District, Hennepin County, MN

Section number 8 Page 2

During this time, the area of North 1st Street beyond 3rd Avenue North, known as Upper North 1st Street, was too far from the commercial district to attract retail trade and developed into a residential district for some of Minneapolis' leading citizens. Daniel Bassett, an exchange broker, John L. Pomeroy, a lumberman and R.J. Mendenhall, a banker, all lived here until lumber interests had moved north and south along the river bank sending the residents in search of cleaner and quieter havens.

This area was critically impacted in 1867 by an event which would shape all future development in the warehouse district; the St. Paul and Pacific Railway completed a railroad bridge across the Mississippi River, linking 3rd Avenue North with the east side. This bridge, which logically crossed the river at Nicollet Island, gave Minneapolis its first direct rail communication with the outside business world and from that point on rail yards and tracks determined the location of industry in the warehouse district.

By the early 1880s, the Northern Pacific Railroad was opening up the Dakotas for settlement and:

the position of the Twin Cities as the hub of a rapidly expanding rail network led naturally to its becoming a center for the manufacture and distribution of agricultural implements. Immigrants followed the rail lines west into the newly opened territories, creating a demand not only for a greater number of agricultural implements but also for new agricultural techniques and new products --steel plows to break the tough prairie soil, mechanized harvesting machinery, and new sources of power to operate these machines.

National manufacturers of farm machinery began to seek warehouse space in Minneapolis and available sites along 3rd and 4th Avenues North adjacent to the railroad tracks were quickly depleted. Numerous warehouses were built in this area which became known as "Implement Row". The area began at 5th Street and 3rd Avenue North and extended along 3rd Avenue to 1st Street and eventually expanded west along spur tracks to 7th Avenue. "Implement Row" was served by the Chicago St. Paul Minneapolis and Omaha Railway Company Depot (41) which was built in 1880 at 56 4th Avenue North. During this period:

<sup>3.</sup> Ibid., p. 15

<sup>4.</sup> Society for Industrial Archeology, A guide to the Industrial Archieology of the Twin Cities (St. Paul: Minnesota Historical Society, 1983), p. 89.

### National Register of Historic Places Continuation Sheet

Minneapolis Warehouse Historic District, Hennepin County, MN

Section number \_\_\_8 Page \_\_3

the men who sold the new agricultural equipment were likely to be retail hardware dealers who selected machinery displayed in distributors warehouses in major urban centers. An implement dealer might travel from the Dakotas or Montana on the Northern Pacific Railroad to Minneapolis, stay overnight at Hotel Brunswick ("the best \$2.00 per day house in the city"), and in one day make his selection of a year's agricultural implements from the dozens of warehouses in the L-shaped "Implement Row".

Surviving implement warehouses from this period include the Lindsay Brothers Warehouse (1895) at 400 1st Street North (54); the Champion Bullding (1896) at 428 1st Street North (56); the Itasca "A" and "B" Warehouses (1886) at 702-708 1st Street North (64); and the Moline, Milburn and Stoddard Company building (1886) at 256 3rd Avenue North (33). Later implement warehouse construction included such notable buildings as the Dean & Company (1902) at 410 Washington Avenue North (92); the Minnesota Moline Plow Company (1901) at 401 3rd Street North (146); the Parlin and Orendorff Plow Company (1910) at 607 Washington Avenue North (124); and the Deere-Webber Co. (1902) at 800 Washington Avenue North (103). The most prominent implement companies which maintained facilities in the warehouse district include the Lindsay Brothers Company which became the largest independent farm implement wholesaler in the United States, the International Harvester Company of America who remained the largest producer of harvesting machines in the United States until the 1920s and the Deer Webber Company, a branch of the John Deere Company, which ultimately became the largest of the many implement companies serving the Midwest. The Twin Cities dominated the agricultural implement industry and:

served as the distributing center for agricultural implements and other manufactured products sold as far west as Montana, Idaho, and western Canada. By 1907 500,000 carloads a year were being shipped from the Twin Cities, 300,000 of which was classified as jobbing (distributing or wholesaling) business. By 1908 Minneapolis could boast that it was the largest distributing point in the world for agricultural implements. By 1915 the manufacture and distribution of farm equipment had succeeded the flour and grain trade as the biggest business in Minneapolis in dollar volume.

<sup>5.</sup> Ibid., p. 89

<sup>6.</sup> Ibid., p. 90.

NPS Form 10-900-a

OMB Approval No. 1024-0018

#### United States Department of the Interior National Park Service

### National Register of Historic Places Continuation Sheet

Minneapolis Warehouse Historic District, Hennepin County, MN

Section number \_\_8 Page \_\_4

The 1880s had also changed the complexion of the oldest section of the warehouse district which served the commercial needs of the downtown business community. Most of the earlier frame structures were replaced by brick buildings, typically 3 stories tall, although they continued to be used as stores, livery stables, blacksmith shops, hotels and taverns. However, as the Minneapolis business district moved further east, this area lost its commercial prominence and began to serve the workingmen of the warehouse district rather than the travelers and businessmen of previous years and by the turn of the century the area was becoming increasingly industrialized. Hotels dominate the surviving buildings of the 1880s in this area and include the Market Hotel (1888, No.46), the Foster House (1882, No.47), the Chicago House (1884, No.48), the American House (1884, No.72), the Hennepin Hotel (1888, No.51), and the Britannia Hotel (ca.1885, No.73), all located on 1st Street North.

By this time it was clear that conditions had been developing for Minneapolis to become a major wholesale center. "It was inevitable that the receiving market for grain and other farm products of the northwest should become in time the principal distributing market for the goods for which these products were to be exchanged. As the greatest grain market of the west Minneapolis was bound to become a jobbing city as well." The first wholesaling in Minneapolis was actually a result of the panic of 1857 which forced eastern markets to tighten credit with remote areas of the northwest. But some Minneapolis retailers managed to carry a large stock of goods and they extended credit to country storekeepers when their wholesaling sources had been eliminated. As a result, a number of general merchants began doing both a wholesale and retail business, but it was not until after the war that any exclusive jobbing business was found in Minneapolis. George L. Dale, President of the Jobbers' Association stated at a banquet held at the West Hotel in 1885 that:

A stranger visiting this city is so overwhelmed with the magnitude of the vast manufacturing interests of lumber, flour, etc., and the immense wheat traffic which has made this the largest wheat

<sup>7.</sup> Minneapolis Riverfront Development Coordination Board, St. Anthony Falls Rediscovered, p. 16.

<sup>8.</sup> Horace B. Hudson, A Half Century of Minneapolis (Minneapolis: The Hudson publishing Co., 1908), p. 426.

# National Register of Historic Places Continuation Sheet

Minneapolis Warehouse Historic District, Hennepin County, MN

Section number 8 Page 5

market in the country outside of New York, that other large interests are dwarfed and lost sight of for the moment. Very few people are aware of the extent of the growth of the jobbing trade of Minneapolis; and its progress has been so quiet and unostentatious, that we who are engaged in it have not realized its magnitude. In 1868 there was but one wholesale house in the city, when the grocery house of Anthony Kelly & Co. established an exclusive jobbing business. In 1870 there were but three wholesale houses, with a business amounting to but \$1,000,000. In 1876 it had reached upwards of \$5,000,000 but there were then many important branches of trade entirely unrepresented....In 1878 the sales had risen to \$10,486,000.

Wholesalers were naturally attracted to the area northwest of the business district where land values were relatively low and railroad lines nearby. Many wholesalers began modest business in the area of Washington Avenue North with the leading lines in 1878 consisting of (1) groceries, fruit and cigars, (2) dry goods, notions and clothing and (3) produce and commission. Many of these small businesses merged and expanded and would move several times within the warehouse district in order to acquire larger facilities. Such was the case with the North Star Boot and Shoe Conpany, the George Newell Company and the Wyman, Partridge & Company, each of whom had been located on Washington Avenue North only to ultimately move to massive warehouse buildings along 1st Avenue North. This rapid growth is reflected in the wholesale statistics when in "1880 the wholesale trade was estimated at about \$24,000,000; in 1890, at \$135,000,000; in 1900, about \$200,000,000; and in 1907 about \$280,000,000." The leading wholesale lines at the time were groceries, fruits and produce, agricultural implements, machinery, hardware and dry goods. In addition to the substantial business involving agricultural implements, by 1916 Minneapolis claimed to be one of the 2 or 3 largest fruit distributing centers in the country.

Wholesale trade had developed in the 1860s in St. Paul, a full decade earlier than in Minneapolis and even in 1880 jobbing in St. Paul far outstripped Minneapolis. Yet, as Minneapolis became the chief market for the grain of the northwest, by 1890 St. Paul was overtaken in the amount of business done. During this period the wholesale trade of St. Paul had doubled while that of Minneapolis increased over 4 times. Minneapolis would ultimately hold a considerable lead and claimed the distinction of a billion dollar market since 1919. Together the Twin Cities:

<sup>9.</sup> Minneapolis Business Souvenir (Minneapolis: Bachellor and Furbush, Steam Printers, 1885), p.2.

<sup>10.</sup> Hudson, A Half Century of Minneapolis, p. 434.

## National Register of Historic Places Continuation Sheet

Minneapolis Warehouse Historic District, Hennepin County, MN

Section number \_\_8 Page \_\_6

have long been an important wholesale center serving the centralnorthwestern states. Before 1870 the jobbing industry had not
been large in either city. The population of Minnesota was less
than half a million, and that of the Dakotas and Montana, was very
small. Manufactured products had been supplied largely by Chicago
and St. Louis wholesalers. After 1870 the population and commerce
expanded rapidly in the Northwest. The trade of St. Louis
wholesalers in the area declined with the completion of the first
railroad from the East to the Mississippi. This event had
established Chicago as the principal source of manufactured goods
in the area, but by the turn of the century the position of Twin
City wholesalers had become firmly established. ....Since 1900
the Twin Cities have been the center of wholesale distribution for
the area comprised of Minnesota, North and South Dakota, a large
part of eastern Montana, northern Iowa, and western Wisconsin.

The warehouse district continued to grow and eventually expanded north of Hennepin Avenue from the river to 6th Street and along Washington Avenue and the adjacent side streets with rows of massive warehouses constructed after the turn of the century. By 1920 there were approximately 300 warehouse businesses in Minneapolis.

The physical and architectural character of the warehouse district, complete with steel truss bridges and cobblestone streets, has remained remarkably unchanged since the early 20th century. Many of the buildings were designed by the city's most talented and successful architects whose work is often scarcely represented in other parts of the city. Every major architectural style was employed from the Italianate, Queen Anne and Richardsonian Romanesque to numerous classically inspired revivals and the curtain wall Commercial Styles. Structurally, the heavy timbered mill and semi-mill construction eventually gave way to structural steel and innovative designs in reinforced concrete. For these reasons the Minneapolis Warehouse Historic District is a showcase of commercial architecture in the Midwest. The following are among the notable architects who designed buildings in the warehouse district.

<sup>11.</sup> Roland S. Vaile and Alvin L. Nordstrom, <u>Public Merchandise Warehousing in the Twin Cities</u> (Minneapolis: University of Minnesota Press, 1932), p. 13-14.

### National Register of Historic Places Continuation Sheet

Minneapolis Warehouse Historic District, Hennepin County, MN

Section number \_\_\_8 Page \_\_7

Charles E. Bell (1858-1932) was educated in Philadelphia and worked as a carpenter for 7 years before moving to the Midwest where he practiced with a succession of partners. Together with John H. Kent, Bell designed the Montana State Capitol; he was also responsible for the South Dakota Capitol as well as numerous county courthouses in Minnesota, South Dakota, Iowa and Wisconsin. His buildings are usually designed in the Beaux Arts or Renaissance Revival Styles. Bell designed the Brin Glass Company building in the Warehouse District in 1919, his last known work.

George Emile Bertrand (1859-1931) and Arthur Bishop Chamberlin (1865-1933) formed a successful partnership in 1897 which resulted in numerous classically-inspired residential and commercial buildings. Bertrand studied architecture in Boston and Minneapolis and wrote various articles on classical architecture which were published in <a href="The Western Architect">The Western Architect</a>. Chamberlin was born in Ohio and moved to Minneapolis where he received his architectural education. Their Minneapolis designs include The Northwestern Knitting Company (1906), the Minneapolis Athletic Club (1912) and the Physicians and Surgeons Building (1910/1915). Bertrand and Chamberlin designed 9 buildings in the Warehouse District including the Dean & Company warehouse (1902), the Northwestern Glass Company buildings (1912/1918) and the Parlin and Orendorff Plow Company (1910).

Christopher Adam Boehme (1865-1916) was educated at the University of Minnesota and worked with Warren B. Dunnell for 14 years before forming a partnership with Victor Cordella (1872-1937) which lasted from 1903-11. Cordella was born in Poland and studied at the Royal Academy of Art in Krakow before coming to the United States in 1890 where he worked with Cass Gilbert. Boehme and Cordella's most famous design was the Svan Turnblad residence (now The American Swedish Institute, 1903). The firm designed three buildings in the Warehouse District including the P.F. Laum & Sons building (1903). Boehme individually designed six additional buildings which included several for the Gluek Brewing Company as well as the Maytag Company Building (1916).

## National Register of Historic Places Continuation Sheet

Minneapolis Warehouse Historic District, Hennepin County, MN

Section number \_\_\_8 Page \_\_8

Cass Gilbert (1859-1934) was educated at the Massachusetts Institute of Technology and worked for the prestigious New York firm of McKim, Mead and White before returning to St. Paul in 1883. He practiced architecture in St. Paul with another M.I.T. student, James Knox Taylor, until 1891 and maintained a St. Paul office until 1910 when he moved his entire practice to New York City. He is Minnesota's best known architect and one of his most widely acclaimed designs was the Minnesota State Capitol (1895-1905). Gilbert extensively remodeled the Realty Company Warehouse in the Warehouse District in 1902 and 1906.

Warren H. Hayes (1849-1899) graduated from Cornell University in 1871 and practiced architecture in New York for ten years before moving to Minneapolis in 1881. He had specialized in church design on the east coast and designed the First Congregation Church (1886) and the Wesley United Methodist Church (1890) in Minneapolis. His buildings in the Warehouse District include the Lyman-Eliel Drug Company (1892) and the Creamery Package Manufacturing Company (1895).

Edwin Hawley Hewitt (1874-1939) and Edwin H. Brown (1875-1930) formed a highly successful partnership which was organized in 1911 and lasted until Brown's death in 1930. Edwin Hewitt was educated at the University of Minnesota, the Massachusetts Institute of Technology and the L'Ecole des Beaux Arts. Brown studied at Harvard and the Worcester Polytechnic Institute. Together they designed various buildings in Minneapolis including the Hennepin Avenue Methodist Church (1914), St. Mark's Episcopal Church (1908-11), the Northwestern Bell Telephone Company (1934) and the Metropolitan National Bank building (1906). Hewitt and Brown designed 3 buildings in the warehouse district, the Gurley Candy Company factory (1915), the Northern Bag Company (1920). and the Loose Wiles Biscuit Company (1910).

Harry Wild Jones (1859-1935) was born in Michigan and received his architectural education at Brown University and M.I.T. In 1883 he worked as a draftsman for Henry Hobson Richardson before coming to Minneapolis. Jones was employed by William Channing Whitney and James C. Plant for two years before he opened his own office in 1885. He also served as a Professor at the University of Minnesota and as President of the Minnesota Chapter of the AIA. His Minneapolis designs include the Lakewood Cemetery Chapel (1908), the Minnetonka Yacht Club (razed) and West High School (razed). He also designed churches in China, India and Burma. Jones designed two of the best known buildings in the Warehouse District, the Lindsay Brothers Warehouse (1895) and the Butler Brothers Building (1906).

# National Register of Historic Places Continuation Sheet

Minneapolis Warehouse Historic District, Hennepin County, MN

Section number \_\_8 Page \_\_9

Frederick G. Kees (1852-1927) and Serenus Milo Colburn (1871-1927) formed a highly successful partnership (1900-1921) responsible for some of the best known commercial buildings in Minneapolis. Kees was born in Baltimore and served an apprenticeship in the offices of E.C. Lind from 1865-1878 before moving to Minneapolis. He worked briefly for LeRoy Buffington and eventually formed the well known partnership of Long and Kees (1884-1898), for which Kees was the principal designer. He also pursued various business interests and was President of the Western Architectural Publishing Co. and Auto Gas Regulating Co. Serenus Colburn came to Minneapolis from Connecticut at the age of 25 and was employed as an apprentice to James C. Plant from 1886-1891. He eventually became William Channing Whitney's head draftsman in the 1890s. Together Kees and Colburn designed such well known buildings in Minneapolis as the Advance Thresher Building (1900), the Emerson Newton Plow Co. (1904) and the Pittsburgh Plate Glass Company (1910), considered to be the best commercial/industrial building designed in the city. They designed four buildings in the Warehouse District, the Deere Webber Company (1902), the Stearn Building (1904), the Minneapolis Ford Plant (1913) and the Wyman Partridge and Company (1916).

The firm of Long and Kees and their successors dominate the warehouse district with a total of 18 buildings. Franklin Bidwell Long (1842-1912), considered the city's first example of a businessman architect, was born in New York and later moved to Chicago in 1859 where he worked for several firms before coming to Minneapolis in 1868. He worked independently and with a number of partners before forming a partnership when Frederick Kees in 1883. Their impressive Minneapolis designs, usually in the Richardsonian Romanesque Revival Style, include the Lumber Exchange Building (1885), the Masonic Temple (1885), the Minneapolis Public Library (1886, razed), the Minneapolis City Hall and Hennepin County Courthouse (1888) and the Flour Exchange Building (1892). The partnership dissolved in 1898. Franklin Long's son Louis L. Long (1870-1925) had joined the firm and the partnership was then known as Long and Long until 1909 when Lowell A. Lamoreaux (1861-1922), a long time associate, was made a full partner. The firm remained Long, Lamoreaux and

## National Register of Historic Places Continuation Sheet

Minneapolis Warehouse Historic District, Hennepin County, MN

Section number \_\_\_ 8 Page \_\_ 10

Long until 1920 when Olaf Thorshov (1882-1928) became a partner and it became Long, Lamoreaux and Thorshov. The partnership then became Long and Thorshov from 1922 to 1950. The firm holds the distinction of being the second oldest architectural firm in duration in the State of Minnesota. The varied designs by this firm in the warehouse district include such notable buildings as the Champion Building (1896), the Kingman Building (1886), the Wyman, Partridge and Company (1896), the Furtex Building (1909), the Winston, Farrington and Company (1900), the Robitshek Building (1919), the Bradshaw Brothers Building (1925) and the LaVoris Chemical Company (1922).

Gottlieb Magney (1884-19--?) and Wilbur H. Tusler (1891-1985) formed a partnership in 1917 which produced one of Minneapolis' most famous buildings, the Foshay Tower (1929) which was the City's tallest building until 1972. They also designed the Minneapolis Post Office (1931-33) and several Minneapolis hospitals. They designed the S.T. McKnight Co. building in 1925 in the warehouse district.

Charles S. Sedgwick (1856-1922) was born in New York and worked for Issac G. Perry in Binghamton for 12 years as an apprentice, foreman, and draftsman. He moved to Minneapolis in 1884 where he began a large practice which consisted mainly of residential work. In 1900 he published a number of plan books with Glenn L. Saxton for small homes, churches and store buildings. His Minneapolis designs include the George Baird house (ca.1885), the Andrew Presbyterian Church (1890), the McKnight Newell house (1888), and the Westminister Presbyterian Church (1896-98). Sedgwick design the Commercial Building (1902) in the warehouse district.

Edward S. Stebbins (1854-1934) studied at M.I.T. and worked for McKim, Mead and White before coming to Minneapolis in 1877. He was the first product of a collegiate architectural education to practice in Minneapolis and was best known as a designer of schools, churches and public buildings. Stebbins was the official architect for the Board of Education. His designs in the warehouse district include two stores on Washington Avenue (1890 and 1892) and a warehouse at 128 North 3rd Street (1890).

## National Register of Historic Places Continuation Sheet

Minneapolis Warehouse Historic District, Hennepin County, MN

Section	number	8	Page .	11	
00011011	110111001		9		_

Carl F. Struck (1842-1912) was born in Norway and educated in Oslo and Copenhagen before emigrating to the United States in 1865. He supervised the construction of various buildings in Brooklyn, Cleveland and Chicago and ultimately settled in Minneapolis in 1881. The majority of his important commissions were for Scandinavian fraternal buildings and churches. His Minneapolis designs include Dania Hall (1886) and the Pracna Building (1890). Struck designed the Chicago House (1884) in the warehouse district.

Claude Allen Porter Turner (1869-1955) graduated from Lehigh University in Bethlehem, Pennsylvania in 1890 with an engineering degree. He worked for a number of bridge construction companies as a civil and structural engineer before coming to Minneapolis in 1897. He was employed by the American Bridge Company for a period of time but began his own business in 1901 as a designer, engineer and contractor for concrete work. He eventually opened offices in New York, Chicago and Winnipeg. Turner was a forerunner in the development of reinforced concrete and eventually patented over 30 processes for various forms of reinforcement and types of centering for reinforced concrete construction. In 1898 he used the slab system supported by girders spanning columns but by 1903 concluded he could delete the beam and thus may have invented the concept of the first flat slab on mushroom columns. By 1913 the process was used in over 1,000 buildings throughout the world. The process reduced unuseable space as well as construction time and materials. Turner initiated one of the most efficient forms of construction in reinforced concrete and won enduring acclaim from the engineering community. C.A.P. Turner's four buildings in the warehouse district include the Wis∞nsin Central Freight Station (1907), the Green and DeLaittre Company (1908), the Produce Exchange Building (1912), and the Great Northern Warehouse (1919-21).

William Channing Whitney (1851-1945) graduated from Massachusetts State College in 1872 and moved to Minneapolis three years later in 1875. He is best known for palatial residential works in reserved classical styles. His designs in the warehouse district include the Baker Importing Co. (1884), the Minneapolis Iron Store (1896-97) and a warehouse building at 322 1st Avenue North (1903).

NP8 Form 10-900-a

OMB Approval No. 1024-0018

#### United States Department of the Interior National Park Service

## National Register of Historic Places Continuation Sheet

Minneapolis Warehouse Historic District, Hennepin County, MN

Section number \_\_\_8 Page \_\_\_12

The 1920s brought a long period of decline to the warehouse district as a result of changes in wholesaling and transportation and general economic conditions. By 1932 it was noted that:

during the past ten years important changes have occurred in wholesale distribution in the Twin Cities. There has been, for example, a gradual but steady decrease in the number of large wholesale firms in the grocery, dry-goods, drug and hardware fields as a direct result of near failure or consolidation of individual concerns. In the grocery field the tendency has been toward smaller trade areas. The main causes of these changes have been the growing importance of chain stores, the increasing sales of mail-order houses, the tendency of large manufacturers to establish their own branches, the increasing cost of transportation, and the development of the motor truck with the attendant decentralization of wholesaling.

Once the railroad began to lose importance many wholesalers found it more profitable to build simple one story warehouses in suburban areas rather than maintain multi-story structures in the City where they had been previously located close to rail transportation. Wholesaling had also been affected in the early 1920s when preferential freight rates on finished flour were eliminated by the Interstate Commerce Commission. As a result, it became less expensive to ship wheat by water to Buffalo, New York rather than finish it in Minneapolis before shipment. Changes in the farm machinery industry and the eventual collapse of American agriculture in the 1920s and 1930s were also important factors in the decline of the implement business. "In 1900 there were 25 machinery companies headquartered in the district, by 1930 only five remained.." The Great Depression brought further decline to the Warehouse district as well.

During this period of economic stagnation many buildings fell vacant and into disrepair while other property owners retained their businesses but neglected to maintain their buildings. For these reasons and because the warehouse district remained some distance from the centers of development in the city, a remarkable number of buildings have been preserved intact. The first project to focus attention on the revitilization potential of the warehouse district was the 1973 renovation of the Butler Brothers Building into shops, restaurants and offices. Since then various projects have created studios, residential units and numerous commercial enterprises.

<sup>12.</sup> Vaile, Public Merchandise Warehousing in the Twin Cities, p. 18.

<sup>13.</sup> Minneapolis Riverfront Development Coordination Board, St. Anthony Falls Rediscovered, p. 17.

See Conti	nuation	Sheet				
			X See continuation	sheet		
Previous document	tation on file	(NPS):	Empor communication	- Chicat		
preliminary determination of individual listing (36 CFR 67)			Primary location of	Primary location of additional data:		
has been requested				x State historic preservation office		
previously listed in the National Register				Other State agency		
previously determined eligible by the National Register designated a National Historic Landmark			Local governme	Federal agency		
recorded by Historic American Buildings			University			
Survey #			Other			
recorded by Historic American Engineering Record #		Specify repository:				
10. Geographic	al Data					
Acreage of propert	ty111_a	cres				
UTM References						
	8 4 6 0	[4, 9] 8, 1 6, 0, 0	B [1, 5] [4] 7, 9 0	3, 0 4,9 8,1 0,5,0		
Zone Easting	1	Northing	Zone Easting	Northing		
$C \begin{bmatrix} 1 \\ 1 \end{bmatrix} \begin{bmatrix} 4 \\ 7 \end{bmatrix}$	8 3 5 0	4, 9 8, 0 5, 2, 0	D 1,5 4 7,8 0	8, 0   4, 9   8, 0   9, 6, 0		
			X See continuation sheet			
Verbal Boundary [	Description					
		Minneapolis Warehouse nying maps entitled "M				
		to a scale of 1" = 20		,		
1989." It						
1989." It			X See continuation	n sheet		
	<b>.</b>			7 7707 77		
Boundary Justifica	1110	boundaries for the di	strict were determine	d by the highest con-		
Boundary Justifica	as of wh	olesale/warehouse stru	strict were determine	d by the highest con- several vacant expanses		
Boundary Justifica centrated are of land which	as of wh	olesale/warehouse stru er retain any historic	strict were determine ctures as well as by associations. These	d by the highest con- several vacant expanses vacant areas include		
Boundary Justifica centrated are of land which a large area which once se	as of wh no long south of erved as	olesale/warehouse stru er retain any historic the Mississippi River a railroad yard, and a	strict were determine ctures as well as by associations. These	d by the highest con- several vacant expanses		
Boundary Justifica centrated are of land which a large area which once se	as of wh no long south of erved as	olesale/warehouse stru er retain any historic the Mississippi River a railroad yard, and a	strict were determine ctures as well as by associations. These	d by the highest con- several vacant expanses vacant areas include south of North 1st St. ea south of 3rd Street		
Boundary Justifica centrated are of land which a large area which once se	as of who no long south of arved as tof 2nd	olesale/warehouse stru er retain any historic the Mississippi River a railroad yard, and a	strict were determine actures as well as by associations. These a rectangular area vacant "L"-shaped ar	d by the highest con- several vacant expanses vacant areas include south of North 1st St. ea south of 3rd Street		
Boundary Justifica centrated are of land which a large area which once se North and wes	as of who no long south of crved as at of 2nd	olesale/warehouse stru er retain any historic the Mississippi River a railroad yard, and a	strict were determine actures as well as by associations. These a rectangular area vacant "L"-shaped ar	d by the highest con- several vacant expanses vacant areas include south of North 1st St. ea south of 3rd Street		
Boundary Justificate centrated are of land which a large area which once se North and wes	as of who no long south of arved as at of 2nd ared By  Rolf T	olesale/warehouse struger retain any historical the Mississippi River a railroad yard, and a Avenue.	strict were determine actures as well as by associations. These a rectangular area vacant "L"-shaped ar	d by the highest con- several vacant expanses vacant areas include south of North 1st St. ea south of 3rd Street i sheet		
Boundary Justificate centrated are of land which a large area which once se North and wes 11. Form Preparame/title	as of who no long south of arved as at of 2nd ared By  Rolf T	olesale/warehouse struger retain any historical the Mississippi River a railroad yard, and a Avenue.  C. Anderson  Park Avenue South	strict were determine actures as well as by associations. These a vacant "L"-shaped ar See continuation date	d by the highest con- several vacant expanses vacant areas include south of North 1st St. ea south of 3rd Street		

9. Major Bibliographical References

## National Register of Historic Places Continuation Sheet

Minneapolis Warehouse Historic District, Hennepin County, MN

Section number \_\_\_9 Page \_\_1

Major Bibliographical References

- American Journal of Progress. New York: 1898.
- Anfinson, Scott F. Archaeological Potentials of the West Side of the Central Minneapolis Waterfront. St. Paul: Minnesota Historical Society, 1984.
- City of Minneapolis. Building Permits Division. Building permits for Warehouse District buildings.
- Gebbard, David, and Tom Martinson. A Guide to the Architecture of Minnesota. Minneapolis: University of Minnesota Press, 1972.
- Hartsough, Mildred Lucille. The Twin Cities as a Metropolitan Market.

  Minneapolis: The University of Minnesota, 1924.
- Hudson, Horace B. A Half Century of Minneapolis. Minneapolis: The Hudson Publishing Co., 1908.
- Kane, Lucille M. <u>The Waterfall That Built A City</u>. St. Paul: Minnesota Historical Society, 1966.
- Minneapolis Business Souvenir. Minneapolis: Bachellor and Furbush, 1885.
- Minneapolis Riverfront Development Coordination Board. Saint Anthony Falls Rediscovered. Minneapolis: 1980.
- Pen and Sunlight Sketches. Minneapolis: Phoenix Publishing Co., 1893.
- Sanborn Map Co. Sanborn insurance maps. New York: Sanborn Map Co., 1912.
- Society for Industrial Archeology. <u>A Guide to the Industrial Archeology of</u>
  the Twin Cities. St. Paul: Minnesota Historical Society, 1983.
- Torbert, Donald R. <u>Significant Architecture in the History of Minneapolis</u>. Minneapolis City Planning Commission, 1969.
- Vaile, Roland S., and Alvin L. Nordstrom. <u>Public Merchandise Warehousing in</u> the <u>Twin Cities</u>. Minneapolis: University of Minnesota Press, 1932.

## National Register of Historic Places Continuation Sheet

Minneapolis Warehouse Historic District

Section number \_\_\_\_\_10 \_\_\_ Page \_\_\_1\_\_\_

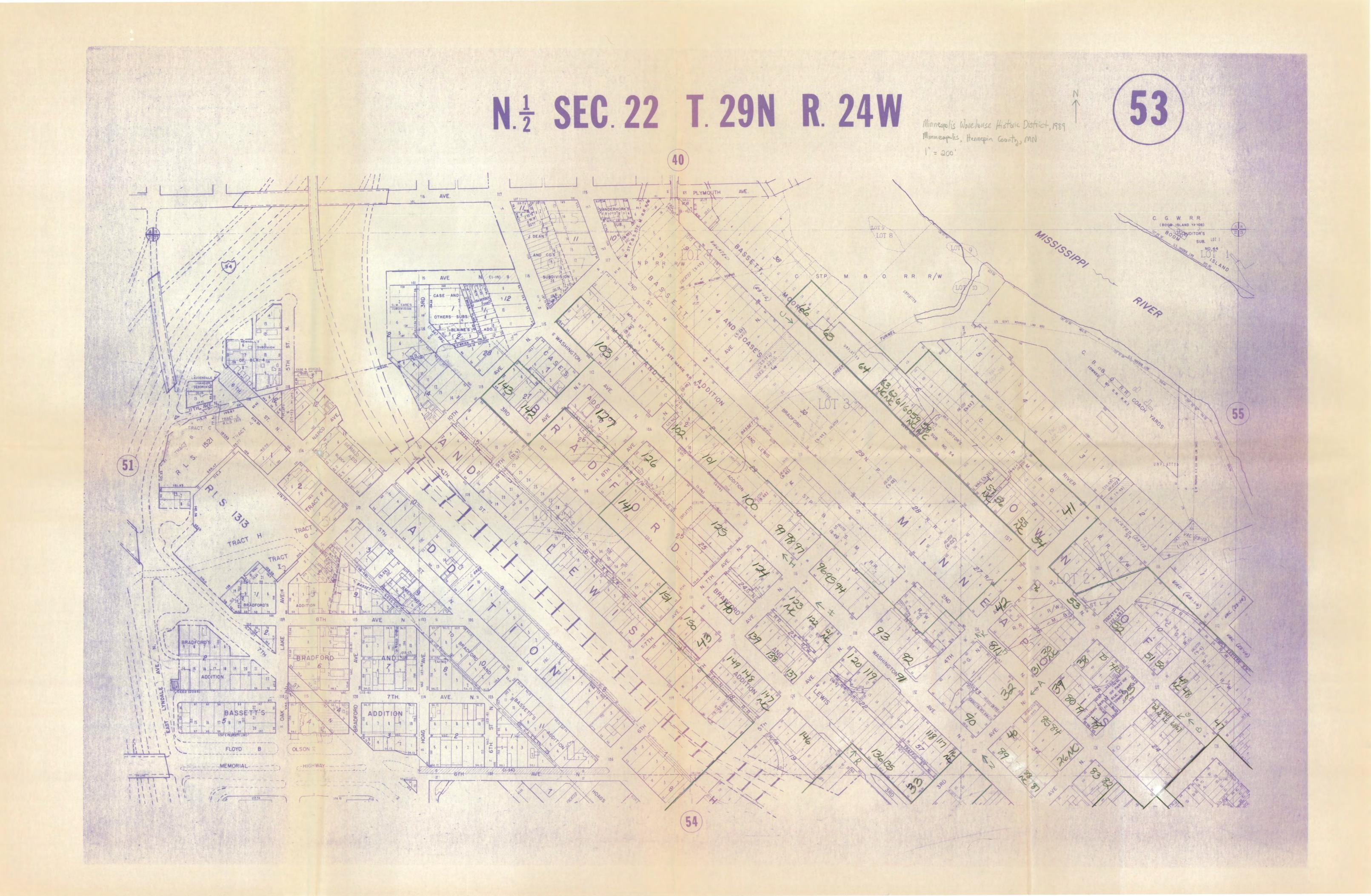
UTM References (continued)

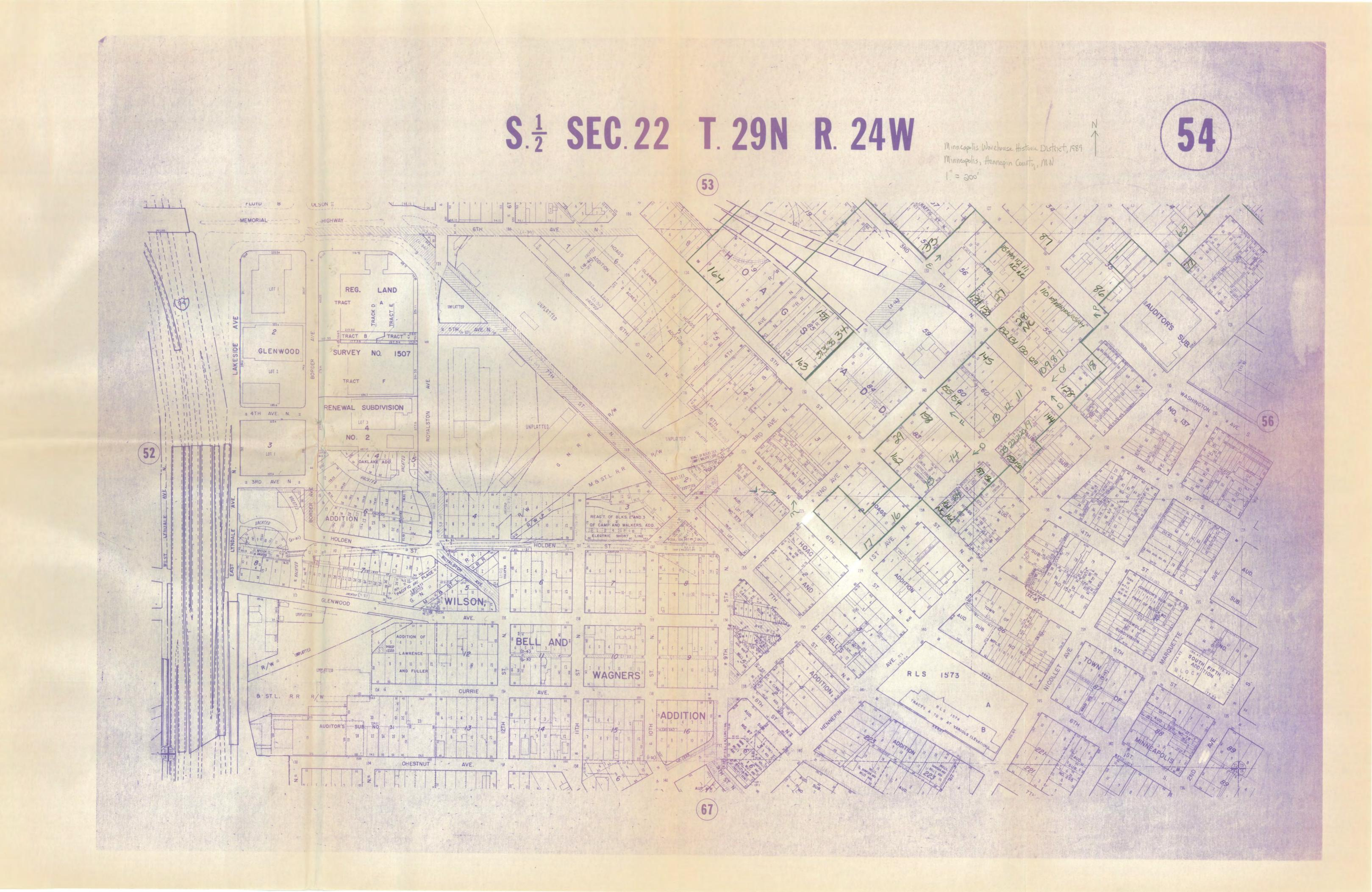
E: 15/478060/4981260

F: 15/477820/4981610

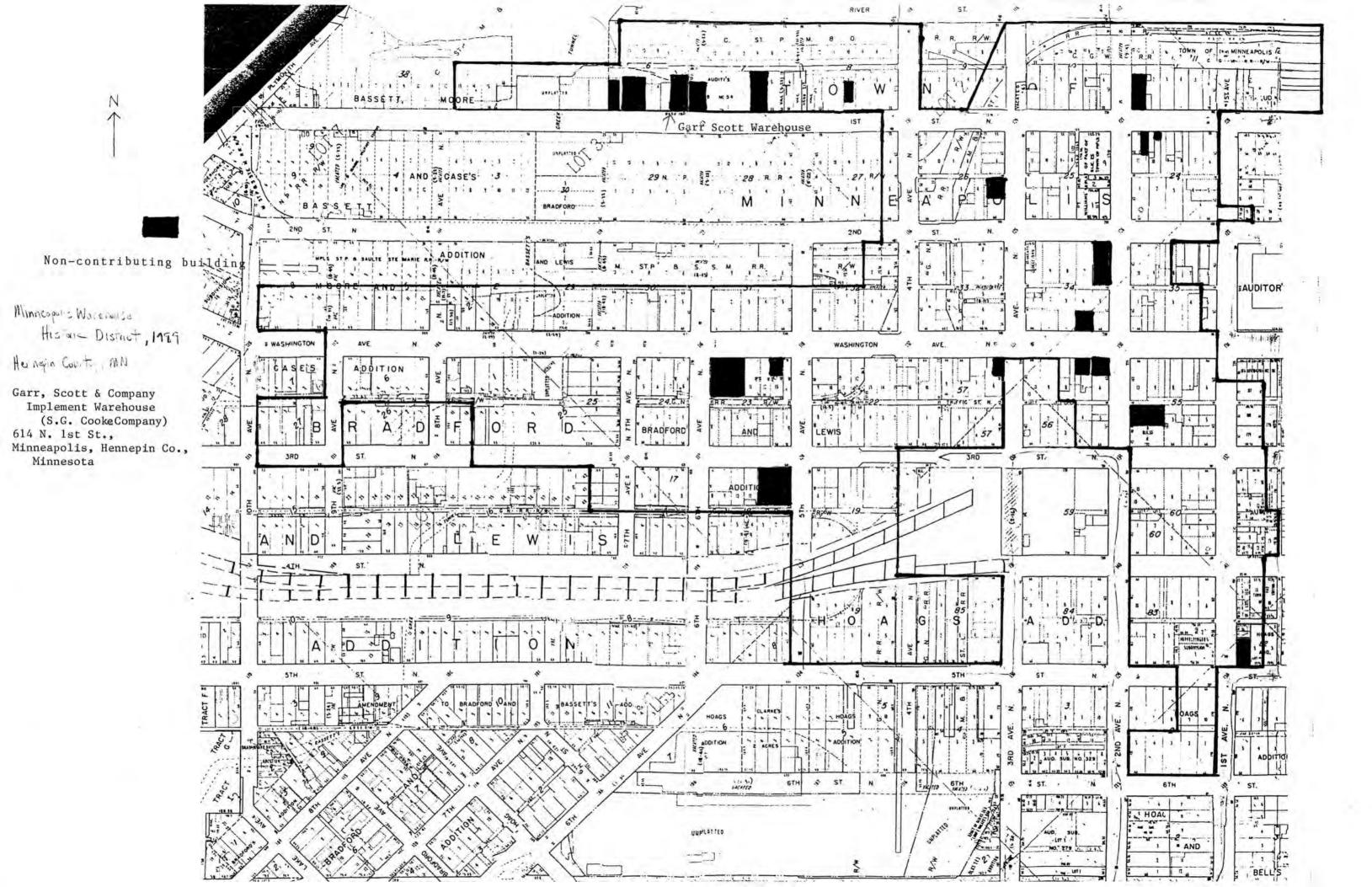
G: 15/477970/4981760

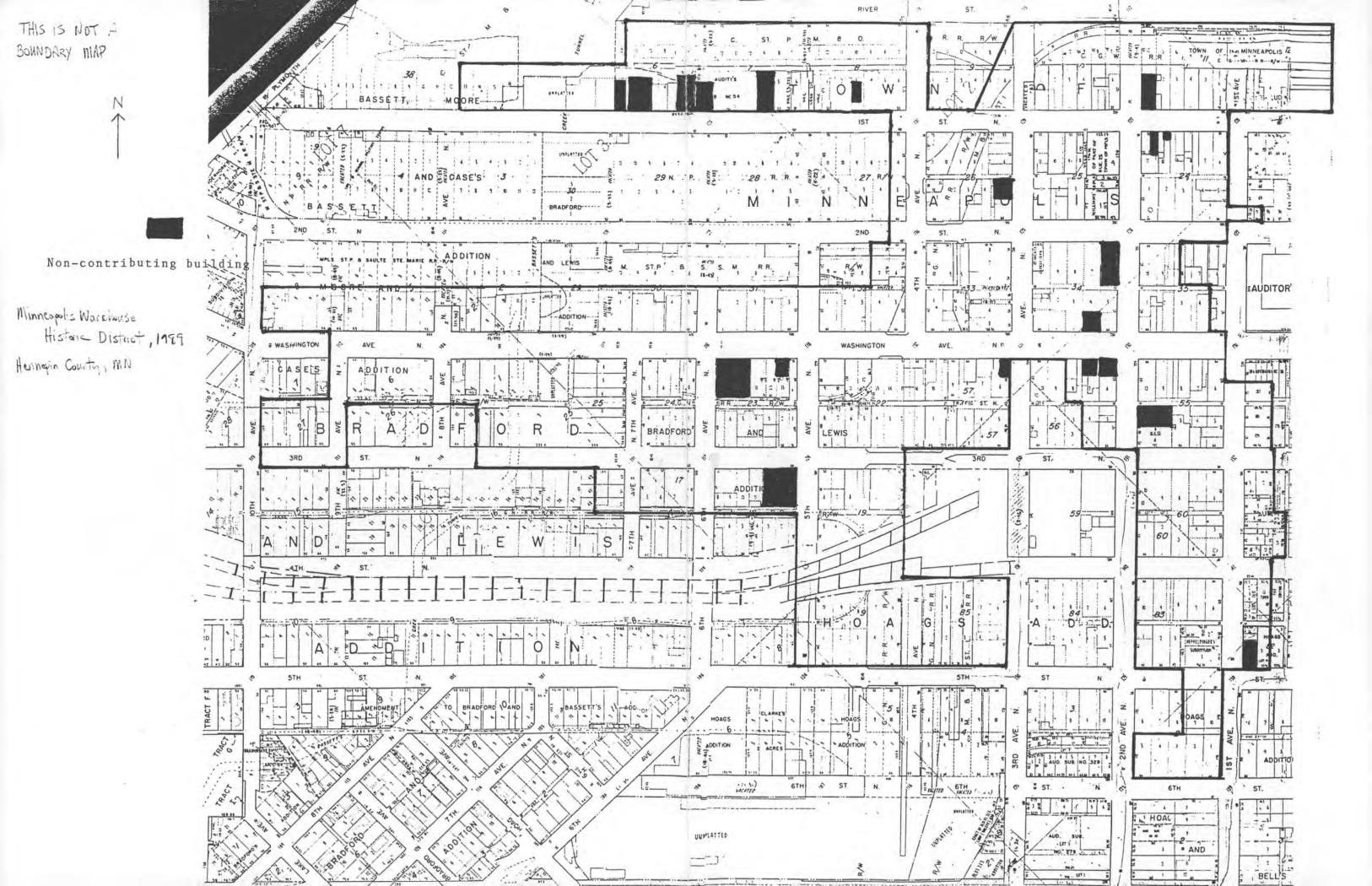
H: 15/478290/4981740











To place on the predicted North American Datum 1983,

move the projection lines 7 meters north and 17 meters east as shown by dashed corner ticks



Minneapolis Warehouse Historic District Hennepin County, MN 08219-0A

LANGON BLdg. NO 11

Langdon Building, Minneapolis Warehouse Historic District

08219-0A

Minneapolis, MN
Rolf T. Anderson
October 1983
MN Hist. Soc. 690 Cedar St. St. Paul, MN 55101
focing West
No. 11

From the Collection of the MINNESOTA HISTORICAL SOCIETY

DO NOT REPRODUCE
WITHOUT WRITTEN PERMISSION




Minneapolis Warehouse Historic District Hennepin County, MN 08219-19

Butler Boos. NO 17

Rolf T. Anderson October 1985 MN Hist. Soc. 690 Cedar St. St. Paul, MN 55101 facing North No. 17

From the Collection of the
MINNESOTA HISTORICAL SOCIETY

DO NOT REPRODUCE WITHOUT WRITTEN PERMISSION



Minneopolis Warehouse Historic District Hennepin County, MN

18206-5

Stear Didg.

NO 23

Rolf T. Anderson

November 1985

MN Hist. Soc. 690 Cedar St. St. Paul, MN 55101

facing S

No. 23

From the Collection of the MINNESOTA HISTORICAL SOCIETY

DO NOT REPRODUCE WITHOUT WRITTEN PERMISSION



Minneapolis Warehouse Historic District Hennepin County, MN 08255-16

P.F. Laum + Sons, Minne apolis Warehouse Historic District

08255-16

Minneapolis, MN

Roff T. Anderson

November 1985

MN Hist. Soc. 690 Cedar St. St. Paul, MN 55101

facing East

No. 24

From the Collection of the
MINNESOTA HISTORICAL SOCIETY

DO NOT REPRODUCE
WITHOUT WRITTEN PERMISSION



Minneapolis Warehouse Historic District Hennepin County, MN 08849-0

Commercial Building, Minneapolis Warehouse Historic District

08849-0

Minneapolis, MN

Rolf T. Anderson

November 1986

MN Hist. Soc. 690 Cedar St. St. Paul, MN 55101

facing NW

No. 30

(noncontributing)

From the Collection of the MINNESOTA HISTORICAL SOCIETY

DO NOT REPRODUCE
WITHOUT WRITTEN PERMISSION



Minneapolis Warehouse District Hennepin County, MN 08219-7

MOLINE, MIL BURN : Stoddard CO NO 33

Minneapolis, MN

Rolf T. Anderson

October 1985

MN Hist. Soc. 690 Cedor St. St. Paul, MN 55101

tacing North

No. 33

From the Collection of the MINNESOTA HISTORICAL SOCIETY

DO NOT REPRODUCE WITHOUT WRITTEN PERMISSION



Minneapolis Warchouse Historic District Hennepin County, MN 08211-6

Hotel/Restaurant, Minneapolis Warehouse Historic District Minneapolis, MN Rolf T. Anderson October 1985 MN Hist. Soc. 690 Cedar St. St. Paul, MN 55101 Camera facing N No. 45

From the Collection of the
MINNESOTA HISTORICAL SOCIETY

DO NOT REPRODUCE
WITHOUT WRITTEN PERMISSION

Minneapolis Warehouse Historic District Hennepin County, MN 08211-8

Chicago House Hotel, Minneapolis Warehouse Historic District Minneapolis, MN 08211-8

MN Hist Soc. 690 Cedar St. St. Paul, MN 55101 Facing N No. 48

Rolf T. Anderson

October 1985

From the Collection of the MINNESOTA HISTORICAL SOCIETY

DO NOT REPRODUCE WITHOUT WRITTEN PERMISSION



Minneapolis Warehouse Historic District Hennepin County, MN 08211-9

shop-warehouse - won contributing way9

Shop/Warehouse, Minneapolis Warehouse Historic District

08211-9

Minneapolis, MN

Rolf T. Anderson

October 1985

MN Hist. Soc. 690 Cedar St. St. Paul, MN 55101

facing N

No. 49

(noncontributing)

From the Collection of the MINNESOTA HISTORICAL SOCIETY

DO NOT REPRODUCE
WITHOUT WRITTEN PERMISSION



Minneapolis Ware house Historic District Hennepin County, MN 08211-11

Hennepin Hotel

Hennegin Hotel, Minneapolis Warehouse Historic District Minneapolis, MN Rolf T. Anderson October 1985

MN Hist. Soc. 690 Cedar St. St. Paul, MN 55101

facing NE

No. 51

08211-11

From the Collection of the MINNESOTA HISTORICAL SOCIETY

DO NOT REPRODUCE
WITHOUT WRITTEN PERMISSION



Minneapolis Warehouse Historic District Hennepin County, MN 08211-17

Linds 44 Beos. Co. NO 5

Minneapolis, MN

08211-17

Rolf T. Anderson

October 1985

MN Hist. Soc. 690 Cedar St. St. Paul, MN 55101

facing NW

No. 54

From the Collection of the MINNESOTA HISTORICAL SOCIETY

DO NOT REPRODUCE WITHOUT WRITTEN PERMISSION



Minneapolis Warehouse Historic District Hennepin County, MN 08221-1

creamete lo - Non contributing

NO 57

Creamette Company, Minneapolis Warehouse Historic District

08221-1

Minneapolis, MN

Rolf T. Anderson

October 1985

MN Hist. Soc. 690 adar St. St. Paul, MN 55101


facing North

No. 57

(noncontributing)

From the Collection of the MINNESOTA HISTORICAL SOCIETY

DO NOT REPRODUCE WITHOUT WRITTEN PERMISSION



Minneapolis Ware house Historic District Hennepin County, MN 08221-2

Security wavehouse - won contributing

NO 58

Security Warehouse, Minneapolis Warehouse Historic District Minneapolis, MN

08221-2

MN Hist. Soc. 690 Cedar St. St. Paul, MN 55101 facing North

Rolf T. Anderson

October 1985

No. 58

(noncontributing)

From the Collection of the MINNESOTA HISTORICAL SOCIETY

DO NOT REPRODUCE WITHOUT WRITTEN PERMISSION



Minneapolis Warehouse Historie District Hennepin County, MN 08221-4

S. 6. Cook Co. Nov- contributing

S.G. Cooke Company, Minneapolis Warehouse Historic District

08221-4

Rolf T. Anderson October 1985

MN Hist. Soc. 690 Cedar St St. Paul, MN 55/01

facing North

No. 59

(noncontributing)

From the Collection of the
MINNESOTA HISTORICAL SOCIETY

DO NOT REPRODUCE
WITHOUT WRITTEN PERMISSION



Minneapolis Warehouse Historic District Hennepin County, MN 08821-6

Security Warehouse, Minneapolis Warehouse Historic District

08221-6

Minneapolis, MN

Rolf T. Anderson

October 1985

MN Hist. Soc. 690 adar St. St. Paul, MN 55101

facing North

No. 62

(noncontributing)

From the Collection of the MINNESOTA HISTORICAL SOCIETY

DO NOT REPRODUCE
WITHOUT WRITTEN PERMISSION



Minneapolis Warehouse Historic District Hennepin County, MN 08821-7

Itasca A & B Warehouses, Minneapolis Warehouse Historic District
Minneapolis, MN
Rolf T. Anderson
October 1985
MN Hist. Soc. 690 Cedar St. St. Paul, MN 55101
facing North

From the Collection of the MINNESOTA HISTORICAL SOCIETY

No. 64

DO NOT REPRODUCE
WITHOUT WRITTEN PERMISSION

NOTICE
This Material May Be
Protected By Copyright
(Law Title 17 U.S. Code)

08221-7



Minneapolis Warehouse Historic District Hennepin County, MN 08255-4

American House Hotel, Minneapolis Warehouse Historic District

08255-4

Minneapolis, mu

Rolf. T. Andarson

November 1985

MN Hist. Soc. 690 Cedar St. St. Paul, MN 55101

facing South

No.72

From the Collection of the

MINNESOTA HISTORICAL SOCIETY

DO NOT REPRODUCE
WITHOUT WRITTEN PERMISSION



Minneapolis Warehouse Historic District Hennepin County, MN 08221-12

Commercial Building, Minneapolis Warehouse Historic District Minneapolis, MN

08221-12

Rolf T. Anderson

October 1985

MN Hist. Soc. 690 Cedar St. St. Paul. MN 55101

focing North

No. 77

From the Collection of the
MINNESOTA HISTORICAL SOCIETY

DO NOT REPRODUCE
WITHOUT WRITTEN PERMISSION



Minneapolis Warehouse Historic District Hennepin County, MN 08221-17

Auto Repair Garage, Minneapolis Warehouse Historic District Minneapolis, mN

08221-17

October 1985

Rolf T. Anderson

MN Hist. Society, 690 Cedar St. St. Paul, MN 55101

facing North No. 88

(noncontributing)

From the Collection of the MINNESOTA HISTORICAL SOCIETY

DO NOT REPRODUCE WITHOUT WRITTEN PERMISSION

Minneapolis Warehouse Historic District Hennepin County, MN

8-51680

International Harvester Warehouse, Minneapolis Warehouse Historic District Minneapolis, MN Rolf T. Anderson

08215-8

MN Hist. Soc. 690 Cedar St. St. Paul, MN 55101 focing North
No. 99

October 1985

From the Collection of the MINNESOTA HISTORICAL SOCIETY

DO NOT REPRODUCE
WITHOUT WRITTEN PERMISSION



Minneapolis Warchouse Historic District Hennesin County, Mad 08410-0A

401 OC gayety Annex Minneapolis, MN
Rolf T. Anderson
May 1986
MN Hist. Soc. 690 Cedor St. St. Paul, MN 55101
Facing SW
No. 104

From the Collection of the MINNESOTA HISTORICAL SOCIETY

DO NOT REPRODUCE
WITHOUT WRITTEN PERMISSION



Minneapolis Warchuse Historic District Hennepin County, MN 08469-4

١١٩ ٥٠١

Duvehouse Bldg

Warehouse Building, Minneapolis Warehouse Historic District

08469-4

Minneapolis, MN

Rolf T. Anderson

July 1986

MN Hist. Soc. 690 Cedar St. St. Paul, MN 55/01

facing SW

No-119

From the Collection of the
MINNESOTA HISTORICAL SOCIETY

DO NOT REPRODUCE
WITHOUT WRITTEN PERMISSION



Hennopin County MN 084 69-10 Parlin + Orendorff Plan Company, Minneapolis Warehouse Historie District hai on

Parlin & Overdorff Plow Company, Minneapolis Warehouse Historic District
Minneapolis, MN
Rolf Anderson
July 1986
A.V. MHS
laoking S
No. 124

From the Collection of the MINNESOTA HISTORICAL SOCIETY

DO NOT REPRODUCE
WITHOUT WRITTEN PERMISSION

NOTICE



Store/Flats, Minneapolis Warehouse Historic District Hennepin Gusty, MN

08469-12

NO 126

Store/Flats, Minneapolis Warehouse Historic District

08469#12

Minnerpolis, MN

Rolf Anderson

July 1986 A.V. MHS Looking S

No. 126

From the Collection of the MINNESOTA HISTORICAL SOCIETY

DO NOT REPRODUCE WITHOUT WRITTEN PERMISSION NOTICE



Hennepin County, MN Loose-Wiles Biscuit Company, Minneapolis Warehouse Historic District

NO 125

Loose-Wiles Biscuit Company, Minnempolis Warehouse Historic District
Minnempolis, MN
Rolf Anderson
July 1986
A.V. MHS
looking S
No. 125

From the Collection of the MINNESOTA HISTORICAL SOCIETY

DO NOT REPRODUCE
WITHOUT WRITTEN PERMISSION

NOTICE



Pence Auto Co., Minneapolis Warehouse Historic District Hennepin County, MN

08469-13

NO 127

Minnerpolis, MN
Rolf Anderson
July 1986
A.V. MHS
looking 5
No. 127

From the Collection of the MINNESOTA HISTORICAL SOCIETY

DO NOT REPRODUCE
WITHOUT WRITTEN PERMISSION

NOTICE Material Ma



Lymon-Eliel Drug Company, Minneapolis Warchouse Historic District Hennepin County, MN 18219-1 No. 128

Lyman-Eliel Drug Company, Minnerpolis Warehouse Historie District
Minneapolis, MN
Rolf Anderson
Oct 1985
A.V. MHS
Looking N

From the Collection of the
MINNESOTA HISTORICAL SOCIETY

No. 128

DO NOT REPRODUCE
WITHOUT WRITTEN PERMISSION

NOTICE:

This Material may be protected by Copyright Law (Title 17 U.S. Code)



Warehouse Building, Minneapolis Warehouse Historic District Hennepin County, mn

08219-2

20 129

Minneapolis, MN

Rolf Anderson

Oct. 1985

A.V. mHS

looking N

No. 129

From the Collection of the MINNESOTA HISTORICAL SOCIETY

DO NOT REPRODUCE
WITHOUT WRITTEN PERMISSION

NOTICE:

This Material may be protected by Copyright Law (Title 17 U.S. Code)



Gillette Co., and Warehouse Building, Minneapolic Warehouse Historic District Hennepin County, MN

08219-3

NO 131 -130

Left: L.S. Gillette Co.; Right: Warehouse Building, Minnerpolis Warehouse Historic District
Minneapolis, MN

08219

Rolf Andarson Oct 1985 A.V. MHS looking N Nos. 131 and 130

From the Collection of the
MINNESOTA HISTORICAL SOCIETY

DO NOT REPRODUCE WITHOUT WRITTEN PERMISSION NOTICE:

This Material may be protected by Copyright Law (Title 17 U.S. Code)



Hennepin County, MN Brown + Haywood Glass, Minneapolis Warehouse Histoir District

Brown & Hagwood Glass, Minneapolis Warehouse Historic District Minneapolis, MN Rolf Anderson Oct 1985 A.V. MHS Looking N

From the Collection of the MINNESOTA HISTORICAL SOCIETY

No. 132

DO NOT REPRODUCE
WITHOUT WRITTEN PERMISSION

NOTICE:



Weum Company, Minneapolis Warehouse Historia District Hennepin County, MN

08219-5


NO 133

Weam Company, Minneapolis Warehouse Historic District
Minneapolis, MN
Rolf Anderson
Oct. 1985
A.V. MHS
Looking NW
No. 133

From the Collection of the MINNESOTA HISTORICAL SOCIETY

DO NOT REPRODUCE
WITHOUT WRITTEN PERMISSION

NOTICE:



Workhouse Building, Minneapolis Warehouse Historic District Hennapin Gunty, MN 08215-17 NO 135

Warehouse Building, Minneapolis Warehouse Historia District

08215 # 17

Minn eagolis, mN

Rolf Andreson

Oct. 1985

A.V. MHS

lacking N

No. 135

From the Collection of the MINNESOTA HISTORICAL SOCIETY

DO NOT REPRODUCE WITHOUT WRITTEN PERMISSION NOTICE:



Creamony Package Manufacturing Company, Minneapolis Warehouse Historic District Hennepin County, MN

08215-16

Creamery Package Manufacturing Company, Minneapolis Warehouse Historic District
Minneapolis, MN
Rolf Anderson
Oct 1985
A.U. MHS
No. 136

From the Collection of the MINNESOTA HISTORICAL SOCIETY

DO NOT REPRODUCE
WITHOUT WRITTEN PERMISSION

NOTICE:



Green + De Laittre Co., Minneapolis Warehouse Historic District Hennepin County, MN

08219-10

NO 137

Green & De Laittre Co., Minneapolis Warehouse Historie District

08219 # 10

Minnespolis, MN Rolf Andreson Oct. 1985 A.V. MHS looking NW

No. 137

From the Collection of the MINNESOTA HISTORICAL SOCIETY

DO NOT REPRODUCE WITHOUT WRITTEN PERMISSION NOTICE: This Material may be

protected by Copyright Law (Title 17 U.S. Code)



Gust Lagerquist G., Minneapolis Warehouse Historic District Hennepin Gunty, MN 08219-11 NO 138

Gust Lagerquist 6., Minnerpolis Warehouse Historic District

08219#11

Minneapolis, mil

Rolf Anderson

Oct. 1985

A.V. MHS

looking north

No. 138

From the Collection of the
MINNESOTA HISTORICAL SOCIETY

DO NOT REPRODUCE WITHOUT WRITTEN PERMISSION NOTICE:



Hall Hardware Company, Minnerpolis Warehouse Historic District Hennepin County, MN 08219-13 NO 140

OFFOR

Hall Hardware Company, Minnerpolis Warehouse Historic District Minneapolis, MN Rolf Anderson Oct 1985 A.V. MHS Looking NW No. 140

From the Collection of the MINNESOTA HISTORICAL SOCIETY

DO NOT REPRODUCE
WITHOUT WRITTEN PERMISSION

NOTICE:



La Voris Chemical Company, Minnerpolis Warehouse Historic District Hennepin County, MN

La Voris Chemical Company, Minneapolis Warehouse Historic District
Minneapolis, MN
Rolf Anderson
July 1986
A.U. MHS
Looking NW

16.143

From the Collection of the

MINNESOTA HISTORICAL SOCIETY

DO NOT REPRODUCE
WITHOUT WRITTEN PERMISSION

NOTICE



Hennepin County, mas 08499- a Warehouse Building, Minneapolis Warehouse Historic District

š

144

Workhouse Building, Minnerpolis Warehouse Historic District
Minneapolis, MN
Rolf Anderson
Sept. 1986
N.V. MHS
looking S
No. 144

From the Collection of the
MINNESOTA HISTORICAL SOCIETY

DO NOT REPRODUCE WITHOUT WRITTEN PERMISSION NOTICE



Fur-Tex Building, Minneapolis Warehouse Historic District

Fur-Tex Building, Minneapolis Warehouse Historic District Minneapolis, MN Rolf Anderson

Oct. 1985

A.V. MHS

looking E

No. 145

From the Collection of the MINNESOTA HISTORICAL SOCIETY

DO NOT REPRODUCE WITHOUT WRITTEN PERMISSION

## NOTICE:



Minnesota Moline Plow Company, Minneapolis Warehouse Historic District Hennepin County, MN 08219-9 No 146

Minnesota Moline Plow Company, Minneapolis Warehouse Historic District Minneapolis, MN 08219#9

A.V. MHS boking W

Oct. 1985

Rolf Anderson

No. 146

From the Collection of the MINNESOTA HISTORICAL SOCIETY

DO NOT REPRODUCE WITHOUT WRITTEN PERMISSION



Lansing Co., Minneapolis Warehouse Historic District
Hennepin Gunty, MN
08469-15 xo 148

Lansing Company, Minneapolis Warehouse Historic District

08469 = 15

Minneapolis, MN

Rolf Anderson

July 1986

A.U. MHS

looking s

No. 148

From the Collection of the MINNESOTA HISTORICAL SOCIETY

DO NOT REPRODUCE
WITHOUT WRITTEN PERMISSION

NOTICE



Sherwin Williams Company, Minne-polis Warehouse Historic District Hennepin County, MN 08469-19 NO 151

Sherwin Williams Coppony, Minnerpolis Warehouse Historic District

08469 #19

Rolf Andresson A.V. MHS

Inly 1986

looking SW

No. 151

From the Collection of the

MINNESOTA HISTORICAL SOCIETY

DO NOT REPRODUCE
WITHOUT WRITTEN PERMISSION

NOTICE
This Material May Be
Protected By Copyright
(Law Title 17 U.S. Code)



Slocum Bergran G. Minneapolis Warehouse Historic District Hennapin Gunty, MN 08469-16 NO 149

Slocum Bergren Co., Minnempolis Warehouse Historic District
Minnempolis, MN
Rolf Andreson
July 1986
A.V. MN Hist. Soc. 690 Cedar St. St. Paul, MN 55101
looking S
No. 149

From the Collection of the MINNESOTA HISTORICAL SOCIETY

DO NOT REPRODUCE WITHOUT WRITTEN PERMISSION NOTICE
This Material May Be
Protected By Copyright
(Law Title 17 U.S. Code)



S.T. Mcknight Company, Minneapolis Warehouse Historic District
Hennepin Courty, MN

S.T. McKnight Company, Minneapolis Warehouse Historia District Minneapolis, MW Rolf Anderson

08469 #18

A.v. mts

July 1986

A.V. MHS looking S

No. 150

From the Collection of the MINNESOTA HISTORICAL SOCIETY

DO NOT REPRODUCE
WITHOUT WRITTEN PERMISSION

NOTICE nis Material Ma



Printers Exchange Building, Minneapolis Warchouse Historic District Hennepin County, Mar 08206-7 xo152

Printers Exchange Building, Minneapolis Warehouse Historic District
Minneapolis, MN
Rolf Anderson
Nov. 1985

From the Collection of the
MINNESOTA HISTORICAL SOCIETY

DO NOT REPRODUCE
WITHOUT WRITTEN PERMISSION

A.V. mHs

100 king N No. 152

NOTICE:

00200



Commercial Building, Minneapelis Warehouse Historic District Hennepin County, MN

08206-6

Commercial Building, Minneapolis Warehouse Historic District

8206 6

Rolf Anderson

Minneapolis, mn

Nov. 1985 A.V. MHS

looking N

No. 153

From the Collection of the MINNESOTA HISTORICAL SOCIETY

DO NOT REPRODUCE
WITHOUT WRITTEN PERMISSION

NOTICE:



George A. Dole Building, Minnerpolis Warehouse Historic District

08206 #8

Minneapolis, MN

Rolf Anderson

Nov. 1985

A.V. MHS

looking N

No. 154

From the Collection of the MINNESOTA HISTORICAL SOCIETY

DO NOT REPRODUCE
WITHOUT WRITTEN PERMISSION

NOTICE:



Dole Building, Minneapolis Warehouse Historie District Hennepin County, MN 08206-9

Dole Building, Minneaplis Warehouse Historic District

08206#9

Minneapolis, MN

Rolf Anderson

Nov. 1985

A.V. MHS

boking N

No. 155

From the Collection of the MINNESOTA HISTORICAL SOCIETY

DO NOT REPRODUCE
WITHOUT WRITTEN PERMISSION

NOTICE:

This Material may be protected by Copyright Law (Title 17 U.S. Code)



Minneapolis Warehouse Historic District Hennepin County, MN 08499-1

Minneapolis, MN

Rolf T. Anderson

Sept. 1986

MN Hist. Soc. 690 Cedar St. St. Paul, MN 55101

Facing North along 1st. St. N. at 1st Are. N. @

From the Collection of the
MINNESOTA HISTORICAL SOCIETY

DO NOT REPRODUCE
WITHOUT WRITTEN PERMISSION



Minneapolis Warehouse Historic District Hennepin County, MN 08499-6

Minneapolis, MN

Rolf T. Anderson

Sept. 1986

MN Hist. Soc. 690 Cedar St. St. Paul, MN 55101

Focing north toward Washington Ave N. from and St. N. at 4th Ave. N. 3

From the Collection of the
MINNESOTA HISTORICAL SOCIETY

DO NOT REPRODUCE
WITHOUT WRITTEN PERMISSION



Minneapolis Warehouse Historic District Hennepin County, MN 08499-15

Minneapolis Warehouse Historic District

08499-15

Minneapolis, MN

Rolf T. Anderson

Sept. 1986

MN Hist Soc. 690 Cedar St. St. Paul, MN 55101

Fainy North along 1st St. N. at 8th Ave. N @

From the Collection of the

MINNESOTA HISTORICAL SOCIETY

DO NOT REPRODUCE
WITHOUT WRITTEN PERMISSION



Minneapolis Warehouse Historic District

01-91480

Hennepin County, MN

Minneapolis Warehouse Historic District

Minneapolis, MN

Rolf T. Anderson

Sept. 1986

MN Hist Soc. 690 Cedar St. St. Paul, MN 55101

Facing South along 1st Ave. N. at 4th St. ©

From the Collection of the
MINNESOTA HISTORICAL SOCIETY

DO NOT REPRODUCE WITHOUT WRITTEN PERMISSION



Minneapolis Warehouse Historic District Hennepin County, MN 08215-15

Minneapolis, MN
Rolf T. Anderson
October 1985
MN Hist. Soc. 690 Cedar St. St. Paul, MN 55101
facing north from 3rd St. N. and 4th Ave. N. R

From the Collection of the MINNESOTA HISTORICAL SOCIETY

DO NOT REPRODUCE
WITHOUT WRITTEN PERMISSION

NOTICE
This Material May Be
Protected By Copyright
(Law Title 17 U.S. Code)

08215-15



Minneapolis Warehouse Historic District Hennepin County, MN 08499-12

Minneapolis, MN

Rolf T. Anderson

September 1986

MN Hist. Soc. 690 Cedor St. St. Paul, MN 55/01

Focing West along 1st St. N at 1st Ave. N. B

From the Collection of the MINNESOTA HISTORICAL SOCIETY

DO NOT REPRODUCE
WITHOUT WRITTEN PERMISSION



Minneapolis Warehouse Historic District Hennepin County, MN 08499-17

Minneapolis, MN Rolf T. Anderson Sept. 1986

MN Hist. Soc. 690 Cedar St. St. Paul, MN 55101

Facing West along 3rd St. N at 1st Ave. N 1

From the Collection of the
MINNESOTA HISTORICAL SOCIETY

DO NOT REPRODUCE WITHOUT WRITTEN PERMISSION



Minneapolis Warehouse Historic District Hennepin County, MN 08499-18

Minneapolis Warehouse Historie District Minneapolis, MN Rolf T. Anderson

Sept. 1986

MN Hist. Soc. 690 Cedor St. St. Paul, MN 55101

Focing north along 3rd Ave N at 3rd St. N @

From the Collection of the
MINNESOTA HISTORICAL SOCIETY

DO NOT REPRODUCE
WITHOUT WRITTEN PERMISSION

NOTICE
This Material May Be
Protected By Copyright
(Law Title 17 U.S. Code)

08499-18



Minneapolis Warehouse Historic District Hennepin County, mN 08476-16

Minneapolis, MN Rolf T. Anderson

Sept. 1986 MN Hist. Soc. 690 Cedar St. St. Paul, MN 55701

Facing West along 4th Ave N. at 1st Ave N. F

From the Collection of the
MINNESOTA HISTORICAL SOCIETY

DO NOT REPRODUCE
WITHOUT WRITTEN PERMISSION



Minneapolis Warehouse Historic District Hennepin County, mN 08499-4

Minneapolis, MN

Rolf T. Anderson

Sept. 1986

MN Hist. Soc. 690 Cedar St. St. Paul, MN 55101

Facing south along Washington Ave. N. at 4th Ave. N. @

From the Collection of the MINNESOTA HISTORICAL SOCIETY

DO NOT REPRODUCE WITHOUT WRITTEN PERMISSION



Minneapolis Warehouse Historic District Hennepin County, MN 08 499-5

Sept. 1986

MN Hist. Soc. 690 Cedar St. St. Paul, MN 55/01

Focing north along Washington Ave. at 6th Ave. N @

From the Collection of the MINNESOTA HISTORICAL SOCIETY

DO NOT REPRODUCE WITHOUT WRITTEN PERMISSION



Minneapoles Warehouse District Hennepin County, MN 08499-7

Minneapolis, MN

Rolf T. Anderson

Sept. 1986

MN Hist. Soc. 690 Cedar St. St. Paul, MN 55101

Focing west along and J. N. at 4th Ave. N @

From the Collection of the
MINNESOTA HISTORICAL SOCIETY

DO NOT REPRODUCE
WITHOUT WRITTEN PERMISSION



Minneapolis Warehouse Historic District Hennepin County, MN 08499-19

Minneapolis, mn

Rolf T. Anderson

Sept. 1986

MN Hist. Soc. 690 Cedor St. St. Paul, MN 55101

Facing northeast along 3rd Ave N from 7th St. @

From the Collection of the MINNESOTA HISTORICAL SOCIETY

DO NOT REPRODUCE
WITHOUT WRITTEN PERMISSION

NOTICE



Minneapolis Warehouse Historic District Hennepin County, MN 08255-20

Minneapolis, MN

Rolf T. Anderson

Sept. 1986

MN Hist. Soc. 690 Cedar St. St. Paul, MN 55/01

Facing NW along 4th Ave N from 7th St. M

From the Collection of the
MINNESOTA HISTORICAL SOCIETY

DO NOT REPRODUCE
WITHOUT WRITTEN PERMISSION

NOTICE
This Material May Be
Protected By Copyright

(Law Title 17 U.S. Code)



Minneapolis Warehouse Historic District Hennepin County, MN 08469-20

Minneapolis Warehouse Historic District Minneagolis, MN Rolf T. Anderson Sept. 1986

MN Hist. Soc. 690 Cedor St. St. Paul, MN 55101

Facing north along Washington Ave. N. at 3rd Ave. N.

From the Collection of the MINNESOTA HISTORICAL SOCIETY

DO NOT REPRODUCE WITHOUT WRITTEN PERMISSION

NOTICE This Material May Be Protected By Copyright (Law Title 17 U.S. Code)

08469-#20



Minneapolis Warehouse Historic District Hennepin County, MN 08499-11

Minneapolis Warehouse Historic District

08499-11

Minneapolis, MN Rolf T. Anderson September 1986

MN Hist. Soc. 690 Ceder St. St. Paul, MN 55101

Facing South along 3rd Are N at 2nd St N (A)

From the Collection of the MINNESOTA HISTORICAL SOCIETY

DO NOT REPRODUCE
WITHOUT WRITTEN PERMISSION



Minneapolis Ford Plant, Minneapolis Warehouse Historie District Hennepin County, MN 102112

08219-18

No 164

08219#18

Minneapolis Ford Plant, Minneapolis Narehouse Historia District Minneapolis, MN Rolf Anderson Oct 1985 A.V. MHS Looking NW

No. 164

From the Collection of the MINNESOTA HISTORICAL SOCIETY

DO NOT REPRODUCE
WITHOUT WRITTEN PERMISSION

NOTICE:

This Material may be protected by Copyright Law (Title 17 U.S. Code)



Wyman Partridge+ G., Minneapolis Warehouse Historic District Hennepin County, MN 08206-1 No 162

Wyman Partridge + Company, Minnerpolis Warehouse Historic District

08206#1

Minneapolis, Ma

Rolf Anderson

Nov 1985

A.V. mts

looking NW

No. 162

From the Collection of the MINNESOTA HISTORICAL SOCIETY

DO NOT REPRODUCE
WITHOUT WRITTEN PERMISSION

NOTICE:

This Material may be protected by Copyright Law (Title 17 U.S. Code)



Minneapolis & St. Lonis Railway Co. Freight Depot, Minneapolis Warehouse Historia District Hennepin County, MN

08219-14

Minneapolis of St. Louis Railway Company Freight Depot, Minneapolis Warehouse Historic District Minneapolis, MN Rolf Anderson Oct. 1585

NOTICE:

This Material may be protected by Copyright Law (Title 17 U.S. Code)

# From the Collection of the MINNESOTA HISTORICAL SOCIETY

DO NOT REPRODUCE WITHOUT WRITTEN PERMISSION

A.V. MHS

looking SW

No. 159



Winston, Farrington & Company, Minneapolis Warehouse Historic District Hennepin County, MN

08499-3

NO 158

Winston, Farrington + Company, Minneapolis Warehouse Historic District
Minneapolis, MN

Rolf Anderson

Sept 1986

A. U. MHS

looking SW No. 158

From the Collection of the MINNESOTA HISTORICAL SOCIETY

DO NOT REPRODUCE WITHOUT WRITTEN PERMISSION

NOTICE This Material May Be Protected By Copyright (Law Title 17 U.S. Code)



Philip Resler & Son Building, Minnerpolis Warehouse Historic Districto Hennepin County, MN

08476-8

NO 157

Philip Reskr + Son Building, Minneapolis Warehouse Historie District

08476#8

Minneapolis, MN

Rolf Anderson

July 1986

A.V. MHS

looking SE

No. 157

From the Collection of the
MINNESOTA HISTORICAL SOCIETY

DO NOT REPRODUCE
WITHOUT WRITTEN PERMISSION

NOTICE

This Material May Be Protected By Copyright (Law Title 17 U.S. Code)

Robitstak Building, Minnupolls Wardhouse Historia District Hennepin County, ma 08476-9 NO 156 S CLI THING 25 NORTH 4"STREET BUILDING NATE'S CLOT

Minneapolis, mn Rolf Andarson July 1986 A.V. MHS

looking 5 No. 156

From the Collection of the MINNESOTA HISTORICAL SOCIETY

DO NOT REPRODUCE
WITHOUT WRITTEN PERMISSION

NOTICE

This Material May Be Protected By Copyright (Law Title 17 U.S. Code)



Streeter Building, Minneapolis Warehouse Historic District
Minneapolis, MN
Rolf Anderson
April 1987
MN Hist. Soc. 690 Cedar St. St. Paul, MN 55101
Looking NE
No. 159

From the Collection of the MINNESOTA HISTORICAL SOCIETY

DO NOT REPRODUCE
WITHOUT WRITTEN PERMISSION

NOTICE

09233#8

This Material May Be Protected By Copyright (Law Title 17 U.S. Code)



GARR, SCOTT & COMPANY WAREHOUSE MINNEAPOLIS WAREHOUSE HISTORIC DISTRICT HENNEDIN CO., MINNESOTA

4-12280

GARR, SCOTT & COMPANY IMPLEMENT WAREHOUSE (S.G. COOKE Co.)

MINNEAPOLIS WAREHOUSE HISTORIC DISTRICT

HENNEDIN CO., MINNESOTA

PhotoGRAPHER: ROLF ANDERSON

OCTOBER, 1985

MINNESOTA HISTORICAL SOCIETY, 345 Kellogg Blud W. ST. PAUL MN

55102

LOOKING NORTH WEST

From the collections of the MINNESOTA HISTORICAL SOCIETY
Do not reproduce without written permission.
NOTICE

This material may be protected by Copyright law (Title 17 of United States Code)



GARR, SCOTT COMPANY WAREHOUSE
MINNEA DOUS WAREHOUSE HISTORIC DISTRICT
HENNEDIN CO., MINNESOTA

GARR, Scott & Company Implement WAREHOUSE (S.G. Cooke Co.)
MINNEAPOLIS WARE HOUSE HISTORIC DISTRICT
HENNEPIN CO., MINNEAPOLIS
THOTOGRAPHER: CAROLE ZELLIE

LOCATION OF NEGATIVE: LANDSCAPE RESEARCH
1466 HYTHE ST
ST PAUL, MN 55108

OCTOBER 23, 2000 LOOKING NORTH WEST



ST REETER Building, Minnea polis NAME of Property: wave house HISTORIC DISTRICT, 431 13 AUE. N., (Formerly 26 N. 5 1 ST.), Minn ea polis, Hennepin Co., Mn

photographer: michael Stein

Date 3 July 2002

LOCATION Of neg: smart Associates
119 N 4 th St., minneapous, mN 55401

Photo taken from the west corners of the intersection of 5th ST N., and 1st AVE. N., Photo shows the SE & NE FACAdes of the Building

## National Register of Historic Places

## Note to the record

Additional Documentation: 2000

3

November 3, 2000

Ms. Carol Shull, Keeper National Register of Historic Places U.S. Department of the Interior National Park Service 1849 C Street NW Mail Stop 2280, Suite NC 400 Washington, DC 20240



Dear Ms. Shull:

RE: Garr, Scott & Company Implement Warehouse (S.G. Cooke Company) 614 N. 1<sup>st</sup> Street., Minneapolis Warehouse Historic District, Hennepin County, Minnesota #89001937, See page 7:24 of National Register Form

Please refer to the enclosed memorandum and photograph which document why the classification of the above property should be changed from non-contributing to contributing.

It is my opinion that the Garr, Scott & Company Implement Warehouse (referred to as the S.G. Cooke Company in the nomination) is a <u>contributing</u> building in the Minneapolis Warehouse Historic District.

If you or your staff have any questions about the material, please contact Susan Roth, National Register Historian, at the address below or at 651/296-5434 or susan.roth@mnhs.org.

Sincerely,

Britta L. Bloomberg

Deputy State Historic Preservation Office

Minnesota Historical Society

## UNITED STATES DEPARTMENT OF THE INTERIOR NATIONAL PARK SERVICE

### NATIONAL REGISTER OF HISTORIC PLACES EVALUATION/RETURN SHEET


REQUESTED ACTION: ADDITIONAL DOCUMENTATION
PROPERTY Minneapolis Warehouse Historic District NAME:
MULTIPLE NAME:
STATE & COUNTY: MINNESOTA, Hennepin
DATE RECEIVED: 11/07/00 DATE OF PENDING LIST: DATE OF 16TH DAY: DATE OF 45TH DAY: 12/22/00 DATE OF WEEKLY LIST:
REFERENCE NUMBER: 89001937
NOMINATOR: STATE
REASONS FOR REVIEW:
APPEAL: N DATA PROBLEM: N LANDSCAPE: N LESS THAN 50 YEARS: N OTHER: N PDIL: N PERIOD: N PROGRAM UNAPPROVED: N REQUEST: N SAMPLE: N SLR DRAFT: N NATIONAL: N
COMMENT WAIVER: N
ABSTRACT/SUMMARY COMMENTS:
Additional Documentation Accepted
Additional Door
$\alpha$ $A$
RECOM./CRITERIA (CCCP)
REVIEWER COLSON BOOK DISCIPLINE HISTORIAN
TELEPHONE DATE 12-60

DOCUMENTATION see attached comments Y/N see attached SLR Y/N

## National Register of Historic Places

## Note to the record

Additional Documentation: 2002



July 18, 2002

Ms. Carol Shull, Keeper National Register of Historic Places U.S. Department of the Interior National Park Service 1849 C Street NW Mail Stop 2280, Suite NC 400 Washington, DC 20240

Dear Ms. Shull:

RE: Streeter Building, 431 1<sup>st</sup> Ave. N. (formerly 26 N. 5<sup>th</sup> St.) Minneapolis Warehouse Historic District, Hennepin County, Minnesota #89001937, See page 7:60 of National Register Form

Please refer to the enclosed memorandum and photograph which document why the classification of the above property should be changed from non-contributing to contributing. It is my opinion that the Streeter Building is a contributing building in the Minneapolis Warehouse Historic District.

If you or your staff have any questions about the material, please contact Susan Roth, National Register Historian, at the address below or at 651/296-5434 or <a href="mailto:susan.roth@mnhs.org">susan.roth@mnhs.org</a>.

Sincerely,

Britta L. Bloomberg

Deputy State Historic Preservation Office

Minnesota Historical Society

## UNITED STATES DEPARTMENT OF THE INTERIOR NATIONAL PARK SERVICE

### NATIONAL REGISTER OF HISTORIC PLACES EVALUATION/RETURN SHEET

REQUESTED ACTION: ADDITIONAL	DOCUMENTATION
PROPERTY Minneapolis Wareho	use Historic District
MULTIPLE NAME:	
STATE & COUNTY: MINNESOTA, H	ennepin
DATE RECEIVED: 7/23/02 DATE OF 16TH DAY: DATE OF WEEKLY LIST:	DATE OF PENDING LIST: DATE OF 45TH DAY: 9/06/02
REFERENCE NUMBER: 89001937	
NOMINATOR: STATE	
REASONS FOR REVIEW:	
OTHER: N PDIL: N	LANDSCAPE: N LESS THAN 50 YEARS: N PERIOD: N PROGRAM UNAPPROVED: N SLR DRAFT: N NATIONAL: N
COMMENT WAIVER: N	
ACCEPTRETURN	REJECTDATE
ABSTRACT/SUMMARY COMMENTS:	
	Additional Documentation Accounts
RECOM./CRITERIA CORPT	$ \Omega \subset \Omega$
REVIEWER Calson Blall	DISCIPLINE / STAVELY
REVIEWER CASOU 15 Lall TELEPHONE	DISCIPLINE / STORY DATE 7/3/07

## National Register of Historic Places

## Note to the record

Additional Documentation: 2011

## National Register of Historic Places Continuation Sheet

Section number	7	Page	62
0 - 4	7	Daws	00

Name of Pro- Hennepin (	operty County, MN	d.
County and		
Name of mu	ultiple listing (if applicable) 7011	

### DESCRIPTION

Reference Number: 89001937

State: Minnesota
County: Hennepin

Resource Name (Historic): Scriver-Andrews Warehouse Company Building

Location, Street & Number: 730-740 Washington Avenue North

#### Comments:

The Scriver-Andrews Warehouse Company Building is the <u>correct</u> historic name, 730-740 is the correct street address, and the construction date is 1920-1923.

It is referenced incorrectly in the Minneapolis Warehouse Historic District Nomination on page 7:38 as the Great Northern Warehouse Company on 730-750 Washington Avenue with a construction date of 1920-1922.

Britta L. Bloomberg Deputy State Historic Preservation Officer

Date

## UNITED STATES DEPARTMENT OF THE INTERIOR NATIONAL PARK SERVICE

## NATIONAL REGISTER OF HISTORIC PLACES EVALUATION/RETURN SHEET

REQUESTED ACTION: ADDITIONAL DOCUMENTATION	
PROPERTY Minneapolis Warehouse Historic District NAME:	
MULTIPLE NAME:	
STATE & COUNTY: MINNESOTA, Hennepin	
DATE RECEIVED: 4/28/11 DATE OF PENDING LIST: DATE OF 16TH DAY: DATE OF 45TH DAY: 6/13/1 DATE OF WEEKLY LIST:	1
REFERENCE NUMBER: 89001937	
NOMINATOR: STATE	
REASONS FOR REVIEW:	
OTHER: N POIL: N PERIOD: N PROGRAM UNAPPROVED:	N N
COMMENT WAIVER: N	
ACCEPT RETURN REJECT 5-25-1/DATE	
ABSTRACT/SUMMARY COMMENTS:	
Additional Documentation Approved	

RECOM. / CRITERIA COLLECTION DE BONDISCIPLINE / LISTONY
TELEPHONE DATE 5.25 1

DOCUMENTATION see attached comments Y/N see attached SLR Y/N

If a nomination is returned to the nominating authority, the nomination is no longer under consideration by the NPS.

## National Register of Historic Places

## Note to the record

Additional Documentation: 2016

## UNITED STATES DEPARTMENT OF THE INTERIOR NATIONAL PARK SERVICE

#### NATIONAL REGISTER OF HISTORIC PLACES EVALUATION/RETURN SHEET

Requested Action:	Additional Document	ation	
Property Name:	Minneapolis Warehou	use Historic District	
Multiple Name:			
State & County:	MINNESOTA, Henne	pin	
Date Rece 11/10/20			y: Date of 45th Day: Date of Weekly List: 12/27/2016
Reference number:	AD89001937		
Nominator:	State		
Reason For Review	:		
Submiss	sion Type	Property Type	Problem Type
Appea		PDIL	Text/Data Issue
SHPO	Request	Landscape	Photo
Waive	r	National	Map/Boundary
Resub	mission	Mobile Resource	Period
Other			Less than 50 years
Accept	Return	Reject	_ Date
Abstract/Summary Comments:	Additional I	Occumentation Approved	1
Recommendation/ Criteria	accept	Ealson 1:	Seall
Reviewer Edson	Beall	Disciplin	ne
Telephone		Date	12-27.16
DOCUMENTATION	: see attached con	nments Y/N see attach	ed SLR Y/N

If a nomination is returned to the nomination authority, the nomination is no longer under consideration by the National Park Service.

# National Register of Historic Places Continuation Sheet

Section number 1-2 Page 1

Reference Number: 89001937

State: Minnesota

County: Hennepin

Resource Name (Historic): "Porter Electric Warehouse #2" as per Section 7 Page 13 Item # 30 "commercial building" as listed in NR 1989 Nomination

Location: 116 North 3<sup>rd</sup> Avenue, Minneapolis, Minnesota 55401

**Comments:** When the Minneapolis Warehouse District (Ref. No. 89001937) was listed in the National Register in 1989 the commercial building at 116 3<sup>rd</sup> Avenue North was determined to be noncontributing, principally because a substantial metal screen spread across the entire facade of the upper floors. Mention of the building is found in the nomination on page 7.13. Recently, the metal screen was removed from the building's facade. After review by the SHPO, we concluded that this alteration to the building substantially improves its historic integrity. The SHPO believes that the building now contributes to the historic significance of the historic district. This additional information is intended to amend the original nomination reflecting that conclusion.

Andrea Kajer

**Deputy State Historic Preservation Officer** 

Minneapolis Warehouse Historic District Name of Property Hennepin County, Minnesota

County and State

Name of multiple listing (if applicable)



Date

## National Register of Historic Places Continuation Sheet

Section number 7 Page 1

Name of Property	7
Hennepin County	
County and State	

#### Narrative Description:

The Porter Electric Warehouse #2 sits midblock between 1<sup>st</sup> and 2<sup>nd</sup> Street North on the west side of 3<sup>rd</sup> Avenue North in the Minneapolis Warehouse Historic District. According to the building index cards reviewed at the Hennepin County Special Collections Library, the three-story rectangular brick loft-style building was 64 x 80 feet. It was erected in 1888 at the request of Charles E. Vanderburgh, who was listed along with his second wife Anna as contractor. Vanderburgh was a Minnesota Supreme Court judge at the time of this development. He was a long-time benefactor in Minneapolis, especially of Presbyterian interests in the community, and served on many business boards.

The building was designed by the Jepson Bros. Consistent with the development of the surrounding warehouse district at that time period, the building provided sales, showroom, office, and storage space for dealers in agricultural implements and motorized vehicles.

#### Description of physical appearance

The primary east elevation facing 3<sup>rd</sup> Avenue North is broken into six bays by pilasters that run the full height of the building. The original storefront assemblies at the first floor have been replaced with either overhead garage doors or in-filled with masonry and glass block. Paired, double hung, wood sash windows with stone sill courses grouped within each bay are at the second and third floors, and are capped with segmental arches with molded hoods. A large, unadorned sign panel and awning obscures a portion of four bays.

The secondary elevations on the north, south, and west are largely unadorned Chaska brick with few masonry openings or windows. On the interior, the first floor has been built out with non-historic partitions, while the upper floors, typical of turn-of-the-century warehouse buildings, are open, unadorned loft spaces with exposed brick walls and timber framing.

### **Setting and Site**

The Porter Electric Warehouse #2 is located in the heart of the Minneapolis Warehouse Historic District, a collection of 19<sup>th</sup> century and 20th century warehouse buildings that developed just north of the city's center in response to Minneapolis' growing role as a major distribution and wholesale center. Porter Electric was a company that sold and installed motors largely used in farm equipment. Primarily, brick warehouses and industrial buildings surround the Porter Electric Warehouse #2.

The building is built out to the lot lines on all sides and faces Third Avenue North on the east. The secondary north elevation faces a parking lot. The west and south elevations are abutted by one-story warehouses. Entrances to the ground floor commercial spaces are located within the storefront

## National Register of Historic Places Continuation Sheet

Section number 7 Page 2

Minneapolis	Warehouse Historic District
Name of Prop	
Hennepin Cou	unty, Minnesota
County and S	tate

Name of multiple listing (if applicable)

openings facing Third Avenue North.

The building is part of the North Loop Warehouse District, designated by the City Council as a local designation in 1978. The district lies within the Minneapolis Warehouse Historic District, designated by the National Register of Historic Places in 1989.

In 1989 the Minneapolis Warehouse Historic District – a 30-block area located immediately west of downtown Minneapolis and south of the Mississippi River – was nationally designated and listed on the National Register of Historic Places (NRHP) for its architectural significance and commerce significance associated with the wholesaling and implementing industries in Minneapolis. The district contains 160 buildings and three structures, and is roughly bounded by 1<sup>st</sup> Avenue North on the east and 1<sup>st</sup> Street North on the south. The implement warehousing and other related industries shaped the physical, economic and social development of Minneapolis.

The oldest buildings in the warehouse district were small commercial structures, typically three stories tall. Many were built with storefronts on the first floor. As the area developed in the 1880s, the size of the buildings increased, with mill or semi-mill construction. After the turn of the century, utilitarian structures were built with reinforced concrete and structural steel. The warehouse district continued to grow and eventually expanded north of Hennepin Avenue from the river to 6th Street and along Washington Avenue and the adjacent side streets with rows of massive warehouses constructed after the turn of the century. By 1920 there were approximately 300 warehouse businesses in Minneapolis.

#### Structure

The Porter Electric Warehouse #2 is a three-story industrial building with red brick walls and brick detailing on the primary east elevation and unadorned common brick walls on the secondary elevations. The building has a rectangular footprint. The roof is flat and covered with bitumen roofing material. A brick head house projects above the roofline at the southwest corner, which marks the location of a freight elevator. The building was constructed using semi-mill construction methods, with wood plank floors laid over large wooden beams and girders supported by wood posts.

#### Exterior

The Porter Electric Warehouse #2 features one primary elevation – the east elevation facing Third Avenue North. Original storefront openings with exposed steel lintels, but containing modern infill, line this elevation at the ground floor level. The primary elevation is broken into six bays by pilasters that run the full height of the building. At the first floor the original storefront assemblies have been replaced with either overhead garage doors or in-filled with masonry and glass block. Paired, double hung, wood sash windows with stone sill courses are grouped within each bay on the second and third floors, which are capped with segmental arches with molded hoods. The secondary elevations are largely unadorned with few masonry openings, but retain the original configurations.

OMB No. 1024-0018

United States Department of the Interior National Park Service

## National Register of Historic Places Continuation Sheet

Section number 7 Page 3

Ainneapolis Warehouse Historic Distri	ct
lame of Property	
lennepin County, Minnesota	
county and State	_

#### Interior

On the interior, the first and second floors have been built out with modern partitions. The upper floors are typical of turn-of-the-century warehouse buildings that are open, unadorned loft spaces with exposed brick walls and exposed timber structure. Floors are wood plank that is laid over large wooden beams and girders supported by woods posts. The basement of the building is unfinished and currently houses the building's mechanical systems and storage.

#### Integrity

The Porter Electric Warehouse was originally deemed non-contributing to the Minneapolis Warehouse Historic District in the National Register of Historic Places nomination that was completed in 1989. Its impediment to status as a contributing building to the district was noted in a Community Planning and Economic Development report prepared by the City of Minneapolis in 2009. A loosely constructed metal screen on the building was said to "impair the integrity of design and materials." The report noted that the building otherwise retains "other aspects of integrity, including setting, location, association."

Although remnants of the metal screens remain (horizontal support bars and three vertical metal screen panels - these items are supporting the non-historic awning - in bays 4, 5, & 6), in large part the metal screens that had impaired the building's integrity have been removed. Overall, the building retains a sufficient degree of interior and exterior integrity, with no major non-historic additions or non-reversible alterations. It is requested that the building now be considered contributing to the Minneapolis Warehouse Historic District.

## National Register of Historic Places Continuation Sheet

Section number 8 Page 1

Minneapolis Warehouse Historic Di Name of Property	
lennepin County, Minnesota	
County and State	

#### Statement of Significance

The Porter Electric Warehouse is locally significant under National Register Criterion A for Commerce as a contributing structure in the Minneapolis Warehouse Historic District, a group of warehouse and industrial buildings that developed just north of the city center during the late 19th and early 20th centuries. The growth of the district reflected the Twin Cities' growing importance as a regional wholesale and distribution center. The building contributes to the districts historic significance under Criterion C as well as an example of a 19th century warehouse building.

The Porter Electric Warehouse was originally constructed on behalf of Judge Charles E. Vanderburgh, according to an entry in the 1888 "Architecture and Building: A Journal of Investment and Construction" (volume 8, page 168). The Jepson Bros. also designed a two-story brick block building (75x132) for Vanderburgh that year at the corner of 4<sup>th</sup> Street and 6<sup>th</sup> Avenue South, at a projected cost of \$20,000.

Charles E. Vanderburgh was born in Saratoga County, New York, in 1829. He graduated from Yale University in 1852, and moved to the Minnesota Territory to practice law in 1856. He served as a Minnesota district court judge from 1860-1880. According to the History of the Bench and Bar of Minnesota, he was a board member of the Atheneum Library Society, YMCA, the Minneapolis Gas Company, Security Bank of Minnesota and the American Exchange Bank of Duluth. He was elected to the Minnesota Supreme Court in 1881, and served in that capacity until 1894. He was an abolitionist and long-time elder of the Presbyterian church, founding a mission school on Franklin Avenue in 1873, which was rededicated as Vanderburgh Memorial Presbyterian after his death in 1898. At the time of his death, his private estate was valued at about \$400,000, with legacies to theological seminaries, colleges and several Presbyterian societies.

Jepson Brothers was an architecture firm in Minneapolis led by brothers Lemuel E. and Joseph Jepson II, who advertised in 1888 that they offered plans and specifications for "all kinds of buildings."

The Jepson Brothers were architects for a number of projects around the city, including in 1885 a cluster of brick cottages and rowhouses in the Hawthorne neighborhood of North Minneapolis for Union Stone & Building, which was incorporated that year to quarry stone, manufacture stone piping, sewer pipes, paving, monuments and more. One of those historic concrete block houses remains at 29<sup>th</sup> Avenue North and Third Street North, near the Lowry Bridge. In 1895, according to Larry Millett's AIA Guide to Downtown Minneapolis, they designed the Rappahonnock Apartments, notable for fine wrought-iron balconies. In 1905 they designed a two-room school in Minneapolis. The Jepsons were also hired around the state, including in 1906 to design a village hall/opera house in Hector, Minnesota.

Lemuel also designed in 1906 a neighboring building in the Minneapolis Warehouse Historic District at 323 & 325 First Avenue North, a contributing two-story brick warehouse building constructed as two separate buildings within a unified design.

## National Register of Historic Places Continuation Sheet

Section number 8 Page 2

The Minneapolis Warehouse Historic District initially developed between 1820 and 1850 as a group of sawmills and grist mills powered by nearby St. Anthony Falls. By the 1880s, flour mills had replaced the sawmills as Minneapolis' principal industry, with more than 2 million barrels of flour produced annually. The area around Washington Ave. N. and First Ave. N. developed as commercial corridors with hotels, taverns and storefronts during the 1860s and 1870s, when the wholesale industry began to make inroads in the area. By the turn of the century, the rapid expansion of the railroads had further industrialized the district. The Great Northern Railroad; the Minneapolis & St. Louis Railroad; the Chicago, St. Paul, Minneapolis & Omaha Railroad; the Northern Pacific Railroad; and the Chicago Great Western Railroad, all lines and facilities within the district. Warehouses and other industrial buildings grew up along the rail yards and spot corridors to gain easy freight access.

Among the most important industries that grew up along these rail lines was the agricultural implements industry, which supplied specialized machinery to farmers across the northwest. The building remains a reflection of the importance of the agricultural implements industry to the growth and development of Minneapolis, and as a well-preserved example of a late 19th century warehouse within the Minneapolis Warehouse Historic District.

## National Register of Historic Places Continuation Sheet

Minneapolis Warehouse Historic District Name of Property Hennepin County, Minnesota

Name of multiple listing (if applicable)

County and State

Section number PHOTOS Page 1

#### Photo Log

Name of Property: Minneapolis Warehouse Historic District, Porter Electric Warehouse #2

City or Vicinity: Minneapolis

County: Hennepin State: Minnesota

Photographer: Alex Haecker

Type: Photoprint

Date Photographed: July 26, 2016 (unless otherwise noted)

### Description of Photograph(s):

Number of photographs: 10

- 1. View of East Elevation.
- View of East Elevation and North Elevation looking west with parking lot to the right and Hillman Mechanical Building (as referenced above) to the left.
- 3. View of East Elevation and North Elevation looking west with parking lot to the right and Hillman Mechanical Building (as referenced above) to the left.
- 4. View of East Elevation and South elevation looking north with Hillman Mechanical Building to the left and parking lot to the right.
- 5. View of East Elevation Bays 1 & 2 Close Up.
- 6. View of East Elevation Bays 3 & 4 Close Up.
- 7. View of East Elevation Bays 5 & 6 Close Up.
- 8. View of North Elevation looking southwest with parking lot in foreground.
- 9. View from northeast with parking lot to the left and railroad trench to the right.
- 10. View from west with railroad trench in foreground.

#### National Register of Historic Places Continuation Sheet

Minneapolis	Warehouse Historic District
Name of Prope	
Hennepin Cou	nty, Minnesota
County and Sta	ate

Name of multiple listing (if applicable)

Section number PHOTOS Page 2

Photo #1 of 10

View of Primary Elevation - East Elevation



#### National Register of Historic Places Continuation Sheet

Section number PHOTOS Page \_\_\_\_\_3

Minneapolis Warehouse Historic District
Name of Property
Hennepin County, Minnesota
County and State

Name of multiple listing (if applicable)

#### Photo #2 of 10

View to West



#### National Register of Historic Places Continuation Sheet

Section number PHOTOS Page 4

Minneapolis Warehouse Historic District

Name of Property Hennepin County, Minnesota County and State

Name of multiple listing (if applicable)

#### Photo #3 of 10

Additional View to West



# National Register of Historic Places Continuation Sheet

Section number PHOTOS Page

Minneapolis	Warehouse Historic District
Name of Prop	erty
Hennepin Cou	unty, Minnesota
County and S	tate

Name of multiple listing (if applicable)

Photo #4 of 10

View to North



#### National Register of Historic Places Continuation Sheet

Section number PHOTOS Page

Minneapolis Warehouse Historic District
Name of Property
Hennepin County, Minnesota
County and State

Name of multiple listing (if applicable)

#### Photo #5 of 10

View of Bays 1 & 2 Close Up



#### National Register of Historic Places Continuation Sheet

Section number PHOTOS Page 7

Minneapolis Warehouse Historic District Name of Property Hennepin County, Minnesota

Name of multiple listing (if applicable)

County and State

#### Photo #6 of 10

View of Bays 3 & 4 Close Up



## United States Department of the Interior National Park Service

#### National Register of Historic Places Continuation Sheet

Section number PHOTOS Page

Minneapolis	Warehouse Historic District
Name of Prop	
Hennepin Cou	inty, Minnesota
County and St	ate

Name of multiple listing (if applicable)

Photo #7 of 10

View of Bays 5 & 6 Close Up.



## United States Department of the Interior National Park Service

# National Register of Historic Places Continuation Sheet

Section number PHOTOS Page 9

Minneapolis	Warehouse Historic District
Name of Prop	erty
Hennepin Cou	inty, Minnesota
County and St	ate

Name of multiple listing (if applicable)

#### Photo #8 of 10

View to Southwest



## United States Department of the Interior National Park Service

#### National Register of Historic Places Continuation Sheet

Section number PHOTOS Page 10

Minneapolis Wareh	ouse Historic District
Name of Property	
Hennepin County, Mir	nnesota
County and State	

Name of multiple listing (if applicable)

#### Photo #9 of 10

View to Southwest



#### National Register of Historic Places Continuation Sheet

Section number PHOTOS Page \_\_\_\_\_11

116 3<sup>rd</sup> Avenue North Minneapolis Commercial Building

Name of Property Hennepin County, Minnesota County and State

Name of multiple listing (if applicable)

#### Photo #10 of 10


View to East



# Photo Key 116 N 3rd Ave, Minneapolis, MN Hennepin County

Reference Number: 89001937





#### United States Department of the Interior National Park Service

#### National Register of Historic Places Continuation Sheet

Name of Propert	/arehouse Historic District
Hennepin Count	
County and State	

Section number ADDITIONAL INFORMATION

Page 1

#### Additional Information

The following continuation sheets contain historical photos found during research for the Porter Electric Warehouse #2.

#### Citation format (based on MLA citation format):

Photographer (if available). Title (negative number/identifiers). Date. Medium. Collection Name. City.

**Note:** The Minnesota Historical Society negative number is included in parenthesis behind the title in order to distinguish between photographs with identical titles. All historic photographs included in this continuation sheet were found in the Minnesota Historical Society collections online. Photographs accessed from collection on 7/25/2016.

#### Description of Photograph(s):

Number of photographs: 2

- 1. View of East Elevation.
- 2. View of East Elevation with 126 3<sup>rd</sup> Avenue North, the Hillman Mechanical Building (Item 31 in original nomination), in the foreground.

## National Register of Historic Places Continuation Sheet

Section number <u>ADDITIONAL INFORMATION</u>

Minnea	polis	Warehouse	Historic	District
Name of	Prop	ertv		

Hennepin County, Minnesota

County and State

Name of multiple listing (if applicable)

Page \_\_\_\_2



#### Photo #1 of 2

Photographer unknown.

Lakeland Engineering Equipment Company, 116-118 Third Avenue North, Minneapolis, MN (53301). Approximately 1952. Negative. Minnesota Historical Society, Photo Lab. St. Paul.

#### National Register of Historic Places Continuation Sheet

Section number ADDITIONAL INFORMATION

Minneapolis	Warehouse Historic District
Name of Prop Hennepin Cou	erty ınty, Minnesota
County and S	

Name of multiple listing (if applicable)

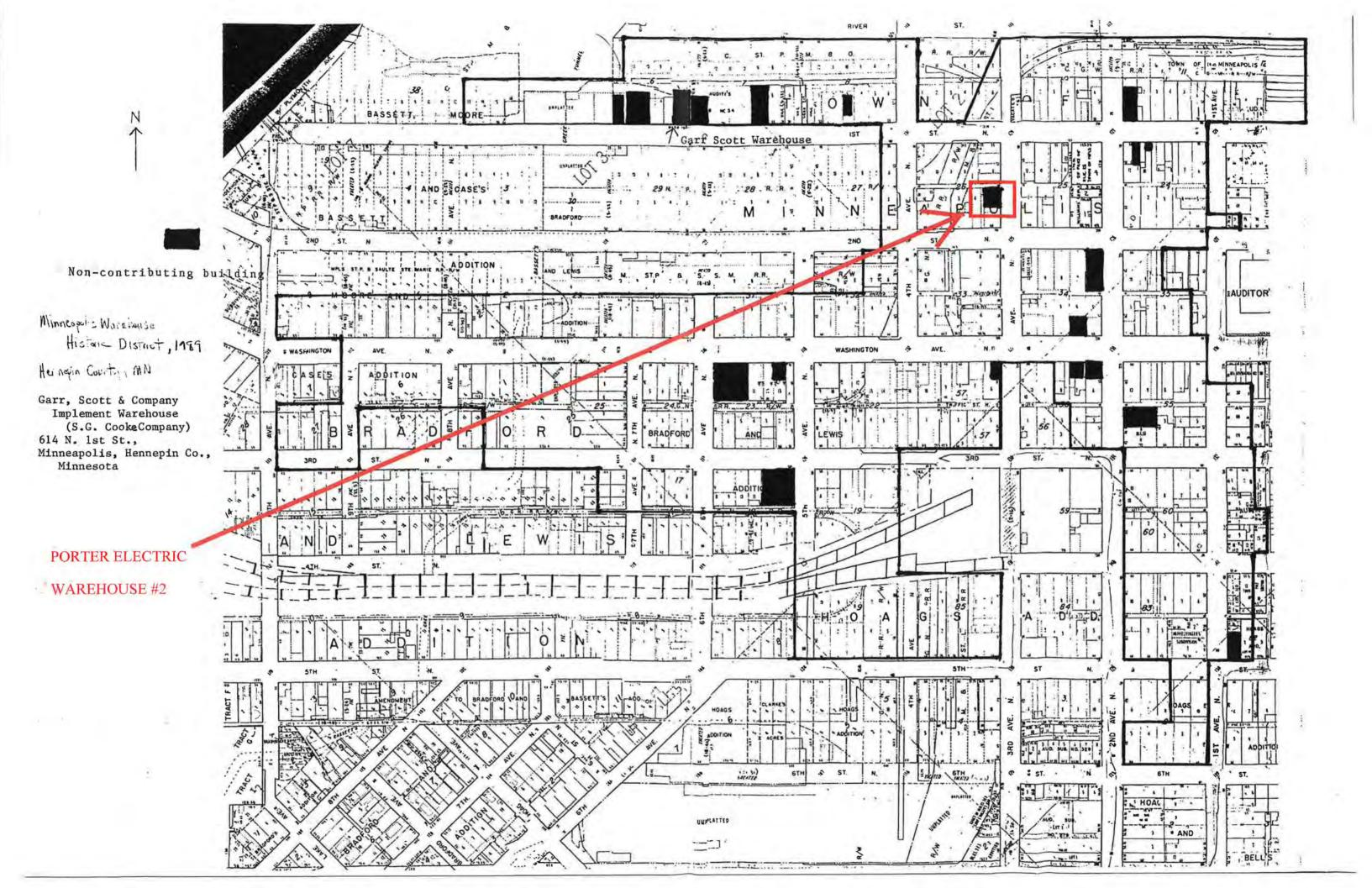
Page 3



#### Photo #2 of 2

Photographer Norton & Peel.

Porter Electric Company Warehouse Number 2 (191787). November 30, 1949. Photoprint. Minnesota Historical Society, Photo Lab. St. Paul.























## National Register of Historic Places

#### Note to the record

Additional Documentation: 2017

### UNITED STATES DEPARTMENT OF THE INTERIOR NATIONAL PARK SERVICE

#### NATIONAL REGISTER OF HISTORIC PLACES EVALUATION/RETURN SHEET

Requested Action:	Additional Documentation
Property Name:	Minneapolis Warehouse Historic District
Multiple Name:	
State & County:	MINNESOTA, Hennepin
Date Rece 3/17/20	
Reference number:	AD89001937
Nominator:	State
Reason For Review	
X Accept Abstract/Summary Comments:	ReturnReject4/24/2017 Date
Recommendation/ Criteria	
Reviewer Roger	Reed Discipline Historian
Telephone (202)3	54-2278 Date 4/29/17
DOCUMENTATION	: see attached comments : No see attached SLR : No

If a nomination is returned to the nomination authority, the nomination is no longer under consideration by the National Park Service.

#### National Register of Historic Places Continuation Sheet

Section number 1 Page 1

Porter Electric Warehouse #2

Name of Property
Hennepin, Minnesota

County and State

Name of multiple listing (if applicable)

Reference Number: 89001937

State: Minnesota

County: Hennepin

Resource Name (Historic): Porter Electric Warehouse #2

Location: 120 North 3<sup>rd</sup> Avenue

**Comments:** The original nomination had the address as 116 North 3rd Ave. The Part 1 was submitted as such. The correct address is **120 North 3rd Avenue**, Minneapolis, Minnesota.

3.13.17

Amy Spong, Deputy State Historic Preservation Officer

Date

## UNITED STATES DEPARTMENT OF THE INTERIOR NATIONAL PARK SERVICE

#### NATIONAL REGISTER OF HISTORIC PLACES EVALUATION/RETURN SHEET

Requested Action:	Additional Documentation		
Property Name:	Minneapolis Warehouse Historic District		
Multiple Name:			
State & County:	MINNESOTA, Hennepin		
Date Rece 4/21/20			
Reference number:	AD89001937		
Nominator:	State		
Reason For Review			
X Accept	Return Reject6/5/2017 Date		
Abstract/Summary Comments:	Resource count updated.  Additional Documentation Approved		
Recommendation/ Criteria	01 15 11		
Reviewer Edson	Beall Discipline Historian		
Telephone	Date 6.5.17		
DOCUMENTATION	see attached comments : No see attached SLR : No ·		
If a nomination is re	turned to the nomination authority, the nomination is no longer under consideration by the		

National Park Service.

#### National Register of Historic Places Continuation Sheet

Section number 7 Page 1

Minneapolis Warehouse Historic District Name of Property

Hennepin County, Minnesota County and State

Name of multiple listing (if applicable)

Reference Number: 89001937

State: Minnesota

County: Hennepin

Resource Name (Historic): Minneapolis Warehouse Historic District, Minneapolis Iron Store

Location: 520-528 Washington Avenue North

Comments: The National Register nomination documented two buildings with the historic name Minneapolis Iron Store, 520 Washington Avenue North and 528 Washington Avenue North (Section 7, page 35). Additional research conducted for the Historic Preservation Certification Application Part 1- Evaluation of Significance, revealed that the buildings were built in the same campaign (1916) and have always been internally connected and functionally related. They should be considered one resource with the address 520-528 Washington Avenue North.

Amy Spong

Deputy State Historic Preservation Officer

4.20.17

Date

#### National Register of Historic Places Memo to File

# Correspondence

The Correspondence consists of communications from (and possibly to) the nominating authority, notes from the staff of the National Register of Historic Places, and/or other material the National Register of Historic Places received associated with the property.

Correspondence may also include information from other sources, drafts of the nomination, letters of support or objection, memorandums, and ephemera which document the efforts to recognize the property.

## UNITED STATES DEPARTMENT OF THE INTERIOR NATIONAL PARK SERVICE

## NATIONAL REGISTER OF HISTORIC PLACES EVALUATION/RETURN SHEET

REQUESTED ACTION: NOMINATION Resubmission
PROPERTY Minneapolis Warehouse Historic District NAME:
MULTIPLE NAME:
STATE & COUNTY: MINNESOTA, Hennepin  Date of Stadly received 3/28/89 Date refused 4/20/89  DATE RECEIVED: 10/04/89 DATE OF PENDING LIST: 10/17/89  DATE OF 16TH DAY: 11/02/89 DATE OF 45TH DAY: 11/18/89  DATE OF WEEKLY LIST:
REFERENCE NUMBER: 89001937 89000338
NOMINATOR: STATE
REASONS FOR REVIEW:
APPEAL: N DATA PROBLEM: N LANDSCAPE: N LESS THAN 50 YEARS: N OTHER: N PDIL: N PERIOD: N PROGRAM UNAPPROVED: N REQUEST: N SAMPLE: N SLR DRAFT: N NATIONAL: N
COMMENT WAIVER: N
ACCEPTRETURNREJECT
ABSTRACT/SUMMARY COMMENTS:

RECOM./CRITERIA	
REVIEWER	
DISCIPLINE	
DATE	

	ON		
count	resource type		
STATE/FEDERA	L AGENCY CERTIFICA	TION	
FUNCTION			
historic	current		
DESCRIPTION			
	ural classification	n	
materials descripti			N
SIGNIFICANCE			
Period	Areas of Signific	anceCheck a	nd justify below
Specific date Statement of	es Significance (in	Builder/Archione paragraph	
justifica			***
context relations	hip of integrity t	o significanc	e
context relations justifica other	hip of integrity t tion of exception	o significanc	e
context relations justifica other	hip of integrity t	o significanc	e
context relations justifica other	hip of integrity to tion of exception  DATA  verbal bour	o significanc	
context relations justifica other  BIBLIOGRAPHY GEOGRAPHICAL acreage UTMs	hip of integrity to tion of exception  DATA  verbal bour	ndary descript	
context relations justifica other  BIBLIOGRAPHY GEOGRAPHICAL acreage UTMs  ACCOMPANYING	DATA verbal boundary juice DOCUMENTATION/PRI	ndary descript	
context relations justifica justifica other  BIBLIOGRAPHY  GEOGRAPHICAL acreage UTMs  ACCOMPANYING sketch ma	hip of integrity to tion of exception  DATA verbal boundary juice DOCUMENTATION/PRIDE	ndary descript	ion
context relations justifica justifica other  BIBLIOGRAPHY  GEOGRAPHICAL acreage UTMs  ACCOMPANYING sketch ma OTHER COMMEN	hip of integrity to tion of exception  DATA verbal boundary juice DOCUMENTATION/PRIDE	ndary descript istification ESENTATION photograp	ion  hspresentation
context relations justifica justifica other  BIBLIOGRAPHY  GEOGRAPHICAL acreage UTMs  ACCOMPANYING sketch ma OTHER COMMEN	DATA verbal boundary just boundary bou	ndary descript istification  ESENTATION photograp	ion  hspresentation



## MINNESOTA HISTORICAL SOCIETY

Fort Snelling History Center, St. Paul, MN 55111 • (612) 726-1171

March 2, 1987

Minneapolis Heritage Preservation Commission c/o Steve Murray 210 Minneapolis City Hall 350 South 5th Street Minneapolis, MN 55415

Dear Mr. Murray:

Re: Certified Local Government Comment on the nomination of:
The Minneapolis Warehouse Historic District
Roughly bounded by 1st Street N. and 6th Street N. between 1st
Avenue N. and 10th Avenue N. to the National Register of Historic Places

The above referenced property may be considered by the State Review Board for nomination to the National Register of Historic Places on May 7, 1987. Because the City of Minneapolis has been granted Certified Local Government (CLG) Status under the provisions of 36 CFR 61.5 and the Minnesota State Historic Preservation Office's "Procedures for Applying For and Maintaining Certified Local Government Status", the nomination (copy enclosed) is being sent to the Office of the Mayor and to the Heritage Preservation Commission for review at this time.

If the local government wishes to comment on this nomination through the expanded responsibilities of CLG status, the following procedure should be followed. This nomination is classified as a <a href="https://docs.pic.com/historical">historical</a> nomination and an architectural nomination. Our certification records show that the Minneapolis Heritage Preservation Commission includes two members (Scott and Roscoe) who meet Federal Standards for Historic Architecture or Architectural History and one members (Vesley) who meets the Federal Standards for History. After allowing a reasonable opportunity for public comment, the Commission may prepare a report indicating its opinion as to whether the property meets the National Register criteria (copy enclosed). At least one Commission member from each of the above disciplines should participate in formulating that opinion.

The Mayor may transmit the report of the Heritage Preservation Commission together with his comments on the eligibility of the property to Nina M. Archabal, State Historic Preservation Officer, Minnesota Historical Society, Fort Snelling History Center, St. Paul, Minnesota 55111. This response must be received before the close of business on May 6, 1987. Pursuant to the National Historic Preservation Act of 1966 as amended, if both the Heritage Preservation Commission and the Mayor feel that the property does not meet the criteria, the nomination will not be further considered unless an appeal is filed with the state office.

We should note the standard notification of State Review Board consideration of this property will be sent to appropriate officials approximately one month before the scheduled meeting. Legal Notice of the State Review Board meeting will appear in the Minneapolis Star and Tribune.

If you have any questions, please do not hesitate to contact Dennis Gimmestad, Deputy State Historic Preservation Officer, Minnesota Historical Society, Fort Snelling History Center, St. Paul, Minnesota 55111.

Sincerely,

ANINA M. Archabal

Duris A

State Historic Preservation Officer

NA/fr Encl.

NOTE: A copy of this same package is being sent to Mayor Fraser.



## MINNESOTA HISTORICAL SOCIETY

Fort Snelling History Center, St. Paul, MN 55111 . (612) 726-1171

March 2, 1987

The Honorable Donald Fraser Mayor of Minneapolis City Hall Minneapolis, MN 55415

Dear Mayor Fraser:

Re: Certified Local Government Comment on the nomination of:
The Minneapolis Warehouse Historic District
Roughly bounded by 1st Street N. and 6th Street N. between 1st
Avenue N. and 10th Avenue N. to the National Register of Historic Places

The above referenced property may be considered by the State Review Board for nomination to the National Register of Historic Places on May 7, 1987. Because the City of Minneapolis has been granted Certified Local Government (CLG) Status under the provisions of 36 CFR 61.5 and the Minnesota State Historic Preservation Office's "Procedures for Applying For and Maintaining Certified Local Government Status", the nomination (copy enclosed) is being sent to the Office of the Mayor and to the Heritage Preservation Commission for review at this time.

If the local government wishes to comment on this nomination through the expanded responsibilities of CLG status, the following procedure should be followed. This nomination is classified as a <a href="https://docs.pic.com/historical">historical</a> nomination and an architectural nomination. Our certification records show that the Minneapolis Heritage Preservation Commission includes two members (Scott and Roscoe) who meet Federal Standards for Historic Architecture or Architectural History and one members (Vesley) who meets the Federal Standards for History. After allowing a reasonable opportunity for public comment, the Commission may prepare a report indicating its opinion as to whether the property meets the National Register criteria (copy enclosed). At least one Commission member from each of the above disciplines should participate in formulating that opinion.

The Mayor may transmit the report of the Heritage Preservation Commission together with his comments on the eligibility of the property to Nina M. Archabal, State Historic Preservation Officer, Minnesota Historical Society, Fort Snelling History Center, St. Paul, Minnesota 55111. This response must be received before the close of business on May 6, 1987. Pursuant to the National Historic Preservation Act of 1966 as amended, if both the Heritage Preservation Commission and the Mayor feel that the property does not meet the criteria, the nomination will not be further considered unless an appeal is filed with the state office.

We should note the standard notification of State Review Board consideration of this property will be sent to appropriate officials approximately one month before the scheduled meeting. Legal Notice of the State Review Board meeting will appear in the Minneapolis Star and Tribune.

If you have any questions, please do not hesitate to contact Dennis Gimmestad, Deputy State Historic Preservation Officer, Minnesota Historical Society, Fort Snelling History Center, St. Paul, Minnesota 55111.

Sincerely,

Nina M. Archabal

State Historic Preservation Officer

NA/fr

Encl.

NOTE: A copy of this same package is being sent to the Minneapolis HPC

#### Rice Associates . Managers of 600 Properties

SUITE 250 • 600 FIRST AVENUE NORTH, MINNEAPOLIS, MINNESOTA 55403 • PHONE 612/340-9395

March 16, 1987

Ms. Nina Archabal State Historic Preservation Officer Minnesota Historical Society Fort Snelling History Center St. Paul, MN 55111

600 Building, 600 1st Ave. North, Minneapolis, MN 55403 -Subject: Objection to Listing of Property as Historical Listing in the National Register

Dear Ms. Archabal:

The 600 Building at 600 1st Ave. North, Minneapolis, MN is owned by a partnership named 600 Properties. This is a general partnership of Erling E. Rice, C. Rex Rice and John F. Farrell, Jr. Please be advised that we hereby object to the listing of the 600 Building in the National Register.

Yours truly,

600 PROPERTIES

16 day of On this

nana , 1987, personally appeared

who, being duly sworn, did say that each executed the above signature of their own free will.

Notary Public

Dola. N. . . . . . . . . Y.



SONDEO.

419 NORTH WASHINGTON

MINNEAPOLIS, MINNESOTA 55401 . (612) 333-4700

March 24, 1987

Nina Archabal State Historic Preservation Officer Minnesota Historical Society Fort Snelling History Center St Paul MN 55111

The building at 419 Washington Avenue North, Minneapolis, MN. has been nominated to be listed in the National Register of Historic Places.

The building is solely owned by S & S Development Corporation of which I am the sole stockholder.

I object to listing the building in the National Register.

Yours truly,

Gerald Steelman S & S Development Corp.

Subscribed and sworn to me this 24th day of March, 1987.

JANET GERECKE
NOTARY PUBLIC — MINNESOTA
HENNEPIN COUNTY
HENNEPIN Expires Aug. 25, 1981

My Commission Expires Aug. 25, 1987



MAYOR DONALD M. FRASER

May 5, 1987

Nina M. Archabal State Historic Preservation Offices Minnesota Historical Society Fort Snelling History Center St. Paul, MN 55111

Dear Ms. Archabal:

RE: Certified Local Government Comment on the nomination of:
The Minneapolis Warehouse Historic District
Roughly bounded by 1st Street North and 6th Street North between 1st Avenue
North and 10th Avenue North to the National Register of Historic Places

Thank you for requesting my review of the proposed Minneapolis Warehouse Historic District. I have reviewed the nomination with very active interest. I understand that this nomination expands historic protection to approximately 40% more buildings than are currently enjoying designation in our Minneapolis Warehouse Heritage District (1978) and a portion of the St. Anthony Falls Heritage District (1971). The participation of both the Minneapolis Heritage Preservation Commission and your office have greatly assisted the active reuse and enhancement of our historic Minneapolis resources.

I approve of the concept and broad outline of proposed district. However, I must register my objections to the district boundary as presently outlined.

- The new parking facility, partially included, on a quarter of the block that contains The Butler Building and The Butler North Building should be removed. It is a building only now under construction.
- 2. The 3rd Avenue Distributor exits onto Washington Avenue North. Several buildings have been removed to allow for its construction. The portion of the block for this use should be removed from the district boundaries. (This is located on the block between Second and Third Avenue North, Washington Avenue and Third Street North.)



- 3. The Streeter Building, at the corner of First Avenue North and Fifth Street North is not currently in the district. It is presently covered in metal siding. This should be included as a non-contributing building at present. When rehabilitated it will most likely be a contributing building.
- 4. The Produce Exchange Building at 600 1st Avenue North should be excluded. It is not important either Historically or Architecturally. The building was not identified in the \$80,000 Minneapolis survey of 1980 1982. The structure was researched but not included in 1978 when Minneapolis designated our local warehouse District. In addition, the street edge should be on the downtown side of Second Avenue North not the new parking ramp side of Second Avenue North.
- The Great Northwest Warehouse, located on Hennepin Avenue between Berman Buckskin and the River has been left out. It should be included. It is currently in the St. Anthony Falls Historic District.
- 6. The SHPO Office should meet and confer with the City of Minneapolis Public Works Department before acting upon and sending forward to Washington this nomination. There is a bridge repair and replacement program in place and we need to know your concerns and restrictions if any, regarding our bridge system.

Thank you again for the opportunity to review this excellent nomination. I look forward to the positive results of the State Review Board meeting of May 7, 1987.

Sincerely,

Donald M. Fraser

Mayor, City of Minneapolis

111.30



6901 Codar Street, St. Paul, Ahmiesota 55101 . (612) 296-6126

May 18, 1987

The Honorable Donald Fraser Mayor of Minneapolis City Hall 350 South Fifth Street Minneapolis, MN 55415

Dear Mayor Fraser:

Thank you for submitting comments on the Minneapolis Warehouse District pursuant to the Certified Local Government procedures.

Due to the fact that the legal notice for the Review Board consideration of the district was not published, the Board was unable to take action on the district at their meeting on May 7. We expect to bring the nomination to the board for their consideration this fall. In the meantime, it may be possible for us to make some revisions to the district based on your comments. In any case, we will submit the nomination to you again for comment in accordance with established procedures.

We regret the delay in the consideration for designation of this important area. If you have any questions, please do not hesitate to contact Dennis Gimmestad, Deputy State Historic Preservation Officer, Minnesota Historical Society, Fort Snelling History Center, St. Paul, Minnesota 55111, phone 726-1171.

Sincerely,

Nina M. Archabal State Historic Preservation Officer

NMA/fr



Fort Snelling History Center, St. Paul, MN 55111 . (612) 726-1171

July 8, 1987

The Honorable Donald Fraser Mayor of Minneapolis 127 Minneapolis City Hall 350 South 5th Street Minneapolis, Minnesota 55415

Dear Mayor Fraser:

Re: Certified Local Government Comment on the nominations of:

V The Minneapolis Warehouse Historic District.

Roughly bounded by 1st Street N. and 6th Street N. between 1st

Avenue N. and 10th Avenue N.

Nicollet Hotel, 235 Hennepin Avenue Henry E. Holmes House, 1418 Park Avenue South

to the National Register of Historic Places

The above referenced properties may be considered by the State Review Board for nomination to the National Register of Historic Places on September 10, 1987. Because the City of Minneapolis has been granted Certified Local Government (CLG) Status under the provisions of 36 CFR 61.5 and the Minnesota State Historic Preservation Office's "Procedures for Applying For and Maintaining Certified Local Government Status", the nominations (copies enclosed) are being sent to the Office of the Mayor and to the Heritage Preservation Commission for review at this time.

If the local government wishes to comment on these nominations through the expanded responsibilities of CLG status, the Heritage Preservation Commission may, after allowing a reasonable opportunity for public comment, prepare a report indicating its opinion as to whether the properties meet the National Register criteria. It is important that this opinion address the criteria. Our certification records show that the Minneapolis Heritage Preservation Commission includes three members (Scott, Kudzia and Roscoe) who meet Federal Standards for Historic Architecture or Architectural History and two members (Vesley and Harstad) who meet the Federal Standards for History.

The Minneapolis Warehouse Historic District nomination is classified as an <u>architectural</u> nomination and a <u>historical</u> nomination. One commission member qualified in Historic Architecture or Architectural History and one commission member qualified in History must participate in formulating any opinion rendered by the commission on the eligibility of this nomination.

The Nicollet Hotel is classified as a <u>historical</u> nomination. One commission member qualified in History must participate in forumlating any opinion rendered by the commission on the eligibility of this nomination.

The Henry E. Holmes House is classified as an <u>architectural</u> nomination. One commission member qualified in Historic Architecture or Architectural History must participate in formulating any opinion rendered by the commission on the eligibility of this nomination.

The Mayor may transmit the report of the Heritage Preservation Commission together with his comments on the eligibility of these properties to Nina M. Archabal, State Historic Preservation Officer, Minnesota Historical Society, Fort Snelling History Center, St. Paul, Minnesota 55111. This response must be received before the close of business on September 8, 1987. Pursuant to the National Historic Preservation Act of 1966 as amended, if both the Heritage Preservation Commission and the Mayor recommend that a property not be nominated, the nomination will not be further considered unless an appeal is filed with the state office.

The Minneapolis Warehouse Historic District was submitted for comment in March of 1987 but the State Review Board was unable to consider the nomination at their May meeting because the required legal notice was not published. Several revisions have been made in the nomination since that comment period.

We should note the standard notification of State Review Board consideration of these properties will be published and sent to the owner and appropriate officials approximately one month before the scheduled meeting. You will also receive copies of those notifications.

If you have any questions, please do not hesitate to contact Dennis Gimmestad, Deputy State Historic Preservation Officer, Minnesota Historical Society, Fort Snelling History Center, St. Paul, Minnesota 55111.

Sincerely,

Nina M. Archabal State Historic Preservation Officer

NA/fr

Encl.: National Register Program National Register Criteria Copies of the Nominations

cc: Charles Test, 2710 2nd Avenue South, Minneapolis, MN 55408
(Henry E. Holmes House)
On-The-Mall Development Corporation, 700 Meadow Lane N., Minneapolis,
MN 55440 Attn: Tom Lander (Nicollet Hotel)

NOTE: This same package has been sent to the Minneapolis Heritage Preservation Commission



Fort Snelling History Center, St. Paul. MN 55111 • (612) 726-1171

July 8, 1987

Mr. Robert Roscoe, Chair Minneapolis Heritage Preservation Commission 210 Minneapolis City Hall 350 South 5th Street Minneapolis, Minnesota 55415

Dear Mr. Roscoe:

Re: Certified Local Government Comment on the nominations of:

V The Minneapolis Warehouse Historic District.

Roughly bounded by 1st Street N. and 6th Street N. between 1st

Avenue N. and 10th Avenue N.

Nicollet Hotel, 235 Hennepin Avenue

Henry E. Holmes House, 1418 Park Avenue South

to the National Register of Historic Places

The above referenced properties may be considered by the State Review Board for nomination to the National Register of Historic Places on September 10, 1987. Because the City of Minneapolis has been granted Certified Local Government (CLG) Status under the provisions of 36 CFR 61.5 and the Minnesota State Historic Preservation Office's "Procedures for Applying For and Maintaining Certified Local Government Status", the nominations (copies enclosed) are being sent to the Office of the Mayor and to the Heritage Preservation Commission for review at this time.

If the local government wishes to comment on these nominations through the expanded responsibilities of CLG status, the Heritage Preservation Commission may, after allowing a reasonable opportunity for public comment, prepare a report indicating its opinion as to whether the properties meet the National Register criteria. It is important that this opinion address the criteria. Our certification records show that the Minneapolis Heritage Preservation Commission includes three members (Scott, Kudzia and Roscoe) who meet Federal Standards for Historic Architecture or Architectural History and two members (Vesley and Harstad) who meet the Federal Standards for History.

The Minneapolis Warehouse Historic District nomination is classified as an <u>architectural</u> nomination and a <u>historical</u> nomination. One commission member qualified in Historic Architecture or Architectural History and one commission member qualified in History must participate in formulating any opinion rendered by the commission on the eligibility of this nomination.

The Nicollet Hotel is classified as a <u>historical</u> nomination. One commission member qualified in History must participate in forumlating any opinion rendered by the commission on the eligibility of this nomination.

The Henry E. Holmes House is classified as an <u>architectural</u> nomination. One commission member qualified in Historic Architecture or Architectural History must participate in formulating any opinion rendered by the commission on the eligibility of this nomination.

The Mayor may transmit the report of the Heritage Preservation Commission together with his comments on the eligibility of these properties to Nina M. Archabal, State Historic Preservation Officer, Minnesota Historical Society, Fort Snelling History Center, St. Paul, Minnesota 55111. This response must be received before the close of business on September 8, 1987. Pursuant to the National Historic Preservation Act of 1966 as amended, if both the Heritage Preservation Commission and the Mayor recommend that a property not be nominated, the nomination will not be further considered unless an appeal is filed with the state office.

The Minneapolis Warehouse Historic District was submitted for comment in March of 1987 but the State Review Board was unable to consider the nomination at their May meeting because the required legal notice was not published. Several revisions have been made in the nomination since that comment period.

We should note the standard notification of State Review Board consideration of these properties will be published and sent to the owner and appropriate officials approximately one month before the scheduled meeting. You will also receive copies of those notifications.

If you have any questions, please do not hesitate to contact Dennis Gimmestad, Deputy State Historic Preservation Officer, Minnesota Historical Society, Fort Snelling History Center, St. Paul, Minnesota 55111.

Sincerely,

Nina M. Archabal State Historic Preservation Officer

NA/fr

Encl.: National Register Program National Register Criteria Copies of the Nominations

cc: Charles Test, 2710 2nd Avenue South, Minneapolis, MN 55408 (Henry E. Holmes House) On-The-Mall Development Corporation, 700 Meadow Lane N., Minneapolis, MN 55440 Attn: Tom Lander (Nicollet Hotel)

NOTE: This same package has been sent to Mayor Donald Fraser



MAYOR DONALD M. FRASER

September 2, 1987

Nina M. Archabal State Historic Preservation Society Fort Snelling History Center St. Paul, MN 55111

Dear Ms. Archabal:

RE: Certified Local Government Comment on the nomination of: The Minneapolis Warehouse Historic District roughly bounded by 1st Street North and 6th Street North between 1st Avenue North and 10th Avenue North to the National Register of Historic Places

I am surprised but eager to respond a second time to your request for my review of the proposed Minneapolis Warehouse Historic District. I am pleased that all but one of my original objections has been met in your newly revised map. Thank you. I had also requested that the SHPO office meet and confer with the City of Minneapolis Public Works Department before acting upon and sending forward to Washington this nomination. The City has a bridge repair and replacement program in place and we still need to know your concerns and restrictions, if any, before your work at the SHPO is completed on this nomination.

I again approve of the concept and broad outline of the newly reissued map. However, I must register my strongest objection to the inclusion of the Produce Exchange Building at 600 1st Avenue North. It simply is not important either, Historically or Architecturally. This is really the first time, after several studies both by Minneapolis and your office, that someone is insisting upon its inclusion.

- a. The building was not identified in our joint \$80,000 Minneapolis Survey of 1980-1982. I hope you still have confidence in this survey. It has been used as a planning tool by all City of Minneapolis Agencies.
- b. The structure was researched but not included in 1978 when Minneapolis designated our local warehouse district. The Minneapolis HPC decided not to include the structure, it was not pulled out by the City Council during our public hearings.
- c. I understand that there are over 40,000 buildings listed in the National Register. The warehouse district as currenty proposed has over 150 individual structures. I could understand keeping the 600 building in, if it were of the stature of a Butler Square. It strikes me as over zealous to include the 600 building.



d. Everyone is very well informed that the new Minneapolis Arena will be built on the block where the 600 building is located. This new, athough large structure of a differing size and scale, facility will be the main catalyist for maintaining and enhancing the existing truly historic structures in the 150 building district. It maybe short sighted to jeopadize a grand opportunity for the economic health and maintenance of our warehouse district. Recently the Minneapolis Star and Tribune reported the sad fact of many Nationally Registered Buildings being lost outstate because of the inability to find a use or to maintain them. We in Minneapolis expand great energies to integrate and reuse our truly historic structure. ex: Crown Mill, International Market Square, St. Anthony Main.

Thank you again for the opportunity to review this nomination. I look forward to the positive results of the State Review Board Meeting of September 10, 1987.

Sincerely,

Donald M. Fraser

Mayor, City of Minneapolis



September 2, 1987

telephone: 348-6538

Nina M. Archabal State Historic Preservation Society Minnesota Historical Society Fort Snelling History Center St. Paul, MN 55111

Dear Ms. Archabal:

RE: Certified Local Government Comment on the nomination of:
The Minneapolis Warehouse Historic District
Roughly bounded by 1st Street North and 6th Street North between 1st Avenue
North and 10th Avenue North to the National Register of Historic Places

The Minneapolis Heritage Preservation Commission (HPC) has reviewed, a second time, the revised Minneapolis Warehouse Historic District. The Commission was relieved that many of our earlier comments listed for your consideration were accepted in the new map. The HPC hold a public meeting on your new request August 18, 1987. (Agenda attached). HPC members Scott, Kudzia, Roscoe, and Harstad all attended and participated in our discussions and decisions. These 4 HPC members have expertise in Historic Architecture, Architectural History, and History as required by federal standards for Certified Local Governments (CLG).

Item Number 6 of our May 5, 1987 letter, is a request to meet and confer with the City of Minneapolis Public Works Department before acting upon and sending forward to Washington this nomination. The City of Minneapolis has a bridge repair and replacement program in place and there is a need to know your concerns and restrictions, if any, regarding our bridge system. Mr. Michael Monahan of the Public Works Department informs us that no such meeting has occured as of this date. We renew our request.

A formal vote by the HPC was taken. The Minneapolis HPC will not support the Proposed Minneapolis Warehouse Historic District unless the 600 Building (Produce Exchange) is removed. If the 600 building is removed, the resulting district has the HPC support.



Reasons advanced for the exclusion of this non-historic structure are:

- It was not identified in the 1980-82 Minneapolis Historic and Architectural Resources Study.
- It was researched and then rejected from the local warehouse district in 1978 by the HPC.
- The 600 building is the only structure to be included on a block at the extreme end of the proposed district.
- 4. The 600 building, if included, and if it remained, would be out of context and overshadowed by the Minneapolis Arena.
- 5. The proposed district has other structures more descriptive of the area in context.
- 6. It lacks contigousness with the district.

Sincerely,

Stephen B. Murray, Staff

Starke B: Muna

Minneapolis Heritage Preservation Commission

ss/b20



Fort Snelling History Center, St. Paul, MN 55111 . (612) 726-1171

September 15, 1987

The Honorable Donald Fraser Mayor of Minneapolis City Hall 350 South Fifth Street Minneapolis, Minnesota 55415

Dear Mayor Fraser:

We received your letter of 2 September 1987 regarding the proposed Minneapolis Warehouse Historic District.

As you know, this nomination to the National Register of Historic Places was scheduled to be considered by the State Review Board at their 10 September meeting. Pursuant to 36 CFR 61 and State Certified Local Government (CLG) procedures, both the chief local elected official and the Heritage Preservation Commission were notified on 8 July 1987 and were given the opportunity to comment on the nomination. Federal law stipulates that, for nominations of properties located in jurisdictions with CLG status, "If both the commission and the chief local elected official recommend that a property not be nominated to the National Register, the State Historic Preservation. Officer shall take no further action, unless within thirty days of the receipt of such recommendation by the State Historic Preservation Officer an appeal is filed with the State."

Your letter of 2 September stated, "I again approve of the concept and broad outline of the newly reissued map. However, I must register my strongest objection to the inclusion of the Produce Exchange Building at 600 1st Avenue North." The Heritage Preservation Commission comments of the same date stated, "The Minneapolis HPC will not support the Proposed Minneapolis Warehouse Historic District unless the 600 Building (Produce Exchange) is removed." We have been advised by the National Register staff that objection to a portion of a proposed district constitutes an objection, and we have taken no further action. The nomination was not heard at the 10 September State Review Board meeting.

As you know, when this district was proposed for nomination earlier this year, you and the Heritage Preservation Commission suggested several changes. Our office carefully considered these items, and, with one exception, agreed that they were in keeping with National Register guidelines and the historicity of the district. The revised nomination circulated with our letter of 8 July reflected these changes.

However, we did not agree with the proposed elimination of the Produce Exchange Building at 600 1st Avenue North. By definition, historic districts are "a significant and distinguishable entity whose components may lack individual distinction." The boundaries for districts are drawn with respect to the historic resources themselves (not to future plans), and properly include all those properties that possess sufficient integrity and relate to the theme and period of significance of the district. The theme of the proposed district is warehousing and wholesaling activity during the period 1865-1930. The Produce Exchange Building was constructed in 1912 and was utilized for importers, wholesale dealers, and commission merchants. Therefore, it constitutes a contributing property for the district, and a properly drawn district boundary includes this building.

We might note that an important tenet of historic preservation planning is to separate the question of "Is a property significant?" from the question "Is the preservation of a property prudent and/or feasible?" The nomination portion of the preservation process focuses only on the first.

If you would like to discuss any aspect of this proposed district or the nomination process, please do not hesitate to contact me at the Minnesota Historical Society, Fort Snelling History Center, St. Paul, Minnesota 55111, phone: 726-1171.

Sincerely,

Dennis Gimmestad Deputy State Historic Preservation Officer

DAG/fr

cc: Nina M. Archabal State Historic Preservation Officer

> Donn Coddington Deputy State Historic Preservation Officer



Fort Snelling History Center, St. Paul, MN 55111 • (612) 726-1171

September 15, 1987

Mr. Robert Roscoe Chairperson Minneapolis Heritage Preservation Commission 210 City Hall 350 South Fifth Street Minneapolis, Minnesota 55415

Dear Mr. Roscoe:

We received your letter of 2 September 1987 regarding the proposed Minneapolis Warehouse Historic District.

As you know, this nomination to the National Register of Historic Places was scheduled to be considered by the State Review Board at their 10 September meeting. Pursuant to 36 CFR 61 and State Certified Local Government (CLG) procedures, both the chief local elected official and the Heritage Preservation Commission were notified on 8 July 1987 and were given the opportunity to comment on the nomination. Federal law stipulates that, for nominations of properties located in jurisdictions with CLG status, "If both the commission and the chief local elected official recommend that a property not be nominated to the National Register, the State Historic Preservation Officer shall take no further action, unless within thirty days of the receipt of such recommendation by the State Historic Preservation Officer an appeal is filed with the State."

Your letter of 2 September stated, "The Minneapolis HPC will not support the Proposed Minneapolis Warehouse Historic District unless the 600 Building (Produce Exchange) is removed." Mayor Fraser's letter of the same date stated, "I again approve of the concept and broad outline of the newly reissued map. However, I must register my strongest objection to the inclusion of the Produce Exchange Building at 600 1st Avenue North." We have been advised by the National Register staff that objection to a portion of a proposed district constitutes an objection, and we have taken no further action. The nomination was not heard at the 10 September State Review Board meeting.

As you know, when this district was proposed for nomination earlier this year, you and the Mayor suggested several changes. Our office carefully considered these items, and, with one exception, agreed that they were in keeping with National Register guidelines and the historicity of the district. The revised nomination circulated with our letter of 8 July reflected these changes.

However, we did not agree with the proposed elimination of the Produce Exchange Building at 600 1st Avenue North. By definition, historic districts are "a significant and distinguishable entity whose components may lack individual distinction." The boundaries for districts are drawn with respect to the historic resources themselves (not to future plans), and properly include all those properties that possess sufficient integrity and relate to the theme and period of significance of the district. The theme of the proposed district is warehousing and wholesaling activity during the period 1865-1930. The Produce Exchange Building was constructed in 1912 and was utilized for importers, wholesale dealers, and commission merchants. Therefore, it constitutes a contributing property for the district, and a properly drawn district boundary includes this building.

We might note that an important tenant of historic preservation planning is to separate the question of "Is a property significant?" from the question "Is the preservation of a property prudent and/or feasible?" The nomination portion of the preservation process focuses only on the first.

If you would like to discuss any aspect of this proposed district or the nomination process, please do not hesitate to contact me at the Minnesota Historical Society, Fort Snelling History Center, St. Paul, Minnesota 55111, phone: 726-1171.

Sincerely,

September 1

Dennis Gimmestad Deputy State Historic Preservation Officer

DAG/fr

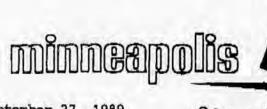
cc: Nina M. Archabal State Historic Preservation Officer

Donn Coddington
Deputy State Historic Preservation Officer

DONALD M. FRASER MAYOR

OFFICE OF THE MAYOR 127 CITY HALL MINNEAPOLIS, MINNESOTA 55415-1393

PHONE: (612) 348-2100



September 27, 1989



Nina M. Archabal State Historic Preservation Officer Minnesota Historical Society Fort Smalling History Center St. Paul, MN 55111


Dear Ms. Archabal:

I would like to thank the State Review Board for once again providing an opportunity for comment regarding nomination to the National Register the Minneapolis Warehouse Historic District.

I am mindful that this has been a long process studied with great interest both in terms of its inclusion and exclusion of certain properties for the past year. I continue to believe that the designation of the Warehouse Historic District, which includes both the Minneapolis Designated Warehouse District and a portion of the St. Anthony Falls Preservation District, is most appropriate. I believe, however, that it is important for the Keeper of the National Register of Historic Places and the State Review Board to be aware that Minneapolis has plans for, and will be proceeding with, skyway linkage in this district.

Minneapolis is known for its skyway system and the integration of its central business district via this system. To provide pedestrian circulation and pedestrian patronage in the Warehouse District, skyways will be required. We are mindful that development of such skyways needs to be sensitive to the unique character of the district and to the architecture of the surrounding buildings. I believe that we can enhance the historic district and provide for economic viability by the skyway linkage anticipated to this area.

I trust that as they proceed with the designation, both the State Review Board and the Keeper of the National Register will consider the City of Minneapolis' intention to enhance our skyway system in the Minneapolis Warehouse District.





# Preservation Alliance of Minnesota

P.O. Box 10485 Minneapolis, MN 55440

September 29, 1987

Nina M. Archabal State Historic Preservation Office Fort Snelling History Center Saint Paul, Minnesota 55111

RE: The Minneapolis Warehouse Historic District (roughly bound by 1st Street North between 1st Avenue North and 10th Avenue North) nomination to the National Register of Historic Places.

Dear Ms. Archabal:

The Preservation Alliance of Minnesota has reviewed the NATIONAL REGISTER OF HISTORIC PLACES INVENTORY--NOMINATION FORM of the Minneapolis Warehouse Historic District. The Alliance has also reviewed the letters of September 2, 1987, from Minneapolis Mayor Donald M. Fraser and the Minneapolis Heritage Preservation Commission objecting to the inclusion of the 600 Building (Produce Exchange) in the proposed district.

The nomination form lists the time period of significance for the proposed district to be from 1865 to 1930. The significant building type of the proposed district is whole-sale/warehouse structures. The Produce Exchange Building at 600 1st Avenue North was built in 1912 and provided office facilities for importers, wholesale dealers and commission merchants; therefore, the building fits both the dates and use of significance. To further support its inclusion in the proposed district, the building's exterior integrity has been reasonably well maintained.

The Alliance feels that the objections issued in the letters of September 2 do not address the National Register criteria. At the Alliance Board meeting of September 28, the Board voted to appeal to the State Historic Preservation Office to continue the review and approval process on the proposed warehouse district.

Sincerely.

Thomas Zahn

President, Preservation Alliance of Minnesota

# RESOLUTION of the

Referred	to	 _	Comm.
Date			

#### CITY OF MINNEAPOLIS

Council Member Scallon and Sayles Belton

Appealing to the Minneapolis Heritage Preservation Commission not to include the 600 Building within the boundaries of the Minneapolis Warehouse Historic District.

WHEREAS, the building known as the 600 Building (Produce Exchange) has been proposed to be located in the Minneapolis Warehouse Historic District; and WHEREAS, that building is not in itself historic.

NOW, THEREFORE, BE IT RESOLVED BY THE CITY COUNCIL OF THE CITY OF MINNEAPOLIS:

- The City Council objects to and wishes to appeal from any decision by the Minneapolis Heritage Preservation Commission to include the 600 Building within the Minneapolis Warehouse District.
- States that on behalf of the governing body it is the wish that the
   Building not be included within the boundaries of the Minneanolis Warehouse
   Historic District.

Council Member	Ave	Nay	N.V.	Abs.	Ovra	Sust	Council Member	Aye	Nay	N.V.	Abs.	Ovrd.	Sust
Oziedzic	X				-4		Scallon	, v	13				
O'Brien		- A.					Niemiec	X					
-nary	1						Cramer	1137					
White	1				1	T	Schuistad	100					
Cavie	1						Jonnson				_ A.		
Carison	×		100				Pres. Rainville				1		-
Savies Beiton	×						Absent Ovrd Vo				Vote to S		

X INDICATES VOTE - N.V	- Not Voting	AUS AUSEIN	OVIG VOIG 10 GVG111GG	
OCT 23 1987	19		Tan	Seall
APPROVED OCT 2 3 196	37 19 _		Vice President President Pro	t of the Council and Tem
VETOSO VOICE- L				Mayer



Fort Snelling History Center, St. Paul, MN 55111 . (612) 726-1171

October 14, 1987

The Honorable Donald Fraser Mayor of Minneapolis 127 Minneapolis City Hall 350 South 5th Street Minneapolis, Minnesota 55415

Dear Mayor Fraser:

RE: Nominations of

The Minneapolis Warehouse Historic District
Roughly bounded by 1st Street N. and 6th Street N. between 1st Avenue N. and 10th Avenue N., Minneapolis.

Century Mill (Boundary Revision)
545 Oak Street S.E., Minneapolis.
to the National Register of Historic Places

The above referenced properties may be considered by the State Review Board for nomination to the National Register of Historic Places on 19 November 1987.

As you are aware, the Minneapolis Warehouse Historic District was scheduled for consideration by the State Review Board at their meeting on 10 September 1987. In accordance with federal and state regulations, the mayor's office and the Heritage Preservation Commission were notified of this nomination on 8 July. The National Historic Preservation Act stipulates that: "If both the commission and the chief elected official recommend that a property not be nominated to the National Register, the State Historic Preservation Officer shall take no further action, unless within thirty days of the receipt of such recommendation by the State Historic Preservation officer an appeal is filed with the State."

Since both the Mayor and the Heritage Preservation Commission objected to the nomination in letters to our office dated 2 September 1987, the nomination was not considered at the 10 September meeting. However, our office has received an appeal on this nomination from the Preservation Alliance of Minnesota (copy attached). Therefore, it will be brought before the State Review Board at the 19 November meeting.

The Century Mill was listed on the National Register on 10 October 1980; the current proposal is to adjust the boundaries to eliminate a section of the designated property which, in our opinion, is not historically associated with the Resource and which is included in the right-of-way for a new transitway. The proposal also adjusts the boundary so that the three metal grain storage tanks identified in the nomination as contributing elements are included in their entirety (the original nomination inadvertently bisected these elements). The Mayor and the Heritage Preservation Commission both waived the usual 60-day CLG comment procedures on this change in letters dated 9/22/87 and 9/23/87.

If you have any questions on these nominations, please do not hesitate to contact Susan Roth or Dennis Gimmestad, State Historic Preservation Office, Minnesota Historical Society, Fort Snelling History Center, St. Paul, Minnesota 55111.

Sincerely,

Thory ann Mc Cay

NMA/fr

Encl. Appeal Letter
Copy of Century Mill Nomination
Century Mill Boundary Information
National Register Program
National Register Criteria
Copy of Objection Letters

cc: C. Blaine Harstad, President Hennepin County Historical Society 2303 3rd Avenue South Minneapolis, Minnesota 55404



Fort Snelling History Center, St. Paul, MN 55111 . (612) 726-1171

October 14, 1987

Mr. Robert Roscoe, Chairperson Minneapolis Heritage Preservation Commission 210 Minneapolis City Hall 350 South 5th Street Minneapolis, Minnesota 55415

Dear Mr. Roscoe:

RE: Nominations of

The Minneapolis Warehouse Historic District

Roughly bounded by 1st Street N. and 6th Street N. between
1st Avenue N. and 10th Avenue N., Minneapolis.

Century Mill (Boundary Revision)
545 Oak Street S.E., Minneapolis.
to the National Register of Historic Places

The above referenced properties may be considered by the State Review Board for nomination to the National Register of Historic Places on 19 November 1987.

As you are aware, the Minneapolis Warehouse Historic District was scheduled for consideration by the State Review Board at their meeting on 10 September 1987. In accordance with federal and state regulations, the mayor's office and the Heritage Preservation Commission were notified of this nomination on 8 July. The National Historic Preservation Act stipulates that: "If both the commission and the chief elected official recommend that a property not be nominated to the National Register, the State Historic Preservation Officer shall take no further action, unless within thirty days of the receipt of such recommendation by the State Historic Preservation officer an appeal is filed with the State."

Since both the Mayor and the Heritage Preservation Commission objected to the nomination in letters to our office dated 2 September 1987, the nomination was not considered at the 10 September meeting. However, our office has received an appeal on this nomination from the Preservation Alliance of Minnesota (copy attached). Therefore, it will be brought before the State Review Board at the 19 November meeting.

The Century Mill was listed on the National Register on 10 October 1980; the current proposal is to adjust the boundaries to eliminate a section of the designated property which, in our opinion, is not historically associated with the Resource and which is included in the right-of-way for a new transitway. The proposal also adjusts the boundary so that the three metal grain storage tanks identified in the nomination as contributing elements are included in their entirety (the original nomination inadvertently bisected these elements). The Mayor and the Heritage Preservation Commission both waived the usual 60-day CLG comment procedures on this change in letters dated 9/22/87 and 9/23/87.

If you have any questions on these nominations, please do not hesitate to contact Susan Roth or Dennis Gimmestad, State Historic Preservation Office, Minnesota Historical Society, Fort Snelling History Center, St. Paul, Minnesota 55111.

Sincerely,

Mary and Willay

State Historic Preservation Officer

NMA/fr

Encl. Appeal Letter
Copy of Century Mill Nomination
Century Mill Boundary Information
National Register Program
National Register Criteria
Copy of Objection Letters

cc: C. Blaine Harstad, President Hennepin County Historical Society 2303 3rd Avenue South Minneapolis, Minnesota 55404



October 14, 1987

Nina Archibal Minnesota Historical Society Fort Snelling History Center St. Paul, MN 55111

Dear Ms. Archibal:

At our HPC meeting on September 15, a motion was passed rescinding our previous motion which objected to the warehouse district designation if the 600 Building was a part of the district. We will be contacting you to discuss this matter further.

Sincerely yours,

Robert Roscoe, Chairman

Minneapolis Heritage Preservation Commission

telephone: 348-6538

ss/b20



November 13, 1987

Nina M. Archabal State Historic Preservation Officer Minnesota Historical Society Fort Snelling History Center St. Paul MN 55111

Dear Ms. Archabal:

The City of Minneapolis has been notified that on November 19, 1987, the State Review Board will consider the nomination of the Minneapolis Warehouse Historic District. We are requesting a postponement of this item from your agenda due to the very recent death of Steve Murray, our Heritage Preservation staff person. The City of Minneapolis will be prepared to better respond to this nomination at the time of your next meeting.

Please advise us of your decision on this request at your earliest convenience.

Sincerely,

Donald M. Fraser

Mayor

Alice W. Rainville

President, Minneapolis City Council

DMF:rkl





690 Cedar Street, St. Paul, Minnesota 55101 . (612) 296-6126

November 19, 1987

Mayor Donald M. Fraser Alice W. Rainville, President Minneapolis City Council City of Minneapolis City Hall Minneapolis, Minnesota 55401

Dear Mayor Fraser and Council Member Rainville:

I received your letter regarding the review of the Minneapolis Warehouse Historic District at the November 19 State Review Board meeting.

Public notice of this meeting has been published in conformance with federal regulations. Because this notice states that the district will be considered, we think that there should be an opportunity to discuss the nomination at this meeting. I will forward your request for postponement to the Board for their consideration. Of course, as at any State Review Board meeting, public comment will be welcome.

Sincerely,

Nina M. Archabal

Director

State Historic Preservation Officer

ma archabal



Fort Snelling History Center, St. Paul, MN 55111 • (612) 726-1171

February 7, 1989

The Honorable Donald M. Fraser Mayor of Minneapolis 127 Minneapolis City Hall 350 South 5th Street Minneapolis, Minnesota 55415

Mr. Robert Roscoe, Chairperson Minneapolis Heritage Preservation Commission 210 Minneapolis City Hall 350 So. 5th Street Minneapolis, Minnesota 55415

Dear Mayor Fraser and HPC Chair Roscoe:

We are writing in regard to the nomination of the Minneapolis Warehouse District to the National Register of Historic Places.

As you will recall, this nomination was placed on the agenda of the State Review Board in September of 1987. Before the meeting of the board, both the Mayor's Office and the Heritage Preservation Commission submitted comments stating that the district should not be nominated as presented, and, under federal regulations, the nomination was removed from the agenda. After the meeting, the Preservation Alliance of Minnesota filed an appeal and the HPC withdrew its earlier comment. The district was then placed on the agenda for the November Review Board meeting, and the Board found that the district met National Register criteria and recommended its nomination.

At this meeting, the city of Minneapolis voiced several concerns about the procedures involved in the processing of the nomination. As discussed at the meeting, SHPO staff met with city officials in December 1987 to respond to these concerns.

We expect that we will be submitting the nomination for review by the Keeper of the National Register within the near future. The following sections of the nomination have been amended to reflect changes which have occurred since the initial review:

- The Produce Exchange Building (600 1st Avenue North) has been deleted from the district because of its destruction. The boundary has been adjusted to exclude the parcel of land on which this building was located.
- A garage at 400 lst Street North, built in 1987, has been added as a non-contributing building.

February 7, 1989 Mayor Fraser and Mr. Roscoe Page 2

 The Guthrie Laboratory at 700 1st Street North, built in 1987, has been added as a non-contributing building.

If there are any issues which you wish to discuss concerning this nomination, please contact me before February 24. We expect to have the nomination ready for review by the National Register shortly after that date.

Sincerely,

Dennis A. Gimmestad

Duni AGuntos

Deputy State Historic Preservation Officer

DAG:mls

cc: Nina Archabal

DONALD M. FRASER

OFFICE OF THE MAYOR 127 CITY HALL MINNEAPOLIS, MINNESOTA 55415-1393

PHONE (612) 348-2100



February 23, 1989

Dennis A. Gimmestad
Deputy State Historic Preservation Officer
Minnesota Historical Society
Fort Snelling History Center
St. Paul, MN 55111

Dear Mr. Gimmestad:

I was pleased to receive word that the Minnesota Historical Society will be moving forward with the nomination and review by the Keeper of the National Register of the Minneapolis Warehouse District. The amendments to the nomination that you delineated in your February 7 letter are appropriate and address several of our concerns.

It is my hope that we can look forward to a positive review by the Keeper so that the National Register will recognize this historically significant area that has been included under our local designation for some time.

Sincerely,

Donald M. Fraser

DMF: RKC

cc: Bob Roscoe, HPC

Mike Norton, City Attorney's Office

CU-HI-00





April 18, 1989

#### BY HAND

Ms. Nina Archabal State Historic Preservation Officer Minnesota Historical Society Fort Snelling History Center St. Paul, Minnesota 55111

Dear Ms. Archabal:

Land Partners II Limited Partnership, a Minnesota limited partnership, is the current owner of a vacant building situated at 319 4th Street North, referred to by the Minneapolis Heritage Preservation commission as a "freight depot" situated at "405 4th Avenue North." The only notice any owner of this property ever received, to the best of my knowledge, relating to a proposed nomination of the property to the National Register was received by our predecessor in early March 1987; that notice was dated March 2, 1987, and stated that the State Review Board would be meeting to consider a potential nomination of a "Warehouse Preservation District" including the subject property at a meeting to be held on May 7, 1987. To the best of our knowledge, no notice was ever sent to our predecessor concerning the State Review Board meeting held on November 19, 1987, when it appears from the minutes a motion was made and passed approving the nomination. I was not aware until last week that this action had occurred. Neither was I given notice of or aware until last week that a nomination was actually to be submitted on March 16, 1989.

By this notarized letter, please be advised that we object to the proposed Federal designation of the building situated at 319 4th Street North, or "405 4th Avenue North" according to the HPC. We are general partner to the owner of other structures in the relevant district and shall advise you shortly whether it objects or consents to their inclusion in the National Register, after appropriate review.

Ms. Nina Archabal April 18, 1989 Page 2

Thank you.

Very truly yours,

Richard K. Pogin Vice President

Investment Management, Inc., general partner of Land Partners II Limited

Partnership

Subscribed and sworn to before me this 18th day of April, 1989.

Notary Public

Motary Public

63ZTMP1

cc: Michael Norton

JONI L. SPRATT
NOTARY PUBLIC—MINNESOTA
HENNEPIN COUNTY
My Commission Expires June 24, 1993

#### U.S. DEPARTMENT OF THE INTERIOR HERITAGE CONSERVATION AND RECREATION SERVICE

#### TELEPHONE REPORT

TIME OF CALL

2:20

AM

FM

1. CALL TO: FROM (Name)	2. ADDRESS (Tel. No. if needed)	
Swan Roth	MN SHPI	
3. SUBJECT, PROJECT NO., ETC.		
Menneapolis Warek	Puse Hist. Dist., Hennepin G.	

4. DETAILS OF DISCUSSION

Stopo wishes to recall the nomination. Stopo sent a spublic motive to the boal paper in time to meet the spatia (over 50 severs) notification requirement, but the spaper didn't publish it until there were law then 30 days. It before the Review Board meeting. The State needs to get the nomination back from us, start the process over, and resubmit the nomination in the fall.

NAME OF PERSON PLACING/RECEIVING CALL	TITLE	OFFICE	
Bolard			



telephone: 348-6538

Nina M. Archabal State Historic Preservation Office Minnesota Historical Society Fort Snelling History Center St. Paul, MN 55111

Dear Ms. Archabal:

RE: Certified Local Government Comment on the nomination of:
The Minneapolis Warehouse Historic District
Roughly bounded by 1st Street North and 6th Street North between 1st Avenue
North and 10th Avenue North to the National Register of Historic Places

The Minneapolis Heritage Preservation Commission (HPC) has reviewed the proposed nomination in several forums. We have also listened to comments and concerns expressed at a joint SHPO and HPC Public meeting, March 19, 1987, for property owners. Minneapolis HPC members: Scott, Roscoe, and Vesley have attended and participated in discussions and decisions as required by your certification records who have expertise meeting Federal Standards for Historic Architecture, Architectural History, and History.

The Minneapolis HPC took several formal positions on this nomination at 2 public meetings, April 14, 1987 and May 4, 1987. A formal motion was made to approve but later withdrawn. By deliberate action a formal vote to approve, in total, was never taken. However a number of various concerns were voted upon.

Some members of the Minneapolis HPC view these comments as objections and others as concerns. They are listed for your consideration. Item number 4 was discussed again at a special HPC meeting, May 4, 1987. It was voted upon as a concern of the Commission.

- The new parking facility, partially included, on a quarter of the block that contains The Butler Building and The Butler North Building should be removed. It is a building only now under construction.
- 2. The 3rd Avenue Distributor exits onto Washington Avenue North. Several buildings have been removed to allow for its construction. The portion of the block for this use should be removed from the district boundaries. (This is located on the block between Second and Third Avenue North, Washington Avenue and Third Street North.)

# **HPC**

Heritage Preservation Commission 210 City Hall Minneapolis, Minnesota 55415

- 3. The Streeter Building, at the corner of First Avenue North and Fifth Street North is not currently in the district. It is presently covered in metal siding. This should be included as a non-contributing building at present. When rehabilitated it will most likely be a contributing building.
- 4. The Produce Exchange Building at 600 1st Avenue North should be excluded. The building was not identified in the \$80,000 Minneapolis survey of 1980 1982. The structure was researched but not included in 1978 when Minneapolis designated our local warehouse district. In addition, the street edge should be on the downtown side of Second Avenue North not the new parking ramp side of Second Avenue North.
- 5. The Great Northwest Warehouse, located on Hennepin Avenue between Berman Buckskin and the River has been left out. It should be included. It is currently in the St. Anthony Falls Historic District.
- 6. The SHPO Office should meet and confer with the City of Minneapolis Public Works Department before acting upon and sending forward to Washington this nomination. There is a bridge repair and replacement program in place and we need to know your concerns and restrictions if any, regarding our bridge system.

Sincerely,

Sincerely,

Robert J. Roscoe, Chair

Heritage Preservation Commission

Stephen B. Murray, Staff

Stephen B. Mun

Heritage Preservation Commission



## MINNESOTA HISTORICAL SOCIETY

690 Cedar Street, St. Paul, Minnesota 55101 • (612) 296-6126

May 18, 1987

Mr. Robert J. Roscoe Chair Minneapolis Heritage Preservation Commission 210 City Hall 350 South Fifth Street Minneapolis, MN 55415

Dear Mr. Roscoe:

Thank you for submitting comments on the Minneapolis Warehouse District pursuant to the Certified Local Government procedures.

Due to the fact that the legal notice for the Review Board consideration of the district was not published, the Board was unable to take action on the district at their meeting on May 7. We expect to bring the nomination to the board for their consideration this fall. In the meantime, it may be possible for us to make some revisions to the district based on your comments. In any case, we will submit the nomination to you again for comment in accordance with established procedures.

We regret the delay in the consideration for designation of this important area. If you have any questions, please do not hesitate to contact Dennis Gimmestad, Deputy State Historic Preservation Officer, Minnesota Historical Society, Fort Snelling History Center, St. Paul, Minnesota 55111, phone 726-1171.

Sincerely,

Nina M. Archabal State Historic Preservation Officer

NMA/fr

333

### United States Department of the Interior National Park Service

## National Register of Historic Places Registration Form

MAR 2 8 1989

NATIONAL REGISTER

This form is for use in nominating or requesting determinations of eligibility for individual properties or districts. See instructions in *Guidelines* for Completing National Register Forms (National Register Bulletin 16). Complete each item by marking "x" in the appropriate box or by entering the requested information. If an item does not apply to the property being documented, enter "N/A" for "not applicable." For functions, styles, materials, and areas of significance, enter only the categories and subcategories listed in the instructions. For additional space use continuation sheets (Form 10-900a). Type all entries.

1. Name of Property			
	eapolis Warehouse Historic	District	
other names/site number N/A			
2. Location			
	nuation sheet 2:1		not for publication N/A
city, town Minneapolis	101		□ vicinity N/A
state Minnesota cod	e MN county Hennepin	1 code 05	3 zip code 55401
3. Classification			
Ownership of Property	Category of Property	Number of Res	ources within Property
x private	building(s)	Contributing	Noncontributing
public-local	X district	140	
public-State	site	140_	
public-Federal	structure		sites
public-i ederal		4_	structures
	object	(	objects
	<b>\(\rangle\)</b>	_144_	Total
Name of related multiple property li	isting:		tributing resources previously
	isting: N/A	listed in the Na	tional Register 2
4. State/Federal Agency Certi	fication		
State or Federal agency and bureau	a M. Archabal  ric Preservation Officer  State Historical Society  meets does not meet the National		Date  Date  continuation sheet.
Signature of commenting or other of	ficial		Date
State or Federal agency and bureau			
5. National Park Service Certi	fication		
, hereby, certify that this property i			
entered in the National Register			
See continuation sheet.			
determined eligible for the Natio			
Register. See continuation she	et.		
determined not eligible for the			
National Register.			
Some was not some way			
removed from the National Regi	ster.		
other, (explain:)			
	Signature	of the Keeper	Date of Action

MAR 28 1999

## National Register of Historic Places Continuation Sheet

Minneapolis Warehouse	Historic District,	Hennepin County,	MN
Section number2	Page1		

2. LOCATION, street and number.

Roughly bounded by 1st Avenue North, 1st Street North, 10th Avenue and 6th Street.



COMMERCE	ctions (enter categories from instructions)	
	E/TRADE/warehouse	
COMMERCE/TRADE/specialty store		
INDUSTRY/PROCESSING/EXTRACTION/		
manufacturing facility		
Materials (enter categories from instructions)		
foundation	Stone	
walls	Brick	
	Terra Cotta	
roof	Concrete	
other	Cast Iron	
	Materials (e foundation walls	

Describe present and historic physical appearance.

See Continuation Sheets

MAR 28 1989



MAR 28

# National Register of Historic Places Continuation Sheet

Minneapolis Warehous	e Historic	District,	Hennepin	County,	MN
----------------------	------------	-----------	----------	---------	----

Section number	7.	Page _	1	
Section number.		raye_		_

The Minneapolis Warehouse Historic District is a 30 block area located immediately west of downtown Minneapolis and south of the Mississippi River. The district contains 160 buildings and four structures and is roughly bounded by 1st Avenue North on the east, 1st Street North on the north, 10th Avenue North on the west and 6th Street North on the south. Only 20 of these 160 buildings have been categorized as noncontributing and of these, 14 are modest one-story structures which do not detract from the overall appearance of the district.

The oldest buildings constructed in the warehouse district were small commercial structures, typically three stories tall. Many were built with storefronts on the 1st floor and hotels or manufacturing space above. As the area developed into the city's warehouse and wholesale district in the 1880s, the size of the buildings dramatically increased and were normally 5 to 7 stories with mill or semi-mill construction. After the turn of the century, massive utilitarian structures were built employing reinforced concrete and structural steel. The Warehouse District has retained its original sense of time and place with four steel bridges still in place, many streets paved with bricks or cobblestones, and with trains passing through daily on original track beds around which the area first developed. Architecturally the buildings include every major architectural track popular during the period of significance from Italianate, Queen Anne and Italianate Romanesque to the Classical Revivals and early 20th century Commercial Styles.

The boundaries for the district were determined by the highest concentrated areas of wholesale/warehouse structures as well as by several vacant expanses of land which no longer retain any historic associations. These vacant areas include a large area south of the Mississippi River, a rectangular area south of North 1st Street which once served as a railroad yard, and a vacant "L"-shaped area south of 3rd Street North and west of 2nd Avenue.

For purposes of this description, the buildings and structures in the Minneapolis Warehouse District are arranged numerically in sequence according to their street addresses, first on the streets which run north and south (Hennepin Avenue, 1st Avenue North through 6th Avenue North) and secondly on the streets which run east and west (1st and 2nd Streets North, Washington Avenue North, and 3rd through 6th Streets North). Within this order for those streets that run north and south, the buildings on the west side of the street are listed first, then those on the east side of the street; while for the east-west streets the buildings on the north side of the street are listed first then those on the south side. All properties are considered contributing unless otherwise noted.

MAR 28 ....

# National Register of Historic Places Continuation Sheet

Minneapolis Warehouse Historic District, Hennepin County, MN

Section number \_\_7 Page \_\_2

Hennepin Avenue -- West side at 1st Street North

1. Historic Name: Wisconsin Central Freight Station

Common Name: Zip Sort Address: 10 Hennepin Avenue Architect: Leipold & Turner

Date: 1907

Constructed initially for the Wisconsin Central Railroad, this building was later acquired by the Chicago Great Western Railroad. The large rectangular brick and reinforced concrete structure features three stories with a full basement opening directly onto the adjacent railroad tracks. The northern facade curves gently in response to the position of these nearby tracks. A sign advertising the Chicago Great Western Freight Station is still visible on the northern and eastern facades. C.A.P. Turner, noted for his innovative designs in reinforced concrete, served as consulting engineer.

2. Historic Name: Seymour Hove Common Name: 24 On The Averue Address: 24 Hennepin Avenue Architect: Christopher A. Boehar

Date: 1914

The Seymour Hotel is a two-story bring building featuring a five bay principal facade covered with stone. Ornamin ation is confined to decorative lintels over the third story windows and a flat slab projecting cornice with a dentil course. The original storefront has been altered.

3. Historic Name: Northrup King & Co. Common Name: Berman Buckskin Company

Address: 26 Hennepin Avenue

Architect: unknown Date: 1894

This five-story warehouse building features a five bay facade designed in a commercial version of the Queen Anne Style. The building is constructed with red brick contrasted with white stone trim and is organized by brick pilasters and a projecting central entry. The window openings on the second through the fourth floors of the middle bay are capped with heavy rusticated stone lintels with carved ornamentation while the windows in the flanking bays are organized as single vertical elements within recessed panels and are capped with round arches. A brick parapet completes the building.

### National Register of Historic Places Continuation Sheet

Minneapolis Warehouse Historic District, Hennepin County, MN

\_\_ Page \_\_3 Section number \_\_7

First Avenue North -- West side from North 1st Street to North 6th Street

Historic Name: The Realty Company Warehouse

Common Name: Minneapolis Van and Warehouse Company

Address: 100 1st Avenue North

Architect: Edward S. Stebbins/Cass Gilbert Date: 1889/1902-1906

This three-story orange-colored brick warehouse was first constructed in 1889 and was designed by architect Edward S. Stebbins. However, its present appearance is largely a result of an extensive remodeling done between 1902 and 1906 by Cass Gilbert, who at the time was completing the Minnesota State Capitol in St. Paul. Elements of the Gothic Revival Style are employed on the long, plain facade by organizing small window openings within recessed panels with pointed arches. The third story windows are also capped with similar pointed arches. This approach served to unify the various window heights of the original building. A low pediagent completes the structure while original iron gates are still found in place of the ground level.

Historic Name: The Rien Tool Manua Common Name: 116 1st Avenue North

Date: 1887

This rectangular three-story building constructed of yellow Chaska brick, combines Italianate and Queen Anne features. It is a typical Victorian commercial building of the 1880s. The facade is divided into five bays by pilaster columns and is separated into two distinct storefronts by a slightly projecting central entry. Details include rusticated stone banding which occurs on the pilaster columns and joins the window sills and hoods, checkerboard panels between the 1st and second floor and a dentil course at the cornice. The original storefront has been extensively altered.

6. Historic Name: The Hennepin Steam Laundry Common Name: Ritter Suppes Plautz ARCHITECTS LTD

Address: 120 1st Avenue North

Architect: Orff Brothers Date: 1884

This three-story yellow brick store and warehouse was constructed at a cost of \$35,000 in 1884. The facade is divided into three bays by pilaster columns and features Romanesque and Queen Anne elements. These details include checkerboard lunettes above the third story windows and a heavy cornice with recessed brick ornamentation. The original storefront has been extensively altered.

MAR 2 . 199

### National Register of Historic Places Continuation Sheet

Minneapolis Warehouse Historic District, Hennepin County, MN

Section number \_\_\_\_7 Page \_\_\_4

7. Historic Name: Parke Davis & Co. Common Name: 246 1st Avenue North Address: 246 1st Avenue North

Architect: unknown Date: 1887/1910

This two-story brick store was built as a one story building in 1887 with the second story added in 1910. The building reflects the 1910 addition since the first floor has been completely altered. The second story is constructed with Roman Brick and is defined by corner quoins and contains three windows with segmental arches. A flat cornice with sawtooth corbels terminates the building.

8. Historic Name: commercial building

Common Name: Hoff-Williamson Stamp Co./Northwestern Artificial

Limb Company

Address: 248-250 1st Avenue North

Architect: unknown

Date: 1886/1904

This two-story brick store burling features a double store front which is largely a result of a 1904 addition. It is without ornamentation other than stone sills and lintels and a flat bracketed cornice. The storefronts have been altered.

 Historic Name: Gluek Brewing Company Common Name: Design Syndicate Inc. Address: 254 1st Avenue North

Architect: Christopher A. Boehme

Date: 1912

The Gluek Brewing Company building is a two-story brick structure with simple classical details and large window openings. A semicircular transom is placed above the building's entrance which is also flanked by doric pilasters. A parapet with recessed panels is placed above a cornice which features a dentil course.

MAR 28

### National Register of Historic Places Continuation Sheet

Minneapolis Warehouse Historic District, Hennepin County, MN

Section number \_\_7 Page \_\_5

Historic Name: The Commercial Building Common Name: The Commercial Building

Address: 256 1st Avenue North Architect: Charles Sedgwick

Date: 1902

The four-story brick Commercial Building combines elements of the Art Nouveau Style, as seen in its entrance, with the Commercial Style as seen in the building's straightforward design with large window openings. The first story is defined by corner piers with articulated brick quoins and cast iron columns. The entrance is framed by two short octagonal columns of rather severe entasis with stylized Ionic capitals. A limestone lintel rests on the columns and the word "Commercial" is carved on the face in relief. The upper stories contain no ornamentation other than limestone sills which run unbroken across the facade to the projecting corner piers. A fifth story was removed after a 1958 fire. The building was constructed by a group of Minneapolis businessmen for rental office space and has been used continuously as such.

Historic Name: Langdon Buik

Common Name: 300 1st Avenue North
Address: 300 1st Avenue North
Architect: W. H. Dennis

Date: 1887

The Langdon Building is an impressive rive story brick and stone warehouse designed in the Richardsonian Romane que Style with elaborate terra cotta ornamentation and finely detailed brickwork. The square building features two principal six bay facades with emphasis on a prominent corner pavilion with an ornate terra cotta shield. The first and second stories contain large window areas which are framed by round brick arches resting on stone piers. The arches are decorated with a terra cotta mold which includes snarling lion heads and foliated designs. A decorative letter "L" in a foliated circle also appears. The upper stories are organized by brick pilasters which extend beyond the roofline of the building. The cornice consists of a series of semi-circular corbelled arches and the parapet contains recessed brick panels and further terra cotta ornamentation.

This building was originally owned by Robert Bruce Langdon and leased for many years to the George R. Newell Company. Newell came to Minneapolis in 1866 and soon entered the grocery business. In 1870 he became a partner in the firm of Stevens, Morse and Newell, a wholesale grocery firm. After a succession of partners, the firm became the George R. Newell and Company in 1882. For years the company occupied a building at 9, 11, and 13 Washington Avenue North but in 1881 moved to Washington and First Avenue North only to again outgrow their quarters and move to the large warehouse at 300 1st Avenue North. In 1923 the firm expanded its facilities and built a warehouse at 601 North 3rd Street, also within the Warehouse District. The George R. Newell Company eventually became the Super Value Chain.

MAR 28

## National Register of Historic Places Continuation Sheet

Minneapolis Warehouse Historic District, Hennepin County, MN

Section number \_\_7 Page \_\_6

The building has been recently renovated to include offices and a restaurant and features an impressive five-story marble tiled atrium. The Preservation Alliance of Minnesota has accepted a facade easement donation; the first use in Minneapolis of this preservation method.

12. Historic Name: Kingman Building

Common Name: G & G Manufacturing and Souvenir Company

Address: 314 1st Avenue North

Architect: Long and Kees Date: 1886

The Kingman Building warehouse is a four-story deep red brick and stone building designed in a commercial adaption of the Queen Anne Style. Although the ground floor has been altered, the upper stories are in original condition with finely executed details in brick and stone. The upper three stories are divided into bays by five brick piers which extend their tapered ends beyond the roof line and which employ cylved bricks at the pier corners. The windows, which are original 3/3 pakes, are separated by decorative brick panels with inset geometric designs. The fourth story windows are rounded with glazed brick arches and above the arches is more decorative brickwork. An ornate panel of carved stone is placed on each pier and between the arches.

13. Historic Name: warehouse building Common Name: Fine-Line Music Cafe Address: 318-322 1st Avenue North Architect: William Channing Whitney

Date: 1903

This brick building was first designed as a four-story wholesale store in 1903. Two stories were added in 1910 and a one-story addition was made to the north in 1912. The second and third stories are composed of three large windows with brick surrounds while the fourth through the sixth stories consist of bands of six windows enclosed by an ornamental brick frame. A Renaissance Style cornice completes the building. The building has been recently restored.

MAR 28

# National Register of Historic Places Continuation Sheet

Minneapolis Warehouse Historic District, Hennepin County, MN

Section number \_\_\_\_7 Page \_\_\_\_7

14. Historic Name: Wyman Partridge & Company

Common Name: Wyman Building Address: 400 1st Avenue North

Architect: Long & Kees Date: 1896

The seven-story Wyman Partridge & Company wholesale building was built at a cost of \$250,000 and combines elements of the Renaissance Revival Style with Neo-Classical features. The ground story has large windows and fluted Doric columns and is surmounted by a Doric frieze with triglyths and metopes and a dentilated cornice. The upper stories are organized by brick pilasters that terminate in arches above the sixth story semicircular windows. The attic story is composed of Ionic columns and patterned brick areas which separate the bands of windows. Bands of ornate terra cotta decorate both the first and second stories and a broad cornice terminates the building. A similar addition extended the building to the west in 1910. The 4th Street entrance still contains an original floor mosaic with the Wyman Partridge & Company logo.

The jobbing of dry goods in Minuteapolis began with the formation of the firm of Wyman and Mullen in 1874. This joung concern occupied a single floor of warehouse space but quickly expanded and built facilities at 214 and 216 Hennepin Avenue. After several partnership transpes the firm became the Wyman Partridge and Company in 1890 and occupied a large warehouse at 1st Avenue North and 2nd Street. In 1896 their building at 400 1st Avenue North was constructed but later construction included a warehouse at 7th Street and 3rd Avenue North, a factory on 1st Avenue North near 7th Street, the Wyman Partridge & Company Building on 5th Street North and other warehouses were leased as well. By 1908 the company operated the largest dry goods business north of Chicago.

15. Historic Name: North Star Boot & Shoe Company

Common Name: Kickernick

Address: 416-430 1st Avenue North Architect: Hayes and Spaulding

Date: 1896/1902

The North Star Boot and Shoe Company wholesale factory and warehouse building was first constructed in 1896 and designed by Hayes and Spaulding in the Renaissance Revival Style. A similar addition was made in 1902 to the northern portion of the site by F.B. & L.L. Long, although the upper stories of the addition were organized by window reveals into vertical bands. The tri-part facade features striated brick on the first and second stories and a prominent cornice. Brick voussiors are utilized in the keystoned arched entrances.

MAR. 20 1990

## National Register of Historic Places Continuation Sheet

Minneapolis Warehouse Historic District, Hennepin County, MN

Section number \_ Page \_

16. Historic Name: McDonald Brothers Company

Common Name: Butler North

Address: 500-514 1st Avenue North

Architect: Long and Long Date: 1900

The McDonald Brothers Building is a straightforward six-story structure designed in the Renaissance Revival Style. The heavy lower level has banded brick piers which are separated by large windows and are capped by a projecting cornice. The second through fifth floors have regular window openings decorated only by stone sills. The sixth floor rests on a projecting molding and is capped by a prominent metal cornice with dentils and modillions. An eight-story addition at 115 North 5th Street was designed by Long, Lamoreaux and Long in 1909. This building, while compatible with the Renaissance Style of the original structure, features a loggia with Doric columns on the top story.

This building was call all grocery and glassware control of the second state of the second se This building was occupied for many years by the McDonald Brothers, a wholesale grocery and glassware convern.

The elegant Butler Brothers Building is a large ning-story wholesale warehouse which occupies half a city block. The exterior is constructed with a deep wine-red brick with a semi-glazed finish in the basement and the parapet. A brick band is placed above and below the second story to give the building a strong horizontal expression. Above this window openings are organized as vertical elements through the use of recessed brick spandrals and pointed Gothic arches at the top floor. A corbelled parapet with geometric ornamentation caps the building. The building was the first to undergo renovation in the Warehouse District. The interior of this successful conversion is now organized around an eight-story atrium with the original heavy wood timbering cleaned and left in place. The Butler Brothers Building is listed individually on the National Register.

The Butler Brothers Company was one of the largest wholesalers of general merchandise in the United States. The firm began in Boston in 1877 and established branches in New York, Chicago, St. Louis, Minneapolis and Dallas. Apparently, the Minneapolis business community conducted negotiations with the Butler Brothers Company to attract them to Minneapolis. Their 500 page catalogue contained 40,000 items.

MAR 28

# National Register of Historic Places Continuation Sheet

Minneapolis Warehouse Historic District, Hennepin County, MN Section number \_\_7 \_\_ Page \_\_9

First Avenue North -- East side from North 1st Street to North 5th Street

18. Historic Name: Martin Brothers Company

Common Name: Lerner Building Address: 241 lst Avenue North Architect: Lindstrand Almars

Date: 1917

Built on the site of an 1894 building by Long & Kees, this brick warehouse is designed in a simple Neo-Classical Revival Style. Four monumental pilasters of striated brick organize the facade into an entrance bay as well as two flanking bays. The flanking bays are further organized by column-like mullions which extend from the first floor through the second story. Recessed metal spandral panels with garlands and swags separate the first and second stories while the remaining spandrals contain patterned brick.

## National Register of Historic Places **Continuation Sheet**

Minneapolis Warehouse Historic District, Hennepin County, MN

Section number \_\_\_\_7 \_\_\_ Page \_\_

Historic Name: The Hooker Building Common Name: 315 1st Avenue North

Address: 315 1st Avenue North Architect: F.B. Long & Company

The first three stories of the Hooker Building wholesale store are incorporated within three archways which terminate above the third story semicircular windows. The fourth story has three groups of round windows with finely detailed arches and the fifth has corresponding groups of windows framed by decorative Queen Anne Style brickwork. A corbelled cornice terminates in a series of recessed arches. The building is currently being restored.

20. Historic Name: The Burd Building Common Name: The Burd Building Address: 319 1st Avenue North Architect: Long & Long

Date: 1907

Date: 1884

The five-story Burd Building is a narrow, rectangular brick structure designed in a simple Commercial Style. Bilaster columns divide the upper floors of this warehouse into four bays which are further defined by recessed spandrals. The original name of the building is still in place within an inset panel above the fifth story and is emphasized by an egg and dart molding.

Historic Name: commercial building Common Name: Relax Sight and Sound

Address: 321 1st Avenue North

Architect: unknown

Date: 1905

This two-story brick store is distinguished by simple classical detailing such as a frieze with a geometric design above the second floor windows and a dentil course below the corbelled cornice. The storefront has been infilled.

Historic Name: warehouse building Common Name: 323 & 325 1st Avenue North

Address: 323 & 325 1st Avenue North

Architect: L.E. Jepson Date: 1906

Constructed as two separate buildings within a unified design, this twostory brick warehouse building features second story windows placed within recessed panels with an inset cross placed above each window. The building terminates with a corbelled cornice with a dentil course. The storefronts and windows have been infilled.

NAR 20

## National Register of Historic Places Continuation Sheet

Minneapolis Warehouse Historic District, Hennepin County, MN

Section number \_\_\_\_7 Page \_\_\_11

23. Historic Name: Stearn Building Common Name: American Surplus Store Address: 327 1st Avenue North

Architect: Kees & Colburn Date: 1904

The Stearn Building is a two-story brick, stone and terra cotta store and office building designed in the Neo-Classical Style. The facades are divided into bays by alternating stone and brick pilasters with Ionic capitals. A pediment is placed above the entrance on 1st Avenue North. A projecting cornice completes the building.

24. Historic Name: P.F. Laum & Sons Common Name: 415 1st Avenue North Address: 415 1st Avenue North Architect: Boehme & Cordella

Date: 1903

This four-story Renaissance revival Style building features a balanced symmetrical facade of brick and store. The arched entrance is flanked by pilasters with composite capitals and is surmounted by a broken pediment with a large cartouche. The upper stories are connected by vertical reveals and brick panels which terminate in arches over the fourth story semicircular windows. The original windows have been replaced. The first floor of this building provided retail space while the upper stories served as a cigar factory.

Second Avenue North -- West side from North 1st to North 3rd Streets

25. Historic Name: Williams Hardware Company Common Name: International Design Center

Address: 100 2nd Avenue North

Architect: F.B. Hart Date: 1890

This exuberant four-story brick and stone warehouse combines elements from the Romanesque Revival and Queen Anne Styles. The projecting entrance of the seven bay facade features a massive circular stone arch with a keystone with the year 1890. The second and third stories contain double hung windows with transoms and rusticated stone lintels while the fourth story windows are arranged in groups of three with semicircular arches and window hoods. The semicircular arches are repeated in an elaborate corbelled cornice and recessed panels are placed in the parapets. The name of one of the original owners, "Seymour", appears in relief on the cornice carved in stone. A non-contributing loading dock was added in 1952.

MAR 28

# National Register of Historic Places Continuation Sheet

Minneapolis Warehouse Historic District, Hennepin County, MN

Section number \_\_\_\_\_7 Page \_\_\_\_\_12

This building had been long associated with the Williams Hardware Company, wholesalers of iron and steel, carriage and wagon stock, and mine and mill supplies. The company was organized as a joint stock venture in 1896, having originated in 1861 by Joshua Williams. The building is currently occupied by the International Design Center.

26. Historic Name: Gehl Company Common Name: Gehl Company Address: 212 2nd Avenue North

Architect: E.J. Beechetti Date: 1950

This is a small one-story brick building. It does not date within the district's period of significance and is considered noncontributing.

27. Historic Name: commercial building Common Name: 254 2nd Avenue North Address: 254 2nd Avenue North Architect: unknown

Date: ca.1900

This utilitarian brick building consists of both a one-story and a two-story section. The original openings are all segmentally arched and both sections feature a corbelled cornice.

Second Avenue North -- East side from Washington Avenue to 5th Street North

28. Historic Name: Parke Davis & Company Common Name: 245 2nd Avenue North Address: 245 2nd Avenue North Architect: Bard & Vanderbilt

Date: 1936

A series of brick piers organize the facade of the Parke Davis & Company building into an entrance bay with emphasis on the vertical and three additional bays. The building does not date within the district's period of significance and is considered noncontributing.

MAR 28

## National Register of Historic Places Continuation Sheet

Minneapolis Warehouse Historic District, Hennepin County, MN

Section number \_\_\_\_7 Page \_\_\_\_13

29. Historic Name: F.B. Scott Wholesale Grocery

Common Name: 419 2nd Avenue North Address: 419 2nd Avenue North

Architect: Bertrand & Chamberlain Date: 1910

The F.B. Scott Wholesale Grocery is a simple three-story brick building distinguished by a corbelled cornice with inset Greek crosses.

Third Avenue North -- West side from 1st Street to 6th Street North

30. Historic Name: commercial building

Common Name: Renco

Address: 116 3rd Avenue North

Architect: Jepson Bros. Date: 1888

The facade of this three-story brick store building is divided into six bays by pilasters which run the fill height of the building. Paired windows with stone sill courses are grouped within each bay on the second and third floors and are capped with segmental a ches with molded hoods. The storefront has been altered and the upper floors observed by a loosely constructed metal screen, thus this building is considered to be noncontributing.

31. Historic Name: warehouse building

Common Name: Hillman Mechanical Equipment Inc.

Address: 126 3rd Avenue North

Architect: None Date: 1894

This one-story utilitarian warehouse building features an irregular facade with various openings capped with segmental arches. The rectangular building terminates with a simple corbelled cornice. Several modern additions have been made to the rear although they do not detract from the overall appearance of the building.

MAR Z8

### National Register of Historic Places Continuation Sheet

Minneapolis Warehouse Historic District, Hennepin County, MN

Section number \_\_\_\_\_7 Page \_\_\_\_14

32. Historic Name: The Minneapolis Street Railroad Company Common Name: Cobblestone Antiques/Colonial Warehouse

Address: 200-218 3rd Avenue North

Architect: Dunnell & Elliott Date: 1885-1909

The Minneapolis Street Railroad Company consists of a series of buildings designed between 1885 and 1909 which are integrated within a common facade. The original Romanesque Style design created a series of two-story arched bays which contain multi-paned windows and a post placed in the center of each arch. Above each bay are three round arched windows. The top two stories resulted from a later addition and added three segmentally arched windows to each bay.

33. Historic Name: Moline, Milburn & Stoddard Company

Common Name: Cobweb Antiques Address: 250 3rd Avenue North

Architect: Joseph Haley Date: 1886/1902

Listed individually on the Narional Register, the Moline, Milburn and Stoddard Company warehouse is a six-story, rock-faced limestone building designed in the Commercial Style. Built in 1886, this date may be found on the right hand parapet of the 3rd Avenue facede. The primary design feature of this building is the rhythmic placement on simple, unornamented windows on both the 3rd Avenue and 3rd Street facades. Si is and lintels are used as belting courses that define the storiation. The simplicity of the design is unusual for the period. A three-story addition faithful to the original design and material, was made in 1902, apparently by Kees and Colburn.

The building was originally occupied by the Moline, Milburn and Stoddard Company, wholesalers of agricultural implements. The corporation was made up of a combination of three great manufacturing concerns, The Moline Plow Company of Moline, Illinois, the Milburn Wagon Company of Toledo, Ohio and the Stoddard Manufacturing Company of Dayton, Ohio. Later the National Biscuit Company occupied the building and used it primarily as a bakery and warehouse. During this period brick bake ovens were constructed on the fifth and sixth stories. The building later served as a wholesale warehouse for the F.C. Hayer Company.

MAR 28

### National Register of Historic Places Continuation Sheet

Minneapolis Warehouse Historic District, Hennepin County, MN

Section number \_\_\_7 Page \_\_\_15

34. Historic Name: Crane Building

Common Name: Bauer Cycle Supply/Ruby's Cabaret

Address: 400 3rd Avenue North

Architect: F.A. Clark Date: 1885 & 1895

The Crane building consists of two separate structures, one built in 1885 and an adjacent building constructed in 1895. However, modifications to unify the facades were made in 1908 by the firm of Bertrand and Chamberlain. The resulting Romanesque Revival Style building features brick and stone pilasters on the first floor and windows with segmental arches on the second and third floors. The fourth story windows have round arches and connecting molded hoods. A medieval style corbelled cornice with a series of pointed arches completes the building. The Crane Co. was a regional distributor of plumbing supplies.

35. Historic Name: Dakota Packaging Common Name: Berg Bag Corpany

Address: 410 3rd Avenue North

Architect: unknown

Date: ca.1884

This four-story building is divided into three bays with brick pilaster strips. Decorative elements include stone lintels and recessed panels in the spandrals. A corbelled cornice and parapet complete the building. An identical two bay version of this building is found at 418 3rd Avenue North.

36. Historic Name: Luther Ford & Company

Common Name: Dublin Advertising Photography

Address: 414 3rd Avenue North

Architect: unknown Date: 1924

This four-story brick and reinforced concrete warehouse was built in 1924 but its massing and proportion were inspired by identical neighboring buildings constructed in the 1880s. The facades are all organized by pilaster strips and have identical cornices and parapets. This building retains its industrial sash.

MAR 2g

### National Register of Historic Places Continuation Sheet

Minneapolis Warehouse Historic District, Hennepin County, MN

Section number \_\_\_\_7 Page \_\_\_\_16

37. Historic Name: Fairfax-Parson Produce Company

Common Name: 418 3rd Avenue North Address: 418 3rd Avenue North

Architect: unknown Date: 1884

This four-story brick building is a two bay version of the building at 410 3rd Avenue North. Identical design elements include brick pilasters, stone lintels, a corbelled cornice and parapet. Original cast iron beams are in place above the first story storefront.

Third Avenue North -- East side from 1st Street North to Washington Avenue

38. Historic Name: Mother's Macaroni Common Name: Nikki's Cafe and Bar Address: 107 3rd Avenue North

Architect: F.B. Hart Date: 1889

The massing and proportion of this three-story store and tenement is typical of buildings constructed in the Warehouse District in the 1880s but its architectural details have been may smally obscured by a subsequent stucco coating.

39. Historic Name: The Minneapolis Thresh Mr. Machine Company

Common Name: Electronic Center Address: 127 3rd Avenue North

Architect: Long & Long Date: 1901

This three-story rectangular brick building retains original design integrity on the second and third floors. These upper stories are defined by paired windows set within brick frames which organize the openings into vertical elements. The first story had been infilled but is presently being restored.

MULL B

## National Register of Historic Places Continuation Sheet

Minneapolis Warehouse Historic District, Hennepin County, MN

Section number \_\_\_\_\_7 Page \_\_\_\_17

40. Historic Name: Gluek Brewing Company

Common Name: Monte Carlo Club Address: 219 3rd Avenue North Architect: Boehme & Cordella

Date: 1910

Date: 1880-1928

The Gluek Brewing Company is a simple two-story brick building with a secondary cornice over the first floor and flat segmental arches with keystones over the second story windows. The original storefront has been altered and the cornice removed.

#### Fourth Avenue North

41. Historic Name: Chicago St. Paul Minneapolis and Omaha Railway

Company Depot

Common Name: Chicago St. Paul Minneapolis and Omaha Railway

Company Depot

Address: 56 Fourth Avenue North

Architect: unknown

The Chicago St. Paul Minneapolis and Omaha Railway Company Depot was the main shipping and receiving center for "Implement Row" and grew with the city's implement trade. From a one-story structure measuring about 330 feet long in 1885, the depot expanded by 1901 into an 800-foot two-story complex. In 1928 another 270 feet was constructed at the building's northern end. This large utilitarian two-story brick building is defined by two portions, an office with three stepped gables and the freight house with large overhangs to protect cargo from the weather. The building has been converted into residential units.

42. Historic Name: Bridge No. (726) L8898 Common Name: Bridge No. (726) L8898

Address: 4th Avenue North between 1st and 2nd Streets North Architect: Pennsylvania Steel Company Date: 1891

The 4th Avenue North Steel Low Truss Bridge spans the Burlington Northern Railroad trackbed between 1st and 2nd Streets North. The bridge is a riveted, steel, low truss built in 1891 which rests on massive stone piers. It is 47 feet long and supports an asphalt roadway 38 feet wide.

### National Register of Historic Places **Continuation Sheet**

Minneapolis Warehouse Historic District, Hennepin County, MN

Section number \_\_\_7\_\_ Page \_\_\_18\_\_

#### Sixth Avenue North

Historic Name: George R. Newell & Company 43.

> Common Name: Falk Paper Co. Address: 300 6th Avenue North Architect: Walter H. Wheeler

Date: 1923

The George R. Newell & Company wholesale grocery constructed this building in 1923 after outgrowing its building at 300 1st Avenue North. The exposed skeletal frame of the five-story building is essentially post and beam construction executed in concrete. This utilitarian building contains no decorative features.

First Street North -- From Hennepin Avenue to 8th Avenue North

44. Historic Name: commercial of light

Historic Name: commercial
Common Name: House of Forms
Address: 20 1st Street North

Architect: unknown

Date: 1913

des with minimal ornamentation. This is a simple one-story brick but The original storefront has been infilled.

45. Historic Name: hotel/restaurant Common Name: 28 1st Street North

Address: 28 1st Street North

Date: 1881 Architect: unknown

This simple two-story brick building features a Queen Anne style metal cornice with bracketed finials. Lintels above the second story windows are of cast stone with decorative designs. The original storefront remains intact.

### **National Register of Historic Places** Continuation Sheet

Minneapolis Warehouse Historic District, Hennepin County, MN

Section number \_\_\_7 Page \_\_\_19

Historic Name: Market Hotel

Common Name: 30 1st Street North Address: 30 1st Street North

Architect: Newhausen Date: 1888

The Market Hotel is the second building of the same name built on this site by John Heinrich. A two-story frame building housing a meat market was constructed in 1867 but was replaced by this four-story buff-colored brick building in 1888. The building was appropriately named the Market Hotel after the large City Market at the corner of Hennepin Avenue and 1st Street North. The major design influence is a commercial derivative of the Queen Anne Style. This is expressed in decorative brick pilaster strips which divided the facade into three bays and horizontal brick bands that indicate the floor levels. Historic photographs reveal several other Queen Anne design elements including a second floor oriel window and a curved metal parapet, both of which have been removed. Alterations have also been made on the first floor storefront and numerous window openings. The Past side of the building features a dumbbell plan on the once zero lot line to allow light and ventilation. Until recently the hotel enjoyed the distinction of being the only hotel of the era to retain its original function. The building is presently being restored.

47. Historic Name: Foster House Common Name: No Name Gallery

Address: 100 1st Street North

Architect: unknown

Date: 1882-1886

The Foster House is a three-story brick building 30 feet wide and approximately 140 feet deep, built in the commercial Italianate Style. features narrow windows capped by round or segmental arches which are symmetrically arranged within recessed panels. The panels are formed by slightly raised brick pilaster strips connected by belt courses. The building has undergone few alterations and retains its original storefront and windows.

S.E. Foster was advertising his trade as a blacksmith in St. Anthony newspapers as early as 1851. He erected a blacksmith shop on this site in the mid-1860s but replaced it with a three-story brick store in 1884. Two years later he converted the store into a 35-room hotel known as the Foster House. A 58-foot-long addition was made to the rear of the hotel in 1886 and first rented to a carriage manufacturer and later in 1891 to a cold storage unit. Although the Foster House remained an operating hotel until the turn of the century, by 1905 the entire building was being used for industrial purposes.

WAR EB

## National Register of Historic Places Continuation Sheet

Minneapolis Warehouse Historic District, Hennepin County, MN

Section number \_\_\_\_7 Page \_\_\_\_20

48. Historic Name: Chicago House Hotel

Common Name: The Design Partnership Ltd.

Address: 124 1st Street North

Architect: Carl F. Struck Date: 1884

The Chicago House Hotel is a three-story red brick building constructed in 1884 to provide inexpensive lodging for men. The hotel's first owner was Herman Busche, a coppersmith whose workshop once stood at the rear of the building. Built in the Queen Anne Style, the hotel's decorative elements include segmented brick and stone arches that cap the second and third floor windows, creating a polychromatic effect. These arches are connected by stone blocks to form a horizontal string course which is repeated at both the sill and meeting rail levels. Inset panels of carved stone are also placed at the second floor level. The building is topped by a gabled cornice of galvanized metal which is supported by brackets of red brick. Although the facade features its original I beam, the storefront has been replaced. The building now houses an architectural firm.

49. Historic Name: shop/warehouse Common Name: Raynor Overhead Lorre Address: 126 1st Street North

Architect: unknown

Date: ca.1950

This is a noncontributing one-story brick building with a stepped gable facade.

50. Historic Name: Northwestern Hide & Fur Company Common Name: Coal Burning Distributors Company

Address: 200 1st Street North

Architect: unknown Date: 1881, 1902

This two-story symmetrical brick building designed in a vernacular style features a five bay facade with all openings capped by segmented brick arches with projecting hoods. A brick band connects all windows on the second floor. A similar addition was constructed to the rear in 1902 with pilasters handled like quoins or stepped blocks.

MAN 28

# National Register of Historic Places Continuation Sheet

Minneapolis Warehouse Historic District, Hennepin County, MN

Section number \_\_\_\_7 Page \_\_\_21

51. Historic Name: Hennepin Hotel

Common Name: Boarman & Associates

Address: 206 1st Street North

Architect: Attributed to F. B. Hart Date: 1888

The Hennepin Hotel is a three-story brick and stone building with a four bay facade. Its principle design feature is a series of segmented arches with raised hoods executed in the Queen Anne Style. The building is currently being renovated.

52. Historic Name: Berman Brothers Common Name: Ribnick Building Address: 224 1st Street North

Architect: Kimball

Date: 1884

Since its construction in 1884, this building has provided warehouse space for a variety of manufacturers including products such as farm machinery, paints and varnishes and notel supplies. However, the building's closest association has been with the hide and fur industry having been occupied by two major firms, Berman Brothers and John Mack and Company. The design of this brick and stone building is a commercial adaption of the Queen Anne Style. The prominent features of this two bay facade are two Palladian window groups capped by elliptical segmented arches with rusticated keystones. Decorative brick banding above the second floor windows and stone courses on the pilaster strips suggest the building's original storefront which has been replaced. The original cornice appears to have been removed. A 1988 onestory addition along the west facade incorporates design features similar to the original building.

53. Bridge No. (726) L8899

Common Name: Bridge No. (726) L8899

Address: 1st Street North between 3rd and 4th Avenues

Architect: Great Northern Railroad Date: 1891

The 1st Avenue North Truss Bridge spans the Burlington Northern railroad tracks between 3rd and 4th Avenues North. The bridge is a steel, riveted, Pratt through truss built in 1891. It is 108 feet long and supports an asphalt roadway 36 feet wide.

THE NO

### United States Department of the Interior National Park Service

## National Register of Historic Places Continuation Sheet

Minneapolis Warehouse Historic District, Hennepin County, MN

Section number \_\_\_\_7 Page \_\_\_22\_\_\_

54. Historic Name: Lindsay Brothers Building Common Name: Lindsay Brothers Building

Address: 400 1st Street North Architect: Harry Wild Jones

Date: 1895

Virtually unchanged since its construction in 1895, the Lindsay Brothers Building was the sole surviving warehouse operating on "Implement Row" until 1986 when a conversion to residential units was begun. The Lindsay Brothers Company traces its beginning to Fox Lake, Wisconsin, where the five Lindsay brothers began selling farm implements on their farm after the Civil War. William Lindsay and another brother, Edward, formed an implement wholesale business in Milwaukee in 1868 which they called Lindsay Brothers, Milwaukee. Thomas Lindsay moved to Minneapolis in 1865 and eventually worked as a salesman for the Milwaukee firm. The firm of Lindsay Brothers was formed in 1886 by Thomas, who became General Manager, and William Lindsay, who financed the business although he never moved to Minneapolis. A number of cousins joined the firm and later William's son, James, became the head of the Minneapolis firm. James' son, Hugh, is the present owner.

The first Lindsay Brothers warehouse in Minneapolis was built in 1886 at 219 Washington Avenue North. By the next pear they had outgrown their quarters and built a new warehouse at 105 166 3rd Avenue North. In 1891 the warehouse and store were destroyed by fire. The building was rebuilt and business continued there until 1894 when land was purchased for their present building.

Lindsay Brothers sold an enormous variety of agricultural implements and vehicles and eventually expanded their operations to include plumbing and heating supplies. They now have branch offices in Sioux Falls, Omaha, Des Moines, Fargo, Minot, and Mason City. The firm was unique in that unlike much of their competition, they never became a branch house of a single manufacturer. By actively seeking specialized and innovative products, Lindsay Brothers has become the largest independent farm implement wholesaler in the United States.

1944 EQ

## National Register of Historic Places Continuation Sheet

Minneapolis Warehouse Historic District, Hennepin County, MN

Section number \_\_7 Page \_\_23

The Lindsay Brothers Building is a five-story brick structure whose overall composition results from a series of repetitious Gothic arches. The massing and proportions, however, were inspired by H.H. Richardson's Marshall Field Wholesale Store built in Chicago between 1885 and 1887. Elements of Richardson's style can be seen in the arrangement of window openings into vertical groups which span more than one floor as well as in their progressive decrease in size and increase in number from the first to the top floor. Yet, architect Harry Wild Jones replaced Richardson's rusticated stone and round Syrian arches with brick walls and pointed Gothic arches. A graceful brick cornice is gradually corbelled out from the fourth floor. Jones added the fifth floor in 1909. This handsome building is a particularly interesting example of Jones' work when compared with his design for the Butler Brothers Warehouse of 1906.

55. Historic Name: garage Common Name: garage

Address: 400 1st Street No.

Architect: unknown

Date: 1987

The garage building is a one-stery rectangular frame structure providing space for 22 vehicles. The end walls are faced with brick. It is a noncontributing building.

56. Historic Name: Champion Building Common Name: Creamette Company Address: 420 1st Street North

Architect: Long & Kees

Date: 1896

The design of the Champion Building was influenced by the work of H.H. Richardson. Elements of the Richardsonian style can be found in the low Syrian entrance arch as well as the arrangement of windows in vertical bands that span more than one floor. The principal facade is divided horizontally into two major parts by a stone string course running between the first and second floors. Below this line the composition is dominated by the entrance arch and above by the groups of windows. A stone string course also separates the basement and the first floor. Below this course the walls are battered to visually tie the building to the ground. The cornice is made of gently corbelled brick, capped by a stone coping and decorated by carved stone ornaments at each corner.

This warehouse was erected by two Minneapolis financiers in 1896 and leased to the Warder, Bushnell and Glessner Company of Springfield, Ohio, which produced the Champion line of binders, mowers and reapers. The building remained a farm implement warehouse until 1916 when it was purchased by Mother's Macaroni Company (later the Creamette Company) and adapted to pasta manufacturing.

Date: 1892

### **National Register of Historic Places** Continuation Sheet

Minneapolis Warehouse Historic District, Hennepin County, MN

Section number \_\_7 Page \_\_24

Historic Name: The Creamette Company Common Name: The Creamette Company

Address: 428 1st Street North

Architect: Shifflet. Backstrom & Carter Date: 1950

The Creamette Company Building is a three-story rectangular brick building constructed in 1950. It does not date within the district's period of significance and is considered noncontributing.

Historic Name: Security Warehouse

Common Name: Dasco Inc.

Address: 602 1st Street North

Architect: unknown Date: 1936

The Security Warehouse is a one-story concrete block building with the ple facade s...
of significance and ...

Historic Name: S.G. Cook Company

The Magnum Company

1st Street North principle facade sheathed in brick. It does not date within the district's sidered noncontributing. period of significance and is con

59.

The S.G. Cooke warehouse is a six-story blick building with the original facade intact but obscured by a metal screen. A modern one-story concrete brick addition was constructed on the eastern facade. This is a

noncontributing building.

60. Historic Name: S.G. Cooke Company Common Name: 616 1st Street North

Address: 616 1st Street North

Architect: F.A. Clark Date: 1892

Only the exterior walls of this five-story brick warehouse remain after a fire gutted the interior. The surviving facade features simple Richardsonian Romanesque detailing such as rounded arches set on pilasters which organize the window openings into vertical elements. A simple corbelled cornice with recessed panels completes the building.

### National Register of Historic Places Continuation Sheet

Minneapolis Warehouse Historic District, Hennepin County, MN

7 Section number \_\_\_ \_ Page \_

61. Historic Name: S.G. Cooke Company Common Name: 620 1st Street North

Address: 620 1st Street North

This five-story brick warehouse is identical to its neighboring twin at 616 1st Street North.

62. Historic Name: Security Warehouse Common Name: 624 1st Street North Address: 624 1st Street North

Architect: unknown

Architect: F.A. Clark

Date: 1891

Only the infilled first story remains of this once five-story warehouse built in 1891. It is a noncontributing building.

63. Historic Name: Guthrie L Common Name: Guthrie Labor

Address: 700 1st Street North

Architect: unknown

Date: 1987

Date: 1891

The Guthrie Laboratory is a one-story od brick building divided into four bays by pilaster strips. It is noncont

64. Historic Name: The Itasca A & B Warehouse

Common Name: The Itasca

Address: 702-708 1st Street North

Architect: Long & Kees Date: 1886

The Itasca A & B Warehouse consists of two identical five-story buildings constructed with cream-colored brick. The first story of each building provides large areas for window openings and is separated from the upper stories by a stone string course. The next three stories consist of two single bays flanked by a doubled bay with Richardsonian Romanesque detailing. These three stories are incorporated within distinctive receding arches placed on corbelled pilasters. The unusual cornice features a large receding arch flanked by recessed panels and decorative brick in the parapet. The Itasca Warehouse is part of a three building complex which has been renovated into shops, offices, restaurants and condominiums.

65. Historic Name: Itasca C & D Warehouse

Common Name: The Itasca

Address: 710-722 1st Street North

Architect: Edwins & Halden

Date: 1906

This straightforward six-story red brick warehouse has no detailing or articulation. The slightly flared cornice is the only distinguishing feature.

MAR 28

## National Register of Historic Places Continuation Sheet

Minneapolis Warehouse Historic District, Hennepin County, MN

Section number \_\_\_7 Page \_\_26\_\_

66. Historic Name: Security Warehouse

Common Name: The Itasca

Address: 724 1st Street North

Architect: C.C. Yost Date: 1892

The Security Warehouse is a six-story cream-colored brick building designed in the Romanesque Revival Style. The facade is defined by four giant pilasters which begin on the ground story and extend beyond the roof line. The windows in each bay are organized by vertical reveals which are capped with round arches. A secondary corbelled cornice is placed above the fifth story and serves as a sill for groups of three round arched windows on the sixth floor. A corbelled cornice and parapet with semicircular arches completes the building.

First Street North -- South side From 1st Avenue North to 4th Avenue North

67. Historic Name: store/hotel
Common Name: 113 1st Street North

Address: 113 1st Street North

Architect: unknown Date: ca.1885

The appearance of this two-story building a result of a recent remodeling which replaced the storefront and second floor windows. The second story brick work and stone band linking the windows are nearly the only original features. The cornice has also been removed.

68. Historic Name: hotel

Common Name: Rubin Cordaro Design

Address: 115 1st Street North

Architect: Unknown Date: 1883

This three-story brick building is a well preserved example of the small hotel/store structures built in the area during the 1880s. The building is an adaption of the commercial Italianate Style with the 4 bay facade divided into panels defined by raised pilasters strips connected by belt courses at various levels. The original store front is in place complete with cast iron columns, a cast iron beam with decorative rosettes, and original transoms. The cornice is formed with corbelled dentils capped with an elaborate bracketed metal cornice complete with a large lunette. Additional ornamentation includes indentation in the spandral panels and polychromatic details in stone and brick visible behind deteriorated sections of stucco which is not original to the building. The building essentially retains total design integrity.

men 28 -

Date: 1891

Date: 1955

### National Register of Historic Places Continuation Sheet

Minneapolis Warehouse Historic District, Hennepin County, MN

Section number \_\_7 Page \_\_27\_\_

69. Historic Name: garage Common Name: Bix-II

Address: 119 1st Street North

Architect: unknown Date: 1950

This one-story concrete block building was initially constructed as a garage. The facade has been infilled and now serves as an office. It is a noncontributing building.

70. Historic Name: commercial building Common Name: 121 1st Street North Address: 121 1st Street North

Architect: J.E. Cook

This two-story brick store features a utilitarian facade with segmentally arched windows and a sig zag brick cornice. The storefront has been altered.

71. Historic Name: commercial building Common Name: The Lamprey Pass Workshop

Address: 123 1st Street North

Architect: unknown

This is a one-story concrete block building which does not date within the period of significance and is considered noncontributing.

72. Historic Name: American House Hotel/Commutator Foundry Co.

Common Name: James River Group Address: 125 1st Street North

Architect: unknown Date: 1884

The American House Hotel is a three-story rectangular brick building designed in the Queen Anne Style. The principal facade is defined by engaged pilaster strips which divide the building into three bays. Oriel windows are located in the central bay of both the second and third stories. An original cast iron beam is still in place above the first floor storefront while cast stone lintels with pressed decorations are placed above the double hung windows. The building is completed with an elaborate metal cornice with decorative rosettes. The Commutator Brass Foundry began occupying the building in 1915.

MAR & c ....

### National Register of Historic Places Continuation Sheet

Minneapolis Warehouse Historic District, Hennepin County, MN

Section number \_\_7 Page \_\_28

73. Historic Name: Britannia Hotel
Common Name: 213 1st Street North
Address: 213 1st Street North

Architect: unknown Date: ca.1885

This three-story brick hotel/saloon building includes Queen Anne features such as patterned brick panels and stylized stone mullions. Pilasters divide the facade into three bays while stone bands define the building horizontally. The storefront has been altered and the original cornice removed.

74. Historic Name: Williams Hardware Company Common Name: Fisher Paper Box Company Address: 217 1st Street North

Architect: Downs & Eads

The Williams Hardware Company warehouse is a simple two-story brick commercial building.

75. Historic Name: Fisher Paper Box Company Common Name: Fisher Paper Box Company

Address: 221 1st Street North

Architect: J.E. Nason

Date: 1905

Date: ca.1915

Date: 1909

Still occupied by its original owner, the Fisher Paper Box Company is a three-story brick building defined by four giant pilaster columns with inset stone above the 1st story. The fenestration on the second and third floors is arranged in groups of three within each bay and features stone sills and projecting segmental window hoods. The cornice is composed of recessed panels with inset stone.

76. Historic Name: Lindsay Brothers Company

Common Name: Budget Electric Inc. Address: 320 1st Street North

Architect: unknown

This one-story garage building was constructed for the Lindsay Brothers Company which was located diagonally across 1st Street North. It is a simple square building constructed with rusticated concrete block.

No. 28 10

## National Register of Historic Places Continuation Sheet

Minneapolis Warehouse Historic District, Hennepin County, MN

Section number \_\_7 Page \_\_29\_\_

Second Street North -- North side from 1st Avenue to 4th Avenue North

77. Historic Name: commercial building Common Name: Arvid Elness Architects

Address: 28 2nd Street North or (133 1st Ave. N.)

Architect: F.A. Clark Date: 1889

This narrow three-story brick store is designed in a simple commercial Queen Anne Style. Stylistic elements include stone string courses between the first and second floors with decorative dentils and carved stone ornaments placed at each end and decorative brick banding connecting the rounded windows on the third floor. A checkerboard cornice completes the building.

78. Historic Name: Minneapolis Iron Store

Common Name: Industrial Lighting Supply Inc./The Whitney Block

Address: 200 2nd Street North

Architect: William Channing Thitney Date: 1896-1897

The Minneapolis Iron Store is a fave-story rectangular red brick building designed in the Neo-Classical Metival Style by noted Minneapolis architect William Channing Whitney. The building was constructed in two nearly identical sections with the first partion at 206-210 2nd Street built in 1896 and the second section at 200-204 2nd Street completed in 1897. The first story was once dominated by large storer ont windows, some of which have now been infilled. The second floor retains its even facade of double hung windows set within bands of striated brick and is separated from the upper stories by a prominent frieze. The third through fifth stories are divided into nine bays with paired windows and are defined by pilaster columns with Doric capitals. A frieze with circular details and a cornice with checkerboard dentils completes the building.

The Minneapolis Iron Store Company was one of the nation's largest dealers in heavy hardware, wagon makers supplies, carriage and sleigh stocks, and lumberman's needs. Later it became the first firm to offer a complete line of automobile accessories to garages and dealers. In 1916 The Minneapolis Iron Store built a larger facility at 520-528 Washington Avenue North.

MAR 28 -

### National Register of Historic Places Continuation Sheet

Minneapolis Warehouse Historic District, Hennepin County, MN

Section number \_\_7 Page \_\_30

79. Historic Name: Baker Importing Company Common Name: Campbell-Logan Bindery

Address: 212 2nd Street North

Architect: William Channing Whitney Date: 1885

The Baker Importing Company building is a four-story curtain wall structure with a strong resemblance to the First Leiter Building constructed in Chicago in 1879. The building is organized by stone and brick pilasters and further divided by cast iron columns. The original facade consisted mainly of 2/2 double hung sash windows and large storefront windows on the first floor. Decorative terra cotta panels are placed between the second and third floors and once adorned the parapet.

The Baker Importing Company was considered one of the first firms west of Chicago doing an exclusive business in importing and preparing coffee for wholesale trade.

80. Historic Name: Grant Storage Battery Company

Common Name: 222 2nd Street Nort Address: 222 2nd Street North

Architect: Jas. A. Burner

Date: 1925

This straightforward two-story brick building is typical of the commercial architecture of the 1920s. The large window areas of the central bays are flanked by narrow entrance bays which are capped with decorative brick arches. The building retains its original sash.

81. Historic Name: Bridge No. 92343 Common Name: Bridge No. 92343

Address: 2nd Street North between 3rd and 4th Avenues

Architect: unknown Date: 1928

The 2nd Street North bridge spans the Burlington Northern Railroad tracks between 3rd and 4th Avenue. The bridge is a steel through girder built in 1928. It is 131 feet long and supports a roadway 40 feet wide.

MAR 28 --

### National Register of Historic Places Continuation Sheet

Minneapolis Warehouse Historic District, Hennepin County, MN

Section number \_\_\_7 Page \_\_\_31

Second Street North -- South side from 1st Avenue to 3rd Avenue North

82. Historic Name: The Sherwin Williams Company

Common Name: 119 2nd Street North Address: 119 2nd Street North Architect: Lowell A. Lamoreaux

Date: 1902

This two-story warehouse building is constructed with Roman brick with thin butter joints. Prominent features include a corbelled cornice with semi-circular reveals and segmental arches over the second story windows with radiating brick. The original cast iron columns are still in place.

83. Historic Name: Gurley Candy Factory

Common Name: Tension Envelope Corporation

Address: 129 2nd Street With Architect: Hewitt and Brown

Date: 1915

The Gurley Candy Factory is a symmetrical, four-story brick building, constructed on a stone base. Heavy corner bays flank the facades which include an arcaded first story. The only decorative features of the Commercial Style building are brick bands at the parapet and recessed brick spandral panels. Most of the original windows have been retained.

84. Historic Name: Northwestern Glass Company

Common Name: 215 2nd Street North Address: 215 2nd Street North Architect: Bertrand & Chamberlain

Date: 1918

The Northwestern Glass Company warehouse is a four bay Commercial Style brick building with Chicago windows. A segmental arch is placed over the entry which is also decorated with Craftsman details. The building is completed with a sheet metal cornice with a tile coping. This warehouse retains its original design integrity.

85. Historic Name: Northwestern Glass Company

Common Name: 219 2nd Street North Address: 219 2nd Street North Architect: Bertrand & Chamberlain

Date: 1912

This building is identical to its neighboring twin at 215 2nd Street North and was built six years earlier. The only difference in construction is the use of integral brick detailing on this building.

MAR 28 -

## National Register of Historic Places Continuation Sheet

Minneapolis Warehouse Historic District, Hennepin County, MN

Section number \_\_\_7 Page \_\_\_32\_\_

Washington Avenue North -- North side from 1st Avenue North to 9th Avenue North

86. Historic Name: Bradshaw Building

Common Name: MCBA

Address: 108 Washington Avenue North

Architect: Long & Thorshov Date: 1925

The Bradshaw Brothers factory is a four-story Commercial Style curtain wall building with decorative stone detailing. Two entrances on the 1st floor flank a large window area while the upper stories are divided into five bays by brick pilasters capped with stylized stone capitals. The spandrel panels contain stone inserts and decorative brick detailing. The parapet contains a diamond shaped inset with the name of the original owner "Bradshaw" carved in stone.

87. Historic Name: Lowry & Mor ison Block

Common name: Ace Lock & Sare/Davis Restaurant Equipment

Address: 200-204 Washington Average North

Architect: Unknown Date: 1879

The Lowry and Morrison Block is a three story brick building designed in the commercial Italianate Style. The principal acade is divided into three distinct storefronts which retain original features such as cast iron columns and a secondary cornice. The three bay second story contains groups of three tall windows set within recessed panels and capped by segmental arches with keystones. Paired windows with segmental arches are arranged on the third floor. The building retains its original bracketed cornice.

This property was purchased as a business venture by Thomas Lowry and Clinton Morrison, two prominent figures in early Minneapolis history. Lowry was to become President of the St. Paul, Minneapolis, and Sault St. Marie Railway and the developer of the street car systems in Minneapolis and St. Paul. Morrison was Vice-President of Minneapolis Harvester Works and in 1886 was named President of the Farmers and Mechanics Savings Bank. The building was constructed in 1879 and was leased to various wholesale trades dealing in products such as tobacco, mill supplies, fish, shoes and boots, and liquors. One tenant in 1879 was the North Star Boot & Shoe Company with C.B. Heffelfinger as Business Manager.

MD 20

## National Register of Historic Places Continuation Sheet

Minneapolis Warehouse Historic District, Hennepin County, MN

Section number \_\_7 Page \_\_33\_\_\_

88. Historic Name: Auto Repair Garage

Common Name: Insty Prints

Address: 208 Washington Avenue North

Architect: Earl Rosengren Date: 1912

The appearance of this former garage which includes new windows and door openings and a new brick main facade results from a 1961 remodeling. The two-story building is noncontributing.

89. Historic Name: The Pacific Block Common Name: ACME Electronics

Address: 224 Washington Avenue North

Architect: Unknown

The Pacific Block is the oldest building in the warehouse district and is the finest example of commercial Italianate architecture from this era. The facade of this hotel/store building is divided into five panels which run the full height of the building with the original storefront still intact although it is currently boarded over. The tall windows on the upper floors of this three-story brick building are rranged in groups of three within each panel and are capped by heavy segmentally arched window hoods. The ornamental cornice is decorated with brackets and paners

90. Historic Name: Andrews Building Common Name: Jackson Building

Address: 300-312 Washington Avenue North

Architect: Earnest Kennedy

Date: 1897, 1899

Date: ca.1865

The Washington Avenue facade of this five-story (dark brown) brick store and agricultural implement warehouse building retains its original storefront complete with transoms and exposed steel beams while the 3rd Avenue facade features round arched openings and a loading dock. The second and third story windows are segmentally arched with a darker brick which also forms quoining at the corners. The fourth story windows are round arched with elaborate brickwork forming a series of Gothic arches which rest on brick capitals. Above this are a series of inset crosses and a cornice of corbelled blind arches and brick molding. A fifth story was added in 1899 but the design is noticeably inferior to the careful composition of the original building.

MAN 28 ...

Date: 1902

# National Register of Historic Places Continuation Sheet

Minneapolis Warehouse Historic District, Hennepin County, MN

Section number \_\_\_7 Page \_\_\_34

91. Historic Name: Bridge No. (727) 6992 Common Name: Bridge No. (729) 6992

Address: Washington Avenue North between 3rd and 4th Avenues
Architect: unknown Date: 1891

The Washington Avenue Truss Bridge spans the Burlington Northern railroad tracks between 3rd and 4th Avenues North. The bridge is a steel, riveted, Pratt through truss bridge built in 1891. It is 109 feet long and supports a concrete roadway 33 feet wide.

92. Historic Name: W.J. Dean Company

Common Name: Security Warehouse Company Address: 410 Washington Avenue North Architect: Bertrand and Chamberlain

William J. Dean commenced the jobbing of agricultural implements in Minneapolis in 1877, a pioneer in a line which became one of the most important branches of local wholesals trade. In 1902 Dean & Company erected this seven-story brick warehouse designed in the Neo-Classical Revival Style. The facades are defined by monumental Doric pilasters which divide the building into regular bays. The lower story opens directly to the adjacent railroad tracks and consists of an arcade defined by pilasters with semicircular arches with keystones. On the second floor, window openings with segmental arches are arranged as single elements while the windows in the upper bays are grouped in pairs. Decorative brick diamonds on the facade represent the logo of Dean & Company. An original sign advertising the Rock Island Plow is still visible on the rear facade. Although the cornice has been removed on Washington Avenue and a loading dock added to the rear in 1942, the building has retained its design integrity.

93. Historic Name: Kildall Fish Company
Common Name: Minneapolis Pioneer Paper Box Company

Address: 428 Washington Avenue North

Architect: Christopher A. Boehme Date: 1914

This rectangular brick building features a symmetrical facade which emphasizes the two entries with simplified classical detailing. Windows are placed within recessed panels which span both floors and which contain subtle brick detailing. The sloping site does not disturb the even facade since the height of the entrances has been adjusted accordingly. Although the windows have been modified and a third story added in 1965, the original roofline is still marked by the original metal cornice.

MAR 28

### National Register of Historic Places Continuation Sheet

Minneapolis Warehouse Historic District, Hennepin County, MN

Section number \_\_\_7 Page \_\_\_35

94. Historic Name: Lindsay Brothers Warehouse Common Name: 508 Washington Avenue North Address: 508 Washington Avenue North

Architect: E.L. Haley Date: 1916

This symmetrical two-story brick warehouse is divided into three bays with brick banding and corbelling forming the only decorative elements. The entire first story storefront has been infilled.

95. Historic Name: Minneapolis Iron Store

Common Name: Rohde Royce

Address: 520 Washington Avenue North Architect: Long, Lamoreaux & Long

Date: 1916

This three-story rectangular building is divided into regular bays by tall pilaster columns. The original industrial windows have been retained in the upper stories while the large denings on the first story have been infilled with brick. The building bas been stuccoed.

96. Historic Name: Minneapolis Iron Store

Common Name: Duffey Paper

Address: 528 Washington Avenue North

Architect: Long, Lamoreaux & Long

This six-story warehouse building is defined by pilaster columns and features a central classical entry. The large window openings have been infilled with brick and glass block with small windows installed. The exterior has been covered with stucco. Before constructing this building, the Minneapolis Iron Store was located at 200 2nd Street North.

MAR 28 -

Date: 1901

# National Register of Historic Places Continuation Sheet

Minneapolis Warehouse Historic District, Hennepin County, MN

Section number \_\_7 Page \_\_36

97. Historic Name: Brin Glass Company Common Name: Brin Glass Company Address: 600 Washington Avenue North

Architect: C.E. Bell Date: 1919

The Brin Glass Company building is a symmetrical brick and limestone structure with classical proportions. Limestone belt courses divide the ground and first stories and also separate the second floor and the parapet. Slightly raised brick piers emphasize the verticality of the building. The parapet is capped with limestone and features a triangular pediment on the principal facade. Although the building alludes to the coming Art Deco Style of the 1920s, the major stylistic characteristics are Medieval. These include the contrasting red brick and white limestone, window surrounds with upturned lips and a brick herringbone pattern in the spandrel panels. The name of the building is carved in stone above the entrance. This design represents a departure from C.E. Bell's usual classical compositions.

Brin Glass Company was founded in 1911 by Arthur Brin and was located at 610 North 1st Street. Land was purchased at 600 Washington Avenue North in 1916 and after their new building was completed in 1920, the business continued there until 1982. Although the company was sold in 1978, the Brin family still retains ownership of the building.

98. Historic Name: Geiser Manufacturing Company

Common Name: Britco Inc.

Address: 606 Washington Avenue North Architect: Geiser Manufacturing Company

The Geiser Manufacturing Company building is a four-story brick warehouse designed in the Renaissance Revival Style. The principal facade is balanced and symmetrical and is enframed by 2 pilasters as well as corbelled detailing above the 4th floor. The major design feature is a series of dominant segmental arches over all windows and openings. A bracketed cornice completes the building. The design achieves a monumental feel with windows which decrease in size from the first to the top floors.

WR 28

# National Register of Historic Places Continuation Sheet

Minneapolis Warehouse Historic District, Hennepin County, MN

Section number \_\_\_7 Page \_\_\_37

99. Historic Name: International Harvester Company of America

Common Name: A.I. Halper Box Company Address: 618 Washington Avenue North

Architect: M.D. Price Date: 1916

The International Harvester building is a five-story brick structure retaining nearly complete design integrity. The ground floor consists of a classical entry and is constructed with striated brick while the upper floors are divided into five bays by classical pilasters with Craftsman detailing. The building is capped with a stone coping. The original name of the building is still in place as are nearly all of the original windows.

The International Company was formed in 1902 through the merger of the McCormick, Deering, Plano, Milwaukee and Warder, Bushell and Glessner Companies. It remained the largest producer of harvesting machines in the United States until the 1920. In 1902 the Company controlled 90.9 percent of the sale of grain binders and 81.7 percent of the sales for mowers nationwide while in 1911 these figures were 87.2 percent and 74.6 percent respectively. Although International Harvester dominated a major portion of the market, they were also regarded as a pioneer in new product development. One such example was the development of a "practical tractor" as well as other labor saving devices. Their building at 618 Washington Arenue served as the warehouse and offices for their collections department from 1976 to 1924.

100. Historic Name: Northern Bag Company Common Name: 700 Washington Avenue North Address: 700 Washington Avenue North

Architect: Hewitt & Brown Date: 1920

This large, six-story, brick factory and warehouse building combines elements of the English Medieval Revival Style, such as its tower, with Commercial Style elements such as curtain wall construction and large industrial windows. Built at the cost of \$515,000, the visual character of the building is established by the 163-foot stepped tower which dominates and divides the facade. The front elevation is expressed by eleven 20-foot window bays which are flanked at each end by 20-foot bays recalling the building's tower. The facade is further defined by engaged pilasters with a buttress-like appearance. The Medieval character of the building is also noted in the polychromatic details in brick and stone and the large two-story arched openings on the ground level, one of which contains a lantern.

WR 28

# National Register of Historic Places Continuation Sheet

Minneapolis Warehouse Historic District, Hennepin County, MN

Section number \_\_\_7 Page \_\_\_38

George H. Christian, a pioneer miller and philanthropist and founder of the company, came to Minneapolis in 1867 and became identified with Cadwallader C. Washburn, Governor of Wisconsin, in the establishment of the Minneapolis flour mills. In 1871 he introduced the French purifier system into the Washburn mills and shortly afterward the Swiss system of chilled iron rollers. The Northern Bag Company manufactured burlap, jute and cotton bags and is representative of the support industries of the flour industry.

101. Historic Name: Great Northern Warehouse Company

Common Name: Printers Service Inc. Address: 716 Washington Avenue North

Architect: C.A.P. Turner Date: 1919-1921

This six-story utilitarian building is divided into seven bays by brick pilaster strips. The windows in the outer bays as well as the top story are of a typical rectangular size while the remaining windows are a large, square industrial type which fill the erripe bay. The building is without ornament except for a dentil course above the sixth story windows and a simple brick cornice. Alterations have been made or the first floor storefront.

This innovative reinforced concrete building was designed by C.A.P.
Turner, a local engineer, apparently working concurrently with Robert
Maillart, who revolutionized the use of reinforced concrete. The building's
flat slab system, with no dropped beams, is supported by octagonal concrete
columns to support massive loads.

102. Historic Name: Great Northern Warehouse Company Common Name: National Warehouse Inc./Kolorpress Inc.

Address: 730-750 Washington Avenue North

Architect: unknown Date: 1920-1922

This straightforward six-story industrial building appears to have been constructed in conjunction with its neighbor at 716 Washington Avenue North, which was designed one year earlier. The massing, proportion, fenestration and structural systems are nearly identical, while a three-story section of the later building unites the composition visually. The building at 730 Washington Avenue is entirely devoid of any form of ornamentation. Numerous windows on the first and second floors have been replaced.

WH 28

# National Register of Historic Places Continuation Sheet

Minneapolis Warehouse Historic District, Hennepin County, MN

Section number \_\_\_\_7 Page \_\_\_\_39

103. Historic Name: The Deere-Webber Company Common Name: Midwest Merchandising Mart Address: 800 Washington Avenue North

Architect: Kees & Colburn Date: 1902-1910

The six-story Deere-Webber Company building is constructed with beige brick in a simplified Richardsonian Romanesque Style. The heavy exterior wall, which is battered in the first story, rises uninterruptedly to an outward curving parapet which terminates the composition. Deep window reveals emphasize the weight and solidity of the walls. The second and third story windows are unified within segmentally arched openings while the fourth through sixth story windows are organized within semicircular arched openings. The original entryway consisted of an arched opening with Sullivanesque ornamentation and two terra cotta deer heads flanking the entry. The only other ornament is a terra cotta band with scroll ends below the second and fourth story windows. Mortar joints are laid flush in a mortar slightly darker than the brick. The original entry has been replaced and numerous windows have been infilled. An adjacent nine-story addition of similar massing, proportion and fenestration was constructed in 1910. The parapet, identical to that of the six-story building, has been removed. A loading dock was constructed adjacent to this section of the building sometime after 1927.

Charles C. Webber came to Minneapolis 1961 to establish a satellite branch for the John Deere & Company, a large farm implement company based in Moline, Illinois. Webber was an equal partner in the new concern with John Deere & Company and together they founded a company which would ultimately serve 460 dealers in Iowa, Minnesota, North Dakota, South Dakota and Wisconsin. Although he was the operating head of the Minneapolis branch for more than 60 years, Webber sold his interest to John Deere & Company in 1909. Ownership of the building was eventually transferred to the Deere Foundation in 1963 when the company relocated to Bloomington, Minnesota. Since 1963 the building has been leased to the Midwest Merchandising Mart under a 50-year lease agreement. In the 1960s, Deere & Company sales reached 1 billion dollars, finally becoming the largest of the many implement companies serving the Midwest.

### National Register of Historic Places Continuation Sheet

Minneapolis Warehouse Historic District, Hennepin County, MN

Section number \_\_\_\_7 Page \_\_\_\_40

Washington Avenue North -- South side from 1st Avenue North to 9th Avenue North

104. Historic Name: Gayety Annex

Common Name: Runyon's

Address: 107 Washington Avenue North

Architect: Unknown Date: 1895

The Gayety Annex is a formal three-story Beaux Arts commercial building. Decorative quoins flank the Chicago style windows on the second and third floors with garlands and swags placed on the second story lintels. The pediment features a baroque curve with a cartouche flanked by garlands and swags. The original storefront has been replaced.

105. Historic Name: Minnesota Loan and Trust Company

Common Name: A.G. Johnson Company

Address: 109-111 Washington venue North
Architect: William Channing Whitney/Downs and Eads Date: 1892, 1922

The Minnesota Loan and Trust Company was first constructed in 1892 but the building's present appearance results from a remodeling and addition in 1922 by Downs and Eads. The facade of this partain wall building is defined by monumental pilasters as well as a patterned rick veneer and a pedimented parapet. This design is typical of the 1920s commercial Style structure with gray stone trim.

106. Historic Name: warehouse building

Common Name: Custom Picture Framing/Home Beautiful

Address: 113-115 Washington Avenue North

Architect: unknown Date: 1900

This two-story warehouse is a brick and stone building with two distinct storefronts. It features rusticated lintels above the second floor windows and transoms as well as a stylized dentilated cornice. The storefront has been altered.

WB: 28

Date: 1913

Date: 1901

### National Register of Historic Places Continuation Sheet

Minneapolis Warehouse Historic District, Hennepin County, MN

Section number \_\_7 Page \_\_41

107. Historic Name: store/factory

Common Name: Yoshikos Massage Sauna Address: 117 Washington Avenue North

Architect: Christopher A. Boehme

This simple three-story brick store and factory building has a Chicago window on the second floor and a horizontal band of windows on the third floor. The only decorative feature is a bracketed cornice. The storefront has been altered.

108. Historic Name: store/flats Common Name: Waters Bar

> Address: 119 Washington Avenue North Architect: Christopher A. Boehme

This small two-story Renaistance Revival store has a balanced facade with enframed windows on the second floor capped by flat segmented arches. Bands of molding include an egg and fart series. The parapet, which is placed above a dentilated cornice, contains recessed panels similar to a balustrade.

109. Historic Name: Carl C. Schultz Burloing Common Name: 121-123 Washington Avenue North Address: 121-123 Washington Avenue North

Architect: unknown Date: ca.1887

The Carl C. Schultz Building is a four-story commercial Queen Anne Style structure executed in red brick and white stone. Much of the storefront is intact with cast iron columns with brackets still in place and carved stone rosettes flanking the lintels above the first floor windows. The upper stories are divided into three bays and stylized columns in brick and stone are placed between the windows on the second floor. The pattern is repeated on the third floor with the addition of a segmented arch over the central bay. The fourth story windows are organized within recessed panels. Although the cornice has been removed, a series of round arched corbels are still in place. The building once contained a water-powered freight elevator.

WE 28

## National Register of Historic Places Continuation Sheet

Minneapolis Warehouse Historic District, Hennepin County, MN

Section number \_\_7 Page \_\_42

110. Historic Name: Anthony Kelly & Company

Common Name: WEWA Arts Center

Address: 125-129 Washington Avenue North

Architect: Unknown Date: 1877

The Anthony Kelly wholesale grocery warehouse is a three-story commercial Italianate building constructed with rusticated stone. The facade is divided into three bays by pilaster columns which run the full height of the building. High windows on the second floor are capped with stone arches with keystones containing carved rosettes. Windows on the third floor are capped with flat stone lintels with rosettes placed on the pilaster columns and between the windows. An elaborate bracketed cornice completes the building. An addition to the rear of the building was constructed in brick with similar rusticated pilasters in 1892.

Anthony Kelly and his brother P.H. Kelly came to Minneapolis in 1857 and opened a retail grocery in 1858. The firm turned exclusively to a wholesale operation in 1868 and is considered the second wholesale house to be established in Minneapolis. Anthony Kelly was named the one who "could most fittingly represent the wholesale interest of this city" at a banquet at the West Hotel for the Jobbers Association in Povember 1884. The firm directly imported teas from Yokohoma and Nagasaki as well as Norwegian herring and fish stock. They also manufactured their own spices and ground and roasted their own coffees.

111. Historic Name: Imported Car Service Common Name: Imported Car Service Address: 201 Washington Avenue North

Architect: unknown Date: 1961

This one-story concrete block building is non-contributing.

RATE OF STREET

# National Register of Historic Places Continuation Sheet

Minneapolis Warehouse Historic District, Hennepin County, MN

Section number \_\_\_7 Page \_\_\_43\_\_

112. Historic Name: commercial building

Common Name: Instant Prints

Address: 207-209 Washington Avenue North

Architect: unknown Date: 1925

The facade of this one-story simple Commercial Style building originally incorporated two separate stores. However, the building was completely obscured by a 1987 remodeling which replaced the storefronts and covered the brick exterior with stucco. It is noncontributing.

113. Historic Name: Miller Meat Market

Common Name: 211 Washington Avenue North Address: 211 Washington Avenue North

Architect: Unknown Date: 1882

The Miller Meat Market is a three-story commercial Queen Anne Style building constructed with red brittle and stone trim. The facade is flanked with brick piers containing inset that the stone panels at each floor level. These are connected to heavy window looks by a stone band at both the second and third floors. The cornice has four decorative stone brackets. The storefront has been altered and the original windows replaced.

114. Historic Name: Pacific Hotel

Common Name: Renovation Concepts
Address: 213 Washington Avenue North

Architect: Unknown Date: 1877

The Pacific Hotel is a three-story Italianate building constructed with cream colored brick. The second story windows are connected by round segmented brick arches with keystones while the windows on the third floor are capped with decorative stone hoods. The storefront was restored during a recent renovation and the original cornice replaced. The building is now a retail outlet for restoration materials.

MAR 28

### National Register of Historic Places Continuation Sheet

Minneapolis Warehouse Historic District, Hennepin County, MN

Section number \_\_\_\_7 Page \_\_\_\_44

115. Historic Name: commercial building

Common Name: Northwest Mfg. Supply Inc.

Address: 215 Washington Avenue North

Architect: Unknown Date: 1889

This one-story brick building has undergone numerous alterations yet a two bay division by three pilaster columns is still visible. The original facade has been infilled.

116. Historic Name: store/flats

Common Name: J.D. Hoyts

Address: 301 Washington Avenue North

Architect: unknown Date: 1951-1952

This one-story, stucco clad, building is noncontributing.

117. Historic Name: warehouse bat ding

Common Name: Boyd Hauser Cand & Tobacco Company

Address: 307 Washington Avenue North

Architect: Bertrand & Chamberlaid Date: 1903

The facade of this three-story Neo-Classical Revival warehouse building is divided into three bays by tall pilaster of thems. A formal cornice with circular medallions caps the building. The principal facade has been infilled.

118. Historic Name: Gluek Brewing Company

Common Name: Kaufman Outdoor Advertising Company

Address: 315-317 Washington Avenue North

Architect: Boehme & Cordella Date: 1907

The facade of this narrow two-story brick store is divided into three bays. Detailing includes heavy stone window surrounds, a stone sill and a broad frieze. A one-story addition was made in 1965, although it does not seriously impact the building's historic integrity.

WAR 28

# National Register of Historic Places Continuation Sheet

Minneapolis Warehouse Historic District, Hennepin County, MN

Section number \_\_\_7 Page \_\_\_45

119. Historic Name: warehouse building

Common Name: S & S Development Company Address: 419 Washington Avenue North

Architect: Bertrand & Chamberlain Date: 1913

This four-story warehouse built of glazed golden brown brick is designed in the Neo-Classical Revival Style and is divided into six bays by tall pilaster columns. Ornamentation includes raised brick rectangles in the recessed spandrel panels and a flat slab metal cornice with brackets. For the most part the original fenestration is in place, including Chicago Style windows on the second floor. The building's unusual sills are executed in metal. The remaining facades expose the building's reinforced concrete structural system. The rear of the building curves in response to the location of the railroad tracks and a portion of the building extends over a spur track to provide a covered loading platform.

The building was constructed as a speculative venture to provide needed warehouse space and has remained an investment property since that time.

120. Historic Name: store/flats

Common Name: Island Cycle Supply Corpany

Address: 425 Washington Avenue North

Architect: E.S. Stebbins

Date: 1892

This three-story brick building, which provided space for stores and flats, combines elements of the Italianate Style such as its linked hooded windows with Romanesque features such as the corbelled roofline with semicircular arches. The first story is defined by brick pilasters and iron lintels with decorative rosettes. Rusticated stone work is found in the sills, lintels, window hoods and as decorative pieces in the pilasters. A simple two-story brick addition was made to the rear in 1916.

MAR 28 ---

### National Register of Historic Places Continuation Sheet

Minneapolis Warehouse Historic District, Hennepin County, MN

Section number \_\_\_\_7 Page \_\_\_46\_\_\_

121. Historic Name: bar

Common Name: Mark & Steves Comic Strip Bar & Grill

Address: 507 Washington Avenue North

Architect: Unknown Date: ca.1889

This one-story noncontributing building was first built in 1889 but its present appearance is a result of a 1934 addition and a 1946 remodeling which removed the top story.

122. Historic Name: The Maytag Company Common Name: Gardner Hardware Company Address: 515 Washington Avenue North Architect: Christopher A. Boehme

Date: 1916

Date: 1945

The Maytag Company warehouse is a symmetrical, four-story, three bay brick and reinforced concrete structure. The building's proportions are classical with pilaster columns, formal entry with a stylized pediment and a small projecting cornice. A golden brown glazed brick achieves a polychromatic effect with geometric framentation on the pilaster columns as well as a rectangular design on the received spandral panels. The first story bays flanking the entry have been modified

The company was founded by F.L. Maytag in Tewton, Iowa in 1894. Begun as an implement manufacturer, Maytag started producing washing machines in 1910. Sales reach one million by 1920 and 35 million in 1925. This building served as the company's north west branch handling sales for seven states.

123. Historic Name: Laird Ludwig Paper Company Common Name: Blumberg Communication Address: 525 Washington Avenue North

Architect: McInercy & Kraft

This is a one-story, rectangular, noncontributing brick-faced concrete block building.

MAR 28

### National Register of Historic Places Continuation Sheet

Minneapolis Warehouse Historic District, Hennepin County, MN

Section number \_\_\_7 Page \_\_\_47

124. Historic Name: Parlin & Orendorff Plow Company

Common Name: Holden Business Forms Address: 607 Washington Avenue North Architect: Bertrand & Chamberlain

Date: 1910

The first story of this large symmetrical warehouse building consists of a cream-colored brick while the remaining six floors are of a deep wine-red. This serves to enhance a horizontal division of the facade between the first story and the next five floors while the sixth story is further separated by an ornamental band. The building is distinguished by a refined panelization of its facade with four giant raised brick panels separating the window bays on the third through fifth floors. Eight smaller panels define the sixth floor. Craftsman details consisting of geometric bands of ornamentation occur on the upper story and the cornice which terminates in a graceful curve. The large window openings on the first floor have been infilled with concrete block although two octagonal Dorie columns which once flanked the original entry are still intact. The remaining fenestration is original. This structure represents the most montage tal design of the numerous buildings by Bertrand and Chamberlain in the warehouse district.

125. Historic Name: Loose-Wiles Biscuit Company
Common Name: Litin Paper Company

Address: 701 Washington Avenue North

Architect: E.H. Hewitt

Date: 1910

This formal brick and reinforced concrete building is constructed on a limestone foundation with striated brick employed on the first story. A limestone string course separates the next five stories from the base while another horizontal band with Prairie Style ornamentation separates the top story. The facade is flanked with corner pavilions and is capped with a central tower. Ornamental colored brick in geometric patterns encloses the central five bays and decorates the spandrals. A keystone with a lions head is placed above the entry. A loading dock was added in 1945.

W: 28

### National Register of Historic Places Continuation Sheet

Minneapolis Warehouse Historic District, Hennepin County, MN

Section number \_\_\_7 Page \_\_\_48

The building was constructed by George Christian as a speculative venture and was leased by the Loose-Wiles Company until their eventual purchase of the building in 1914. The Loose-Wiles Biscuit Company, later known as the Sunshine Biscuit Company, was formed in Kansas City in 1902 with Jacob Leander Loose serving as Chairman of the Board. When the company celebrated the grand opening of its Minneapolis building in 1912, the Minneapolis Tribune reported that "the new Loose-Wiles Minneapolis bakery is considered one of the most modern and up to date in the United States. It is equipped with the latest machinery and is capable of turning out enough biscuits to supply every man, woman, and child in Minneapolis with 35 every day. The ovens are located on the highest floor, above the fly zone, and away from the dust that blows into the windows nearer the streets." The building is now occupied by the Litin Paper Company.

126. Historic Name: store/flats

Common Name: Archie's Bunke

Address: 761 Washington Avenue North

Architect: E.S. Stebbins

Date: 1890

This three-story brick building which provided space for stores and flats features a three bay facade with simple commercial Queen Anne details such as checkerboard panels placed below the corbelled cornice and flat stone detailing. Although the original storefront has been altered, the pilaster caps are still visible.

127. Historic Name: Pence Auto Company

Common Name: Beco-Helman Company/Architectural Antiques

Address: 801 Washington Avenue North

Architect: John Wunder Co. Date: 1913

The Pence Auto Company is a symmetrical three-story brick building constructed in the Neo-Classical Revival Style. Dominant pilasters define regular bays with paired windows in all but the outer bays which contain recessed panels. Although the original cornice has been removed, an ornamental Greek fret is still in place. A steel shed is located along the east facade.

MAR 29

# National Register of Historic Places Continuation Sheet

Minneapolis Warehouse Historic District, Hennepin County, MN

Section number 7 Page 49

Third Street North -- north side from Hennepin Avenue to 10th Avenue

128. Historic Name: Lyman-Eliel Drug Company Common Name: Minnesota Center for Book Arts

Address: 24 3rd Street North Architect: Warren H. Hayes

Date: 1892

The ground floor of this brick and stone building contains round arched corner windows and a round arched entrance with rusticated stone joining with quoins. The upper floors consist of Roman brick with a darker brick used in the window surrounds and stone quoining in the building corners. The attic story of this Renaissance Revival building features a series of round arched windows grouped in a horizontal band with a decorative brick frame.

Several tenants have occupied this building, the most notable of which was the Lyman-Eliel Drug Company. This firm had its beginning in 1869 under the name of Lyman and Tucker, the first wholesale drug house in the city. By 1907 the business had consolidated under the name of The Minneapolis Drug Company, making it the largest house in its line in the northwest.

129. Historic Name: warehouse building Common Name: Cold Side Building Address: 110 3rd Street North Architect: A.L. Door

Date: 1895

The storefront of this five-story brick warehouse has Neo-Classical Revival details such as Doric pilasters and also has its original case iron beams still in place. The upper story windows are decorated with stone sills and inset panels with the third and fourth story windows incorporated in single vertical bands.

130. Historic Name: warehouse building

Common Name: The Amsterdam Address: 112 3rd Street North

Architect: F.E. Davidson

Date: 1908

Constructed as a single building, this five-story brick warehouse is united to its neighbor by a common cornice and stone string courses. The windows of the second through the fourth stories of the tri-part facade are joined as vertical elements and feature recessed brick spandrals with integral brick ornament.

MAR 28

Date: 1908

Date: 1890

Date: 1907

Date: 1916

### National Register of Historic Places Continuation Sheet

Minneapolis Warehouse Historic District, Hennepin County, MN

Section number \_\_\_\_7 Page \_\_\_\_50

131. Historic Name: L.S. Gillette Company

Common Name: Savoie

Address: 114-122 3rd Street North

Architect: F.E. Davidson

The facade of this five-story warehouse is divided into horizontal and vertical bands and bays with stone string courses and brick pilaster strips. The first story features classical columns flanking the entry. The second through the fourth story windows are joined as a single vertical element within deeply recessed panels and are capped with corbels. The building is united to its neighbor at 112 3rd Street North through a common cornice and string courses.

132. Historic Name: Brown & Haywood Glass Common Name: William Stumpf Associates

> Address: 128 3rd Street North Architect: Edward S. Stebbay

This handsome five-story brick and stone warehouse has rusticated stone pilasters on the 1st story and its original cast iron beams with decorative rosettes. A polychromatic effect is achieved on the upper stories through the use of reddish-brown brick as well as yellow brick in the decorative window surrounds. The windows on the top story are arranged in groups of three set within recessed panels and are capped with receding arches set on stylized pilasters. The North 3rd Street facade features an unusual round medallion of

an American Indian's head.

133. Historic Name: Weum Company

Common Name: 200 3rd Street North Address: 200 3rd Street North

Architect: J.I. Stene

This five-story brick wholesale/factory building is designed in the Nec-Classical Revival Style with corner piers and pilaster columns which define the facade. The entrance is flanked by Doric columns with full entablature. The cornice has been removed.

134. Historic Name: commercial building

Common Name: A.M. Graphics Address: 206 3rd Street North

Architect: Unknown

This one-story brick building was constructed to house three stories although the storefront areas have been infilled. The building is capped with a low pediment.

-VA 28

# National Register of Historic Places Continuation Sheet

Minneapolis Warehouse Historic District, Hennepin County, MN

Section number \_\_\_\_7 Page \_\_\_51

135. Historic Name: warehouse building

Common Name: Union Plaza

Address: 314 3rd Street North or 333 Washington Avenue North

Architect: Unknown Date: ca.1895

This four-story, cream-colored, brick building features simple Romanesque details such as semicircular arched windows on the second story. The remaining windows are segmentally arched. A toothed cornice completes the building. This structure was sandblasted during a recent renovation.

136. Historic Name: Creamery Package Manufacturing Company

Common Name: Union Plaza

Address: 320 3rd Street North or 333 Washington Avenue North
Architect: W.H. Hayes

Date: 1895

This five-story, cream colored, brick warehouse building is characterized by Romanesque design features such as its paired semicircular arched windows on the top story. The windows on the remaining floors are segmentally arched with projecting hoods on the second and third stories. Horizontal brick bands divide the building between the first and second floors and the fourth and fifth floors. The composition is completed with a stepped and corbelled cornice with a sawtooth design. The building was sandblasted during a recent renovation.

137. Historic Name: Green & DeLaittre Company

Common: Western Container Corp.
Address: 500 3rd Street North

Architect: C.A.P. Turner Date: 1908

The Green & DeLaittre Company wholesale grocery warehouse is a simple four-story rectangular brick building with a corbelled cornice. The first story has Chicago windows while the openings in the upper stories are paired in the corner bays and organized as single units in the middle bays. The trim and sills are constructed with cast stone, possibly from C.A.P. Turner's National Stone Manufacturing Company.

ME 5 8

Date: 1910

# National Register of Historic Places Continuation Sheet

Minneapolis Warehouse Historic District, Hennepin County, MN

Section number \_\_\_\_7 Page \_\_\_52

The building's brick facade does not reveal its revolutionary structural system. This is one of the earliest extant examples in Minneapolis of a flat slab reinforced concrete design by C.A.P. Turner. Concrete columns with mushroom capitals support a slab with no dropped beams. Considering the modest size of the building, these large closely-spaced columns suggest an experimental design.

The Green & DeLaittre Company was one of the largest wholesale grocery firms in the city.

138. Historic Name: Gust Lagerquist Company

Common Name: All Fire Test Inc./Lambert Floor Covering Service

Address: 510-520 3rd Street North

Architect: unknown Date: 1903

The central portion of this to-story brick building was constructed initially with the end portions built Meparately. However, the entire composition is unified by a prominent combelled cornice and double hung windows with segmental arches. The store cont, although altered, is organized by pilasters with stone caps and still has its original I beams.

The Lagerquist Company was engaged in the manufacture of passenger, freight, and hand elevators. Many of the builtings in the warehouse district had elevator systems built by the Company. Begun in 1885 and still in operation, the firm is now located on the banks of the Mississippi River just north of the Warehouse District.

139. Historic Name: Roach Tisdale Company

Common Name: J.H. Larson Electrical Company

Address: 530 3rd Street North

Architect: unknown

This five-story rectangular brick warehouse/factory building is divided into three bays by recessed spandrals and deep window reveals. The building's original sign is still in place on an inset stone panel just below the cornice. The windows have been infilled with glass block. A one-story brick addition has been made to the 3rd Street facade.

MIR TS

# National Register of Historic Places Continuation Sheet

Minneapolis Warehouse Historic District, Hennepin County, MN

Section number \_\_\_7 Page \_\_53

140. Historic Name: Hall Hardware Company

Common Name: Duffy Paper Company Address: 618 3rd Street North Architect: Bertrand & Chamberlain

Architect: Bertrand & Chamberlain Date: 1918-1927

This large eight-story industrial style building was constructed in sections between 1918 and 1927. The facades are divided into bays by brick pilasters which extend beyond the roofline of the building. Geometric ornamentation consisting of inset stone panels in the Prairie Style is confined to the building's undulating parapet and large water tower.

141. Historic Name: Herschel Roth Manufacturing Company

Common Name: Herschel Company Address: 748 3rd Street North Architect: Walter H. Wheeler

Date: 1915

This six-story curtain wall brilding exposes its reinforced concrete structural system on all sides except the street facade which is sheathed in brick. The central entry of the three bay building is framed in stone. Most of the original industrial windows are in place.

142. Historic Name: Gurley Candy Company

Common Name: Krelitz Industries Inc.

Address: 900 3rd Street North

Architect: Tyrie & Chapman & Charles L. Pillsbury Company

Date: 1919

The Gurley Candy Company building is a four-story rectangular structure designed in a plain Commercial Style. The facade is articulated through a series of enframed brick panels. A semicircular arch above the entry is the only other decorative feature. An addition based on the original building was constructed in 1949.

### WI 75

# National Register of Historic Places Continuation Sheet

Minneapolis Warehouse Historic District, Hennepin County, MN

Section number \_\_\_\_7\_\_ Page \_\_\_\_54\_\_

143. Historic Name: LaVoris Chemical Company Common Name: Flour City Brush Company

Address: 918 3rd Street North Architect: Long & Thorsov

Date: 1922

The LaVoris Chemical Company is a three-story, "L"-shaped brick building designed in the Neo-Classical Revival Style. The building rests on a sandstone base which serves as the sill for the first story windows. This material is also utilized for the central entry portico with Doric pilasters and two stone bands separating the first and second floors. The upper stories are defined by a series of eight pilaster columns flanked by paired windows in the corner bays. An architrave is placed on the third story and the cornice consists of triglyhs and metopes.

The LaVoris Company was founded in 1902 by Charles E. Leigh and William H. Levings. Leigh, a druggist at 7th Street and Nicollet Avenue, originated the mouthwash which became the firm a principal product. From humble beginnings in one room at the Masonro Temple at 5th and Hennepin, the firm became on the largest manufacturing chemists' firms in the industry. The LaVoris Co. was acquired by the Vicks Company in 1961.

North 3rd Street -- South side from Hennepin Avenue to 7th Avenue North

144. Historic Name: warehouse building

Common Name: Lakeland Floral Address: 21 3rd Street North

Architect: unknown Date: 1885

This four-story brick and stone building is an exuberant expression of the commercial Queen Anne Style. The facade is divided into three bays by brick pilasters with numerous decorative stone insets and stylized capitals. The window openings on the second floor are grouped in threes within recessed panels and capped by eliptical arches. Elaborate terra cotta panels with foliated designs are placed between the third and fourth floors. An unusual cornice with deep corbels completes the building.

# National Register of Historic Places Continuation Sheet

8 R 28

Minneapolis Warehouse Historic District, Hennepin County, MN

Section number \_\_7 Page \_55\_\_\_

145. Historic Name: Fur-Tex Building Common Name: Coldwell Building Address: 123 3rd Street North

Architect: Long, Lamoreaux and Long Date: 1909

This eight-story deep wine-colored brick and terra cotta building is designed in the Renaissance Revival Style. The principal facades are defined by a tri-part horizontal division between the heavy masonry of the first floor, the tall middle section of the building, and the attic. The corner bays of the symmetrical building feature single window units with formalized surrounds. The remaining double hung windows are arranged in pairs. A flared cornice in terra cotta completes the building. With the exception of the first story, the original sash has been retained.

146. Historic Name: Minnesota Moline Plow Company

Common Name: Designers Guild Address: 401 3rd Street No. t Architect: J. Lewellyn

Date: 1901

The Minnesota Moline Plow Company is a six-story brick warehouse designed in the Renaissance Revival Style. Built adjacent to the railroad tracks, the lower two stories are designed with single window openings and horizontal rusticated brick. The upper stories are flanked with heavy corner bays while the paired windows of the middle bays are incorporated within single arched openings. A dominant cornice with corbels completes the building.

147. Historic Name: Security Warehouse Common Name: Jim Walters Papers Address: 505 3rd Street North

Architect: None Date: 1949

The Security Warehouse is a simple, one-story noncontributing brick building.

WR 28 -

# National Register of Historic Places Continuation Sheet

Minneapolis Warehouse Historic District, Hennepin County, MN

Section number \_\_7 Page \_\_56

148. Historic Name: Lansing Company Common Name: Key Warehouse Address: 519 3rd Street North Architect: Tyrie & Chapman

Date: 1915

The dominant design feature of the five-story Lansing Company wholesale grocery building is the banded brick coursing which defines the facade. These brick patterns occur at all levels and include double brick bands at the first story, single bands at the second and third floors and soldier courses at the third and fourth floors. The top two stories are linked by metal panels between the windows which are framed by recessed brick and are capped with segmental arches of colored brick. The original industrial steel windows are still in place. This building retains total design integrity.

149. Historic Name: Slocum Bergren Company Common Name: The Bookmen Ltc. Address: 525 3rd Street North Architect: Long, Lamoreaux & Long

Date: 1914

The Slocum Bergren Company wholesake procery building is a five-story, five bay, brick curtain wall structure. Ferestration is organized in horizontal bands. The only decorative features are brick bands which define each floor.

150. Historic Name: S.T. McKnight Company Common Name: Office Merchandisers Address: 615 3rd Street North Architect: Magney & Tusler

Date: 1925

This two-story Commercial Style warehouse features simple classical elements such as pilaster strips, a stone surround enclosing the doorway and a dentilated cornice above the entrance. Decorative features include geometric ornamentation on the cornice and recessed brick panels in the entrance bay. The building has retained its original industrial steel windows.

WAR 28

# National Register of Historic Places Continuation Sheet

Minneapolis Warehouse Historic District, Hennepin County, MN Section number \_\_\_\_7 Page \_\_\_57\_\_

151. Historic Name: Sherwin Williams Company

Common Name: 701 3rd Street North Address: 701 3rd Street North

Architect: None Date: 1913

The Sherwin Williams Company warehouse is a two-story, rectangular, brick building designed in a simple Neo-Classical Revival Style. The entry of the three bay facade contains a Tuscan portico with paired columns and a full pediment. A sculptured globe representing the Company's "Cover the Earth" logo is placed above the pediment. Decorative integral brick ornament is found on the pilaster columns.

Fourth Street North -- North side from Hennepin Avenue to 2nd Avenue North

152. Historic Name: Printers Exchange Building Common Name: L.A. Rockler Fur Company Address: 18 4th Street North

Architect: Victor DeBrauere

Date: 1915

The Printers Exchange is a sevem-story olick and reinforced concrete building with a curtain wall facade designed in commercial adaptation of the Gothic Revival Style. The principal facade is executed in terra cotta with ribbed columns with foliated pendants and capitals dividing the facade into three bays. The spandrels consist of panels with Gothic arches. An ornate cornice completes the building.

With its proximity to the entertainment district, the building was designed and constructed to store movie films in large vaults.



Date: 1887, 1912

# National Register of Historic Places Continuation Sheet

Minneapolis Warehouse Historic District, Hennepin County, MN

Section number \_\_7 Page \_\_\_58

153. Historic Name: commercial building

Common Name: American Custom Uniform Company

Address: 20 4th Street North

Architect: Long & Long Date: 1902

This three-story simple commercial brick building features window openings with stone sills and flat segmented arches and a flat projecting cornice with a dentil course.

154. Historic Name: George A. Dole Building

Common Name: Neaton Broussard and Associates/Larkspur/Geometric

Address: 118-122 4th Street North

Architect: Unknown Date: 1899

The two-story George A. Dole Building contains second story window areas framed by an arched arcade resting on brick piers. Each arch contains a keystone and an oculus window is placed above each pier. A corbelled cornice terminates in a brick parapet. Although the storefront has been altered, an original I beam is still in place.

This property was owned by Alexander M Dole, a Canadian lumber baron who began investing in Minneapolis real estate in the 1850s. The Dole family owned several properties in the warehouse district and this building was constructed by Alexander M. Dole's son, George 4 Dole.

155. Historic Name: Dole Building Common Name: The New French Cafe Address: 130 4th Street North

Architect: W. Muther/Charles A. Bergen

This two-story rectangular building of glazed white brick is largely a result of a 1912 expansion. The simple Commercial Style building features Chicago windows and a projecting cornice. The storefront has been altered.

WW 28

## National Register of Historic Places Continuation Sheet

Minneapolis Warehouse Historic District, Hennepin County, MN

Section number \_\_\_\_7 Page \_\_59

Fourth Street North -- South side from Hennepin Avenue to 3rd Avenue North

156. Historic Name: Robitshek Building Common Name: 25 4th Street North Address: 25 4th Street North

Architect: Long, Lamoreaux and Long Date: 1919

The Robitshek Building is a five-story Beaux Arts composition constructed with brick and stylized terra cotta. An egg and dart molding frames the first floor storefront while five defined columns with ornate capitals divide the upper stories into four bays. Paired windows in each bay are organized as a vertical element within a rounded arch and are further defined by recessed spandrels. The elaborate cornice consists of projecting modilions and terra cotta medallions.

157. Historic Name: Philip Resler & Son Building

Common Name: James A. Mille Corpany

Address: 27 4th Street North

Architect: J.E. Nason

Date: 1913, 1920

The Resler Building is a straightforward curtain wall structure with an identical three bay addition to the 1st Avenue facade constructed in 1920. This Commercial Style five-story brick building features Chicago windows on the first and second floors and simple brackets supporting a flat projecting cornice.

158. Historic Name: Winston, Farrington & Company

Common Name: Textile Building Address: 123 4th Street North

Architect: Long and Long Date: 1900

This impressive wholesale grocery warehouse for the Winston, Farrington, and Company is a five-story brick and terra cotta building designed in the Renaissance Revival Style. The first story of this tri-part facade contains pilasters constructed with striated brick and stylized capitals which divide the building into nine bays. The middle section features heavy corner bays containing single windows with flat segmented arches and keystones which flank the next three stories. The windows of the seven middle bays are paired and organized as vertical elements within a terra cotta molding. A secondary cornice separates the top story which is also organized with paired windows flanked by single window units. A flat projecting cornice with an ornamental Greek fret completes the building. A rear addition, identical to the design of the original buildings, was made in 1909 by Long, Lamoreaux & Long. This building retains total design integrity.

Wh 28

### National Register of Historic Places Continuation Sheet

Minneapolis Warehouse Historic District, Hennepin County, MN

Section number \_\_\_\_7\_ Page \_\_\_\_60

159. Historic Name: Minneapolis & St. Louis Railway Outbound Freight Depot Common Name: Minneapolis & St. Louis Railway Outbound Freight Depot

Address: 319 4th Street North

Architect: Unknown Date: ca.1885

Of the once numerous depots which lined the railroad tracks in the warehouse district, this building, the Chicago Great Western Freight Station and the Chicago St. Paul Minneapolis and Omaha Railway Company Depot are the sole survivors. The Mpls and St. Louis Railway Outbound Freight Depot is a long rectangular building with both one- and two-story sections. The facades are organized by pilaster strips and rusticated stone provides the principal trim for the base, sills and lintels. A simple series of corbels completes the building.

Fifth Street North -- North side from 1st Avenue to 5th Avenue North

160. Historic Name: store/office

Common Name: Rosenthal Furniture

Address: 22 5th Street North

Architect: Unknown

Date: 1908

This two-story commercial building features a seven bay facade constructed of brick. The storefront has been altered and although the second story windows have been infilled, rusticated stone sills and flat segmented arches are still in place. The building is completed with a bracketed cornice.

161. Historic Name: Streeter Building Common Name: Carlson Store Fixtures

Address: 26 5th Street North

Architect: Unknown Date: 1926

This three-story building was constructed with brick and reinforced concrete and built at a cost of \$40,000.00. The storefront has been altered and the upper stories covered with metal siding. It is noncontributing.

WK 08

### National Register of Historic Places Continuation Sheet

Minneapolis Warehouse Historic District, Hennepin County, MN Section number \_\_ 7 Page \_\_61\_\_

162. Historic Name: Wyman Partridge & Company

Common Name: Wyman Building Address: 110 5th Street North

Architect: Kees & Colburn Date: 1916

This 12-story rectangular brick building was constructed in 1916 for the Wyman Partridge & Company, a large regional manufacturer and wholesaler of dry goods, whose headquarters was located at 400 1st Avenue North. It features a prominent Renaissance-inspired facade stating, "Wyman Partridge & Co." across the top of the building. An additional first floor entrance was added in 1934.

163. Historic Name: Booth Fisheries

Common Name: Minikahda Mini Storage

Address: 300 5th Street North

Architect: Unknown

Date: 1914

This seven-story building was regigned for cold storage and retained its original use until 1987 when it was converted to storage space. The building features a symmetrical 3 part facade with Renaissance detailing. The lower section has a rusticated base with brick strations but the emphasis is placed on the tall middle section and prominent corn ce which have stylized corner pavilions and raised brick panels which divide and decorate the facade. The building has several bullseye windows.

164. Historic Name: The Minneapolis Ford Plant

Common Name: Ford Center Address: 420 5th Street North Architect: Kees & Colburn

Date: 1913

The Minneapolis Ford Plant is a large, ten-story curtain wall building constructed with reinforced concrete, red pressed brick and terra cotta, and built at a cost of \$400,000. The exterior of the building expresses the structural system with pilasters, narrow spandrels, and large industrial windows. There is minimal decorative terra cotta trim at the top of the pilasters and cornice. This building retains total design integrity.

Ford had begun manufacturing automobiles in Minneapolis in 1912 in a converted warehouse at 66 South 3rd Street. Assembly at that location was not particularly efficient and this building was constructed to provide a moving assembly line for Model T cars and trucks. Nearly 600,000 Model Ts were manufactured here between 1915 and 1923 when Ford moved to larger facilities.

Certifying official has considered the significance of this proposition of the propositio	perty in relation to other properties:	
Applicable National Register Criteria 🗓 A 🔲 B 🗓 C	□□	
Criteria Considerations (Exceptions)	□D □E □F □G	
Areas of Significance (enter categories from instructions)  ARCHITECTURE	Period of Significance 1865-1930	Significant Dates
COMMERCE	1003 1730	N/A
	Cultural Affiliation N/A	
Significant Person N/A	Architect/Builder Various	
State significance of property, and justify criteria, criteria cons	siderations, and areas and periods of sign	nificance noted share

See Continuation Sheets

MAR 28 388

TOTUTOO

NPS Form 10-800-s

OME Approval No. 1024-0018

## United States Department of the Interior National Park Service

사무 호텔

### National Register of Historic Places Continuation Sheet

Minneapolis Warehouse Historic District, Hennepin County, MN

Section number8	Page 1
-----------------	--------

The Minneapolis Warehouse Historic District is historically significant as an area of early commercial growth during the development of the City of Minneapolis and as the city's warehouse and wholesaling district which expanded during the late 19th and early 20th centuries when Minneapolis became a major distribution and jobbing center for the upper Midwest. The Minneapolis Warehouse Historic District is architecturally significant for its remarkably intact concentration of commercial buildings designed by the city's leading architects in styles which evolved from the Italianate Style of the 1860s to the curtain wall skyscrapers of the early 20th century. The district continues to play a role in the economic growth of Minneapolis with shops, restaurants, offices and residential units being developed along side longestablished commercial and industrial businesses.

The Minneapolis Warehouse Historic District developed initially as a result of its proximity to nearby St. Anthony Falls. The waterpower was first harnessed in 1823 for saw and grist mills by soldiers from the Fort Snelling garrison. By 1855, the same year the "Town of Minneapolis" was founded, sawmill production had reached 100,000 board feet a day and by 1869 12 sawmills were in operation. During the 1860s, flour mills began to replace sawmills as the principal industry using the waterfall's power. By 1880, 27 Minneapolis mills were producing over 2 million barrels of flour annually and Minneapolis became the nation's largest float center, a position it held until 1930.

The city's first commercial center was located at Bridge Square, at the intersection of Hennepin and Nicollet Avenues, just east of the proposed historic district. This adjacent section of the warehouse district became a commercial auxiliary to the downtown area, and served the needs of the growing business district. By 1860, North First Street included a bank, a hotel, several retail establishments and taverns. These buildings were generally frame structures and during the next 20 years more hotels, stores and taverns were built as well as livery stables, blacksmith shops and carriage works. Surviving structures from this early period include the Pacific Block (89) built ca.1865 at 224 Washington Avenue North, The Anthony Kelly & Company (110) wholesale grocery built in 1877 at 125-129 Washington Avenue North, and the Lowry-Morrison Block (87) built in 1879 at 200-204 Washington Avenue North.

<sup>1.</sup> Minneapolis Riverfront Development Coordination Board, St. Anthony Falls Rediscovered (Minneapolis: 1980), P.10.

WW 28

# National Register of Historic Places Continuation Sheet

Minneapolis Warehouse Historic District, Hennepin County, MN

Section number \_\_8 Page \_\_2

During this time, the area of North 1st Street beyond 3rd Avenue North, known as Upper North 1st Street, was too far from the commercial district to attract retail trade and developed into a residential district for some of Minneapolis' leading citizens. Daniel Bassett, an exchange broker, John L. Pomeroy, a lumberman and R.J. Mendenhall, a banker, all lived here until lumber interests had moved north and south along the river bank sending the residents in search of cleaner and quieter havens.

This area was critically impacted in 1867 by an event which would shape all future development in the warehouse district; the St. Paul and Pacific Railway completed a railroad bridge across the Mississippi River, linking 3rd Avenue North with the east side. This bridge, which logically crossed the river at Nicollet Island, gave Minneapolis its first direct rail communication with the outside business world and from that point on rail yards and tracks determined the location of industry in the warehouse district.

By the early 1880s, the Northern Pacific Railroad was opening up the Dakotas for settlement and:

the position of the Twin Cirles as the hub of a rapidly expanding rail network led naturally to its becoming a center for the manufacture and distribution of pricultural implements. Immigrants followed the rail lines west into the newly opened territories, creating a demand not only for a greater number of agricultural implements but also for new agricultural techniques and new products --steel plows to break the tough prairie soil, mechanized harvesting machinery, and new sources of power to operate these machines.

National manufacturers of farm machinery began to seek warehouse space in Minneapolis and available sites along 3rd and 4th Avenues North adjacent to the railroad tracks were quickly depleted. Numerous warehouses were built in this area which became known as "Implement Row". The area began at 5th Street and 3rd Avenue North and extended along 3rd Avenue to 1st Street and eventually expanded west along spur tracks to 7th Avenue. "Implement Row" was served by the Chicago St. Paul Minneapolis and Omaha Railway Company Depot (41) which was built in 1880 at 56 4th Avenue North. During this period:

<sup>3.</sup> Ibid., p. 15

<sup>4.</sup> Society for Industrial Archeology, <u>A guide to the Industrial Archieology</u> of the Twin Cities (St. Paul: Minnesota Historical Society, 1983), p. 89.

NPS Form 10-900-e

OMB Approval No. 1084-0018

### United States Department of the Interior National Park Service

OUT BE

### National Register of Historic Places Continuation Sheet

Minneapolis Warehouse Historic District, Hennepin County, MN

Section number \_\_\_8 Page \_\_3

the men who sold the new agricultural equipment were likely to be retail hardware dealers who selected machinery displayed in distributors warehouses in major urban centers. An implement dealer might travel from the Dakotas or Montana on the Northern Pacific Railroad to Minneapolis, stay overnight at Hotel Brunswick ("the best \$2.00 per day house in the city"), and in one day make his selection of a year's agricultural implements from the dozens of warehouses in the L-shaped "Implement Row".

Surviving implement warehouses from this period include the Lindsay Brothers Warehouse (1895) at 400 1st Street North (54); the Champion Building (1896) at 428 1st Street North (56); the Itasca "A" and "B" Warehouses (1886) at 702-708 1st Street North (64); and the Moline, Milburn and Stoddard Company building (1886) at 256 3rd Avenue North (33). Later implement warehouse construction included such notable buildings as the Dean & Company (1902) at 410 Washington Avenue North (92) the Minnesota Moline Plow Company (1901) at 401 3rd Street North (146); the Partin and Orendorff Plow Company (1910) at 607 Washington Avenue North (124), and the Deere-Webber Co. (1902) at 800 Washington Avenue North (103). The lost prominent implement companies which maintained facilities in the warehouse Altrict include the Lindsay Brothers Company which became the largest independent farm implement wholesaler in the United States, the International Harvester company of America who remained the largest producer of harvesting machines in the Wited States until the 1920s and the Deer Webber Company, a branch of the John Deere Company, which ultimately became the largest of the many implement companies serving the Midwest. The Twin Cities dominated the agricultural implement industry and:

served as the distributing center for agricultural implements and other manufactured products sold as far west as Montana, Idaho, and western Canada. By 1907 500,000 carloads a year were being shipped from the Twin Cities, 300,000 of which was classified as jobbing (distributing or wholesaling) business. By 1908 Minneapolis could boast that it was the largest distributing point in the world for agricultural implements. By 1915 the manufacture and distribution of farm equipment had succeeded the flour and grain trade as the biggest business in Minneapolis in dollar volume.

<sup>5.</sup> Ibid., p. 89

<sup>6.</sup> Ibid., p. 90.

NPS Form 10-900-e

CMB Approval No. 1024-0018

### United States Department of the Interior National Park Service

### National Register of Historic Places Continuation Sheet

Minneapolis Warehouse Historic District, Hennepin County, MN

Section number \_\_\_8 Page \_\_\_4

The 1880s had also changed the complexion of the oldest section of the warehouse district which served the commercial needs of the downtown business community. Most of the earlier frame structures were replaced by brick buildings, typically 3 stories tall, although they continued to be used as stores, livery stables, blacksmith shops, hotels and taverns. However, as the Minneapolis business district moved further east, this area lost its commercial prominence and began to serve the workingmen of the warehouse district rather than the travelers and businessmen of previous years and by the turn of the century the area was becoming increasingly industrialized. Hotels dominate the surviving buildings of the 1880s in this area and include the Market Hotel (1888, No.46), the Foster House (1882, No.47), the Chicago House (1884, No.48), the American House (1884, No.72), the Hennepin Hotel (1888, No.51), and the Britannia Hotel (ca.1885, No.73), all located on 1st Street North.

By this time it was clear that conditions had been developing for Minneapolis to become a major who sale center. "It was inevitable that the receiving market for grain and other farm products of the northwest should become in time the principal distributing market for the goods for which these products were to be exchanged. As the greatest grain market of the west Minneapolis was bound to become a jobbing city as well." The first wholesaling in Minneapolis was actually a result of the panic of 1857 which forced eastern markets to tighten credit with resote areas of the northwest. But some Minneapolis retailers managed to carry a large stock of goods and they extended credit to country storekeepers when their wholesaling sources had been eliminated. As a result, a number of general merchants began doing both a wholesale and retail business, but it was not until after the war that any exclusive jobbing business was found in Minneapolis. George L. Dale, President of the Jobbers' Association stated at a banquet held at the West Hotel in 1885 that:

A stranger visiting this city is so overwhelmed with the magnitude of the vast manufacturing interests of lumber, flour, etc., and the immense wheat traffic which has made this the largest wheat

<sup>7.</sup> Minneapolis Riverfront Development Coordination Board, St. Anthony Falls Rediscovered, p. 16.

<sup>8.</sup> Horace B. Hudson, <u>A Half Century of Minneapolis</u> (Minneapolis: The Hudson publishing Co., 1908), p. 426.

# National Register of Historic Places Continuation Sheet

Minneapolis Warehouse Historic District, Hennepin County, MN

Section number \_\_8 Page \_\_5

market in the country outside of New York, that other large interests are dwarfed and lost sight of for the moment. Very few people are aware of the extent of the growth of the jobbing trade of Minneapolis; and its progress has been so quiet and unostentatious, that we who are engaged in it have not realized its magnitude. In 1868 there was but one wholesale house in the city, when the grocery house of Anthony Kelly & Co. established an exclusive jobbing business. In 1870 there were but three wholesale houses, with a business amounting to but \$1,000,000. In 1876 it had reached upwards of \$5,000,000 but there were then many important branches of trade entirely unrepresented.... In 1878 the sales had risen to \$10,486,000.

Wholesalers were naturally attracted to the area northwest of the business district where land values were relatively low and railroad lines nearby. Many wholesalers began nodest business in the area of Washington Avenue North with the leading live in 1878 consisting of (1) groceries, fruit and cigars, (2) dry goods, notions and clothing and (3) produce and commission. Many of these small businesses merged and expanded and would move several times within the warehouse district in order to acquire larger facilities. Such was the case with the North Star Boot and Shoe Conpany, the George Newell Company and the Wyman, Particle & Company, each of whom had been located on Washington Avenue North only to ultimately move to massive warehouse buildings along 1st Avenue North. This rapid growth is reflected in the wholesale statistics when in "1880 the wholesale trade was estimated at about \$24,000,000; in 1890, at \$135,000,000; in 1900, about \$200,000,000; and in 1907 about \$280,000,000." The leading wholesale lines at the time were groceries, fruits and produce, agricultural implements, machinery, hardware and dry goods. In addition to the substantial business involving agricultural implements, by 1916 Minneapolis claimed to be one of the 2 or 3 largest fruit distributing centers in the country.

Wholesale trade had developed in the 1860s in St. Paul, a full decade earlier than in Minneapolis and even in 1880 jobbing in St. Paul far outstripped Minneapolis. Yet, as Minneapolis became the chief market for the grain of the northwest, by 1890 St. Paul was overtaken in the amount of business done. During this period the wholesale trade of St. Paul had doubled while that of Minneapolis increased over 4 times. Minneapolis would ultimately hold a considerable lead and claimed the distinction of a billion dollar market since 1919. Together the Twin Cities:

<sup>9.</sup> Minneapolis Business Souvenir (Minneapolis: Bachellor and Furbush, Steam Printers, 1885), p.2.

<sup>10.</sup> Hudson, A Half Century of Minneapolis, p. 434.

WE 25

### National Register of Historic Places Continuation Sheet

Minneapolis Warehouse Historic District, Hennepin County, MN

Section number \_\_8 Page \_\_6

have long been an important wholesale center serving the centralnorthwestern states. Before 1870 the jobbing industry had not
been large in either city. The population of Minnesota was less
than half a million, and that of the Dakotas and Montana, was very
small. Manufactured products had been supplied largely by Chicago
and St. Louis wholesalers. After 1870 the population and commerce
expanded rapidly in the Northwest. The trade of St. Louis
wholesalers in the area declined with the completion of the first
railroad from the East to the Mississippi. This event had
established Chicago as the principal source of manufactured goods
in the area, but by the turn of the century the position of Twin
City wholesalers had become firmly established. ....Since 1900
the Twin Cities have been the center of wholesale distribution for
the area comprised of Minnesota, North and South Dakota, a large
part of eastern Montana, northern Iowa, and western Wisconsin.

The warehouse district continued to grow and eventually expanded north of Hennepin Avenue from the river to 6th Street and along Washington Avenue and the adjacent side streets with rows of massive warehouses constructed after the turn of the century. By 1920 there were approximately 300 warehouse businesses in Minneapolis.

The physical and architectural character of the warehouse district, complete with steel truss bridges and cobblestone streets, has remained remarkably unchanged since the early 20th century. Many of the buildings were designed by the city's most talented and successful architects whose work is often scarcely represented in other parts of the city. Every major architectural style was employed from the Italianate, Queen Anne and Richardsonian Romanesque to numerous classically inspired revivals and the curtain wall Commercial Styles. Structurally, the heavy timbered mill and semi-mill construction eventually gave way to structural steel and innovative designs in reinforced concrete. For these reasons the Minneapolis Warehouse Historic District is a showcase of commercial architecture in the Midwest. The following are among the notable architects who designed buildings in the warehouse district.

<sup>11.</sup> Roland S. Vaile and Alvin L. Nordstrom, <u>Public Merchandise Warehousing in the Twin Cities</u> (Minneapolis: University of Minnesota Press, 1932), p. 13-14.

## National Register of Historic Places Continuation Sheet

Minneapolis Warehouse Historic District, Hennepin County, MN

Section	number .	- 8	_ Page .	7	L
---------	----------	-----	----------	---	---

Charles E. Bell (1858-1932) was educated in Philadelphia and worked as a carpenter for 7 years before moving to the Midwest where he practiced with a succession of partners. Together with John H. Kent, Bell designed the Montana State Capitol; he was also responsible for the South Dakota Capitol as well as numerous county courthouses in Minnesota, South Dakota, Iowa and Wisconsin. His buildings are usually designed in the Beaux Arts or Renaissance Revival Styles. Bell designed the Brin Glass Company building in the Warehouse District in 1919, his last known work.

George Emile Bertrand (1859-1931) and Arthur Bishop Chamberlin (1865-1933) formed a successful partnership in 1897 which resulted in numerous classically-inspired residential and commercial buildings. Bertrand studied architecture in Boston and Minneapolis and wrote various articles on classical architecture which were published in <a href="The Western Architect">The Western Architect</a>. Chamberlin was born in Ohio and moved to Minneapolis where he received his architectural education. Their Minneapolis designs include The Northwestern Knitting Company (1906), the Minneapolis Architectural education (1906), the Minneapolis (1912/1918) and the Physicians and Surgeons Building (1910/1915). Bertrand and Chamberlin designed 9 buildings in the Warehouse District including the Dean & Company warehouse (1902), the Northwestern Glass Company buildings (1912/1918) and the Parlin and Orendorff Plow Company (1910).

Christopher Adam Boehme (1865-1916) was educated at the University of Minnesota and worked with Warren B. Dunnell for 14 years before forming a partnership with Victor Cordella (1872-1937) which lasted from 1903-11. Cordella was born in Poland and studied at the Royal Academy of Art in Krakow before coming to the United States in 1890 where he worked with Cass Gilbert. Boehme and Cordella's most famous design was the Svan Turnblad residence (now The American Swedish Institute, 1903). The firm designed three buildings in the Warehouse District including the P.F. Laum & Sons building (1903). Boehme individually designed six additional buildings which included several for the Gluek Brewing Company as well as the Maytag Company Building (1916).

WR 28 \_

## National Register of Historic Places Continuation Sheet

Minneapolis Warehouse Historic District, Hennepin County, MN

Section number \_\_\_8 Page \_\_8

Cass Gilbert (1859-1934) was educated at the Massachusetts Institute of Technology and worked for the prestigious New York firm of McKim, Mead and White before returning to St. Paul in 1883. He practiced architecture in St. Paul with another M.I.T. student, James Knox Taylor, until 1891 and maintained a St. Paul office until 1910 when he moved his entire practice to New York City. He is Minnesota's best known architect and one of his most widely acclaimed designs was the Minnesota State Capitol (1895-1905). Gilbert extensively remodeled the Realty Company Warehouse in the Warehouse District in 1902 and 1906.

Warren H. Hayes (1849-1899) graduated from Cornell University in 1871 and practiced architecture in New York for ten years before moving to Minneapolis in 1881. He had specialized in church design on the east coast and designed the First Congregation Church (1886) and the Wesley United Methodist Church (1890) in Minneapolis. His buildings in the Warehouse District include the Lyman-Eliel brug Company (1892) and the Creamery Package Manufacturing Company (1895).

Edwin Hawley Hewitt (1874-1939) and Edwin H. Brown (1875-1930) formed a highly successful partnership which was obsanized in 1911 and lasted until Brown's death in 1930. Edwin Hewitt was educated at the University of Minnesota, the Massachusetts Institute of Technology and the L'Ecole des Beaux Arts. Brown studied at Harvard and the Worceste Polytechnic Institute. Together they designed various buildings in Minneapolis including the Hennepin Avenue Methodist Church (1914), St. Mark's Episcopal Church (1908-11), the Northwestern Bell Telephone Company (1934) and the Metropolitan National Bank building (1906). Hewitt and Brown designed 3 buildings in the warehouse district, the Gurley Candy Company factory (1915), the Northern Bag Company (1920), and the Loose Wiles Biscuit Company (1910).

Harry Wild Jones (1859-1935) was born in Michigan and received his architectural education at Brown University and M.I.T. In 1883 he worked as a draftsman for Henry Hobson Richardson before coming to Minneapolis. Jones was employed by William Channing Whitney and James C. Plant for two years before he opened his own office in 1885. He also served as a Professor at the University of Minnesota and as President of the Minnesota Chapter of the AIA. His Minneapolis designs include the Lakewood Cemetery Chapel (1908), the Minnetonka Yacht Club (razed) and West High School (razed). He also designed churches in China, India and Burma. Jones designed two of the best known buildings in the Warehouse District, the Lindsay Brothers Warehouse (1895) and the Butler Brothers Building (1905).

# National Register of Historic Places Continuation Sheet

Minneapolis Warehouse Historic District, Hennepin County, MN

Section number 8 Page 9

Frederick G. Kees (1852-1927) and Serenus Milo Colburn (1871-1927) formed a highly successful partnership (1900-1921) responsible for some of the best known commercial buildings in Minneapolis. Kees was born in Baltimore and served an apprenticeship in the offices of E.C. Lind from 1865-1878 before moving to Minneapolis. He worked briefly for LeRoy Buffington and eventually formed the well known partnership of Long and Kees (1884-1898), for which Kees was the principal designer. He also pursued various business interests and was President of the Western Architectural Publishing Co. and Auto Gas Regulating Co. Serenus Colburn came to Minneapolis from Connecticut at the age of 25 and was employed as an apprentice to James C. Plant from 1886-1891. He eventually became William Channing Whitney's head draftsman in the 1890s. Together Kees and Colburn designed such well known buildings in Minneapolis as the Advance Thresher Building (1900), the Emerson Newton Plow Co. (1904) and the Pittsburgh Plate Glass Company (1910), considered to be the best commercial/industrial building designed in the city. They designed four buildings in the Warehouse District, the Deere Webber Company (1902), the Stearn Building (1904), the Minhe lis Ford Plant (1913) and the Wyman Partridge and Company (1916).

The firm of Long and Kees and their successors dominate the warehouse district with a total of 18 buildings. Tranklin Bidwell Long (1842-1912), considered the city's first example of a buildessman architect, was born in New York and later moved to Chicago in 1859 when he worked for several firms before coming to Minneapolis in 1868. He worked independently and with a number of partners before forming a partnership when Frederick Kees in 1883. Their impressive Minneapolis designs, usually in the Richardsonian Romanesque Revival Style, include the Lumber Exchange Building (1885), the Masonic Temple (1885), the Minneapolis Public Library (1886, razed), the Minneapolis City Hall and Hennepin County Courthouse (1888) and the Flour Exchange Building (1892). The partnership dissolved in 1898. Franklin Long's son Louis L. Long (1870-1925) had joined the firm and the partnership was then known as Long and Long until 1909 when Lowell A. Lamoreaux (1861-1922), a long time associate, was made a full partner. The firm remained Long, Lamoreaux and

## National Register of Historic Places Continuation Sheet

Minneapolis Warehouse Historic District, Hennepin County, MN

Section number \_\_\_8 Page \_\_\_10\_\_

Long until 1920 when Olaf Thorshov (1882-1928) became a partner and it became Long, Lamoreaux and Thorshov. The partnership then became Long and Thorshov from 1922 to 1950. The firm holds the distinction of being the second oldest architectural firm in duration in the State of Minnesota. The varied designs by this firm in the warehouse district include such notable buildings as the Champion Building (1896), the Kingman Building (1886), the Wyman, Partridge and Company (1896), the Furtex Building (1909), the Winston, Farrington and Company (1900), the Robitshek Building (1919), the Bradshaw Brothers Building (1925) and the LaVoris Chemical Company (1922).

Gottlieb Magney (1884-19--?) and Wilbur H. Tusler (1891-1985) formed a partnership in 1917 which produced one of Minneapolis' most famous buildings, the Foshay Tower (1929) which was the City's tallest building until 1972. They also designed the Minneapolis Post Office (1931-33) and several Minneapolis hospitals. They designed the S.T. McKnight Co. building in 1925 in the warehouse district.

Charles S. Sedgwick (1856-1922) has born in New York and worked for Issac G. Perry in Binghamton for 12 years as an apprentice, foreman, and draftsman. He moved to Minneapolis in 1624 where he began a large practice which consisted mainly of residential work. In 1900 he published a number of plan books with Glenn L. Saxton for small homes, churches and store buildings. His Minneapolis designs include the George Baird house (ca.1885), the Andrew Presbyterian Church (1890), the McKnight Newell house (1888), and the Westminister Presbyterian Church (1896-98). Sedgwick design the Commercial Building (1902) in the warehouse district.

Edward S. Stebbins (1854-1934) studied at M.I.T. and worked for McKim, Mead and White before coming to Minneapolis in 1877. He was the first product of a collegiate architectural education to practice in Minneapolis and was best known as a designer of schools, churches and public buildings. Stebbins was the official architect for the Board of Education. His designs in the warehouse district include two stores on Washington Avenue (1890 and 1892) and a warehouse at 128 North 3rd Street (1890).

WR 28 .

## National Register of Historic Places Continuation Sheet

Minneapolis Warehouse Historic District, Hennepin County, MN

Section number8	Page
-----------------	------

Carl F. Struck (1842-1912) was born in Norway and educated in Oslo and Copenhagen before emigrating to the United States in 1865. He supervised the construction of various buildings in Brooklyn, Cleveland and Chicago and ultimately settled in Minneapolis in 1881. The majority of his important commissions were for Scandinavian fraternal buildings and churches. His Minneapolis designs include Dania Hall (1886) and the Pracna Building (1890). Struck designed the Chicago House (1884) in the warehouse district.

Claude Allen Porter Turner (1869-1955) graduated from Lehigh University in Bethlehem, Pennsylvania in 1890 with an engineering degree. He worked for a number of bridge construction companies as a civil and structural engineer before coming to Minneapolis in 1897. He was employed by the American Bridge Company for a period of time but began his own business in 1901 as a designer, engineer and contractor for concrete work. He eventually opened offices in New York, Chicago and Winnipeg. Turner was a forerunner in the development of reinforced concrete and eventually patented over 30 processes for various forms of reinforcement and types of contents for reinforced concrete construction. In 1898 he used the sigh system supported by girders spanning columns but by 1903 concluded he could delete the beam and thus may have invented the concept of the first flat station mushroom columns. By 1913 the process was used in over 1,000 buildings throughout the world. The process reduced unuseable space as well as construction time and materials. Turner initiated one of the most efficient forms of construction in reinforced concrete and won enduring acclaim from the engineering community. C.A.P. Turner's four buildings in the warehouse district include the Wisconsin Central Freight Station (1907), the Green and DeLaittre Company (1908), the Produce Exchange Building (1912), and the Great Northern Warehouse (1919-21).

William Channing Whitney (1851-1945) graduated from Massachusetts State College in 1872 and moved to Minneapolis three years later in 1875. He is best known for palatial residential works in reserved classical styles. His designs in the warehouse district include the Baker Importing Co. (1884), the Minneapolis Iron Store (1896-97) and a warehouse building at 322 1st Avenue North (1903).

NPS Form 10-800-4

OMB Approved No. 1094-0018

#### United States Department of the Interior National Park Service

MAR 28

# National Register of Historic Places Continuation Sheet

Minneapolis Warehouse Historic District, Hennepin County, MN

Section number \_\_\_8 Page \_\_\_12\_\_

The 1920s brought a long period of decline to the warehouse district as a result of changes in wholesaling and transportation and general economic conditions. By 1932 it was noted that:

during the past ten years important changes have occurred in wholesale distribution in the Twin Cities. There has been, for example, a gradual but steady decrease in the number of large wholesale firms in the grocery, dry-goods, drug and hardware fields as a direct result of near failure or consolidation of individual concerns. In the grocery field the tendency has been toward smaller trade areas. The main causes of these changes have been the growing importance of chain stores, the increasing sales of mail-order houses, the tendency of large manufacturers to establish their own branches, the increasing cost of transportation, and the development of the motor truck with the attendant decentralization of wholesaling.

Once the railroad began to lose importance many wholesalers found it more profitable to build simple one stary varehouses in suburban areas rather than maintain multi-story structures in the City where they had been previously located close to rail transportation. Wholesaling had also been affected in the early 1920s when preferential freight rates on finished flour were eliminated by the Interstate Commerce Commission. As a result, it became less expensive to ship wheat by water to Buffalo, New York rather than finish it in Minneapolis before shipment. Changes in the farm machinery industry and the eventual collapse of American agriculture in the 1920s and 1930s were also important factors in the decline of the implement business. "In 1900 there were 25 machinery companies headquartered in the district, by 1930 only five remained.." The Great Depression brought further decline to the Warehouse district as well.

During this period of economic stagnation many buildings fell vacant and into disrepair while other property owners retained their businesses but neglected to maintain their buildings. For these reasons and because the warehouse district remained some distance from the centers of development in the city, a remarkable number of buildings have been preserved intact. The first project to focus attention on the revitilization potential of the warehouse district was the 1973 renovation of the Butler Brothers Building into shops, restaurants and offices. Since then various projects have created studios, residential units and numerous commercial enterprises.

<sup>12.</sup> Vaile, Public Merchandise Warehousing in the Twin Cities, p. 18.

<sup>13.</sup> Minneapolis Riverfront Development Coordination Board, St. Anthony Falls Rediscovered, p. 17.

See Cont	inuation Sheet	MAR 28 1882			
20.02.00.0					
	ntation on file (NPS):				
preliminary det	termination of individual listing (36 CFR 67)	Primary location of additional data:			
has been requ		x State historic preservation office			
previously liste	ed in the National Register	Other State agency			
previously dete	ermined eligible by the National Register	Federal agency			
	National Historic Landmark	Local government			
	istoric American Buildings	University			
Survey #		Other			
Record #	istoric American Engineering	Specify repository:			
10. Geographic	al Data				
Acreage of proper	ty 111 acres				
Zone Easting	8 4 6 0 4 9 8 1 6 0 0 9 Northing 8 3 5 0 4 9 8 0 5 2 0	Zone Easting Northing    4   7   8   0   3   0   4   9   8   1   0   5   0			
Verbal Boundary [					
The boundar	y of the Minneapolis Warehouse Hi	storic District is shown as the solid			
line on the	e accompanying maps entitled "Minn is drawn to a scale of $1$ " = 200'.	eapolis Warehouse Historic District,			
line on the	accompanying maps entitled "Minn	eapolis Warehouse Historic District,  X See continuation sheet			
1989." It	accompanying maps entitled "Minnis drawn to a scale of 1" = 200'.	eapolis Warehouse Historic District,			
Boundary Justification and the sentrated are of land which	is drawn to a scale of 1" = 200'.  Ition The boundaries for the distress of wholesale/warehouse structure no longer retain any historic as	See continuation sheet  ict were determined by the highest con- ires as well as by several vacant expanses sociations. These vacant areas include			
Boundary Justificate of land which a large area which once se	accompanying maps entitled "Minnis drawn to a scale of 1" = 200'.  Alion The boundaries for the districts of wholesale/warehouse structure in longer retain any historic as south of the Mississippi River, a served as a railroad yard, and a variance of the mississippi River.	See continuation sheet  ict were determined by the highest con-			
Boundary Justificate of land which a large area which once se	is drawn to a scale of 1" = 200'.  Ition The boundaries for the districts of wholesale/warehouse structum no longer retain any historic as south of the Mississippi River, a	See continuation sheet  ict were determined by the highest contres as well as by several vacant expanses sociations. These vacant areas include rectangular area south of North 1st St.			
Boundary Justificate of land which a large area which once se	ation The boundaries for the distrates of wholesale/warehouse structure no longer retain any historic as south of the Mississippi River, a erved as a railroad yard, and a value of 2nd Avenue.	See continuation sheet  "Ict were determined by the highest contres as well as by several vacant expanses sociations. These vacant areas include rectangular area south of North 1st St. cant "L"-shaped area south of 3rd Street			
Boundary Justificate and which a large area which once se North and wes	ation The boundaries for the distrates of wholesale/warehouse structure no longer retain any historic as south of the Mississippi River, a erved as a railroad yard, and a value of 2nd Avenue.	See continuation sheet  "Ict were determined by the highest contres as well as by several vacant expanses sociations. These vacant areas include rectangular area south of North 1st St. cant "L"-shaped area south of 3rd Street			
Boundary Justificate of land which a large area which once se North and wes	ation The boundaries for the districted as of wholesale/warehouse structure no longer retain any historic as south of the Mississippi River, a reved as a railroad yard, and a value of 2nd Avenue.	See continuation sheet  "Ict were determined by the highest contres as well as by several vacant expanses sociations. These vacant areas include rectangular area south of North 1st St. cant "L"-shaped area south of 3rd Street  See continuation sheet			
Boundary Justificate centrated are of land which a large area which once se North and wes	is drawn to a scale of 1" = 200'.  Ition The boundaries for the districted as of wholesale/warehouse structure no longer retain any historic as south of the Mississippi River, as the creation of the Mississippi River, and a value of 2nd Avenue.  In a companying maps entitled "Minn in a control of the district for the district for the district for the mississippi River, and a value of 2nd Avenue.  In a companying maps entitled "Minn in a control of the district for the district	See continuation sheet  "Ict were determined by the highest contres as well as by several vacant expanses sociations. These vacant areas include rectangular area south of North 1st St. cant "L"-shaped area south of 3rd Street			

9. Major Bibliographical References

# National Register of Historic Places Continuation Sheet

Minneapolis Warehouse Historic District, Hennepin County, MN

Section number 9 Page 1

Major Bibliographical References

- American Journal of Progress. New York: 1898.
- Anfinson, Scott F. Archaeological Potentials of the West Side of the Central Minneapolis Waterfront. St. Paul: Minnesota Historical Society, 1984.
- City of Minneapolis. Building Permits Division. Building permits for Warehouse District buildings.
- Gebbard, David, and Tom Martinson. A Guide to the Architecture of Minnesota. Minneapolis: University of Minnesota Press, 1972.
- Hartsough, Mildred Lucille. The Twin Cities as a Metropolitan Market.
  Minneapolis: The University of Minnesota, 1924.
- Hudson, Horace B. A Half Century of Minneapolis. Minneapolis: The Hudson Publishing Co., 1908.
- Kane, Lucille M. The Waterfall That Built A City. St. Paul: Minnesota Historical Society, 1966.
- Minneapolis Business Souvenir. Minneapolis: Packellor and Furbush, 1885.
- Minneapolis Riverfront Development Coordination Board. Saint Anthony Falls Rediscovered. Minneapolis: 1980.
- Pen and Sunlight Sketches. Minneapolis: Phoenix Publishing Co., 1893.
- Sanborn Map Co. Sanborn insurance maps. New York: Sanborn Map Co., 1912.
- Society for Industrial Archeology. A Guide to the Industrial Archeology of the Twin Cities. St. Paul: Minnesota Historical Society, 1983.
- Torbert, Donald R. <u>Significant Architecture in the History of Minneapolis</u>. Minneapolis: Minneapolis City Planning Commission, 1969.
- Vaile, Roland S., and Alvin L. Nordstrom. <u>Public Merchandise Warehousing in</u>
  the Twin Cities. Minneapolis: University of Minnesota Press, 1932.

MAR 28

# National Register of Historic Places Continuation Sheet

Minneapolis Warehouse Historic District

Section number \_\_\_\_\_10 \_\_\_ Page \_\_\_\_1

UTM References (continued)

E: 15/478060/4981260

F: 15/477820/4981610

G: 15/477970/4981760

H: 15/478290/4981740

TOKUMON

DESCRIPTION SHEET	State Name University County Name Jennepen	)
	Resource Name Municipalis Warehouse HD	
	Data Collector's Surname Dolly Kraufor Today's Date 4/	6
	Federal Register List/ Cert. Date/_/	
	Reference No. <u>9000338</u>	
Describe Problem:		
lad	ded stone as other material - stone detailing on man	ny
buld	ine	U
Team Leader_	Date/ N R Staff Date/_	
Problem Team	Date / /	

## UNITED STATES DEPARTMENT OF THE INTERIOR NATIONAL PARK SERVICE

#### NATIONAL REGISTER OF HISTORIC PLACES EVALUATION/RETURN SHEET

REQUESTED ACTION: NOMINA	TIO	N				
PROPERTY Minneapolis War	reh	ouse Histor	ic 1	District		
MULTIPLE NAME:						
STATE & COUNTY: MINNESOT	A, 1	Hennepin				
DATE RECEIVED: 3/28, DATE OF 16TH DAY: 4/28, DATE OF WEEKLY LIST:				PENDING LIST: 45TH DAY:	4/12/5 5/12/5	
REFERENCE NUMBER: 890003	38					
NOMINATOR: STATE						
REASONS FOR REVIEW:						
APPEAL: N DATA PROBLEM: OTHER: N PDIL:		LANDSCAPE: PERIOD:		LESS THAN 50 Y	D. T. Q. CO. S. L. C.	N N
REQUEST: N SAMPLE:	N	SLR DRAFT:	N	NATIONAL:		N
COMMENT WAIVER: N						
ACCEPTRETURN		REJECT 4/	20/	89 DATE		
ABSTRACT/SUMMARY COMMENTS						

RECOM./CRITERIA	
REVIEWER	
DISCIPLINE	
DATE	

	As a control of the control
count	resource type
STATE/FEDE	RAL AGENCY CERTIFICATION
FUNCTION	
histori	ccurrent
DESCRIPTION	N
	ctural classification
materia	
descrip	tive text
SIGNIFICANO	CE
Period	Areas of SignificanceCheck and justify below
Specific da	ates Builder/Architect
	of Significance (in one paragraph)
	paragraph
complete	
clarity	
	ole criteria
justific	cation of areas checked
16101111	
context	g significance to the resource
context	
context relation justific	significance to the resource ship of integrity to significance cation of exception
context relation	ship of integrity to significance
context relation justific	ship of integrity to significance
context relation justific	ship of integrity to significance
context relation justific	ship of integrity to significance
context relation justific other	nship of integrity to significance cation of exception
contextrelation _justific _other	nship of integrity to significance cation of exception
contextrelation _justificother  BIBLIOGRAPH GEOGRAPHICA	nship of integrity to significance cation of exception
contextrelation _justific _other	nship of integrity to significance cation of exception
contextrelation _justific _other  BIBLIOGRAPH  GEOGRAPHICA _acreage _UTMs	nship of integrity to significance cation of exception  IY  AL DATA
contextrelation _justific _other  BIBLIOGRAPH GEOGRAPHICA _acreage _UTMs  ACCOMPANYIN	AL DATA verbal boundary descriptionboundary justification  G DOCUMENTATION/PRESENTATION
contextrelation _justific _other  BIBLIOGRAPH GEOGRAPHICA _acreage _UTMs ACCOMPANYIN _sketch m	AL DATA verbal boundary descriptionboundary justification  G DOCUMENTATION/PRESENTATION  apsUSGS mapsphotographspresentation
contextrelation _justific _other  BIBLIOGRAPH GEOGRAPHICAacreage _UTMs ACCOMPANYIN _sketch m	AL DATA verbal boundary descriptionboundary justification  G DOCUMENTATION/PRESENTATION  hapsUSGS mapsphotographspresentation  ENTS
contextrelation _justific _other  BIBLIOGRAPH GEOGRAPHICAacreage _UTMs ACCOMPANYIN _sketch m	AL DATA verbal boundary descriptionboundary justification  GG DOCUMENTATION/PRESENTATION  hapsUSGS mapsphotographspresentation  ENTS  concerning this nomination may be directed to
context relation justific other  BIBLIOGRAPH GEOGRAPHICA acreage UTMs ACCOMPANYIN sketch m OTHER COMME	AL DATA verbal boundary descriptionboundary justification  GO DOCUMENTATION/PRESENTATION  hapsUSGS mapsphotographspresentation  ENTS

### Note to the record

Additional Documentation: 2000

#### LANDSCAPE RESEARCH

1466 Hythe Street St. Paul, Minnesota 55108 F (642) 641-1230 (612) 644-5333 fax

October 24, 2000

TO:

Susan Roth Historian State Historic Preservation Office 345 Kellogg Boulevard W. St. Paul, MN 55102

FROM:

A

Carole Zellie, Landscape Research

and

Linda Donaldson Brighton Development Company 15 N. Twelfth Street Minneapolis, MN 55403

RE:

Change of building status from non-contributing to contributing Gaar Scott & Company Implement Warehouse 614 N. 1st Street, Minneapolis, Minnesota 55401 Minneapolis Warehouse District Hennepin County, Minnesota

As described in the Part I tax certification application for this property, 614 N. 1st Street is a six-story, cream brick warehouse structure within the Minneapolis Warehouse District. The south-facing facade has fifty-four upper story windows, arranged just above and under prominent fifth-story arches.

Until October 2000, the second through sixth stories of the facade was covered by a metal screen erected ca. 1968. The screen allowed limited natural light to reach the interior and obscured all details of the exterior, giving it a "blank" appearance. Because of the screen, the building was listed as non-contributing in the Minneapolis Warehouse District nomination of 1989.

The removal of the screen revealed the unaltered historic architectural features on the second through sixth floors. The masonry details, windows, and parapet will be restored as part of the current project.

### Note to the record

Correspondence associated with 2002 additional documentation



Susan Roth National register Historian State Historic Preservation Office 345 Kellogg Boulevard West Saint Paul, MN 55102



July 8, 2002

Susan,

This letter is to request a change of building status from noncontributing to contributing for:

Streeter Building (Stein Building)
431 1st Avenue North ( 26 North 5<sup>th</sup> Street on the National Resister of Historic Places)
Minneapolis, MN 55401
Minneapolis Warehouse Historic District
Hennepin County, Minnesota

As described in the Part I tax certification application for this property, 431 1st Avenue North, is a four story, light gray brick, Art Deco building located within the Minneapolis Warehouse Historic District. The façade is broken up with a regular rhythm of columns and windows in large bays extending from the ground floor to the roof along both sides of the building.

Until July 1, 2002 the second through fourth floors were covered in a blue metal cladding erected ca. 1950. The windows on the third and fourth floor were removed. The windows on the third floor were completely blocked in allowing no natural light in to the interior. A red metal band ran horizontally around the fourth floor with small windows punched through. The blue metal cladding obscured the details of the Art Deco building rendering it a noncontributing building in the Minneapolis Warehouse Historic District nomination of 1989.

The removal of the metal cladding revealed an Art Deco façade with many historical features still intact. The windows will be replaced to match historical photographs. The columns at the fourth floor windows are missing brick which will be restored as part of the current project.

Thank you,

Corri Kluba

Coni Kuber

#### Minnesota Historical Society State Historic Preservation Office 345 Kellogg Blvd West, St. Paul, Minnesota 55102 651/296-5434


TO:	Carol Shull, Keeper National Register of Historic Places		
FROM:	Susan Roth, National Register Historian		
DATE:	18 July 2002		
NAME OF PI	ROPERTY:	Streeter Building, 431 1st Ave N. (formerly 26 N. 5th St.)	
COUNTY AN	D STATE:	Hennepin County, MN	
SUBJECT:	Reque	9 4.7 3.00	
DOCUMENT	ATION:		
	Multip Contin Remov Photog Origin Sketch	al National Register of Historic Places Registration Form the Property Documentation Form the Property Documentation Form the property Documentation Form the property Documentation Form The enclosed owner objections The property owners	

#### STAFF COMMENTS:

Material documents the building's change in status from non-contributing to contributing. The building is located in the Minneapolis Warehouse Historic District, Hennepin Co., MN (89001987)

### Note to the record

Correspondence associated with 2011 additional documentation





TO:	Carol Shull, Keeper National Register of Historic Places		
FROM:	Susan Roth, National Register Historian		
DATE:	April 15, 2011		
NAME OF PI	ROPERTY:	Scriver-Andrews Warehouse Company Building	
COUNTY AN	ID STATE:	Hennepin Co., MN	
SUBJECT:	Reques Reques Nomina Bounda		
DOCUMENT	ATION:		
	☐ Multipl ☐ Continu ☐ Remov ☐ Photog ☐ CD w/ ☐ Origina ☐ Sketch	image files Il USGS Map	

#### STAFF COMMENTS:

The attached continuation sheet corrects the name of a building in the Minneapolis Warehouse Historic District, Hennepin County, Minnesota

### Note to the record

Correspondence associated with 2016 additional documentation

#### Minnesota Historical Society State Historic Preservation Office 345 Kellogg Blvd West, St. Paul, Minnesota 55102 651-259-3451



TO:	Stephanie Toothman, Keeper National Register of Historic Places		
FROM:	Denis Gardner		
DATE;	11/03/16		
NAME OF PI	ROPERTY: Porter Electric Warehouse #2		
COUNTY AN	ID STATE: Hennepin, Minnesota		
SUBJECT:	National Register:  Nomination  Multiple Property Documentation Form Request for determination of eligibility Request for removal (Reference No. )  Nomination resubmission Boundary increase/decrease (Reference No. )  Additional documentation (Reference No. 89001937)		
DOCUMENT	ATION:		
	<ul> <li>□ Original National Register of Historic Places Registration Form</li> <li>□ Multiple Property Documentation Form</li> <li>□ Continuation Sheets</li> <li>□ Removal Documentation</li> <li>□ Photographs</li> <li>□ CD w/ image files</li> <li>□ USGS Map</li> <li>□ Sketch (site) map(s)</li> <li>□ Correspondence</li> <li>□ Owner Objection</li> <li>The enclosed owner objections</li> <li>□ Do not □ constitute a majority of property owners</li> </ul>		

#### STAFF COMMENTS:

Please see comments on first page of additional information.