286

OMB No. 1024-0018

United States Department of the Interior National Park Service

National Register of Historic Places Registration Form

MAR 1 3 1989

NATIONAL REGISTER

This form is for use in nominating or requesting determinations of eligibility for individual properties or districts. See instructions in *Guidelines* for Completing National Register Forms (National Register Bulletin 16). Complete each item by marking "x" in the appropriate box or by entering the requested information. If an item does not apply to the property being documented, enter "N/A" for "not applicable." For functions, styles, materials, and areas of significance, enter only the categories and subcategories listed in the instructions. For additional space use continuation sheets (Form 10-900a). Type all entries.

<u>1. Na</u>	me of Property						
historic	name				Bank Ligh		
other n	ames/site number		United	States	Coast Gua	rd Light List #	±1355
2. Lo	cation				<u> </u>	· · · · · · · · · · · · · · · · · · ·	
	& number		Fourte	en Foot	Bank		not for publication
city, to	wn		Bowers	Beach			x vicinity
state	Delaware	code	DE	county	Kent	code	zip code NA
							· · · ·
3. Cla	ssification						
	ship of Property		Category	of Property	/	Number of Res	sources within Property
priv			X build			Contributing	Noncontributing
	lic-local		distri			0	0 buildings
	lic-State		site			0	0 sites
	lic-Federal		× struc	turo			0 structures
[] puc	nic-reuerai						
				<i>.</i>			<u> 0 </u> objects
							<u> </u>
Name	of related multiple prop	perty listing	g:				tributing resources previously
	<u>NA</u>					listed in the Na	ational Register <u>NA</u>
A Sta	te/Federal Agency	Cartifica	tion				
4. 010	terr cucrai Ageney						
As t	he designated authorit	y under th	e Nationa	l Historic Pr	eservation Ac	t of 1966, as amende	d, I hereby certify that this
							or registering properties in the
							set forth in 36 CFR Part 60.
	y opinion, the property						
	1 antel	TZA	1 1	E-1-			3/10/84
Cian	ature of certifying official	-6	<u> X- X/</u>			an a	Date
SIG	IPO, Acting Dire	ctor. T)ivicion	of High	torical c	Cultural Affai	
			/1/1/23101		correar a	Curcurar Arrar	<u></u>
State	or Federal agency and I	oureau					
	y opinion, the property		doos	not mont th	National R	agintar aritaria	
1	y opinion, the property		s [] 00es	not meet ti	le National n	egister criteria. [2] See	3 continuation sheet.
		All an afficial					
Signa	ature of commenting or o	iner oniciai		٩	•		Date
			·····		,	·	
State	or Federal agency and I	oureau					
E Mat	ional Park Service	Cartificat	tion	······································			
				<u> </u>			
. <u> </u>	y, certify that this prop			$\left(\right)$.	1.		
- ente	red in the National Re	egister.	,	Viti V	A A		2/20/06
	See continuation sheet.			ann	2 Ana	<u>N/)</u>	
dete	rmined eligible for the	National			Ň		
	ister. 🔲 See continuation						
	rmined not eligible for						
	onal Register.						
1140							
	oved from the National	I Register.					
	r, (explain:)					······································	,
	., (Subrand)						

1

6. Function or Use		
Historic Functions (enter categories from instructions) Coast Guard Facility		tions (enter categories from instructions) ward Facility
		
7. Description		
Architectural Classification (enter categories from instructions)	Materials (en	ter categories from instructions)
	foundation	cast iron
Other: Lighthouse	walls	
	roof	cast iron
	other	stone

Describe present and historic physical appearance.

Fourteen-Foot Bank Lighthouse (Light List Number 1355) rises abruptly up out of the water almost in the middle of Delaware Bay, some twelve miles east of Bowers, Delaware. The lighthouse consists of a white two-andhalf story gable-roofed dwelling, cruciform in shape, with an integral square tower. The superstructure rests upon a bell-shaped caisson, 35' in diameter, 24' high, formed of 12 courses of cast-iron plates and filled with cement. The foundation shell is sunk more than 33' into the surrounding shoal; when it was completed in 1886, ti was the first light in the United States built by the pneumatic caisson method.

The dwelling is Classical Revival in style, with full returns of the cornice on each of its three principle gables. The main roof extends westward from the square tower which is built into the front or east end of the lighthouse. Gable-roofed wings extending to either side are somewhat lower in height, and the angles between wings are occupied by one-story infills, giving the lighthouse an octagonal plan. The eight-sided lantern located atop the three-story tower has vertical muntins between its glass panes. a pyramidal roof, and an orb-shaped ventilator-lightning rod. The entire structure - walls, roof, and cornice - is constructed of iron plates bolted together through interior flanges. The lighthouse is further pro-tected by a heavy standing-seam metal roof.

A pipe railing with ornamental turned stanchions surrounds the deck on top of the foundation, and another simple rail of pipe and flat stock forms a gallery at the top of the tower. Cast-iron window frames are finely detailed with consoles below the sills and a full classical entablature - architrave, frieze, and molded cornice - across the top. The windows have all been blocked up but formerly contained two-over-two sash. Other parts of the structure include ladders on the caisson which permit boarding from several directions; a small crane (not original) near the northeast corner; two brick chimneys in the north- and southwest angles and a modern stack running up the west

8. Statement of Significance									
Certifying official has considered the		nce of t		erty in state		to other		3:	
Applicable National Register Criteria	XA	Шв	хc	D					
Criteria Considerations (Exceptions)	A	В	□c	D	Ē	F	G		
Areas of Significance (enter categorie <u>Maritime History</u> Engineering	s from i	nstructio	ons)		Period (of Signi - 193			Significant Dates
					Cultural NA	Affiliati	on		
Significant Person NA					Architec Heap		-	<u></u>	

State significance of property, and justify criteria, criteria considerations, and areas and periods of significance noted above.

Fourteen-Foot Bank Lighthouse is a landmark in the history of lighthouse engineering, the first American use of the pneumatic caisson method of foundation construction (Criterion C). This technique, while difficult, represented a great advance in dealing with the problem of locating lighthouses on unstable sandy bottoms. Using a pressurized wooden chamber open at the bottom, the shoal at Fourteen-Foot Bank was excavated to a depth of more than 33'. As the digging progressed, more tiers of iron plates were added so as to keep the top of the foundation shell above water, and the cavity (except the air shaft) filled with concrete. Following the pioneering effort at Fourteen-Foot Bank, ten other lights in similar circumstances were built by this method, at which time more precise ways of pile-driving superceded the use of pneumatic caissons. Although the dwelling and tower are less revolutionary than the substructure, they constitute a good example of the use of cast-iron plates for superstructures, a construction technique characteristic of the period. One of the Bay's more stylish lights, Fourteen-Foot Bank's Classical Revival form and details reflect the federal government's penchant for classical architecture in public buildings. Finally Fourteen-Foot Bank Lighthouse is also significant because it reflects the great increase in shipping, and consequent need for an improved system of navigational aids, which occurred in the late 19th century (Criterion A).

Fourteen-Foot Bank is a critical turning point for ships navigating the Delaware Bay and had been marked by a lightship as early as 1876. As in the case of other lightships in the Bay, however, this arrangement proved inadequate; ice floes and storms tended to force the lightship from its mooring when it was most needed.

9. Major Bibliographical References	
	· ·
Holland, Francis Boss, Jr. America's Lighth Dodd Publications, 1988)	nouses: An Illustrated History (New York:
Johnson, Arnold B. <u>The Modern Lighthouse Se</u> Office, 1890)	ervice (Washington: Government Printing
National Archives, Still Picture Branch, pho	tographs c. 1900
Snow, Edward Bowe Famous Lighthouses of Ame	rica (New York: Dodd, Mead & Co., 1955)
U.S. Lighthouse Board, <u>Annual Report 1877 -</u>	1886
Previous documentation on file (NPS):	See continuation sheet
preliminary determination of individual listing (36 CFR 67)	Primary location of additional data:
has been requested	X State historic preservation office
previously listed in the National Register	Other State agency
previously determined eligible by the National Register	Federal agency
designated a National Historic Landmark	Local government
recorded by Historic American Buildings	University
Survey #	Cther
Record #	Specify repository:
10. Geographical Data	
Acreage of property07	
Coordinates: 39 02.9 75 UTM References	11.0
A 1 8 4 8 4 2 0 0 4 3 2 1 9 5 0	В
Zone Easting Northing	Zone Easting Northing
	See continuation sheet
Verbal Boundary Description	
The bounds of this nomination are the lighth	ouse and the ripran foundation surrounding
the lighthouse. This extends for approximat	ely 20 feet from the base of the caisson.
	See continuation sheet
Deve deer lustification	
Boundary Justification	
The boundary includes the lighthouse 1 and	
The boundary includes the lighthouse and the the lighthouse.	foundation material associated with
	See continuation sheet
11. Form Prepared By	
name/title SEE ATTACHED SHEET	
organization Bureau of Archaeology & Historic Press	ervation_dateJanuary_1989
street & number15 The Green	telephone (302) 736 - 5685
city or town Dover	

.

National Register of Historic Places Continuation Sheet

Section number ____7 Page ____2

elevation; and a mast with emergency beacon attached to the west side of the lantern. Interrupting the rail on the northwest rim of the caisson deck is a small hip-roof iron-plate privy, complete with its own lightning rod.

The interior of the lighthouse continues the classical motif, with window and door surrounds of the fluted board and corner block type. Walls are finished with a wainscot of narrow vertical boards, and the four-panel interior doors appear original. The hallway inside the double iron-plate entrance doors contains the stairway to the upper levels. The natural dark maple rail is carried on simple square balusters. Where they take their first turn, the stringers are shaped in a long, graceful S-curve. The railings within the stairwells are narrow round sections of wood. They are covered with twine in a variety of wrapping patterns and knots. There were installed by the lighthouse keepers in their spare time.

The first floor of the lighthouse contains the diesel generators for electric power. The lights and the foghorn are powered by this equipment which is of modern design. The horn is turned off when a crew is on board for inspection duties as it is too loud and intense for the human ear.

The lens is old but not original to this lighthouse and is a drum-shaped Fresnel lens mounted on a four-cornered brass pedestal. Marked "HENRY LEPEAUTE Paris," it is about 18" in diameter and 2' high. The focal plane is 59' above sea level. Plastic insets form a red sector covering the shoal to the southwest. The red sector provides a warning to mariners for the Brown and Joe Flogger shoals. The white main beam can be seen for 15 miles. The red insert reduces the light's visibility to 12 miles.

The lighthouse is in fair condition. Both railings have large sections missing and some of the interior trim has been removed. Overall, however, the light retains its historical appearance, the chief alteration being the blocking off of the windows.

National Register of Historic Places Continuation Sheet

Section number ____8 Page ___2

Moreover, traffic on the channel had greatly increased in the 1870s; imports into Philadelphia almost doubled in that decade. Ships carrying goods and passengers to Philadelphia not only had to avoid Fourteen-Foot Bank, but nearby Brown and Joe Flogger shoals as well. The Lighthouse Board began planning in 1882 for a permanent light to better mark these hazards.

After considering several options, the board adopted the suggestion its engineer, Major D.P. Heap, that an iron-plate foundation be sunk into the shoal with the pneumatic-caisson method. First used in lighthouse construction (with mixed results) in building the Rothersand, Germany, light in 1881-82, the pneumatic caisson used compressed air to create an underwater chamber in which excavation crews could work. When the Fourteen-Foot Bank Light was designed, it was still an extremely advanced technique.

A lighthouse constructed in this manner offered several advantages over alternative methods. The screw-pile lighthouses which were the previous state-of-the-art were susceptible to ice damage and proved better suited to warmer waters than Delaware Bay. Iron caissons attached to wooden piles driven into the sand had been used at Ship John Shoal light and Great Beds in New York Harbor. Precise pile driving was difficult, however, and involved underwater leveling of the piling by diving crews. Moreover, the foundation had to be accurately and securely set onto the piling. With the pneumatic method, however, the foundation itself could be sunk into the shoal, providing a more stable base.

The wooden caisson, as well as the first three courses of iron plates was assembled on shore at Lewes, Delaware, and towed to the site, where it was submerged and work was begun. A ship's tender, "Moro Castle" was used as a construction platform, warehouse, and worker's barrack. On site, workmen entered the caisson and worked within the air-shaft working chamber to excavate the shoal. When the iron plate walls broke the surface of the water, the caisson was filled with concrete to the water level.

National Register of Historic Places Continuation Sheet

Section number $_^8$ Page $_^3$

Thirty-eight men spent the summer of 1885 working on the excavation and filling the caisson. According to one author the following incident occurred as the construction crew was preparing to leave the work site:

"In a heavy southerly sea, the Moro Castle parted her moorings and began to drift down toward the lighthouse cylinder. which at the time was only eight feet above the water and filled with concrete to water level. The steamer was about to hit the obstruction a glancing blow, but several of the men sitting on the upper flanges of the cylinder dropped fenders to ward off the vessel. Thus the Moro Castle struck relatively gently. Nevertheless that light bump was enough to prevent the men from leaving their seated positions, for it momentarily opened the joints between the cylinder sheets a tiny fragment of an inch-just enough to catch their trouser seats when the joints closed again. As their floating home was rapidly leaving them, the workmen, with a single shout, discarded the garments in which they were trapped and leaped aboard the Moro Castle with only their pride injured." (Snow, p.144)

After the caisson was complete, 1,000 tons of riprap were placed around the caisson. A mast with a light was left to mark the site of the caisson. The lighthouse was completed during the summer of 1886 and occupied that fall. After weathering several storms, the lighthouse trembled during storms, consequently 2,000 additional tows of riprap were added to the base of the lighthouse.

The superstructure is also characteristic of the improved lighthouse technology of the 1880s. Unlike the stone, brick, and frame structures common earlier, the iron-plate dwelling and tower at Fourteen-Foot Bank was pre-fabricated and bolted together on the site, an important economy in the construction stage. Moreover, when properly painted, the iron was as maintainable any substance until reinforced concrete became available.

National Register of Historic Places Continuation Sheet

Section number <u>8</u> Page <u>4</u>

In its stylishness, the light at Fourteen-Foot Bank is more akin to the lighthouses of the 1870s than the prosaic conical towers which prevailed in the 1880s and 1890s. The Classical cornice moldings, the gables treated as pediments, and the molded door surrounds in the interior are all elements derived from the architecture of ancient Greece. Fourteen-Foot Bank was recognized in its time as a major engineering accomplishment, and this may explain why a more elaborate superstructure was chosen.

Classical architecture had passed from fashion in private construction, but governmental projects continued to favor the style for its connotations of elegance and permanence. Although it is not the original lens in the lighthouse, the present lens at Fourteen-Foot Bank dates from 1918 and is one of a dwindling number of in-place Fresnel lenses. The Fresnel lens was the major innovation in lighthouse illumination of the 19th century.

National Register of Historic Places Continuation Sheet

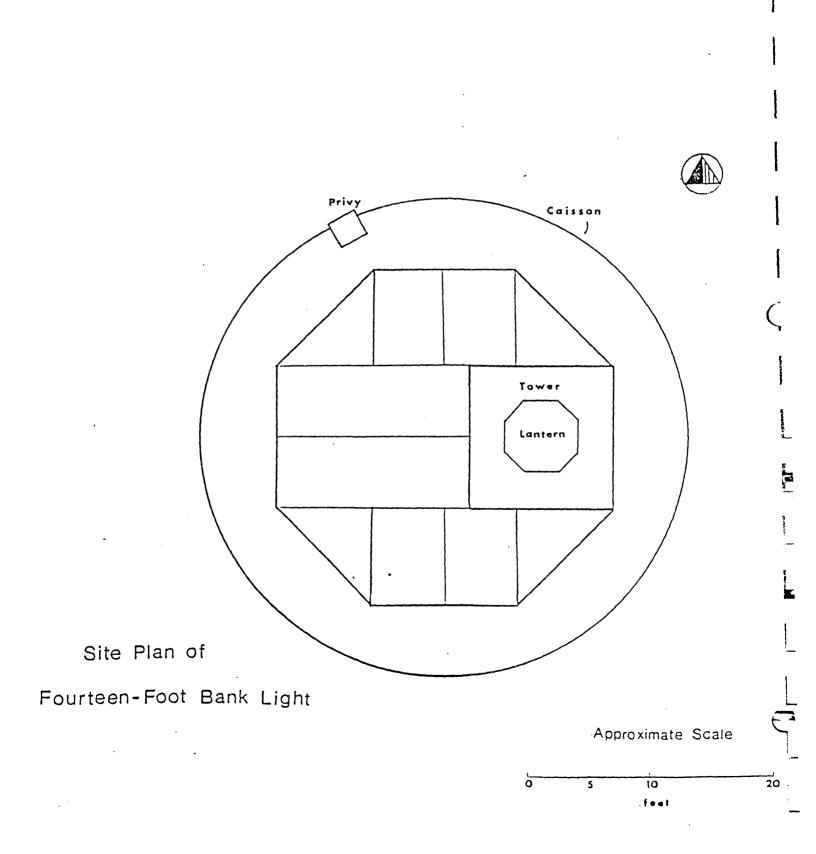
Section number __8 Page __5

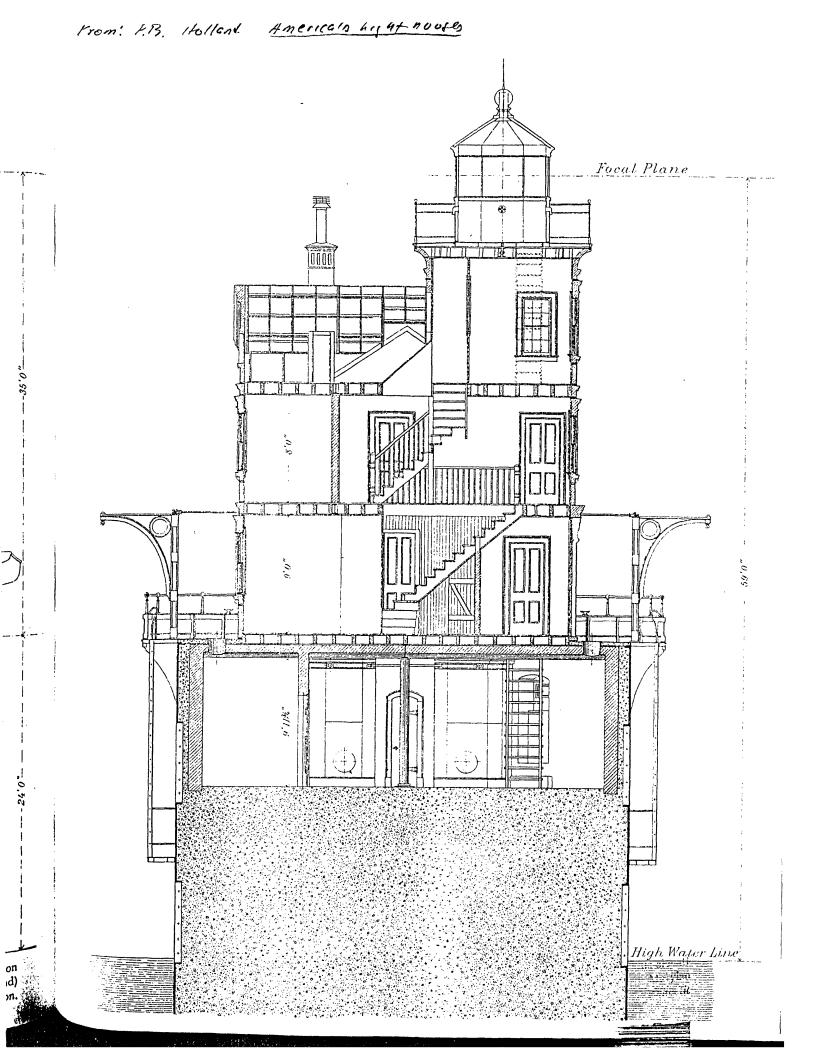
COMPREHENSIVE PLANNING

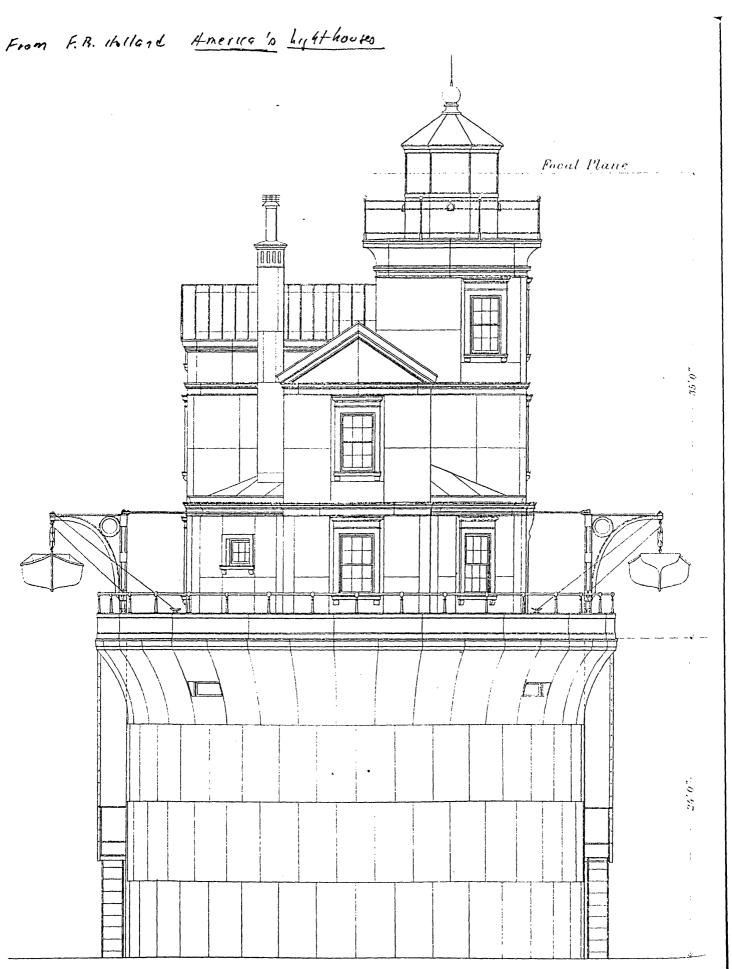
The Fourteen-Foot Bank as a federal constructed aid to navigation is important to the historic theme of transportation and communication. As an example of a specific solution to an engineering problem, i.e. the permanent display of a fixed point of light, the light and its related buildings is significant to the theme of architecture, engineering and decorative arts.

Geographically, the Fourteen-Foot Bank Light falls within the Coastal Zone by virtue of its location in the Delaware Bay.

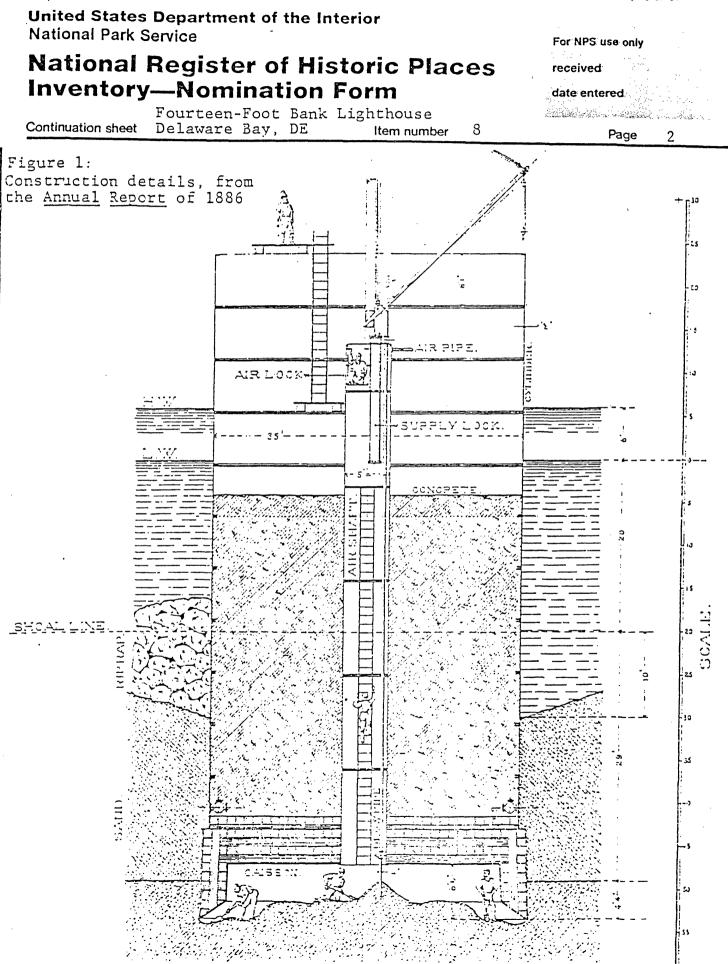
Constructed in 1885-1886, the light represents the intensification of the rate of Urbanization and Suburbanization in Delaware. Increasing traffic to all the ports along the Delaware Bay caused the federal government to significantly up grade the aids to navigation in the Bay or River and to improve the depths of the various channels.







South and sectional elevations (1886) of the caisson lighthouse established in 1887 at Fourteen Foot Bank in Delaware Bay. The cast-iron caisson was floated into position and filled with concrete. Compare this elevation with the exterior photograph of Sandy Point (Maryland) light, on page 117. Drawing in the author's collection.



NPS Form 10-900-a (3-82)

OMB No. 1024-0018 Exp. 10-31-84

National Register of Historic Places Continuation Sheet

Section number _____ Page _____

	Fourteen-Foot Bank Light House, Bowers Beach, Delaware
In my opinio Register cri	on, the property <u>x</u> meets <u>does not meet the National</u>
Signature \leq	Tobert Curr
Name	Robert F. Crecco
Title/Agency	Historic Preservation Dfficer, U.S. Department of Transportation
Address	400 7th Street, S.W., Washington, D.C. 20590
Date	2/22/89

National Register of Historic Places Continuation Sheet

SUPPLEMENTARI LIC	TING RECORD	
NRIS Reference Number: 89000286	Date Listed:3/	27/89
Fourteen Foot Bank Light	Kent	DE
Property Name	County	State
This property is listed in the Nati Places in accordance with the attac subject to the following exceptions	hed nomination doo , exclusions, or a	cumentation amendments,
Places in accordance with the attac	hed nomination doo , exclusions, or a	cumentation amendments,
Places in accordance with the attac subject to the following exceptions notwithstanding the National Park S in the nomination documentation.	hed nomination doo , exclusions, or a ervice certificati 3/27/89	cumentation amendments, ion included
Places in accordance with the attac subject to the following exceptions notwithstanding the National Park S	hed nomination doo , exclusions, or a ervice certificati	cumentation amendments, ion included
Places in accordance with the attac subject to the following exceptions notwithstanding the National Park S in the nomination documentation.	hed nomination doo , exclusions, or a ervice certificati 3/27/89	cumentation amendments, ion included

The nomination form has both building and structure listed as the resource type. The data base can list only one - structure is the most appropriate. Steve DelSordo with the DE SHPO agrees and the form is now officially amended.