United States Department of the Interior Heritage Conservation and Recreation Service

National Register of Historic Places Inventory—Nomination Form



See instructions in *How to Complete National Register Forms*Type all entries—complete applicable sections

1. Nam	s—complete appl	icable sect	ions				
historic Gra	ce Lutheran Cl	nurch of	Barber				
2. Loca	ation						
street & number	· West of Ry	egate				$\frac{\mathrm{N/A}}{\mathrm{not}}$ for p	ublication
city, town	Ryegate		_X_ vicinity	of	congressional district	#2	Eastern
state Mon	tana	code	30 c	ounty	Golden Valley	co	de 037
3. Clas	sificatio	n					
Category district building(s) _X structure site object	Ownership public _X_ private both Public Acquisit in process being consider	ion .	Status X occupied unoccupied work in prog Accessible yes: restrict yes: unrestr	ed	Present Use agriculture commercial educational entertainment government industrial military	_X_ religi scier	te residence ous atific portation
name Tr street & number	ustees of Gra	ce Luther	ran Church				
city, town Bar	ber		_X_ vicinity	of	state	Montana	
5. Loca	ation of	Legal	Descri	ptic	on		
courthouse, regi	istry of deeds, etc.	Golde	en Valley Co	unty (Courthouse		
street & number	107 Kemp						
city, town Ry	'egate				state	Monta	na
6. Rep	resentat	ion ir	Existi	ng S	Surveys		
title Non	ıe		has t	his pro _l	perty been determined e	legible?	
date					federal sta	ite cour	nty loca
depository for s	urvey records						
city, town					state		

7.	De	SC	rii	oti	on
		. 3 4	75 5		~::

Condition excellent deteriorated good ruins X_ fair unexposed	Check oneX unaltered altered	Check one _X_ original site moved date _	
--	------------------------------	--	--

Describe the present and original (if known) physical appearance

Located about six miles West of Ryegate on Highway 12, off to the South side of the road about one-half mile is Grace Lutheran Church of Barber, Montana. This church was built in 1917 of wood with a shingled roof and clapboard siding. On the lower Southwest corner of the roof is the steeple and bell tower. The church has always been painted white.

The church is made up of three rooms. Up the front steps and through double doors one enters the smallest of the three rooms, the narthex. In this room hangs the rope for the church bell. Through the single door to the East lies the sanctuary. At the North end of the sanctuary is the altar. The altar was handmade by Clarence Nelson, son of one of the early church members. The church also contains the original wooden pews. On the right side of the altar is the minister's podium, on the left side is the baptismal fount. Slightly to the left and behind the baptismal fount is the piano. To the West of the sanctuary through double folding doors is located the kitchen. It contains a wood stove, some cupboards, and a couple of tables.

The windows of the church all have stained glass borders and the rest of the window is frosted. On the walls of the inside there is wainscotting about four feet up from the wood floor with plaster covering the rest of the wall.

When electricity was put in the church, ornate drop light fixtures were installed.

To the South when standing on the steps, lies the railroad tracks and still further South is the Mussellshell River and the hills. To the East are the fields of the Eklund ranch. To the West is the home of Gordon Eklund and what remains of the once thriving community of Barber. To the North, about one-half mile is the highway and across the highway, the rimrocks. There are no trees on church property; the building is completely surrounded by grass.

The Grace Lutheran Church of Barber retains its basic integrity of setting, design, and materials. The roof now leaks and this has caused some interior plaster damage. The bell tower shingles are almost completely gone. The exterior paint is chipping and there are a few woodpecker holes in the siding. Although the church requires some basic maintenance, it has remained structurally unaltered since its construction.

8. Significance

Period prehistoric 1400–1499 1500–1599 1600–1699 1700–1799 1800–1899 1900–	Areas of Significance—C archeology-prehistoric agriculture X architecture art commerce communications	community planning conservation economics education engineering X XXXXXXXXXXXXXXXXXXXXXXXXXXXXXXXXXXX	landscape architecture law literature military music philosophy politics/government	religion science sculpture Sculpture humanitarian theater transportation other (specify)
Specific dates	1917	Builder/Architect		

Statement of Significance (in one paragraph)

The Grace Lutheran Church stands as a landmark and symbol of the town that was once Barber, Montana. Built in 1917, the church is a fine example of wood framed, vernacular architecture with pointed arch fenestration and wooden tracery. The church was constructed by the combined efforts of the people of Barber. In addition to its architectural significance the Grace Lutheran Church is associated with a number of persons important in the early settlement of Barber.

Shortly after the Chicago-Milwaukee Railroad laid its tracks through the Mussellshell Valley and the area was opened for homesteading, the town of Barber was settled. In 1908, N.C. Eklund and Henry Bartz, the co-founders of the town, purchased 18,000 acres of land. By the time the families of these men arrived in Montana on July7, 1910, Barber was thriving community. A grocery store, a general store for the sale of farm machinery, and a lumber yard had been set up. The movement for a church and school soon followed in regular order.

Although Mr. Eklund was a strong Lutheran and Mr. Bartz a strong Methodist, they cooperatively supported the formation of a union Sunday School on August 4, 1910. Mr. Bartz was the first superintendent and a few years later, Mrs. N.C. Eklund was elected to this office.

In 1912 work began on a Lutheran Church building, but it had to be abandoned and the lots were donated for the construction of a school. The Methodists also organized a congregation and, with the assistance of the entire community, were able to erect a church in 1917. this building, now the Grace Lutheran Church, was used by both congregations in its early years.

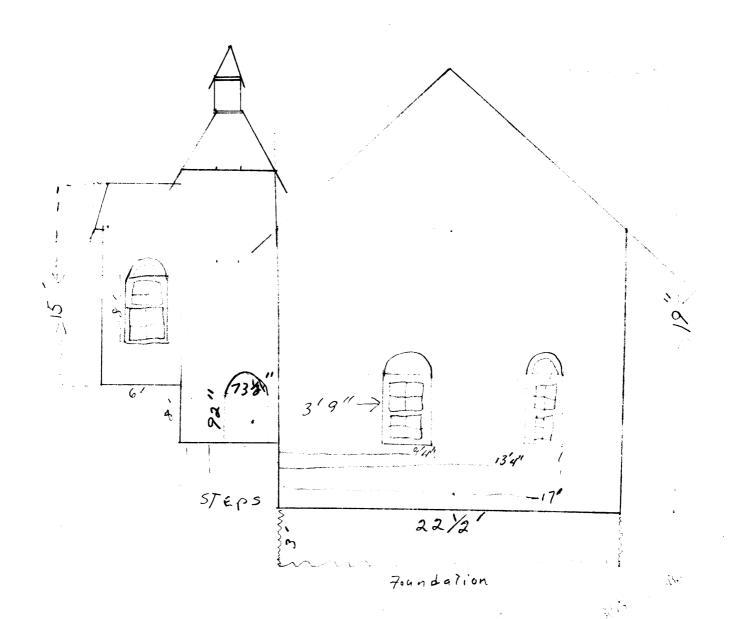
The town of Barber grew rapidly around the time of World War I. The Church, also serving the community as a social center, was the setting for numerous picnics and community gatherings. During the 1920's, a combination of drought, hail, grasshoppers and low prices for grain forced farmers to leave. The Methodist Church was abandoned. In 1927, the Lutherans purchased the building and rededicated it in 1929,

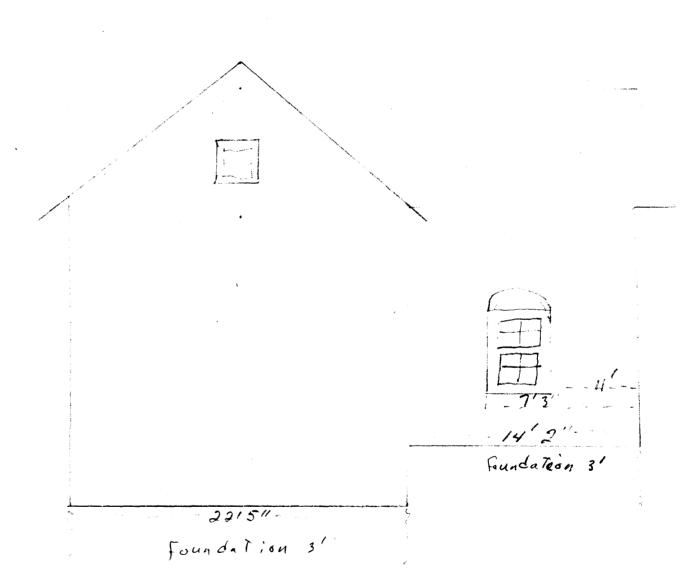
Little remains to indicate the past presence of the once prospeous community of Barber. Only the vault section of the old bank and two small, unoccupied commercial buildings stand. The Grace Lutheran Church is the only building from Old Barber which remains in use, drawing its congregation from towns as far as 20 to 30 miles away. Today the Grace Lutheran Church has the distinction of being the smallest active American Lutheran Congregation in the States.

9. Major Bibliographical References

Grace Lutheran Church 25 yr. history and 50 yr. history.

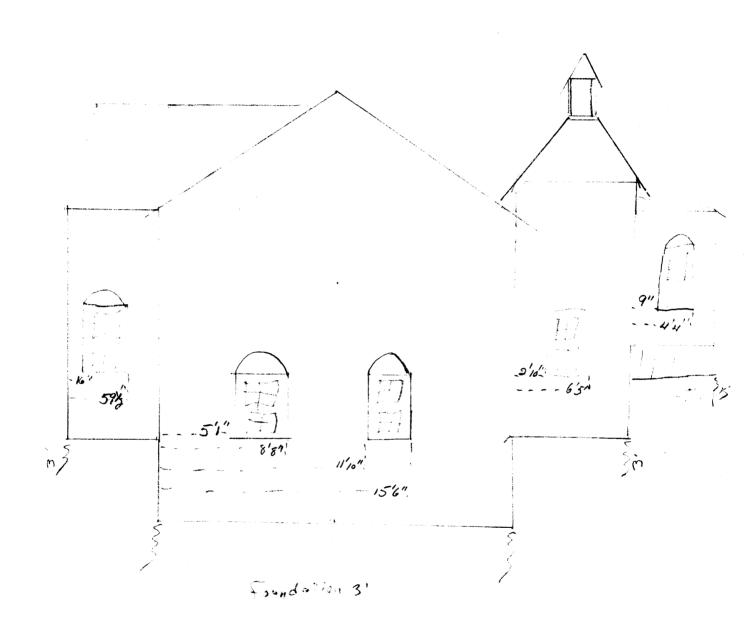
10. G	eographical	Data	UTM	NOT	VERIFIE	
Acreage of no Quadrangle no UMT Reference		than 1 acre	ÄGKLA	it NÜ	VLKiFi Quadrangle	e scale
Zone East	sting Northing		Zone D F H	Easting		Northing
Verbal bound	lary description and ju	stification				
「6N; R 19E	d 3, Block 2, Towns Section 5.	·	· 			ntana.
	s and counties for prop	_		ounty bo	oundaries	
state		code	county			code
state		code	county			code
name/title organization street & numbe	Margaret Eklund, Grace Lutheran Ch		d		day 15, 1 568-2	
	Ryegate			 Ma	ontana	59074
12. St	ate Historic	Prese		late		
	significance of this proper		e is:			
665), I hereby r	ted State Historic Preserv cominate this property for e criteria and procedures	inclusion in the f	National Register	and certi	ify that it has	s been evaluated
State Historic I	Preservation Officer signat	ture . Sign	avulla	Sley	fry	
kitie M	Deputer Silliam H.	HPO Brava	am	V	date	2/1/8
Do)						STANDARD A



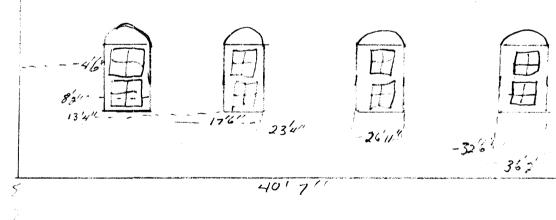


476,8 1860

Wast View



21/5 1 8 1981



Foundation 3'