CITY, TOWN

UNITED STATES DEPARTMENT OF THE INTERIOR NATIONAL PARK SERVICE

## ATIONAL REGISTER OF HISTORIC PLACES INVENTORY -- NOMINATION FORM

RECEIVED AUG 1 8 1980

DATE ENTERED DEC 1 1000

STATE

**DATE ENTERED** SEE INSTRUCTIONS IN HOW TO COMPLETE NATIONAL REGISTER FORMS TYPE ALL ENTRIES -- COMPLETE APPLICABLE SECTIONS 1 NAME Woodward Heights Neighborhood Historic District HISTORIC AND/OR COMMON **2 LOCATION STREET & NUMBER** See 10. NOT FOR PUBLICATION CITY, TOWN CONGRESSIONAL DISTRICT VICINITY OF Lexington 6th CODE CODE COUNTY 027 Favette Kentueky CLASSIFICATION **CATEGORY OWNERSHIP** STATUS **PRESENT USE** X\_DISTRICT \_PUBLIC XOCCUPIED \_AGRICULTURE \_\_MUSEUM \_\_BUILDING(S) X PRIVATE \_UNOCCUPIED X.COMMERCIAL \_\_PARK \_\_STRUCTURE \_\_BOTH \_\_WORK IN PROGRESS \_\_EDUCATIONAL X PRIVATE RESIDENCE \_\_SITE **PUBLIC ACQUISITION** ACCESSIBLE \_\_ENTERTAINMENT \_\_RELIGIOUS \_OBJECT X\_YES: RESTRICTED IN PROCESS \_\_GOVERNMENT \_\_SCIENTIFIC \_\_BEING CONSIDERED \_\_YES: UNRESTRICTED \_\_INDUSTRIAL \_TRANSPORTATION \_NO \_\_MILITARY \_\_OTHER: OWNER OF PROPERTY See continuation sheets STREET & NUMBER CITY, TOWN STATE LOCATION OF LEGAL DESCRIPTION COURTHOUSE. REGISTRY OF DEEDS, ETC. Fayette County Courthouse STREET & NUMBER 215 W. Main St. CITY, TOWN STATE Lexington Kentucky 6 REPRESENTATION IN EXISTING SURVEYS TITLE See individual Survey forms DATE March, 1980 \_\_FEDERAL \_\_STATE \_\_COUNTY \_\_LOCAL DEPOSITORY FOR SURVEY RECORDS

#### 7 DESCRIPTION

#### CONDITION

CHECK ONE

**CHECK ONE** 

\_\_GOOD

\_\_EXCELLENT Varies

\_\_DETERIORATED

\_\_UNALTERED

\_\_ORIGINAL SITE

\_\_FAIR

\_\_RUINS \_\_UNEXPOSED \_\_MOVED DATE\_\_\_\_

#### DESCRIBE THE PRESENT AND ORIGINAL (IF KNOWN) PHYSICAL APPEARANCE

The Woodward Heights Neighborhood consists of approximately 100 buildings, nearly all dwellings, located on a raised point of land directly southwest of downtown Lexington. It consists of the lots on both sides of West High and Maxwell Sts., which join at the west end of the district and become the Versailles Road or Pike (Photo 3), and on Merino St. and Madison Place between Maxwell and High. North of High Street the land falls off sharply into the valley of the Town Branch--the South Fork of Elkhorn Creek--which still contains some old warehouses and other remains of its early industrial role (Photo 1). Another creek came into the Town Branch from the southeast; a railroad track along it, parallelled by Combs Street, forms the southwest corner of the district; within the district at this point are two structures remaining from the Lexington or Southern Ice Company, one of them located on Cross Street, a short block that connects Maxwell and Combs. The south boundary of the district is Moloney's Alley, which divides the properties between Maxwell and West Pine Street. (Although the properties on the north side of Pine between Merino and High were part of the original subdivision of the neighborhood, they are not included in the district, as they were not consistently built up and have suffered several losses; moreover, individual structures on Pine Street have been surveyed as part of this old but very uneven section of Lexington; on the other hand, the north side of High Street, also not in the subdivision, developed naturally along with it). The east boundary of the district from Moloney's Alley to Maxwell is Merino St. (there is a new office structure on the southeast corner here). and the rear of the property lines on the east side of Merino from Maxwell to High. East of this last block to South Broadway is the vast, flat concrete parking lot of the new Lexington Civic Center complex (Photo 2) located on the edge of the valley at the west end of the downtown area northeast of the district; it includes a convention hall, an arena, shopping center, and hotel. The ground descends sharply on the north side of High Street, so that a number of the cottages there have a single story on the front and two or more full stories on the rear; most of the houses on the south side of High, particularly at the west end, are set high above street level. The land also slopes downward on the south side of Maxwell to (and beyond) Moloney's Alley, although the houses are basically at street level (Photo 32). Thus, there are fairly obvious boundaries on all sides, reinforced by the current neighborhood association.

The core of the district is "Botherum," a quaint one-story house, mostly constructed of stone about 1850 for a prominent attorney (341 Madison Place, listed on the National Register March 7, 1973; Photo 19). The oldest structure in the district, however, is one of its outbuildings, which probably dates from the early 19th century (817 Maxwell; Photo 24). At the northeast edge are two other ante-bellum buildings, the ca. 1818 Watt-Saunier House (703 W. High, listed on the Register December 16, 1977; Photo 5), and the Young House (628 W. High; Photo 4), built in the mid-1840s on part of the large residential lot of Col. Robert Patterson, on whose 400-acre land grant most of the district is situated. Nearly all the other residences in the district were erected between the late 1880s, when Johnson's heirs sold his 36-acre property to developer J.C. Woodward--and World War I, with several later dwellings, a 1930s addition to the ice factory at the west end, and a new office building at the corner of Merino and High Streets. The houses are either brick or frame, of varying size and style, although within a fairly limited range of late 19th and early 20th century stylres, often mixed.

#### **PERIOD** AREAS OF SIGNIFICANCE -- CHECK AND JUSTIFY BELOW \_\_\_PREHISTORIC \_\_ARCHEOLOGY-PREHISTORIC ...COMMUNITY PLANNING \_\_LANDSCAPE ARCHITECTURE \_\_RELIGION \_\_CONSERVATION \_\_1400-1499 \_\_\_ARCHEOLOGY-HISTORIC \_\_LAW \_\_SCIENCE \_\_AGRICULTURE \_\_LITERATURE \_\_1500-1599 \_\_ECONOMICS SCULPTURE XARCHITECTURE \_\_\_1600-1699 \_\_EDUCATION \_\_MILITARY \_\_SOCIAL/HUMANITARIAN \_\_1700-1799 \_\_ART \_\_ENGINEERING \_\_MUSIC THEATER X 1800-1899 \_\_COMMERCE \_\_EXPLORATION/SETTLEMENT \_\_PHILOSOPHY \_\_TRANSPORTATION <u>X</u>1900-\_\_COMMUNICATIONS \_\_INDUSTRY \_\_\_POLITICS/GOVERNMENT \_\_OTHER (SPECIFY) \_\_INVENTION

#### SPECIFIC DATES

STATEMENT OF SIGNIFICANCE The present

#### **BUILDER/ARCHITECT**

cohesive Woodward Heights, neighborhood has resulted almost by a fluke from the levelling of a vast residential area between Merino and South Broadway for parking of the Lexington Civic Center in the late 1970s. It happens to correspond very closely, however, with the historic Woodward Heights Addition that was developed about 1890 from the former estate of brilliant lawyer and banker Madison C. Johnson, around his fascinating and still well-preserved ca. 1850 mansion known as "Botherum." This valuable land, only a few blocks from the downtown center of the city, but with handsome planting and only a couple of older residences on the outskirts, became available after Johnson's death in 1886; it created a windfall for the developer, J.C. Woodward, who laid out about seventy-five well-situated building sites. It was soon built up with a variety of large brick and more modest frame cottages, taking pretty much its present physical form before World War I. A fairly homogeneous socio-economic cross-section--largely tradesmen and industrialists rather than professionals, and including a number of families related by marriage and business association--remained until World War II; since then the area has deteriorated and several of the residences

were replaced or altered for institutional use. Recently, however, as a result of the increased visibility ironically provided by the adjacent parking lot, as well as because

of the natural advantages of the site on a point of higher land bordered by major thoroughfares, and its proximity to downtown Lexington, the neighborhood has regained its identity with an influx of new owner-occupants, especially young professionals, concerned with restoration and preservation of the original character of the area.

According to Wooley, this area is the northeast or "town" corner of a 400-acre tract granted Col. Robert Patterson, one of the founders of Lexington, about 1776. Patterson had a log cabin (now relocated on the Transylvania University campus) just east of the district, as well as a later Federal brick residence, now gone. His heirs sold a 286-acre tract including this district in 1813 to Richard Higgins and Lewis Sanders, both very active early Lexington entrepreneurs; Sanders sold his half-share to Higgins in 1814. Higgins divided much of the tract into lots and a good deal of residential construction occured southeast of the district, of which a number of early dwellings remain on Spring St., two blocks east of Merino. The latter was laid out about 1814 as part of a land boom on the outskirts of Lexington brought about by inflation during the War of 1812, and was supposedly named by merchant John Carty in reference to contemporary speculation in high-priced Merino sheep in which several local investors lost considerable sums, according to Perrin and other 19th-century sources.

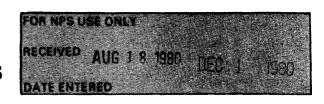
The two earliest structures in the district may date from this phase. The small one-story brick building now 817 Maxwell St. (Photo 24) has a brick elegantly inscribed "J.C. Cock" in its narrow Flemish-bond east wall. It was probably built for John Cock

#### 9 MAJOR BIBLIOGRAPHICAL REFERENCES

See continuation sheet.

			UTN	NOT VERTILU	
			APD	TACE MOT VEDICE	<u> </u>
10 GEOGRAF	HICAL DATA		TON	LAUL HOT YEMITE	
ACREAGE OF NO	MINATED PROPERTY Appro	ox. 24 ½ acı	<u>c</u> es		
UTM REFERENCE	S	,	•		
ZONE EAS C 1 16 7	STING NORTH 1 18 5 10 10 4 12 1	4 0,8,0 ING .14 1,0,5	ZONE E	ASTING NORTH	13 81410 ING 14 31315
	DARY DESCRIPTION	arcection of	Merino and	W. Maxwell Sts.; th	en eastward
along the sout	hern property li	ne of 370 Me	erino: then n	orth along the rear	property
lines of lots	on the east side	of Merino a	ind continuou	sly along the east	side of the
property at 62	28 W. High St. to	High St.; t	then southwes	t along the front o	f 628 and 630
W. High St.; t	then north, west,	and south a	round the pr	operty (already lis	ted on the
National Regis	ster of Historic	Places) at 7	O3 W. High S	t.; then southwest	along the
front of the 1	Ots at /10, /10,	CZZ W. DIET	I St. and alo	ng part of the nort	IDARIES Sheet)
	OTATES AND COOKITE	3101111012111	ILO OVENEAT TIN	3 STATE ON COOKIT BOOK	TDAMIES SILVEY
STATE		CODE	COUNTY		CODE
		2005	COUNTY	<del></del>	CODE
STATE		CODE	COUNTY		CODE
Zuconi ( pp.	ED A DED DY		·		
11 FORM PR	EPAKED BY				
NAME / TITLE		-7 772	_		
Walter E. Lang	gsam, Wrchitectur	al historia	<u> </u>	DATE	
	ette County Histor	ric Comm.		March, 1980	•
STREET & NUMBER		·		TELEPHONE	
253 Market St	reet			255-8312	
CITY OR TOWN				STATE	
Lexington		· · · · · · · · · · · · · · · · · · ·		Kentucky	-
12 STATE HI	STORIC PRESI	ERVATION	N OFFICER	CERTIFICATIO	N
	THE EVALUATED SIG	INIFICANCE OF	THIS PROPERTY V	VITHIN THE STATE IS:	•
NAT	IONAL		E	LOCAL X	
		,			:
•				eservation Act of 1966 (Publ	
	ires set forth by the Natio	•	legister and certify	that it has been evaluated	according to the
citteria and procede	ires section in by the ridio				*
STATE HISTORIC PE	RESERVATION OFFICER SIGNA	TURE /	sinal	- Wark	( see
Teline	Hato Hos	toric	Reserve	etion Africa	1-10-8c
OR NPS USE ONLY	Ľ			////	
I HEREBY CERTY	TY THAT THIS PROPERT	Y IS INCLUDED	IN THE NATIONAL	REGISTER // L	
AND BEST AND SOFT	MA- Un S-	A HETODIC DE	ECEDUATION	DATE /2·/	D
W. DINERIUM WILL	ICE OF ARCHIOLOGY AI	An uib intic th	EDERVAJIUN	1	


# NATIONAL REGISTER OF HISTORIC PLACES INVENTORY -- NOMINATION FORM



СО	NTI NUATION S	Woodward Heights	ITEM NUMBER	4 PAGE 2	
WEST	HIGH STREET		805	Jack Spence 805 W. High St. 40508	
628	E. Carroll 423 S. Broa	& Frances E. Hale dway 40508	809	Mae Fern Hale 346 Linden Walk 40508	
630		ene P. <sup>M</sup> cPheron Mill Road 40503	811	John B. Cooper 811 W. High St. 40508	
703	Dorothy Sau 703 W. High	nier Offield St. 40508		Josephine Koonz 567 W. Short St. 40508	
710	George Gumb 3337 Lansdo	ert wne Dr. 40502		Ronald & Carla Sutton Combs 762 Sherwood Dr. 40502	
717 719		of Transportation of Transportation	822	Amy W. & John T. Shannon estate of the above Lexington, Ky.	
718	•	ert wne Dr. 40502	828		
721		ilities Street 40507	831		
722	Charles E. 722 E. High	Boggs & Barton Simpson St. 40508		RFD #5 Nicholasville, Ky. 40356	
723	Kentucky Ut One Quality	ilities Street 40 <i>5</i> 07	832	Lucille Boggs c/o 1044 W. High St. 40508	
725	"	n	838	11 11	
727	"	•	835	James A. & Jack Collins 835 W. High St. 40508	
729	"	"	839		
731	D.H. Warren 731 W. High		841	839 W. High St. 40508  McKinley & Robert Elam	
733	Elzie C. & 733 W. High	Hazel V. Pitts St. 40508	041	Mt. Horeb Pike 40511	
7 <b>3</b> 5	"	"	843	J. Richard Oexmann 607 Elsmere Park 40 <i>5</i> 08	
801	u	n	844	Old H TIS - THE LOCAL	continued)
				· · · · · · · · · · · · · · · · · · ·	

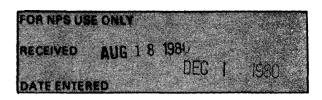
#### UNITED STATES DEPARTMENT OF THE INTERIOR NATIONAL PARK SERVICE

#### NATIONAL REGISTER OF HISTORIC PLACES **INVENTORY -- NOMINATION FORM**



CONTINUATION SHEET Woodward Heights ITEM NO	UMBER	4 PAGE 3
WEST HIGH ST. (Cont.)	304	William Griffin 1256 Colonial Dr. 40504
847 William C. & Betty Hall 3343 Keithshire Way 40503	308	Harold Cottrell 308 Madison Place 40508
848 O.B. McGray RFD #5 Nicholasville, Ky. 403 <i>5</i> 6	309	•
849 Patricia B. Gordon 1034 Castleton Way 40502	311	John & Jane Thurman 311 Madison Place 40508
852 William Bashford P.O. Box 4304 40544	312	Bob Kaftan 312 Madison Place 40 <i>5</i> 08
843 Patricia B. Gordon 1 1034 Castleton Way 40502	318	Verna Jacobs 111 Conn Terrace 40508
854 Robert Adams 1950 Pershing Dr. 40504	321	Zella Mills 327 Merino St. 40508
856 Henry N. Williams 856 W. High St. 40508	324	Verna Jacobs 111 Conn Terrace 40508
857 Gentry & Alice Gordon 1034 Castleton Way 40502	<b>3</b> 25	Ethel Davis 325 Madison Place 40508
8 <i>5</i> 9 " "	330	Mark & Lynn Grindon 330 Madison Place 40 <i>5</i> 08
864 William B. Bryant 864 W. High St. 40508	331	Paul Johnson & Tony Austin 331 Madison Place 40508
885-Department of Transportation 915	333	Charles D. Henry 613 Lakeshore Dr. 40502
902 Grocers Ice & Cold Storage Co. 609 E. Main St. Louisville, Ky. 40202	336	Thelma M. Sparks 336 Madison Place 40508
MADISON PLACE	340	J.C. Hendren 127 Idle Hour Dr. 40502
300 William Griffin 1256 Colonial Drive 40504	341	Charles D. Henry 613 Lakeshore Dr. 40502
303 " "	3 4	(complemed)


# NATIONAL REGISTER OF HISTORIC PLACES INVENTORY -- NOMINATION FORM



("Object hured)

CON	ITI NUATION SHE	Woodward Heights	ITEM NUMBER	4 PAGE 4
MADIS	SON PLACE (Cont.	.)	802	Bessie Marcum Price Rd. 40508
344	Pelikan Partner 4216 Rolling H		808	Margaret E. & Mary J. O'Connell 808 W. Maxwell 40508
349	David Swenson 349 Madison Pla	ace 40508	812	Lawrence W. Morton 1565 Wellesley Dr. 40504
3 <i>5</i> 2	Pelikan Partner 4216 Rolling H		817	Bruce D. Pederson 817 W. Maxwell 40508
355	" "		<b>Ω</b> 1 Ω	Lawrence W. Morton
3 <i>5</i> 6	Mary S. Courtne 356 Madison Pla		010	1565 Wellesley Dr. 40504
W. MA	AXWELL ST.	-	821	James Ham c/o Nannie Ham 331 W. Pablo
640	Louis E. & Nano 3491 Castleton			Lakeland, Fla. 33803
700	Elmer D. & Mich 700 W. Maxwell	nael D. Huskisson 40508	822	Paul E. & Evelyn Warden 822 W. Maxwell 40508
705		rton	823	Lawrence W. Morton 1565 Wellesley Dr. 40504
706	Mrs. Nina Mill: 706 W. Maxwell	S	826	Bruce W. Carey 334 Dudley Rd. 40502
711	Lawrence W. Mo: 1565 Wellesley		627	O.B. McRay RFD #5 Nicholasville, Ky. 40356
712	Joseph R. Diet 712 W. Maxwell		833	Lawrence W. Morton 1565 Wellesley Dr. 40504
7116	Lawrence W. Mo: 1565 Wellesley		834	Byron A. & Eloise M. Wiseman 999 Edgewater Dr. 40502
722	Margaret Melvil 722 W. Maxwell		837	Harold B. Kemper 3514 Maidstone 40503
<b>72</b> 6	Rosa Combs 726 W. Maxwell	40508	838	J.E. Richmond 838 W. Maxwell 40508

# NATIONAL REGISTER OF HISTORIC PLACES INVENTORY -- NOMINATION FORM



co	NTINUATION SHEE Woodward	l Heights ITEM NUMBER	4 PAGE 5
<u>W. M</u>	AXWELL ST. (Cont.)	341	Steve Pulliam c/o Pro Shop - Lexington Civic Center
841	Lawrence W. Morton 1565 Wellesley Dr. 40504		40508
MERI	NO STREET	342	James Butler & Elizabeth McMurtry 342 Merino 40508
314	Thomas Mayhugh 314 Merino St. 40508	347	Clyde Tucker c/o Jack Tucker 309 Jesselyn 40503
316	William Burchard 116 Mechanic 40508	348	Butler & McMurtry 342 Merino 40508
320	Lawrence W. Morton 1565 Wellesley Dr. 40504	351	August Bablitz 351 Merino 40508
321	Dr. George Gumbert 3337 Lansdowne Dr. 40502	3 <i>5</i> 2	Buzz Sawyer 352 Merino 40508
323	Carl Bryant 269 Melbourne Way 40503	355	Bruce Moore, Sr. 355 Merino 40508
324	Jim & Bill Howard c/o Howard & Howard lll Cheapside 40507	3 <i>5</i> 6	Vacant Lot - Housing Aid Corp.
327	-	360	Kemper & McLaine 3514 Maidstone 40503
328	James Treadway	364	John Cooper 811 W. High St. 40508
333	2210 Bahama Rd. 40504  Carl Bryant 269 Melbourne Way 40503	<b>3</b> 65	Steve Pulliam c/o Pro Shop-Lexington Civic Center 40508
334	Leslie Purvis 334 Merino 40508	367	Lutic May c/o Mrs. Barbara Osborne RFD #3 Box 352-4
337	Katherine Randolph 337 Merino 40508		Shelbyville, Ky. 40065
338	John Maloney 338 Merino 40508	368	Lawrence W. Morton 1565 Wellesley Dr. 40504

# NATIONAL REGISTER OF HISTORIC PLACES INVENTORY -- NOMINATION FORM

FOR NPS L	CE CINI	¥			7-11
RECEIVED	MC 1 8	1980			18 T
	יי מטן	ירו	-0 1	1000	
DATE ENT		, U	EC 1	1980	

CONTINUATION SHEET

Woodward Heights

TEM NUMBER 7

PAGE 2

Of interest are the few surviving old stable/coachhouses or garages, particularly the conspicuous brick one west of 722 High, with its attractive double doors (Photo 7); an imposing yellow brick stable behind 316-18 Madison Place, with a large dormer probably originally intended to provide access for hay storage (photo 16); and a pair of board-and-batten garages between Botherum and Maxwell St.

Few houses have been lost within the district, except for one on each block, and a few others on the north side of High Street where the Jefferson Street Viaduct, currently being replaced and enlarged, crosses the valley from West Main Street. Part of the ice company complex along the railroad tracks has been levelled, and several other houses have been replaced. On the whole, however, the rate of survival—in spite of the deteriorated condition of a number of the dwellings—has been remarkable for an area so near the downtown.

The houses are set fairly regularly quite close to each other and the street, but not oppressively so, and there are some ample sideyards and a few vacant lots to provide relief. Botherum itself is set back some distance from the street under sizeable trees, and its original front facing High St. has recently become more visible through the demolition of an interesting Shingle Style house to the north. There are other adequate plantings, and the area is increasingly well-maintained.

There are few intrusions within the district, the ice plant being an integral part of its original economic structure. A one-story recent cinderblock house (#305) is out of place on Madison Place, but adjacent to an early T-plan cottage of similar scale (311 Madison Place; Photo 17). The former fire station on the northeast corner of Maxwell and Merino is also in scale. A motel-like apartment block has replaced several cottages on the north side of High St. (#817-19). The recent office building at the corner of High and Merino is fairly compatible (Photo 6).

It must be admitted that a considerable proportion of the houses in the district have undergone alteration, mostly since World War II. A majority of the frame buildings has been re-sided and nearly all the original slate roofs have been replaced. Some of the original porches have been removed or replaced, although the number and quality of the surviving porches is one of the outstanding features of the district. Most of the brick surfaces (and stone trim) have been painted, with some fortunate exceptions, and the recent renovations have tended toward piquant color combinations on both frame and brick structures. There have been some attempts at authentic restoration, however, such as the removal of paint from the brick walls of the Williamson house (722 W. High St., which has also benefited from its owners' concern for authenticity in both interior and exterior detail; Photo 7), and the current reconstruction of the delightful two-story porch of 348 Merino St. (Photo 30). Overall, a remarkable number of original dwellings have survived with enough evidence in terms of ornament and material remaining to provide a basis for continuing rehabilitation.

Form No. 10-300a (Rev. 10-74)

## UNITED STATES DEPARTMENT OF THE INTERIOR NATIONAL PARK SERVICE

# NATIONAL REGISTER OF HISTORIC PLACES INVENTORY -- NOMINATION FORM

FOR NPS USE ONLY

RECEIVED AUG 1'8 1980

DEC | 1980

Woodward Heights Neighborhood Historic District Fayette County, Kentucky

CONTINUATION SHEET

ITEM NUMBER 7

PAGE 3

#### INTRUSIONS

710 W. High Street 817 W. High Street 305 Madison Place 370 Merino Street Office Building
Apartment Complex
Cinder Block House
Former Fire Station

# NATIONAL REGISTER OF HISTORIC PLACES INVENTORY -- NOMINATION FORM

for NPS USE O	NFA	1. J. A. J. Bio.
RECEIVE AUG 1	8 1980	
	DEA	1 1980
DATE ENTERED	ULU	1 1980

CONTINUATION SH

Woodward Heights

ITEM NUMBER 8

PAGE 2

(also spelled Cocke, Cocks, or Cox), who died in 1814. One of the early merchants of Lexington, he established what is claimed to have been one of the earliest flour mills in Kentucky on the Town Branch at Cox Street, a lane named for him that meets High Street near the intersection of Maxwell at the west edge of the district. The other early 19th-century building in the district is the fine Federal-style Watt-Saunier. House at 703 W. High Street, built about 1818 for ropemaker Henry Watt, who had his hemp factory adjacent. The house has been occupied since before the turn of this century by members of the Saunier family, long-time iron-workers (see National Register form; Photo 5; both these structures are shown on the ca. 1855 and 1871 bird's-eye views listed as Maps I and II).

In 1845 Charles Young, a "turner," bought a strip of land on the Patterson home tract, on the east side of Merino facing High Street, and built the one-and-a-half-story house in Greek Revival style (although its form is still Federal) at 628 W. High St. (Photo 4). In the same year prominent attorney and banker Madison C. Johnson bought several of the remaining Higgins lots amounting to about 36 acres to the west of Merino between High and Pine Streets as his "suburban" estate.

Here about 1850 (a datestone is labelled 1851) Johnson had the fascinating residence known as Botherum--supposedly after a character named "Counsel Botherum" in one of Fielding's plays (as yet unidentified) -- erected by local builder-architect John McMurtry. who included it in an 1887 list of the more prominent among his numerous works (see Maps I and II; Photo 19). It seems likely that Johnson himself, a cultivated man, played a part in the unique design of the house. Originally U-shaped, it combines Grecian, Roman, and Gothic elements in a picturesque congeries topped by a delicate wrought octagonal parapet, which is said to have provided Johnson, an amateur astronomer, with a platform for viewing the heavens. The house was surrounded by famous gardens, as well as at least one greenhouse shown in mid-19th-century views of the property. McMurtry and Johnson also remodelled the Cock outbuilding to face the open courtyard at the rear of the main house. A charming one-room frame structure with imitation rustication and quoins is also located at the southwest corner of the house; it is said to have housed a former slave of Johnson's who remained attached to him after emancipation: both of them played parts in James Lane Allen's once-famous story, "Two Gentlemen of Kentucky." which suggests that both became increasingly anachronistic, although in fact Johnson had a devoted circle of friends and was still president of the prosperous Northern Bank of Kentucky at his death in 1886.

Johnson's heirs sold the estate to J.C. Woodward, who had a farm named "Stonewall" on the Paris Pike and was possibly connected to Mrs. Eliza Brand Woodward, an intimate friend of Johnson's. The 1877 map shows a number of lots laid out along the west side of Merino and the adjoining south side of High, but only the house long occupied by dry-goods merchant John W. Appleton at the corner of the two streets seems to have been constructed. Just before his death Johnson sold the property just west of

## NATIONAL REGISTER OF HISTORIC PLACES INVENTORY -- NOMINATION FORM

FOR NPS	ISE ONLY	
	数 的复数多点 污点	
RECEIVED	AUG 1 8 1980	
	100 v 0 1000	DEO
		DEC 1 1980
DATE ENT	ERED	

CONTINUATION SHEET Woodward Heights ITEM NUMBER 8 PAGE 3

Appleton's to members of the Williamson family, lumber dealers who had extensive mills in the valley below. They erected in 1889 a matching (but inverted) pair of flamboyantly composed and ornamented residences, of which one, 722 West High, remains (Photos 1 and 7). Probably the climax of pre-Richardsonian residential architecture in Lexington, it has extraordinary pipelike brackets linking the elements of the angular composition of gables and bays, huge transomed double windows, and an elaborate porch; there are also dramatically overscaled interior features.

An 1887 map of the city shows the area labelled "J.C. Woodward, Woodward Heights," with "Park Place" (now Madison Place) already cut through. Woodward had already begun selling off individual properties around the main house, having had Maxwell St. continued west to High and Madison Place opened east of the house. (It was evidently also Woodward who had the courtyard of the Johnson house filled in to form a dining room and may have made other changes, such as raising a dome to a skylight in the impressive entrance hall probably originally lit from the courtyard.) Much of the property—extending north to High, east to Merino, and south to Pine St. (although Pine never developed as fully as the rest of the area)—was platted in fairly large lots in 1887. Some additions and changes, mainly of numbering, were made in 1890, leaving only the necessary land around the main house (Map III). The remaining lots were sold on April 11 and 12, 1890, as described partially in The Lexington Leader on April 11, before the sale was over. According to Simpson, Woodward, who had bought the property from the heirs for a little over \$18,000, reaped a total of over \$90,000 before leaving town to tend his investments in Nashville, Tennessee.

Several of the larger brick houses and perhaps a few of the smaller seem to have been built before the 1890 sale. Among this early group, which have low hipped roofs, rather simple massing, and mostly plain segmental-arched openings, but originally had fanciful turned, chamfered, and spindled Eastlake or Queen Anne woodwork in porches and brackets over canted corners, are 300, 316-18, 324, 330, and 336 Madison Place (Photo 15); the Hennessy/Bain House at 351 Merino, described in an interesting 1890 advertisement (Photo 28); and perhaps the Denton house at 822 Maxwell (Photo 25). Most of the area was built up by the turn of the century, with a few additions, particularly along the north side of High St. (the latter was not in the Johnson-Woodward property and may have been considered part of the Herlihy Subdivision, which extended northward down the hill to Manchester Avenue near the Town Branch, but forms an integral part of the district visually and geographically).

The larger and more elaborate houses built after 1890 tended to be along Madison Place facing Botherum with a few comparable examples at the ends of Madison on Maxwell and High Streets and on Merino. Many of these have a Richardsonian character, with rough stone lintels and sills, often segmental or round arches, and some turrets or other features breaking the skyline of the basically pyramidal roof. Largest and most elaborate of these is the house affectionately known in the neighborhood as "The Monster" at 802 Maxwell (Photo 23), which seems almost a deliberate display of Richardsonisn and Chateauesque features, including both stone and terracotta trim, with

# NATIONAL REGISTER OF HISTORIC PLACES INVENTORY -- NOMINATION FORM

FOR NPS L	SE ONLY		
		000	
RECEIVED	AUG 181		
DATE ENT	RED	DEC 1	1980

CONTINUATION SHEET Woodward Heights

ITEM NUMBER 8

PAGE 4

Romanesquoid columns and multiple arches. Nearby at 722 Maxwell is an intriguing but provincial house with a diagonal bay turning into a conical turret above the roofline, from which a chimney springs; it also has an interesting metal stair oriel on the west side. Opposite on the corners of Madison are the Byrns House with its varied gable treatments and volutes over the parlor windows (#356; Photo 21), and the pair of houses built by realtor B.F. Sawyer on the corner of the Botherum grounds, with window surrounds of graduated stones and quoins (#s 349 and 355; Photo 20). Other vaguely Richardsonian buildings are on the corner of High and Merino (Photo 4) and the grocerystore residence at Maxwell and Merino (Photo 22). Among the more interesting designs in the district is the two-story brick double-house at 816-20 High, half of which was originally occupied by important educator Massillon A. Cassidy (Photo 10).

From the start there were also frame T-plan cottages or larger houses along Merino, the west end of the district on High and Maxwell, and even one (#311) on Madison Place (see Photos 27, 29, 17). A number of these cottages, particularly Merino, had various extensions of the basic plan-type were elaborately trimmed. Perhaps the most appealing of these is at the northwest corner of Merino and Moloney's Alley; it was first occupied by John D. Walker, a vice-president of the Blue Grass Tobacco Co. (413 Merino; Photo 31). Later somewhat enlarged, it has an octagonal parlor with tall conical roof, surrounded by a delightful porch. Most of these cottages have late Italianate or High Victorian Gothic trim, with some Eastlake elements. On Madison and Merino (Photo 28) are also some larger two-story frame T-plan residences, including the very lavishly ornamented Hal Pettit Headley House at 344 Madison, which retains a fascinating spindled porch, several baywindows and an oriel, and an interior with remarkable parquet-bordered floors, many period mantels, and a dining room whose walls and ceiling are entirely panelled in unpainted tongue-in-groove siding (Photo 18).

The post-1900 larger houses tend to be somewhat simpler, with less wood trim and more compact compositions. Transitional are the two pyramidal-roof brick cottages at the ends of Madison Place: the Burger House at 726 Maxwell, whose Palladian dormer against the huge roof provides a focal point for Madison Place, and which sports fine interior woodwork, stained-glass, and an unexpected skylight over the central hall; and the more complex house at the southwest corner of High and Madison, whose corner turret, bays, and gabled dormers fit well the conspicuous site (Photo 8). Other more vertical townhouses, some with slightly Neo-Classical trim, are 312 and 331 Madison Place (Photo 14).

The north side of High St. and the western end of the south side, as well as the far west end of Maxwell, have a somewhat different character from most of the rest of the district, with short rows of more modest vernacular dwellings, many dating from the early 20th century. Three pyramidal-roof cottages at the north end of Madison Place belong to the type promoted by the Combs Lumber Co. (Photo 9); others are

# NATIONAL REGISTER OF HISTORIC PLACES INVENTORY -- NOMINATION FORM

FOR NPS USE	ANIE	150
	A. 一直的 在 10 mm	<b>16. 为自共共主</b>
RECEIVEDAUG	1 8 1980	
	DE(	) I 1980
NAME PARTICIPATE		
DATE ENTERED	A Property of the state of	Teracon Carlos and

CONTINUATION SHEET Woodward Heights ITEM NUMBER 8 PAGE 5

standard T-plans. On the high south side, among a few earlier large brick and frame residences (Photo 11), are several fairly intact and well-designed gambrel-roofed or "Dutch Colonial" houses from the first decade of the century (Photo 11). On Madison near Botherum are two yellow brick houses dating from the 1910s (Photo 17), and several standard wirebrick bungalows and duplex apartment buildings filled in gaps on Merino (Photo 26) and Maxwell.

There have been several non-residential structures and uses in the district, and some related buildings remain, including the former grocery-residence at Maxwell and Merino (Photo 22). The triangle of land between Maxwell, Cross (sometimes spelled Crost), and Combs Avenue along the railroad tracks was the location of several industrial facilities, including the Jones & Denton lumber yard, several of whose owners lived in the area, and at one time the Combs Lumber Co. (several members of the Combs family also lived on Maxwell), and eventually the Lexington (later Southern) Ice Company. Two of the ice company's structures survive at 848-54 Maxwell St.--a long, low stone and brick structure, built before 1919--and the ca. 1934 plant at Cross and Moloney's Alley (see Photo 3). Conspicuously situated, these industrial buildings are slated for adaptive use.

There have also been a few other educational and other institutions in the district. A new house at 818 W. Maxwell was labelled "Associated Charities" on the 1907 Sanborn map, and a cottage perhaps to be identified with the present 833 Maxwell was listed as "Professor J.M. Scott's School" in the early 1890s. At the turn of the century the Young house (628 High) apparently also served as the kindergarten for the Dudley School at Mill and Maxwell. The Appleton and former Williamson house at High and Merino were linked to form an "Old Ladies' Home", replaced not long ago by a fairly compatible two-story office building of glass and concrete with an extruded metal screen harmonizing with the surrounding trees (Photo 6).

A post-World War I building at the northeast corner of Merino and Maxwell was for some time a fire station. Several of the residences in the area, particularly along Madison and High Streets, have served other institutional (church-related) purposes, rather to their physical detriment, until recently.

The Campbell Memorial Chapel, an off-shoot of the Second Presbyterian Church, was donated in the early 1890s by William R. Campbell, another lumber man who lived in the area, as a memorial to his wife. Located near the intersection between High and Maxwell Streets, it was replaced by a filling station, which has in turn recently been levelled, as have some of the warehouses and other industrial buildings to the west of the district near the Versailles Road Viaduct over the area known as Irishtown and Davis Bottom.

# NATIONAL REGISTER OF HISTORIC PLACES INVENTORY -- NOMINATION FORM

FOR NPS	USE ON	<b>Y</b> 314	e i		
RECEIVED	Aug	19 1	300 F		
NE CEIVEL		A U 1.	70U [	IEC 1	1980
DATE ENT	ERED				200

CONTINUATION SHEET Woodward Heights ITEM NUMBER 8 PAGE 6

The Woodward Heights (or Botherum) area seems to have had a special socio-economic character, at least from its original development about 1890 until well after the turn of the century. Although the range of affluence must have been wide, from wealthy to modest, the occupations were perhaps more limited. There seem to have been almost no members of professions, in terms of the law and medicine, such as are found in such concentrations in the Northside, although there were some educators, no doubt because of the relative proximity to the University of Kentucky. There were few or no bankers, except perhaps for members of the prominent Bain family who had a number of houses in the area.

There were, however, many prosperous merchants, both retail and wholesale, and a number of industrialists. The latter were concentrated in the tobacco and other farm-related businesses, particularly in supplying tobacco hogsheads. Most frequent were lumber dealers, including the Williamsons, whose mansions at 718 and 722 W. High obviously displayed the skills of their yards, located below in the valley between High and Main Sts.; Jones & Denton mentioned above, whose yards were also nearby; William Campbell (344 Madison; later 721 W. Pine) and his partner J.W. Hodges (722 Maxwell), and Frank F. Waller (346 Madison), who later acquired their business; and J.T. Jackson (344 Merino). A surprising number of grocers also lived in the area, ranging from the largest wholesalers to the proprietors of small corner groceries in the neighborhood or nearby. Several among the more modest occupants were involved with the railways that surrounded the area on several sides. There were a number of horsemen and farmers, perhaps some of them retired, including members of the well-known Headley and Curtis families (344 Madison and 802 Maxwell, respectively), and Robert L. Baker (316-18 Madison).

Another striking feature of the early development of Woodward Heights is the close relationship of many of the residents in terms of both family and business association. Several of the latter have been mentioned, and there are other examples, such as at least two members of the Spencer and Watkins firm who manufactured and sold boots and shoes (Watkins was the son-in-law of architect John McMurtry). The famous horseman Hal Pettit Headley lived in the fancy frame house at 344 Madison for a few years after his marriage to Mattie Lee Byrns, daughter of grain dealer Robert Byrns, who lived at the northeast corner of Madison and Maxwell (then next door; 352 Madison).

Others moved around several times within the district, such as popular druggist Henry M. Hubbard, who lived nearby before building himself the yellow-brick house at 325 Madison Place, and Calvert T. Roszell, who lived at 333 Madison and later at Botherum, and whose parents had lived at 711 Maxwell (the father, S.S. Roszell, was deputy sheriff of Fayette Co. and long-time manager of the Kentucky Singer Sewing Machine Co.).

## NATIONAL REGISTER OF HISTORIC PLACES INVENTORY -- NOMINATION FORM

FOR NPS U	SE ONLY			
RECEIVED	<b>第</b> 2000年 20	1980		
RECEIVED			1 198	<b>)</b>
DATE ENTE	RED	DEC		) <b>U</b>

CONTINUATION SHEET Woodward Heights ITEM NUMBER 8 PAGE 7

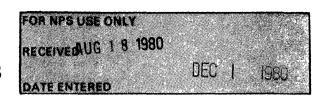
Calvert T. Roszell also married into the Bain family, who provide the most ubiquitous example of this kind of family propinquity. They were descended from Patterson Bain, one of the most prosperous pioneer merchants of Lexington, best-known as a hat manufacturer. (His hat business may in fact have been carried on by the Hiram Shaws, who lived for almost 30 years in the late 19th century in the Young house at 628 W. High, and may also have been connected by marriage.) Among the Bains who lived in the district were popular temperance lecturer (also a farmer and banker), Col. George Washington Bain, for whom the large 1888 house at 316-18 Madison Place was built, and later at 333 Madison; his sons, banker and auctioneer George A. at 347 Merino, and Harvey W., at 351 Merino; and his daughter Anna Roszell. Other connections may emerge as deeds and directories are scrutinized further.

Among the first residents of Woodward Heights were the Rev. Robert T. Mathews and his family. A popular pastor of the Central Christian Church, he was responsible for the erection of the present magnificent Richardsonian Romanesque Church on East Short St. There seem to have been few other clergymen in the district, however, although among professors at the University of Kentucky were Merry (probably Meriwether) L. Pence (364 Merino), professor of physics, and Joseph Morton Davis, professor of mathematics (340 Madison), Massillon A. Cassidy, long-time superintendent of Fayette County education, has already been mentioned (320 High). (The specific occupations and other information on the earlier residents of the district can be traced on the individual state survey forms.)

Several of the tradesmen who lived in the district at the turn of the century were active in local politics, and at least one, J.E. Cassidy (368 Merino), became mayor; during his "progressive" administrations before World War I, according to Kerr, he was responsible for the viaducts that connected High Street in the district to Main Street and other northwestern roads, as well as other public works.

There are many recent new owner-occupants in the area, who have formed a very active neighborhood association, which includes some of the older residents. In the last couple of years multiple-unit absentee and institutional ownership have in general been replaced by owner occupancy and reduction in the number of living units per building. Renovation and restoration have been attempted in a number of instances, abetted by an overall awareness of the improvement of the neighborhood as a whole, which may soon again become one of the most desirable, attractive, and well-maintained, as well as conveniently located, architecturally rich, and identifiable neighborhoods in the city.

## NATIONAL REGISTER OF HISTORIC PLACES INVENTORY -- NOMINATION FORM



CONTINUATION SHE

Woodward Heights

ITEM NUMBER

PAGE 2

Fayette County Deed and Will Books.

Sanborn Insurance maps and other 19th-century maps and views.

City directories; additional information supplied by the Botherum Neighborhood Assoc.

Allen, James Lane. Flute and Violin and Other Tales. New York: Harper & Bros., 1891.

Biographical Encyclopedia of Kentucky Dead and Living Men of the 19th Century. Cincinnati: J.M. Armstrong & Co., 1878.

Bodley, Temple, and Wilson, Samuel M. History of Kentucky (4 vols.). Chicago, 1928.

Bower, William Clayton. <u>History of Central Christian Church</u>, <u>Lexington</u>, <u>Kentucky</u>. St. Louis: The Bethany Press. 1962.

Dunn, C. Frank. Old Houses of Lexington, Kentucky. Unpublished manuscript, Kentucky Historical Society, Frankfort, Ky., 1930-50.

Johnson, E. Polk, ed. A History of Kentucky and Kentuckians. 3 vols. Chicago and New York: The Lewis Publishing Co., 1912.

Kerr, Judge Charles, ed. <u>History of Kentucky</u> 5 vols. Chicago and New York: The American Historical Society, 1922.

Lancaster, Clay. Ante Bellum Houses of the Bluegrass. Lexington: University of Kentucky Press, 1961.

Lancaster, Clay. <u>Vestiges of the Venerable City</u>. Lexington: Lexington-Fayette County Historic Commission, 1978.

Perrin, William Henry., ed. <u>History of Fayette County</u>. Chicago: O.L. Baskin & Co., 1882.

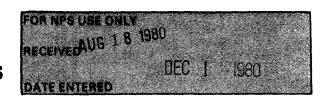
Ranck, George W. A Review of Lexington, Kentucky, as She Is. New York: John Lethem, 1886.

Sanders, The Rev. Robert Stuart, DD. <u>History of the Second Presbyterian Church</u>, <u>Lexington</u>, <u>Kentucky</u>, of the United <u>Presbyterian Church in the U.S.A.</u>, 1815-1965. Lexington: Second Presbyterian Church, 1965.

Form No. 10-300a (Rev. 10-74)

UNITED STATES DEPARTMENT OF THE INTERIOR NATIONAL PARK SERVICE

# NATIONAL REGISTER OF HISTORIC PLACES INVENTORY -- NOMINATION FORM



CONTINUATION SHEI Woodward Heights ITEM NUMBER 9 PAGE 3

Simpson, Elizabeth. <u>Bluegrass Houses and Their Traditions</u>. Lexington: Transylvania Press, 1932.

Staples, C.R. The History of Pioneer Lexington 1779-1806. Lexington: 1939. Reprinted by Lexington-Fayette County Historic Commission, 1973.

Wooley, Carolyn Murray. The Founding of Lexington, 1775-1776. Lexington: Lexington-Fayette County Historic Commission, 1975.

Form No. 10-300a (Rev. 10-74)

> UNITED STATES DEPARTMENT OF THE INTERIOR NATIONAL PARK SERVICE

#### NATIONAL REGISTER OF HISTORIC PLACES **INVENTORY -- NOMINATION FORM**

FOR NP	USE OF	ILY .			1000
RECEIVE	AUG	181	980		
TECEIVE		Olas Silver			
DATE EN	ITERED		tt. [	1980	

**CONTINUATION SHEET** 

Woodward Heights TEM NUMBER 10

PAGE 2

side (facing High St.) of 300 Madison Place; then northwest along the east side of the property at 731 W. High St.; then along the very irregular rear boundary lines of the properties on the north(west) side of High St. to Cox St. and along the (south)west side of the property at 859 W. High St.; then southwest around the property at the acute-angled intersection of High and Maxwell Sts. and continuing in a curved line in a southeasterly direction to include the structure at 848-54 W. Maxwell St. to Cross St.; then south along the west side of the property at 408-412 Cross St. to the corner of Moloney's (or Maloney's) Alley; then along the rear property lines of the lots on the south side of Maxwell to Merino St.; then northward to Maxwell, including 413 Merino at the northwest corner of the alley, to the point of departure.

Form No. 10-300a (Rev. 10-74)

### UNITED STATES DEPARTMENT OF THE INTERIOR NATIONAL PARK SERVICE

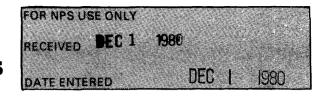
## NATIONAL REGISTER OF HISTORIC PLACES INVENTORY -- NOMINATION FORM

Woodward Heights Historic District Fayette County, Kentucky

**CONTINUATION SHEET** 

ITEM NUMBER

PAGE



#### **ADDENDUM**

#### # 8 Statement of Significance

The Woodward Heights Neighborhood includes a fairly complete spectrum of 19th- and early 20th-century Lexington residential architecture, particularly at the turn of the century. The record begins with the diminutive J. C. Cock building (perhaps originally a mill office) and continues through the 1817 Federal-style Watt-Saunier House and the rather plain Greek Revival Charles Young House (see below). itself is one of the first truly eclectic architectural landmarks in Lexington. combining Greek or Classic Revival, Italianate, and Gothic elements in a unique pastiche. The remainder of the area is rich in examples of domestic architecture over a fairly broad socio-economic range, from high-style to modest vernacular, erected from about 1890 until shortly after World War I. These include various combinations of Richardsonian Romanesque, later Shingle Style, Queen Anne or Eastlake, and early Arts and Crafts and Georgian Revival style phases. are among the most lavish and characteristic of their kind in the city; others are modest in scale but elaborately ornamented, perhaps reflecting the high proportion of lumber dealers, constracors, and members of the building trade who lived in the area at the turn of the century. Although a number of porches and other trim have been lost, there remains a good deal of wood porch ornamentation and variegated siding, as well as some striking use of brick and stone trim, much of it provincial but distinctive in character. From the period of World War I are several bungalows and yellow-brick Colonial Revival houses, all compatible in scale with their neighbors. This is also true of the few non-residential structures, which include the former ice manufacturing and storage buildings (now being renovated as workshops) on a long-time industrial site in the southwest corner of the district, as well as the recent office building at High and Merino streets.

#### # 10 Verbal Boundary Description

The district begins at the intersection of Merino and W. Maxwell streets; then eastward along the southern property line of 370 Merino; then north along the rear lines of lots on the east side of Merino and continuously along the east side of the property at 628 W. High St. to High St.; then southwest along the front of 628 and 630 W. High; then north, west, and south around the property (already listed on the

Form No. 10-300a (Rev. 10-74)

### UNITED STATES DEPARTMENT OF THE INTERIOR NATIONAL PARK SERVICE

# NATIONAL REGISTER OF HISTORIC PLACES INVENTORY -- NOMINATION FORM

FOR NPS USE ONLY
RECEIVED DEC 1 1980
DATE ENTERED DEC 1 1980

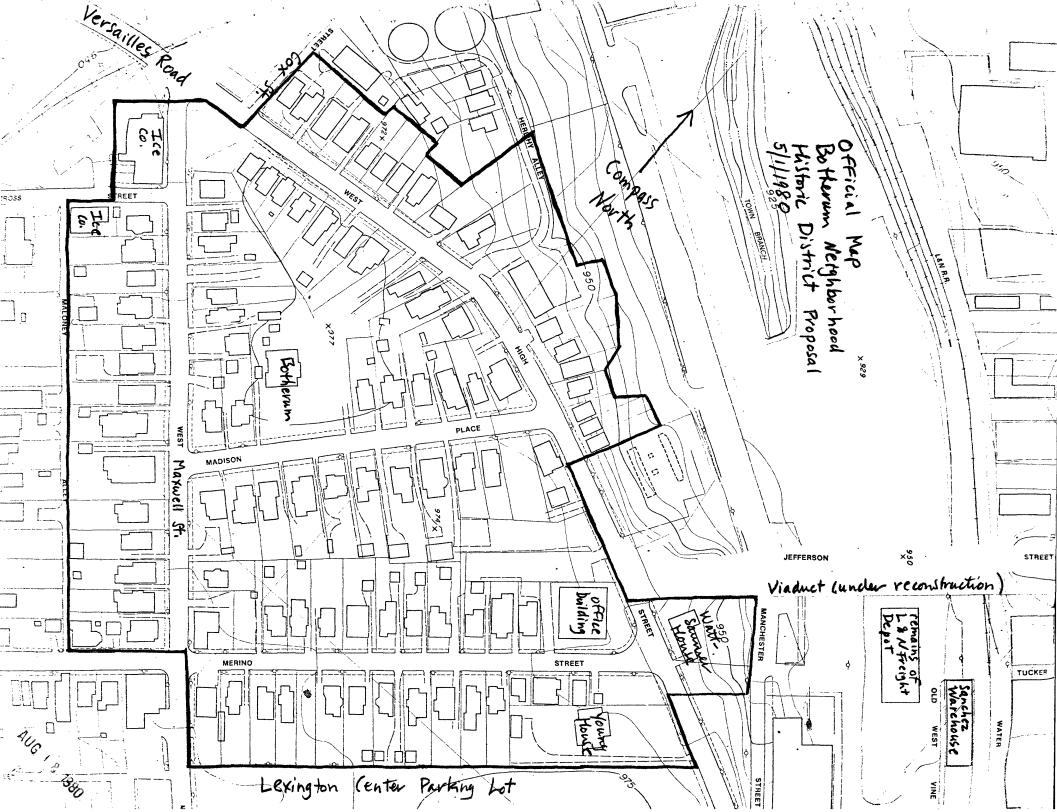
Woodward Heights Historic District Fayette County, Kentucky

**CONTINUATION SHEET** 

ITEM NUMBER

PAGE 2

National Register of Historic Places) at 703 W. High; then southwest along the front of the lots at 710, 718, 722 W. High and along part of the north side (facing High) of 300 Madison Place; then northwest along the east side of the property at 731 W. High; then along the very irregular rear boundary lines of the properties on the north(west) side of High to Cox St. and along the (south)west side of the property at 859 W. High; then crossing W. High to the east side of High, proceeding south to the intersection of High with Maxwell; crossing W. Maxwell to a point 10' west of the northwest corner of the Ice Storage Co. building (848-54 W. Maxwell); then proceeding south to a point 10' from the southwest corner of the building; turning east and extending across Cross Street to the north side of Maloney Alley to Merino Street; then north along the west side of Merino to the point of beginning.



Woodward Heights Neighborhood Historic District Lexington Fayette Kentucky

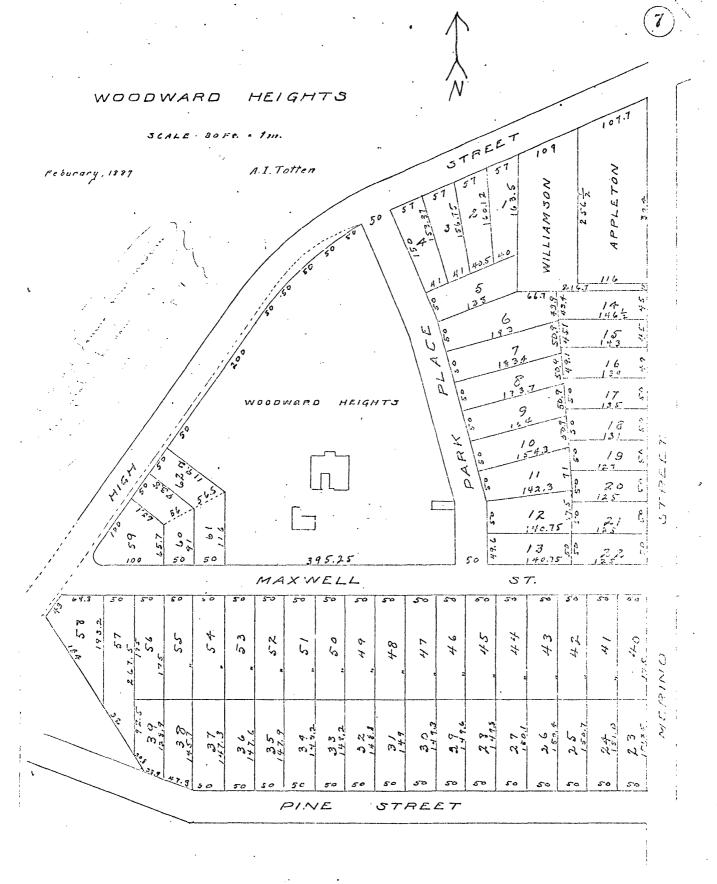
Map V - Detail of Planning Commission Map showing boundaries of district.

Date: 1976

Scale: No scale (reduced)

- 60 - 113

4



State of Kentucky

Tayotti Comby

Theo. Famin clark of the County Court of the County Court of the County and south of the fairning plat was this day produced in one office by the resolution. In mandered to be recorded to be recorded.

There appear the name for four duly recorded this and they

LUG 18 1980

Map III

Woodward Heights Neighborhood Historic District

Lexington Fayette Kentucky

Original plat map of Woodward Heights Subdivision

Scale - unknown Date - 1887

DEC 1 1980

