

United States Department of the Interior

NATIONAL PARK SERVICE 1849 C Street, N.W. Washington, D.C. 20240

The attached property, the Sandy Creek Bridge in Coos County, OREGON, reference number 79002051, and part of the Oregon Covered Bridges Thematic Resource, was listed in the National Register of Historic Places by the Keeper of the National Register on 11/29/1979, as evidenced by the FEDERAL REGISTER/WEEKLY LIST Vol. 45 number 54, notice of Tuesday, March 18, 1980, page 17474. The attached nomination form is a copy of the original documentation provided to the Keeper at the time of listing.

Keeper of the National Register of Historic Places

2-2-10

Date

THEMATIC GROUP NOMINATION OR IN COVERED BRIDGES

Bridge Name and Number <u>Sand</u>	y Creek Bridge, Index No. 4
County Coos	
Stream or River Sandy Creek	
Location Sandy Creek Road,	off Highway 42 at Remote, 31 miles west of Roseburg
SE¼ NW¼ Sec.33, T	.29S., R.10W., W.M.
Zone 10, E427460	N4761740 Sitkum Quadrangle
for the distance bet	on Full width of road right-of-way ween abutments and ten feet additional ining in all approximately 4800 square feet.
Present Owner Coos County	Board of Commissioners
Coos County	Courthouse
Coquille, O	R 97423
Date of Construction 1921	
Description of Bridge	
Length of span	60 feet
Truss type	Howe truss
Cladding	Board and batten; partially open side walls with flared, boxed bases.
Roofing	Shingled gable roof
Decking	Wood
0.51 3.5 5 5 5	Sogmental nertal anches. Truck alements revealed

Other salient features Segmental portal arches. Truss elements revealed in ribbon openings above deck, either side elevation. Housed buttresses flank portals at either end. False beams exposed at gable ends.


Once the main crossing for State Highway 42 at Remote, the bridge was by-passed in 1949. Today it is closed to traffic. Both approaches have been removed. Present use: foot bridge to private residence.

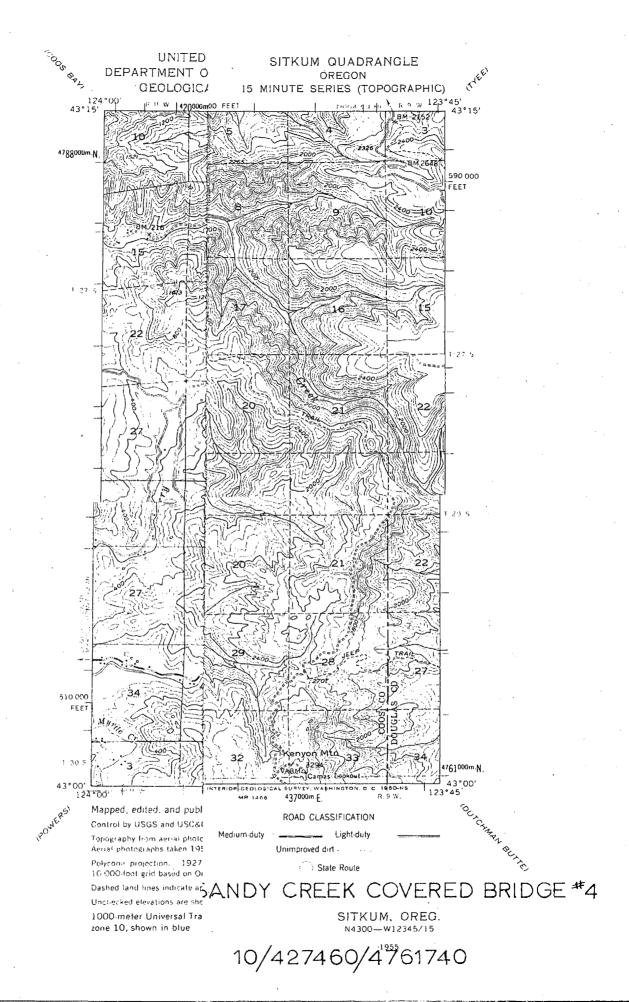
Legal description is included in the appropriate County Road Department right-of-way files and County Deed Records.

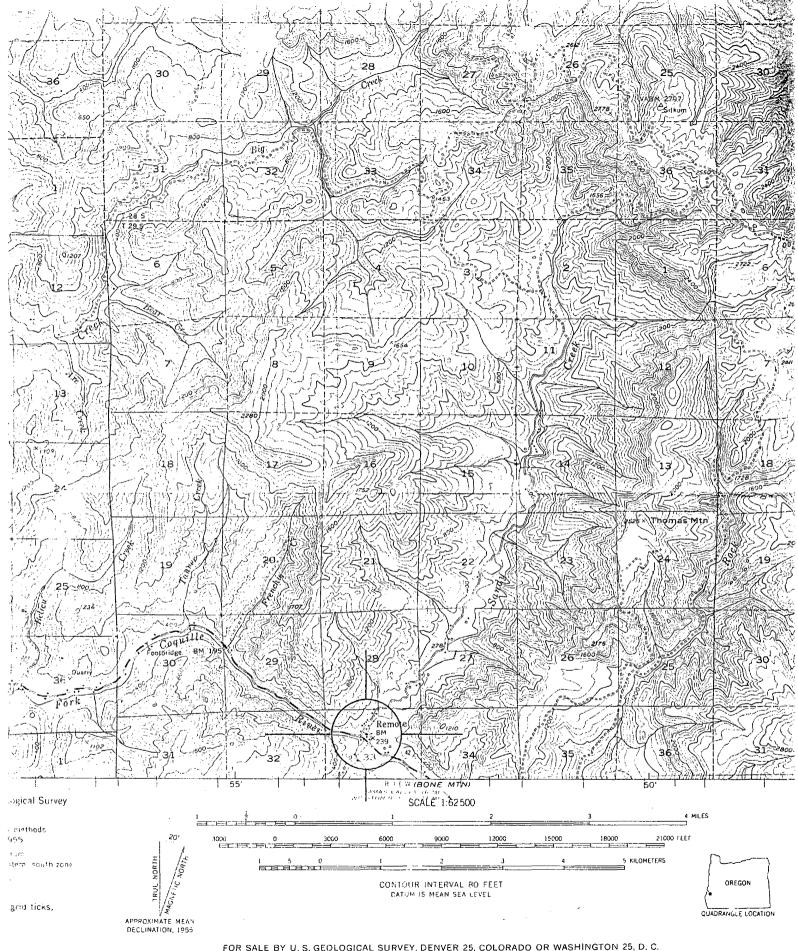
Information based on following sources: Statewide Inventory Form prepared by Stephen Dow Beckham, 1976. Typescript on Oregon Covered Bridges by Nick and Bill Cockrell, 1977.

Bridge Index No. 4
Sandy Creek Covered Bridge
Vicinity of Remote
Coos County, Oregon
South West Elevation

Stephen Dow Beckham Photo, 1976 History Department Lewis and Clark College 615 SW Palantine Hill Road Portland, OR 97219







FOR SALE BY U.S. GEOLOGICAL SURVEY, DENVER 25, COLORADO OR WASHINGTON 25, D. C. A FOLDER DESCRIBING TOPOGRAPHIC MAPS AND SYMBOLS IS AVAILABLE ON REQUEST

Sandy Creek (Remote) Bridge

Stream: Sandy Creek

Built: 1921

World Guide No.: 37-06-09

T29S R10W S33 Length: 60 feet

Truss: Howe

The Sandy Creek covered bridge carried traffic on Oregon Highway 42 until it was by-passed in 1949. The Sandy Creek Bridge is considered short in comparison with other covered bridge on Oregon highways. The 60-foot span is strengthened by two crossed Howe truss members on each chord, a rarity in short covered trusses. An additional interesting aspect of the bridge is the use of large-framed windows on both sides of the structure, maximizing the illumination of the bridge interior.

The bridge is in relatively poor condition. Both approaches have firtually been removed, and no maintenance has been performed since the span was by-passed. Portal boarding is missing, roof supports are cracked and the roof is in need of repair.

The community of Remote received its name, it is believed, because of its isolation.

TO GET THERE:

Travel east of Rosebug, 31 miles on Highway 42 to Remote. The Sandy Creek covered bridge is located a stone's throw north of the concrete bridge which replaced it.

Covered Bridge Inventory

Name: Sandy Creek Covered Bridge

Location: Coos County

Nearest Town: Remote

Ownership: coos county

Road and Stream: Sandy Creek Road just off Highway 42 Sandy Creek

Dimensions: Approximately 24' wide, 24' high, 60' long

Type Howe Truss

Year Built and Builder:

Existing Setting:

Brush and vegetation along banks - hills in background. No access from Sandy Creek Poad, but toothridge to residence beyond. 15' above stream

Description of Bridge:

Rounded portal - Flared side Frames - False doors
Three-dimensional, decorative squares on portal Frame
in three locations (see pictures)

Wooden batten siding -open sides between trusses False beams at top in front under root

Condition:

Good except for missing boards over portal Trusses, chords and stringers sound Fluoring good

Status:

on far side. No longer on highway or road.

Historical Significance:

Coos County's only correred highway bridge
6nly four in Oregon are older and one other as old

Other covered Bridges in the County: Salmon Creek Corered Bridge R.R. Span - Powers

Contacts

Files: Remote Section, Highway 42 Project

	Orego Itate Parks, Salem, 97:111
	County Coos
	Theme
	Name (Common) Sandy Greek Covered Bridge
	(Historic) (same)
	Address Remote, Uregon
	(near Highway 42)
	Present Owner Coos County
	(Address) Coquille, Oregon
	Original Use Bridge
	Date of Construction 1921
Physical description of property and stat	ement or historical significance:

The Sandy Creek Covered Bridge is a span of sixty feet which was once the main bridge for Highway 42 over Sândy Creek at Remote, Oregon. The bridge has a shingled, gable roof and a vertical board and batten exterior which is flared at the base. The north and south elevations are open for lighting. The approaches on the east and west ends have been removed and the roof is in poor condition.

The truss arrangement is as follows:

Continue back if necessary

Recorded by <u>Stephen Dow Beckham</u> Date 21 July 1	976Sources Consulted:
For Oregon State Historic Preservation Office N E Please enclose map TownshipS RangeW Sec	"Oregon Covered Bridges," MS Typescript, Oregon State Highway Division, April, 1973. tion
	(over)

Sources:

Matthews, Courtland. "Our Vanishing Covered Bridges," <u>Oregon Journal</u>, Jan. 3, 1954, pp. 10-11M, photo.