# NATIONAL REGISTER OF HISTORIC PLACES CONTINUATION SHEET

Sec	tion Page			
	SUPPLEMENTARY LISTI	NG RECORD		
	NRIS Reference Number: 09001183	Date Listed: 1/4/2010		
	Scenic Bridge Property Name	<u>Mineral</u> <u>MT</u> County State		
	Montana's Historic Steel Truss Bridges Multiple Name	s MPS		
	This property is listed in the National Register of Historic Places in accordance with the attached nomination documentation subject to the following exceptions, exclusions, or amendments, notwithstanding the National Park Service certification included in the nomination documentation.			
h	Signature of the Keeper Date	1/4/20/0 te of Action		
	Amended Items in Nomination:			

### **Classification:**

The Number of Contributing Properties Previously Listed should read: 0 [This refers only to resources within the nominated boundaries of this property not to other bridge locations associated with the MPS context.]

These clarifications were confirmed with the MT SHPO office.

DISTRIBUTION:

National Register property file Nominating Authority (without nomination attachment)

### United States Department of the Interior

National Park Service

# National Register of Historic Places Registration Form

183

NOV 2 0 2009

This form is for use in nominating or requesting determinations for individual properties and districts. See instructions in National Register Bulletin, How to Complete the National Register of Historic Places Registration Form. If any item does not apply to the property being documented, enter "N/A" for "not applicable." For functions, architectural classification, materials, and areas of significance, enter only categories and subcategories from the instructions. Place additional certification comments, entries, and narrative items on continuation sheets (NPS Form 10-900a).

1. Name of Property		· · · · · · · · · · · · · · · · · · ·	•
Historic name <u>Scenic Bridge</u> Other names/site number 24MN304, MDT No. L310	12000±08001		- Address
	12000+06001		
2. Location			
street & number Milepost 0 on old US Highway 10 We	est		not for publication
city of town Four miles east of Tarkio		🛛	vicinity
State Montana code MT county	Mineral code	061 zip	code <u>59872</u>
3. State/Federal Agency Certification			
As the designated authority under the National Histor	ic Preservation Act. as amer	nded.	
I hereby certify that thisx_ nomination requestandards for registering properties in the National Reprofessional requirements set forth in 36 CFR Part 60	st for determination of eligibil egister of Historic Places and	ity meets the	
In my obinion, the property _x_ meets does no property be considered significant at the following level ional statewide x local Signature of certifying official Title	el(s) of significance:  11 12  Date  MUNTANA S	2009 TATE HK70Hu leral agency and b	CPHERYTHON OFFICE
In my opinion, the property meets does not meet the Nation	nal Register criteria.		
Signature of commenting official	Date		
Title	State or Fed	leral agency and t	bureau
4. National Park Service Certification			
I, hereby, certify that this property is:	Signature of the Keeper		Date of Action
entered in the National Register	SPR/fr	- 1/	4/2010
determined eligible for the National Register	/_	Market Ma	
determined not eligible for the National Register			
removed from the National Register			
other (explain:)			

Scenic Bridge Name of Property			Mineral County and State	
	.,	County and State		
5. Classification		-		
Ownership of Property (Check as many boxes as apply)	Category of Property (Check only one box)		ources within Prop	
private public - Local public - State public - Federal private  Name of related multiple pro (Enter "N/A" if property is not part of a		1 Number of contisted in the Nat	Noncontributing  0 tributing resourcestional Register	buildings sites structures Objects buildings Total
Montana's Historic Stee	el Truss Bridges		9	
6. Function or Use				
Historic Functions (Enter categories from instructions)		Current Function (Enter categories fro		
TRANSPORTATION/Road-re	elated (vehicular)=	TRANSPORTATION/Road-related (vehicular)=		
Bridge	Bridge		,	
7. Description				
Architectural Classification		Materials		
(Enter categories from instructions)		(Enter categories fro	,	
OTHER: Pratt Deck Truss		foundation: St		
		roof:		
		other: Steel, co	oncrete, asphalt	

Scenic Bridge	
Name of Property	

Montana's Historic Steel Truss Bridges MPS

### **Narrative Description**

(Describe the historic and current physical appearance of the property. Explain contributing and noncontributing resources if necessary. Begin with **a summary paragraph** that briefly describes the general characteristics of the property, such as its location, setting, size, and significant features.)

### **Summary Paragraph**

The Scenic Bridge consists of one contributing structure: a riveted Pratt deck truss that was constructed in 1928. The bridge consists of three spans resting on reinforced concrete abutments and piers. It is 421 feet in length and 25 feet wide. There are four steel stringer approach spans. The bridge crosses the Clark Fork River on an old alignment of US Highway 10 about four miles east of the community of Tarkio near the mouth of the Alberton Gorge. The bridge retains integrity of workmanship, design, and feeling and the setting has not significantly changed since the structure's construction in the late 1920s. It was the last deck truss bridge of this design built by the Montana Highway Department.

### **Narrative Description**

The Scenic Bridge is located in the Clark Fork River valley of northwestern Montana. The bridge crosses the Clark's Fork about four miles east of Tarkio and ten miles west of Alberton in Mineral County. The bridge is located in the magnificent Alberton Gorge. The gorge is a deep, rock-bounded notch cut into Belt Supergoup sedimentary rocks between Alberton and Tarkio. The gorge is composed of Precambrian Belt Supergroup sediments deposited more than 1.5 billion years ago. Nearby Interstate 90 is situated atop the old valley floor where it widens out to form a long narrow valley between the Bitterroot mountains and the Nine Mile Divide. The valley is grassy and is bordered by dense stands of conifer trees. The rolling terrain is now utilized primarily for cattle grazing and some hay production. The bridge carries old US Highway 10 across the Clark Fork River. Although bypassed by Interstate 15 in 1960, it continues to provide a crossing for local residents and the hordes of anglers, rafters, and kayakers who utilize this area.<sup>1</sup>

The Scenic Bridge is a seven-span, riveted steel Pratt deck truss structure. Four of the spans are steel stringer approach spans. The bridge rests on concrete abutments and piers. The bridge is 421 feet long and consists of four 19-foot steel stringer approach spans, two 77-foot deck truss spans, and a 191-foot steel deck truss main span. The bridge is 25 feet wide with a roadway width of 24 feet. Located in the spectacular Alberton Gorge of western Montana, the deck of the bridge is situated about 104 feet above the average level of the Clark Fork River. A Milwaukee Road Railroad bridge passes 15 feet above one of the 77-foot span of the Scenic Bridge further adding to the picturesque appearance of the bridge in a spectacular river gorge. The substructure of the bridge consists of two reinforced concrete open hammerhead-type abutments and six reinforced concrete piers. All are solid structures with two extended cylindrical caps upon which the trusses rest. Each pier consists of two concrete columns connected by a concrete web wall. Each pier has a cylindrical extended cap.

The bottom chords of the deck truss spans are riveted channel sections with batten plates, while the upper chords are laced channel sections with batten plates. The vertical end posts of each span are laced channel sections. All other vertical posts and the diagonal members are riveted angle sections. The vertical posts on the end spans are shorter to give the deck truss a chamfered appearance. The lateral bracing system of each span consists of two lateral struts comprised of laced angle sections with crossed angle section sway braces riveted to the vertical posts by steel gusset plates. The deck is supported by riveted trapezoidal steel I-beam floor beams located at each of the panel points. Five lines of steel I-beam stringers are riveted by angle sections to each floor beam for a total of four sets of stringers on the span (total 20 I-beam stringers.). The deck overhangs the floor beams by 2 feet 6 inches. The deck consists of concrete slabs that are 7½ inches thick. Raised concrete curbs flank the deck. The curbs are 8 inches wide and raised 10 inches above the level of the deck. The ends of the main span rest on cast steel rocker bearings bolted to the caps of Piers Nos. 2 and 3. Steel W-beam guardrails flank the deck.

Each of the four approach spans are 19 feet in length and consist of six lines of steel I-beam stringers riveted to the floor beams. Each of the floor beams are 4 feet deep and support concrete slab decks. The decks are flanked by steel W-beam guardrails mounted on steel I-beam posts.

The Montana Highway Department originally designed the Scenic Bridge with an 18-foot width. The bridge had 136 sections (68 sections on each side) of 6 foot 2 inch x 2 inch steel lattice-type guardrails. In August 1951, the Commission

<sup>&</sup>lt;sup>1</sup> David Alt and Donald W. Hyndman, Roadside Geology of Montana, (Missoula: Mountain Press Publishing, 1991), 72.

Scenic Bridge	
Name of Property	

widened the bridge to its existing 22-foot width and removed the original guardrails. It replaced them with double-coursed timber guardrails mounted on the bridge's original steel riveted angle section posts. In 1965, the Commission removed those rails and installed the existing steel W-beam-type guardrails. The original angle section steel mounting posts were removed and replaced with the existing steel I-beam posts.

### **Integrity**

Other than routine maintenance and the replacement of the original guardrails in the 1960s, there have been no substantial changes to the Scenic Bridge since its construction in 1928. The bridge is the standard riveted Pratt deck truss design developed by Montana State Highway Department bridge engineers in the 1920s. This particular design was adapted for this specific site and the constraints of both the Alberton Gorge and the Milwaukee Road Railroad. This type of deck truss was constructed by the highway department only in the 1920s and is one of two remaining examples in the state. With the exception of the guardrails, all of the structural components and features common to the design are present on the bridge and are unchanged. The bridge retains its distinctive deck truss configuration, singular piers, and concrete deck. Other than the construction of Interstate 90 in the 1960s, the setting of the bridge site has not significantly changed. The surrounding area is still used for agricultural and recreational purposes. The Scenic Bridge retains all its essential elements of design, workmanship, and materials. It appears and functions as it did in 1928 as an important crossing of the Clark Fork River in western Montana.

Scenic Bridge		Mineral County, Montana		
Name o	f Property	County and State		
8. Stat	tement of Significance			
Applic (Mark "x	cable National Register Criteria " in one or more boxes for the criteria qualifying the property anal Register listing)	Areas of Significance (Enter categories from instructions)		
IOI Natio	mai Negister iistirig)	Engineering		
X A	Property is associated with events that have made a significant contribution to the broad patterns of our history.	Transportation		
В	Property is associated with the lives of persons significant in our past.			
x C	Property embodies the distinctive characteristics of a type, period, or method of construction or			
	represents the work of a master, or possesses high artistic values, or represents a significant	Period of Significance		
	and distinguishable entity whose components lack individual distinction.	1928-1959		
D	Property has yielded, or is likely to yield, information important in prehistory or history.	Significant Dates		
		1928		
	a Considerations " in all the boxes that apply)			
Proper	ty is:			
		Significant Person		
A	owed by a religious institution or used for religious purposes.	(Complete only if Criterion B is marked above)		
В	removed from its original location.			
	a hitthplace or grave	Cultural Affiliation		
- C	a birthplace or grave.			
D	a cemetery.			
E	a reconstructed building, object, or structure.			
F	a commemorative property.	Architect/Builder		
-   '		Montana Highway Department		
G	less than 50 years old or achieving significance within the past 50 years.	William P. Roscoe Company		

Scenic Bridge	
Name of Property	

### Montana's Historic Steel Truss Bridges MPS

### Period of Significance (justification)

The Period of Significance for this structure is 1928 to 1959. That period encompasses its construction and the time it was an important component of US Highway 10 in western Montana.

Criteria Consideratons (explanation, if necessary)

Statement of Significance Summary Paragraph (provide a summary paragraph that includes level of significance and applicable criteria)

The Scenic Bridge was associated with the development of US Highway 10 through western Montana as not only a commercial route, but also as a scenic route to draw tourists to the area. The bridge is located in a spectacular river gorge immediately beneath a Milwaukee Road Railroad structure. Because of its location and picturesque qualities, local promoters christened it the "Scenic Bridge" as a way to advertise the area's natural beauty. The bridge was one of four riveted Pratt deck truss bridges built by the Montana Highway Commission between 1928 and 1932. All four were located in river canyons on heavily traveled highways. Although altered in 1951 and 1965, the bridge is an excellent example of the type and one of the most well-known bridges in Montana. It can be listed on the National Register of Historic Places under Criteria A and C.

Narrative Statement of Significance (provide at least one paragraph for each area of significance)

The Scenic Bridge is an excellent example of a multi-span riveted steel Pratt deck truss bridge. The bridge was built from standardized designs developed by the Montana Highway Department about 1927 specifically for this bridge. During the 1920s, the highway commission utilized riveted Pratt deck trusses at gorge crossings because of their strength in such situations, their durability as a vehicular structure, and because they were relatively easy to construct. Despite this, however, the highway department only built riveted Pratt deck trusses during the 1920s; they were superceded by more aesthetically pleasing and durable riveted Warren trusses during the 1930s. The Scenic Bridge is exemplary of the design and representative of the highway department's bridge-building programs during the 1920s. The bridge is eligible for the National Register of Historic Places under Criterion A because of its association with the department's bridgebuilding boom from 1915 to 1928 and because it is indicative of the way bridges were built in the Treasure State during that period. Unlike earlier bridges, Mineral County did not participate in the funding of this structure - it was financed totally through federal funds and state matching monies. The bridge was also an important component of the State's program to improve important Federal Aid highways in the 1910s and 1920s. The bridge was an important component of US Highway 10, the primary east-west route through Montana. It was also significant to local businessmen and residents who saw the Scenic Bridge as an opportunity to not only improve their economies, but also as a boon to tourism in Mineral County and a chance to show-off one of Montana's scenic wonders, the Alberton Gorge.

The Scenic Bridge is also eligible for the National Register of Historic Places under Criterion C because it is an intact example of the type of standardized riveted Pratt deck truss that the Montana Highway Department built in Montana from 1928 to 1932. The Scenic Bridge provided the model for the Yellowstone River at Gardiner (24PA790) in 1930 and the Cyr Bridge (24MN305) in 1932. The highway department utilized the design at narrow gorge crossings on primary routes in the Treasure State. The design was particularly adaptable to different crossing conditions and was easy to build and affordable to the State government. Structural modifications have been made to the bridge to compensate for changing traffic demands, but the basic appearance of the bridge and its structural components are unchanged. The bridge retains its historic appearance and configuration with all of its original structural components and features intact.

### **Engineering Significance**

Although the Montana Highway Department standardized the use of riveted Warren trusses on the state's roads in 1915, it wasn't until 1927 that it developed a deck truss design that could be adapted to different geographic conditions. Instead of utilizing the Warren truss, the state's bridge designers developed a design based on the Pratt truss, a style that had largely fallen out of favor by 1915. Pratt trusses seemed best suited to narrow gorge crossings that required unique adaptations to succeed. The highway department designed and built only four Pratt deck trusses between 1928 and 1932 before improvements in steel fabrication methods and the desire for aesthetically pleasing structures caused a change among bridge designers that resulted in a different style Warren deck truss design. Three of the four deck truss bridges built by the highway department between 1928 and 1932 (Scenic Bridge, Yellowstone River Bridge at Gardiner,

Scenic Bridg Name of Proper					eral County, Montana ty and State
Monta	na's Historic Steel T	russ Bridges MPS			
9. Major Bil	oliographical Refer	rences			
Bibliograph	<b>y</b> (Cite the books, article	s, and other sources used in prepa	aring this form	on one or more continua	tion sheets)
(see Continu	ation Pages)				
	mentation on file (NPS)		Prima	ary location of additiona	l data:
preliminary requested	determination of individu	ual listing (36 CFR 67 has been		State Historic Preservatio Other State agency	n Office
	listed in the National Reg determined eligible by the			Federal agency Local government	
designated	a National Historic Land	lmark		University	
	y Historic American Build y Historic American Engi	neering Record #MT-122		Other e of repository: <b>Montan</b>	a Department of Transportation
Historic Res	ources Survey Num	ber (if assigned):			
10. Geogra	phical Data				
Acreage of (do not include	Property 2 de previously listed	resource acreage)			
UTM Refere (Place additional	nces al UTM references on a co	ontinuation sheet)			
1 11	678142 (NAD 27)		3		
Zone	Easting	Northing	Zone	Easting	Northing
2			4		
Zone	Easting	Northing	Zone	Easting	Northing
The boundar	y for the Scenic Brid	describe the boundaries of dge measures 421 x 25 feet River. The boundary is cent	. The bour	ndary encompasses	the bridge and its approaches
Boundary J	ustification (explair	n why the boundaries were	selected)		
	k River spanned by				approaches and that portion of ents of the structure to include
11. Form Pr	epared By				
name/title	Jon Axline/Historian	- Walter			
organization	Montana Departme	ent of Transportation		date May 13, 200	9
street & number 2701 Prospect Avenue telephone (406) 444-6258			44-6258		
city or town	Helena			state Montana	zip code 59620-1001
e-mail	jaxline@mt.gov			A 1	

Scenic Bridge	
Name of Property	

and the nearby Cyr Bridge) were nearly identical in design and in site conditions. Deck truss bridges were never built in great numbers in Montana and the style remains a rare and visually pleasing steel bridge design.

### **Developmental history/additional historic context information** (if appropriate)

The old Mullan Road, improved somewhat by the county and railroad for automobile traffic, functioned as the primary east-west route between Missoula and Lookout Pass in western Montana. The road generally paralleled the Milwaukee Road tracks with deviations caused by the development of new timber and agricultural areas or by the construction of the Northern Pacific's Coeur d'Alene branch in 1890. The construction of the railroad resulted in Missoula County building two new bridges across the Clark Fork – one at Cyr and the other about 300 feet southwest of the existing Scenic Bridge. Both were multi-span timber through truss structures built sometime after 1891, probably by bridge-builder O. E. Peppard of Missoula. The old bridge was located about 100 feet below the lip of the gorge a few feet above the average water level of the Clark Fork. The bridge was reached by steep approach roads at either end of the bridge that made sharp 90 degree curves to access the structure. The precipitous approaches, sharp "S" curves and narrow bridge reportedly "filled motorists with fear" when used. At its annual meeting at Hunters Hot Springs in 1914, the Yellowstone Trail Association (YTA) decided to extend the Yellowstone Trail westward from Livingston to the Pacific coast at Seattle. It was not until its 1915 meeting, however, that the YTA determined that the route of the road west of Missoula would incorporate the old Mullan Road – except for the four mile stretch between the bridges at Cyr and near Tarkio Flats. Thus, the Mullan Road, now a county-maintained component of the Yellowstone Trail, saw renewed activity as an automobile route.<sup>2</sup>

In 1917, newly created Mineral County sought to realign the Yellowstone Trail between the communities of Alberton and the county seat of Superior. The realignment would bypass the two dangerous bridges across the Clark Fork. Indeed, a Montana Council of Defense report in May, 1917 stated that the Cyr bridge was "not considered safe for any load" and that the county had condemned the structure. Consequently, in 1917, Mineral County voters approved a bond issue to construct new bridges at Alberton and Superior. Both structures were completed in early 1918 and the new connecting road completed in the spring of that year. For an unknown reason, however, the county commissioners, State Highway Commission, and federal Bureau of Public Roads (BPR) began plans to relocate the Yellowstone Trail near its original alignment on the north side of the river in 1925. To that end, the State Highway Commission designed two new steel deck truss bridges to span the Clark Fork in the narrow Alberton Gorge near the railroad stations of Cyr and Tarkio. The new alignment closely followed the route of the Milwaukee Road.<sup>3</sup>

In early 1926, the Mineral County Commissioners condemned the bridge near Cyr and called for a special bond election to raise matching money to construct a new bridge across the river. The election succeeded by only eighteen votes. State Highway Commission Bridge Engineer Walter P. Wesch designed a 7-span riveted Pratt deck truss to span the crossing in the gorge. On June 24, 1927, the Montana State Highway Commission let the contract to the William P. Roscoe Company of Billings. The Highway Commission estimated the cost of construction at \$73,856.42, but Roscoe underbid the estimate by \$6,714.22, submitting a proposal for \$67,142.20. Work began on the bridge in the late summer of 1927. Because of problems with the foundation of the bridge, the cost of the structure eventually rose to more than \$85,000 to complete. The difference between the contractor's estimate and the final cost was made up through State Highway Commission force account. Roscoe completed the structure in early May 1928.<sup>4</sup>

(please see Continuation Pages)

<sup>&</sup>lt;sup>2</sup> R. A. Phillips, "Road Report: Yellowstone Trail Road from Ashmore, Mineral County to Alberton" (10 May 1917), Montana Historical Society, Helena, Montana, 1; "Scenic' Bridge to Open This Sunday," *The Mineral Independent*, 10 May 1928; Harold A. Meeks, *On the Road to Yellowstone: The Yellowstone Trail and American Highways, 1900 – 1930*, (Missoula: Pictorial Histories, 2000), 123.

<sup>&</sup>lt;sup>3</sup> Roberta Carkeek Cheney, *Names on the Face of Montana: The Story of Montana's Place Names*, (Missoula: Mountain Press, 1990), 186; Phillips, Road Report, 1; Jon Axline, "Conveniences Sorely Needed:" Montana's Historic Highway Bridges, 1860-1956, (Helena: Montana Historical Society, 2005), 74-75.

<sup>&</sup>lt;sup>4</sup> The *Mineral Independent*, 10 May 1928; Bridge Plans: Cyr Bridge, Mineral County, Over Clark's Fork of Columbia River. Drawing No. 414. On file at the Montana Department of Transportation, Helena, Montana; Montana State Highway Commission Minutes, Book 3, 175, 178 (June 24, 1927); Phillips, "Road Report," np; Axline, *Conveniences Sorely Needed*, 74-75.

### **National Register of Historic Places Continuation Sheet**

		Name of Property: Scenic Bridge	
		County and State: Mineral County, Montana	
		Name of multiple property listing (if applicable) Montana's Historic Steel Truss Bridges	
Section number 8	Page 1		

Business leaders and promoters realized that the new bridge was important to the economy of eastern Mineral County. On 8 May 1928, representatives from Superior and Alberton and the county commissioners met at the bridge site to plan a celebration for the official opening of the structure. The committee suggested names for the new bridge, including "Cyr" and "Fish Creek," but settled on "Scenic Bridge," deeming it a "very appropriate distinction." The designation, the men hoped, would cash in on the tourism potential in the picturesque canyon of the deck truss structure. The meeting organizers made plans for a celebration on 13 May to officially christen the bridge and open it to traffic.<sup>5</sup>

When the day arrived, over 1,000 people attended the grand opening of the Scenic Bridge. Superior resident Eugene Harpole presided over the festivities, which included sporting events, a picnic, and music provided by Missoula's Legion Drum Corps. The local chambers of commerce furnished ice cream and coffee to the celebrants, who were asked to bring their own picnic lunches. Keynote speaker Howard Toole, a Missoula attorney spoke to the crowd from the west end of the structure. The *Mineral Independent* reported:

The old "Cyr bridge" is a thing of memory. It has served its purpose and given way to a modern structure, a structure which fills the tourist with joy instead of fear, and which affords a wonderful display of scenic beauty. It is estimated that thousands of dollars worth of Kodak film will be exposed from that particular bridge, and cars are now stopped and their occupants view the surroundings.

The newspaper concluded the Scenic Bridge was "one of the finest bridges in Montana, and outside cities, perhaps one of the most beautiful in the west."

Located on newly designated U.S. Highway 10, the Scenic Bridge was situated about 15 feet below the Milwaukee Road's deck girder bridge built in 1907. Historic photographs of the site show automobiles on the Scenic Bridge with the Milwaukee's famed Route of the Hiawatha passenger train crossing the railroad bridge above. By 1950, however, increasing traffic demands placed on the Scenic Bridge compelled the Montana Highway Department to program a project to widen the structure and install new, more crash resistant guardrails on the bridge. Unlike its structural duplicate deck truss bridge (24MN305) near the Cyr railroad station five miles to the east (which had concrete guardrails with semi-elliptically arched openings), the Scenic Bridge was constructed with steel lattice rails to provide an unobstructed view of the canyon. In June, 1951, the Commission awarded a \$31,806 contract to Spokane contractors John Hansen and A. L. Parr to remove the old railings and replace them with double-coursed timber guardrails identical to those attached timber bridges throughout Montana. The engineers were also able to widen the bridge from its original 18-feet width to 24 feet without significantly changing the appearance of the structure. The timber guardrails remained on the bridge until 1965, when the Commission replaced them with the existing steel W-type guardrails mounted on steel I-beam posts. The Scenic Bridge served as an important component of US 10 until it was bypassed by Interstate 90 in 1982. The bridge currently serves local traffic and provides access to the Clark Fork for thousands of recreationalists each year.

<sup>&</sup>lt;sup>5</sup> The Mineral Independent, 10 May 1928.

<sup>&</sup>lt;sup>6</sup> The Mineral Independent, 10 May 1928; Axline, Conveniences Sorely Needed, 75-76.

<sup>&</sup>lt;sup>7</sup> The Scenic Bridge is the only deck truss bridge in Montana with a restricted overhead clearance. State Highway Commission Minutes, Book 11, 304, 305 (13 June 1951); Bridge Plans, Cyr Bridge; Bridge Log (1994), Montana Department of Transportation, Helena, Montana; Bridge Inspection Files, Structure No. L31012000+08001 (1979-2003). On file at the Montana Department of Transportation, Helena, Montana; Contract and Bond: Federal Aid Project No. FI-233(2), Unit 2. On file at the Montana Department of Transportation, Helena, Montana.

Scenic Bridge	Mineral County, Montana
Name of Property	County and State

### **Additional Documentation**

Submit the following items with the completed form:

Maps: A USGS map (7.5 or 15 minute series) indicating the property's location.

A **Sketch map** for historic districts and properties having large acreage or numerous resources. Key all photographs to this map.

- Continuation Sheets
- Additional items: (Check with the SHPO or FPO for any additional items)

### Photographs:

Submit clear and descriptive black and white photographs. The size of each image must be 1600x1200 pixels at 300 ppi (pixels per inch) or larger. Key all photographs to the sketch map.

(See continuation pages)

Paperwork Reduction Act Statement: This information is being collected for applications to the National Register of Historic Places to nominate properties for listing or determine eligibility for listing, to list properties, and to amend existing listings. Response to this request is required to obtain a benefit in accordance with the National Historic Preservation Act, as amended (16 U.S.C.460 et seq.).

Estimated Burden Statement: Public reporting burden for this form is estimated to average 18 hours per response including time for reviewing instructions, gathering and maintaining data, and completing and reviewing the form. Direct comments regarding this burden estimate or any aspect of this form to the Chief, Administrative Services Division, National Park Service, PO Box 37127, Washington, DC 20013-7127; and the Office of Management and Budget, Paperwork Reductions Project (1024-0018), Washington, DC 20503.

### **National Register of Historic Places Continuation Sheet**

		Name of Property: Scenic Bridge
		County and State: Mineral County, Montana
		Name of multiple property listing (if applicable) Montana's Historic Steel Truss Bridges
Section number 8	Page 2	

### William P. Roscoe Company

Few men have had as big an impact on Montana's construction industry as William P. Roscoe. For thirty years from 1926 to 1956, Roscoe built more bridges in Montana than any other contractor employed by the Montana Highway Department. Although he specialized in the construction of large steel bridges, Roscoe also built reinforced concrete and timber bridges all over the state. Bridges built by his company include the Missouri River Bridge near Wolf Creek, and Yellowstone River bridges at Reed Point, Forsyth, and Glendive.<sup>8</sup>

Born in Wadena, Minnesota in February, 1886, William P. Roscoe dropped out of school in 1902 and worked in South Dakota as a cowboy for several years. In 1905, he returned to Minnesota and went to work for William and Arthur Hewett's Security Bridge Company. Unlike Montana's bridge engineers, who learned their trade in colleges and universities, the state's most successful bridge contractors learned their craft in the field from other bridge-builders. Roscoe went to work for the Hewetts as a laborer. Within a few years, he worked his way up to foreman and, by October, 1915, was the company's vice president when the Hewetts moved Security's headquarters to Billings. Roscoe continued his association with the Security Bridge Company until 1925, when he formed the W. P. Roscoe Company in Billings. William and Arthur Hewett dissolved the Security Bridge Company in 1926.

During his thirty year career, the Roscoe company built bridges throughout Montana and was one of only contractors from which the highway department bridge engineers sought advice on construction problems. Bill Roscoe died in 1956. Soon after his death, Roscoe's family reorganized the company and formed Roscoe Steel and Culvert Company. Although the company no longer builds bridges, it still provides components for steel bridges in Montana and the United States. <sup>10</sup>

<sup>&</sup>lt;sup>8</sup> Axline, Conveniences Sorely Needed, 113-114.

<sup>&</sup>lt;sup>9</sup> Tom Stout, *Montana: Its Story and Biography*, Volume 2 (Chicago: American Historical Society, 1921), 221-222; Quivik, *Historic Bridges*, 43.

<sup>&</sup>lt;sup>10</sup> Interview with Jim Roscoe by author, April 2004; Quivik, *Historic Bridges*, 43.

### **National Register of Historic Places Continuation Sheet**

		Name of Property: Scenic Bridge
		County and State: Mineral County, Montana
		Name of multiple property listing (if applicable) Montana's Historic Steel Truss Bridges
Section number 9	Page 1	

### **Bibliography**

- "About 1000 People Attend Celebration." The Mineral Independent, 17 May 1928.
- Axline, Jon. Conveniences Sorely Needed: Montana's Historic Highway Bridges, 1860 1956. (Helena: Montana Historical Society, 2005).
- Bridge Construction File: Federal Aid Project No. FI-233(2), Unit 2. Montana Department of Transportation, Helena. Bridge Inspection File No. L31012000+08001. Montana Department of Transportation. Helena, Montana.
- Burlingame, Merrill G. The Montana Frontier. (Helena: State Publishing, 1942).
- Cheney, Roberta Carkeek. Names on the Face of Montana: The Story of Montana's Place Names. (Missoula: Mountain Press, 1990).
- Condit, Carl W. American Building: Materials and Techniques from the Beginning of the Colonial Settlements to the Present. Second Edition. (Chicago: The University of Chicago Press, 1982).
- Hahn, Margie E. In Retrospect: A History of Mineral County. (Superior: Mineral Publishing Company, 1985).
- Malone, Michael, Richard Roeder and William Lang. *Montana: A History of Two Centuries*. Rev. ed. (Seattle: University of Washington Press, 1991).
- McCarter, Steve. Guide to the Milwaukee Road in Montana. (Helena: Montana Historical Society, 1992).
- Meeks, Harold A. On the Road to Yellowstone: The Yellowstone Trail and American Highways, 1900 1930. (Missoula: Pictorial Histories, 2000).
- Mineral County History. (Superior: Mineral County Historical Society, 2004).
- Montana State Highway Commission Meeting Minutes. Montana Department of Transportation, Helena.
- Peterson, O. T., ed., First Year Book of the Twin Cities Aberdeen Yellowstone Park Trail Commonly Known as the Yellowstone Trail." (Hettinger, North Dakota: Yellowstone Park Trail Association, 1914).
- Phillips, R. A., "Road Report: Yellowstone Trail Road from Ashmore, Mineral County to Alberton". (Montana Historical Society, Helena, Montana, 1, 10 May 1917).
- Quivik, Fredric L. Historic Bridges in Montana. (Washington, DC: Department of the Interior, 1982).
- Report of State Highway Commission of Montana for Period Ending December, 1928. (Helena: SHC, 1929).
- Ridge, Alice A. Ridge and John Wm. Ridge. *Introducing the Yellowstone Trail: A Good Road From Plymouth Rock to Puget Sound, 1912 1930.* (Altoona, Wisconsin: Yellowstone Trail Publishers, 2000).
- "Scenic' Bridge to Open Sunday." The Mineral Independent, 10 May 1928.

### **National Register of Historic Places Continuation Sheet**

		Name of Property: Scenic Bridge	
		County and State: Mineral County, Montana	
		Name of multiple property listing (if applicable) Montana's Historic Steel Truss Bridges	
Section number 9	Page 2	- Montaing of Hotolie Ottool Historia	

Steere, M. J. History of the Montana State Highway Department, 1913 – 1942. (Helena: State Highway Commission, 1943).

Waddell, J. A. L. Bridge Engineering. Two volumes. (New York: John Wiley & Sons, 1925).

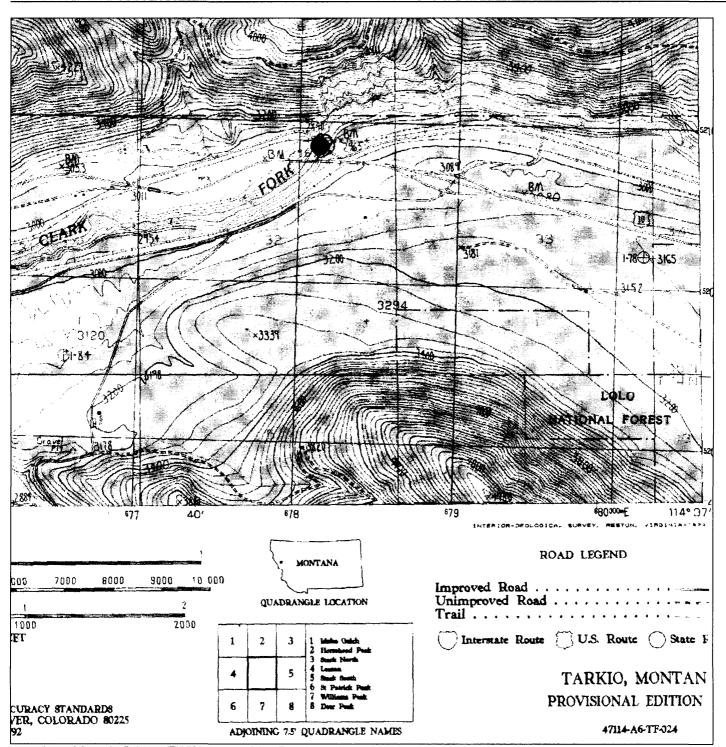
### **National Register of Historic Places Continuation Sheet**

Name of Property: Scenic Bridge (24MN304)

County and State: Mineral County, Montana

Name of multiple property listing (if applicable) Montana's Historic Steel Truss Bridges

Section number 10 Page 1



### National Register of Historic Places Continuation Sheet

Name of Property: Scenic Bridge

County and State: Mineral County, Montana

Name of multiple property listing (if applicable) Montana's Historic Steel Truss Bridges

Photographs

Page 1

Scenic Bridge (24MN304) Name: County and State: Mineral County, Montana

Photographer: Kristi Hager Date of Photograph: Summer 2004

Location of original negative: Montana Department of Transportation. Helena, Montana. Description and view of camera: Scenic Bridge. East profile and pier. View to the northwest.

Photograph: 0001

Name: Scenic Bridge (24MN304) County and State: Mineral County, Montana

Photographer: Kristi Hager Date of Photograph: Summer 2004

Location of original negative: Montana Department of Transportation. Helena, Montana. Description and view of camera: Scenic Bridge. West profile. View to the southeast.

0002 Photograph:

Scenic Bridge (24MN304) Name: Mineral County, Montana County and State:

Photographer: Kristi Hager Summer 2004 Date of Photograph:

Montana Department of Transportation. Helena, Montana. Location of original negative:

Scenic Bridge. South portal. View to the north. Description and view of camera:

0003 Photograph:

Scenic Bridge (24MN304) Name: Mineral County, Montana County and State:

Photographer: Unknown Date of Photograph: May 2008

Location of original negative: Montana Department of Transportation. Helena, Montana.

Description and view of camera: Scenic Bridge. Bridge dedication celebration, May 1928. View to the southeast.

Photograph: 0004


#### **National Register of Historic Places Continuation Sheet**

Name of Property: Scenic Bridge

County and State: Mineral County, Montana

Name of multiple property listing (if applicable) Montana's Historic Steel Truss Bridges

Photographs



Photograph 0001. Scenic Bridge. East profile and pier. View to the northwest.


#### **National Register of Historic Places Continuation Sheet**

Name of Property: Scenic Bridge

County and State: Mineral County, Montana

Name of multiple property listing (if applicable) Montana's Historic Steel Truss Bridges

Photographs



Photograph 0002. Scenic Bridge. West profile. View to the southeast.

### 

Name of Property: Scenic Bridge

County and State: Mineral County, Montana

Name of multiple property listing (if applicable) Montana's Historic Steel Truss Bridges

Photographs



Photograph 0003. Scenic Bridge. South portal. View to the north.

#### **National Register of Historic Places Continuation Sheet**

Name of Property: Scenic Bridge

County and State: Mineral County, Montana

Name of multiple property listing (if applicable) Montana's Historic Steel Truss Bridges

Photographs



Photograph 0004. Scenic Bridge. Dedication ceremony, May 1928. View to the southeast.