

Key West Historic District 2. J. Vining Harris House, 1401 Duval St., Key West (Monroe Co.), FL 3. Michael Zimny 1982 5. Florida Division of Archives, History and Records Management 6. Southeast corner 7. Photo #1 /63




The Armory, 608 White Street, Key West (Monroe Co.) Fl 3. Michael Zimny 1982 5. Florida Division of Archieves, History and Records Management 6. East Elevation

Key West Historic District

7. Photo # 2 / 63



1. Key West Historic District 2. 525 Frances Street, Key West (Monroe Co.) Fl 3. Michael Zimny 4. 1982 5. Florida Division of Archieves, History and Records Management 6. South Elevation 7. Photo #3/63



Key West Historic District 2. 810 Eisenhower Drive, Key West (Monroe Co.), FL 3. Michael Zimny 4. 1982 Florida Division of Archives, History and Records Management 6. East Elevation 7. Photo #4 /63



1. Key West Historic District 2. E.H. Gato House, 1209 Virginia Street, Key West (Monroe Co.), FL 3. Michael Zimny 4. 1982 5. Florida Division of Archives, History and Records Management 6. South Elevation 7. Photo #5 /63



1. Key West Historic District 2. 1300 Block Eliza Street, Key West (Monroe Co.), FL 3. Michael Zimny 1982 5. Florida Division of Archives, History and Records Management North side 7. Photo #6/63



Key West Historic District 2. 1315 Eliza Street, Key West (Monroe Co.), FL 3. Michael Zimny 4. 1982 5. Florida Division of Archives, History and Records Management 6. South Elevation 7. Photo #7/63



Key West Historic District 2. 400 Block Truman Ave., Key West (Monroe Co.), FL 3. Michael Zimny 1982 Florida Division of Archives, History and Records Management North side 6.

Photo #8/63



1. Key West Historic District 2. 417 Truman Ave., Key West, (Monroe Co.), FL 3. Michael Zimny 4. 1982 5. Florida Division of Archives, History and Records Management 6. South side 7. Photo #9/63



Key West Historic District 2. 1000 Block Ashee Street, Key West (Monroe Co.), FL 3. Michael Zimny 1982 5. Florida Division of Archives, History and Records Management 6. East side 7. Photo #10/63



1. Key West Historic District 2. 1300 Block Newton, Key West (Monroe Co.), FL 3. Michael Zimny 1982 5. Florida Division of Archives, History and Records Management 6. North side 7. Photo #11/63



1. Key West Historic District 2. 500 Block Olivia Street, Key West, (Monroe Co.), FL 3. Sharon Wells 4. 1982 5. Florida Division of Archives, History and Records Management 6. North side 7. Photo #12/63



Key West Historic District 700 Block Olivia Street, Key West (Monroe Co.), FL Sharon Wells 4. 1982 5. Florida Division of Archives, History and Records Management 6. North side 7. Photo #13/63



801-809 Whitehead Street, Key West (Monroe Co.), FL Paul Weaver 1982 Florida Division of Archives, History and Records Management

Key West Historic District

Records Ma

7. Photo #14/63



1. Key West Historic District 2. 906-914 White Street, Key West (Monroe Co.), FL 3. Paul Weaver 4. 1982 5. Florida Division of Archives, History and Records Management 6. West Elevation 7. Photo #15/63



1. Key West Historic District 2. 701 Thomas Street, Key West (Monroe Co.), FL 3. Sharon Wells 4. 1982 5. Florida Division of Archives, History and Records Management 6. Northwest corner 7. Photo #16/63



1. Key West Historic District 2. 727 Thomas Street, Key West (Monroe Co.), FL 3. Sharon Wells 1982 5. Florida Division of Archives, History and Records Management 6. Southwest corner 7. Photo #17/63



- 1. Key West Historic District 2. Northeast corner Truman and Thomas Streets, Key West (Monroe Co.), FL 3. Sharon Wells 4. 1982 5. Florida Division of Archives, History and
- Records Management

 6. Southwest corner

7. Photo #18/63



Kev West Historic District 2. 936 United Street, Key West (Monroe Co.), FL 3. Michael Zimny 1982 4. 5. Florida Division of Archives, History and Records Management 6. Northeast corner 7. Photo #19/63



1. Key West Historic District 2. 900 Duval Street, Key West (Monroe Co.), FL Paul Weaver 4. 1982 5. Florida Division of Archives, History and Records Management 6. West Elevation

7. Photo #20/63




- 1. Key West Historic District 2. Solares Hill, 700 Elizabeth Street, Key West (Monroe Co.), FL 3. Paul Weaver 4. 1982 5. Florida Division of Archives, History and Records Management
- 6. Northwest Elevation 7. Photo #21/63



1. Key West Historic District 2. 1408 White Street, Key West (Monroe Co.), FL 3. Paul Weaver 4. 1982 5. Florida Division of Archives, History and Records Management 6. East Elevation 7. Photo #22/63



Key West Historic District 1026 White Street, Key West (Monroe Co.), FL 3. Michael Zimny 1982 5. Florida Division of Archives, History and Records Management 6. Southeast Corner 7. Photo #23/63



Key West Historic District 2. 1215 Truman Ave., Key West (Monroe Co.), FL 3. Michael Zimny 4. 1982 5. Florida Division of Archives, History and Records Management

6. South Elevation 7. Photo #24/63




Key West Historic District 2. White Street, Key West (Monroe Co.), FL 3. Paul Weaver 4. 1982 5. Florida Division of Archives, History and Records Management 6. Southeast Corner 7. Photo #25/63



Burned down (DEC 84 3)

- Key West Historic District
- The Fountain, Duval and Amelia Streets, Key West (Monroe Co.), F1
 - Paul Weaver
- 1982
 Florida Division of Archives, History and Records Management
 - . West Elevation
- 7. Photo #26/63



Lighthouse and Military Museum, 938 Whitehead St.,
Key West (Monroe Co.), Fl
 Paul Weaver
 1982


Key West Historic District

- 5. Florida Division of Archives, History and Records Management
 - Fact Flowation
- 6. East Elevation
 7. Photo #27/63



Kev West Historic District 2. St. Mary Star of the Sea Catholic Church, 1010 Windsor Lane, Key West (Monroe Co.), FL 3. Michael Zimny 4. 1982 5. Florida Division of Archives, History and Records Management 6. Northeast corner

7. Photo #28 /63



2. Newman United Methodist Church, Key West (Monroe Co.) FLMichael Zimny 1982 Florida Division of Archives, History and Records Management

Key West Historic District

Northeast cornerPhoto #29/63



2. Cornish Memorial/A.M.E. Zion Church, 702 Whitehead Street, Key West (Monroe Co.), FL 3. Paul Weaver 4. 1982 5. Florida Division of Archives, History and

1. Key West Historic District

7. Photo #30 /63

Records Management

6. Northeast corner



1. Key West Historic District 2. Lighthouse, 938 Whitehead Street, Key West (Monroe Co.), FL 3. Michael Zimny 4. 1982 5. Florida Division of Archives, History and Records Management 6. West Elevation 7. Photo #31 /63



Key West Historic District Glynn R. Archer Elementary School, 1302 White Street, Key West (Monroe Co.), FL 3. Michael Zimny 1982 Florida Division of Archives, History and Records Management

6. East Elevation 7. Photo #32/63



Kev West Historic District 2. Reynolds School, Key West (Monroe Co.), FL 3. Paul Weaver 4. 1982 5. Florida Division of Archives, History and Records Management 6. East Elevation 7. Photo #33 /63




1. Key West Historic District 2. Casa Marina Hotel, Key West (Monroe Co.), FL 3. Michael Zimny 4. 1982 5. Florida Division of Archives, History and Records Management 6. East Elevation 7. Photo #34/63



Key West Historic District 2. Annex Building/Casa Marina Hotel, Key West (Monroe Co.), FL Paul Weaver 4. 1982 5. Florida Division of Archives, History and Records Management

6. South Elevation7. Photo #35/63



1. Key West Historic District 2. Fire Station #3, Virginia and Grinnel Streets, Key West (Monroe Co.), FL 3. Michael Zimny 4. 1982 5. Florida Division of Archives, History and Records Management

6. Southeast Corner7. Photo #36/63



Key West Historic District City Cemetery, Key West (Monroe Co.), FL 2. 3. Michael Zimny 4. 1982 5. Florida Division of Archives, History and Records Management 6. Looking northwest 7. Photo #37/63



1. Key West Historic District 2. Cuban Memorial/City Cemetery, Key West, (Monroe Co.) FL3. Michael Zimny 4. 1982 5. Florida Division of Archives, History and Records Management 6. East Elevation 7. Photo #38/63



1. Key West Historic District 2. Bayview Park, Key West (Monroe Co.), FL 3. Michael Zimny 4. 1982 5. Florida Division of Archives, History and Records Management 6. Looking northwest 7. Photo #39/63



Key West Historic District 2. 700 Block Eisenhower Drive, Key West (Monroe Co.), FT. 3. Michael Zimny 1982 5. Florida Division of Archives, History and Records Management 6. West side 7. Photo #40/64



Key West Historic District 2. Apartments/Olivia and Whitehead Streets, Key West (Monroe Co.), FL 3. Paul Weaver 4. 1982 5. Florida Division of Archives, History and Records Management 6. Northeast corner

7. Photo #41/63



800-804 White Street, Key West (Monroe Co.), FL Paul Weaver 1982 5. Florida Division of Archives, History and Records Management

Key West Historic District

6. East Elevation
7. Photo #42/63



Key West Historic District 1000 Duval Street, Key West (Monroe Co.), FL 3. Michael Zimny 4. 1982 5. Florida Division of Archives, History and Records Management 6. East Elevation 7. Photo #43 /63




Key West Historic District 2. 718-720 Duval Street, Key West (Monroe Co.), FL Paul Weaver 1982 5. Florida Division of Archives, History and Records Management 6. East Elevation 7. Photo #44 /63



1. Key West Historic District 2. 1017 Southard Street, Key West (Monroe Co.), FL Sharon Wells 4. 1982 5. Florida Division of Archives, History and Records Management 6. West Elevation 7. Photo #45/63



Key West Historic District 804 Caroline Street, Key West (Monroe, Co.), FL 3. Elizabeth Monroe 1982 5. Florida Division of Archieves, History and Records Management Rear cistern 7. Photo # 46 /63



 St. Paul's Episcopal Church, 415 Duval Street, Key West (Monroe Co.) FL
 Michael Zimny


Key West Historic District

7. Photo # 47/63

- 4. 1982 5. West Elevation
- 6. Florida Division of Archieves, History and Records Management



1. Key West Historic District 2. La Concha Hotel, 430 Duval Street, Key West (Monroe Co.) Fl 3. Michael Zimny 4. 1982 5. Flordia Division of Archieves, History and Records Management 6. Southeast Corner 7. Photo #48/63




- Key West Historic District 2. Corner Grinnell and Catherine Streets (former cigar factory), Key West (Monroe Co.) FL Sharon Wells 1982 5. Florida Division of Archives, History and Records Management
- 6. East Elevation 7. Photo #49/63



Key West Historic District Corner Simonton and Catherine Streets (former cigar factory), Key West (Monroe Co.). FL 3. Sharon Wells 1982 5. Florida Division of Archives, History and Records Management 6. Northeast Corner 7. Photo #50/63



1. Key West Historic District 2. Monroe County Courthouse/500 Whitehead Street. Key West (Monroe Co.), FL 3. Sharon Wells 4. 1982 5. Florida Division of Archives, History and Records Management 6. West Elevation 7. Photo #51/63



1. Key West Historic District 2. Old City Hall/Ann and Greene Streets, Key West (Monroe Co.), FL 3. Sharon Wells 4. 1982 5. Florida Division of Archives, History and Records Management 6. West elevation

7. Photo #52/63



Key West Historic District 2. Post Office/400 Block Simonton Street, Key West (Monroe Co.), FL 3. Sharon Wells 1982 5. Florida Division of Archives, History and Records Management 6. North elevation 7. Photo #53/63




Key West Historic District Corner Greene and Simonton Streets, Key West (Monroe Co.), FL 3. Sharon Wells 1982 5. Florida Division of Archives, History and Records Management 6. East Elevation

7. Photo #54/63



Kev West Historic District 1200 Block Packer Street, Key West (Monroe Co.). FLSharon Wells 1982 5. Florida Division of Archives, History and Records Management East side 7. Photo #55/63



Corner Whitehead and Fleming Streets, Key West (Monroe Co.), FL Sharon Wells 1982 5. Florida Division of Archives, History and

Key West Historic District

7. Photo #56/63

Records Management East side



Key West Historic District 400 Block of William Street, Key West (Monroe Co.), FLSharon Wells 1982 5. Florida Division of Archives, History and Records Management 6. East side 7. Photo #57/63



Key West Historic District 2. 500 Block William Street, Key West (Monroe Co.), FL 3. Sharon Wells 4. 1982 5. Florida Division of Archives, History and Records Management 6. West side

7. Photo #58/63



Key West Historic District 2. 522 Grinnel Street, Key West (Monroe Co.) Fl 3. Michael Zimny 4. 1982 5. Florida Division of Archieves, History and Records Management 6. North Elevation 7. Photo #59 /63



1. Kev West Historic District 2. 700 Block Fleming Street, Key West (Monroe Co.), FL 3. Sharon Wells 4. 1982 5. Florida Division of Archives, History and Records Management 6. West side 7. Photo #60/63



1. Key West Historic District 2. 600 Block White Street, Key West (Monroe Co.), FL 3. Sharon Wells 4. 1982 5. Florida Division of Archives, History and Records Management 6. West side 7. Photo #61/63



Key West Historic District Courthouse Annex/500 Whitehead Street, Key West (Monroe Co.),FL 3. Sharon Wells 1982 5. Florida Division of Archives, History and Records Management 6. West elevation

7. Photo #62/63



Key West Historic District Corner Greene and Simonton Streets, Key West (Monroe Co.),FL 3. Sharon Wells 1982 5. Florida Division of Archives, History and Records Management 6. East elevation

7. Photo #63 /63