

1. Detail 1525 Park Street Park Street Historic Commercial District 2. Alameda, California 3. Photographer: Xandra Malandra 4. Date: October 1981 5. Negative at Dept. of City Planning 6. Taken from north side of Times Way looking toward the southwest 7. Photo No. 1-1



West Side 1500 Block of Park Street 1513 – 1525 Park Street Park Street Historic Commercial District 1. Alameda, California
 Photographer: Rhoda Alvarez 4. Date: September 1981 5. Negative at Dept. of City Planning 6. Taken from east side of Park Street looking toward the southwest 7. Photo No. 1-2



- 1. 1511 Park Street
 - Park Street Historic Commercial District
- 2. Alameda, California
- 3. Photographer: Xandra Malandra
- 4. Date: September 1981
- 5. Negative at Dept. of City Planning
- 6. Taken from east side of Park Street looking west
- 7. Photo No. 1-3



1. 1505–07 Park Street Park Street Historic Commercial District Alameda, California 2. 3. Photographer: Xandra Malandra Date: September 1981 4. 5. Negative at Dept. of City Planning 6. Taken from east side of Park Street looking west 7. Photo No. 1-4



1. Odd Fellows Bldg. 1501 Park Street Park Street Historic Commercial District $\frac{2}{3}$. Alameda, California Photographer: Xandra Malandra 4. Date: September 1981 5. Negative at Dept. of City Planning 6. Taken from southeast corner Santa Clara Ave. & Park St. looking toward northwest. 7. Photo No. 1-5



1. Northside 2300 Block of Santa Clara Ave. Park Street Historic Commercial District 2. 3. Alameda, California Photographer: Rhoda Alvarez 4. Date: September 1981 5. 6. Negative at Dept of City Planning Taken from southeast corner Santa Clara Ave. & Park St. looking toward northwest 7. Photo No. 1-6



Parking Lot(#23) - Santa Clara Avenue 1. Park Street Historic Commercial District 2. Alameda, California 3. Photographer: Xandra Malandra 4. Date: October 1981 5. Negative at Dept. of City Planning 6. Taken from north side of Santa Clara Ave. looking toward the north 7. Photo No. 1-7



North side 2300 Block of Santa Clara Ave. Park Street Historic Commercial District $\frac{2}{3}$. Alameda, California Photographer: Rhoda Alvarez Date: September 1981 Negative at Dept. of City Planning Taken from south side of Santa Clara Ave. looking toward the northwest 7. Photo No. 1-8

1.

4.

5.

6.



Northeast corner Santa Clara Ave.&Oak St. Park Street Historic Commercial District 1. 2. Alameda, California 3. Photographer: Rhoda Alvarez Date: September 1981 4. Negative at Dept. of City Planning 5. Taken from southwest corner Santa Clara Ave. & Oak Street looking toward northeast 6. 7. Photo No. 1-9




- 1. East side 1400 Block of Oak Street Park Street Historic Commercial District
- 2. Alameda, California
- 3. Photographer: Rhoda Alvarez
- 4. Date: September 1981
- 5. Negative at Dept. of City Planning
- 6. Taken from southwest corner Santa Clara
- Ave. & Oak Street looking toward northeast 7 Photo No. 1-10



Southwest corner Park St.&Santa Clara Ave. Park Street Historic Commercial District Alameda, California 2. 3. 4. Photographer: Rhoda Alvarez Date: September 1981 5: Negative at Dept. of City Planning Taken from northeast corner Santa Clara Avenue&Park Street looking toward so west Photo No. 2-1



1. West side 1400 Block of Park Street Alameda Historic Commercial District 2. Alameda, California 3. Photographer: Rhoda Alvarez Date: September 1981
 Negative at Dept. of City Planning
 Taken from northeast corner Park St.&Santa Clara Ave. looking toward the southwest. 7. Photo No. 2-2




Boehmer Bldg. 1407¹/₂ - 1413 Park Street Park Street Historic Commercial District 1. 2. Alameda, California 3. Photographer: Xandra Malandra 4. Date: October 1981 5. Negative at Dept. of City Planning 6. Taken from east side 1400 block of Park Street looking toward the west 7. Photo No. 2-3



1. West side 1400 Block of Park Street Park Street Historic Commercial District 2. Alameda, California 3. Photographer: Xandra Malandra 4. Date: September 1981 5. Negative at Dept. of City Planning Taken from southeast corner Park Street & 6. Central Ave. looking toward the northeast 7. Photo No. 2-4



1 North side of 2300 Block Central Avenue Park Street Historic Commercial District 2. Alameda, California 3. Photographer: Rhoda Alvarez 4. Date: September 1981 5. Negative at Dept. of City Planning 6. Taken from south side 2400 block Central Avenue looking toward the northwest 7. Photo No. 2-5



Alameda Theatre, 2315-2323 Central Ave. Park Street Historic Commercial District Alameda, California Photographer: Xandra Malandra Date: October 1981 Negative at Dept. of City Planning Taken from south side 2300 block Central Ave. looking toward the northeast 7. Photo No. 2-6

1.

2.

3.

4.

5.

6.



South side 2300 Block Central Avenue 1. Park Street Historic Commercial District Alameda, California
 Photographer: Xandra Malandra 4. Date: September 1981 5. Negative at Dept. of City Planning Taken from northeast corner Park Street 6. & Central Ave. looking toward southwest 7. Photo No. 3-1



West side 1300 Block Park Street 1. Park Street Historic Commercial District 2. Alameda, California 3. Photographer: Rhoda Alvarez 4. Date: September 1981 5. Negative at Dept. of City Planning 6. Taken from east side of Park Street looking toward the northwest 7. Photo No. 3-2



1. 1349 Park Street Park Street Historic Commercial District 2. Alameda, California 3. Photographer: Xandra Malandra 4. Date: September 1981 5. Negative at Dept. of City Planning 6. Taken from east side 1300 block Park St. looking toward the west 7. Photo No. 3-3



- 1. Northwest corner Park St. & Alameda Ave. Park Street Historic Commercial District
- 2. Alameda, California
- 3. Photographer: Xandra Malandra
- 4. Date: September 1981
- 5. Negative at Dept. of City Planning
- 6. Taken from east side 1300 block Park St. looking toward the northwest
- 7. Photo No. 3-4




1. $2310-2310\frac{1}{2}$ Alameda Avenue Park Street Historic Commercial District 2. Alameda, California 3. Photographer: Xandra Malandra 4. Date: October 1981 5. Negative at Dept. of City Planning 6. Taken from north side 2300 block Alameda Avenue looking toward the south 7. Photo No. 4-1



1. New Masonic Temple 2312-2324 Alameda Ave. Park Street Historic Commercial District Alameda, California
 Photographer: Xandra Malandra 4. 5. Date: October 1981 Negative at Dept. of City Planning Taken from east side 1300 block Park St. 6. looking toward the southwest 7. Photo No. 4-2



Old Masonic Hall 1327-1333 Park Street 1. Park Street Historic Commercial District 2. Alameda, California 3. Photographer: Xandra Malandra 4. Date: September 1981 5. Negative at Dept. of City Planning 6. Taken from east side 1300 block Park St. looking toward the southwest 7 Photo No. 4-3



1. West side 1300 Block Park Street Park Street Historic Commercial District 2. Alameda, California 3. Photographer: Rhoda Alvarez Date: September 1981 4. Negative at Dept. of City Planning 5. Taken from southeast corner Park Street & 6. Encinal Ave. looking toward the northwest Photo No. 4-4 7.



1. Derby Block, east side 1300 Block Park St. Park Street Historic Commercial District Alameda, California
 Photographer: Rhoda Alvarez Date: September 1981 4. Negative at Dept. of City Planning 5. 6. Taken from west side 1300 block Park St. looking toward the northeast 7. Photo No. 5-1



1. Redwood Square 1332 Park Street Park Street Historic Commercial District 2. Alameda, California 3. Photographer: Rhoda Alvarez 4. Date: September 1981 5. Negative at Dept. of City Planning 6. Taken from 1300 block east side of Park Street looking toward the east. 7. Photo No. 5-2



1. Redwood Square 1332 Park Street Park Street Historic Commercial District Alameda, California 2. 3. Photographer: Rhoda Alvarez 4. Date: September 1981 5. Negative at Dept. of City Planning 6. Taken from Redwood Square looking toward the west 7. Photo No. 5-3



Farnham/Delanoy Block east side 1300 block Park Street 1. Park Street Historic Commercial District Alameda, California Photographer: Rhoda Alvarez Date: September 1981 Negative at Dept. of City Planning 6. Taken from west side 1300 block Park St. looking toward the northeast Photo No. 5-4

 $\frac{2}{3}$.

4.

5.

7.



1. Detail: Farnham Block Storefronts East side 1300 Block Park Street Park Street Historic Commercial District 2. Alameda, California 3. Photographer: Rhoda Alvarez 4. Date: September 1981 5. Negative at Dept. of City Planning Taken from east side 1300 block Park St. 6. looking toward the north 7. Photo No. 5-5



Southwest corner Centerl&Park Avenues 1. Park Street Historic Commercial District $^{2.}_{3.}$ Alameda, California Photográpher: Xandra Malandra 4. Date: October 1981 5. Negative at Dept. of City Planning 6. Taken from northeast corner Central Ave. & Park Ave. looking toward the southwest 7. Photo No. 5-6



- 1. Old Post Office and north side 2400 Block Central Avenue
 - Park Street Historic Commercial District Alameda, California
- Alameda, California
 Photographer: Xandra Malandra
- 4. Date: October 1981
- 5. Negative at Dept. of City Planning
- 6. Taken from southeast cor. Central&Park Aves looking toward the northwest
- 7. Photo No. 6-1



1. Northeast corner Park St. & Central Avenue Park Street Historic Commercial District 2. Alameda, California 3. Photographer: Rhoda Alvarez 4. Date: September 1981 5. Negative at Dept. of City Planning
 6. Taken from southwest corner Park Street & Central Ave. looking toward the northeast 7. Photo No. 6-2



1400 Block Park Street (east side) Park Street Historic Commercial District Alameda, California Photográpher: Xandra Malandra Date: September 1981 Negative at Dept. of City Planning Taken from southwest cor. Park St. and Central Ave. looking toward northeast Photo No. 6-3

1.

2:3: 4:

5.

6.

7.



1420-1424 Park Street (east side) Park Street Historic Commercial District Alameda, California Photographer: Xandra Malandra Date: September 1981 Negative at Dept. of City Planning Taken from west side 1400 block Park St. looking east Photo No. 6-4

1.

2.

3.

4.

5.

6.

7.



Tucker Block, southeast cor.Park Street and Santa Clara Avenue Park Street Historic Commercial District Alameda, California Photographer: Rhoda Alvarez Date: September 1981 Negative at Dept. of City Planning Taken from northwest corner Park St. and Santa Clara Ave. looking toward southeast Photo No. 6-5

1.

 $\frac{2}{3}$.

4. 5. 6.

7



Old Oak Theatre, southwest corner Santa 1. Clara Ave. & Park Avenue Park Street Historic Commercial District Alameda, California 2.3.4.56 Photographer: Xandra Malandra Date: October 1981 Negative at Dept. of City Planning Taken from northside 2400 block Santa Clara Ave. looking toward southwest 7. Photo No. 6-6



- Northwest corner Park St.&Santa Clara Ave. Park Street Historic Commercial District
 Alameda, California
 Photographer: Xandra Malandra
- 4. Date: October 1981
- Negative at Dept. of City Planning
 Taken from southwest corner Park St. and Santa Clara Ave. looking toward northeast
- 7. Photo No. 7-1



Southeast corner Park St. & Webb Ave. 1. Park Street Historic Commercial District 2. Alameda, California 3. Photographer: Xandra Malandra 4. Date: September 1981 5. Negative at Dept. of City Planning 6. Taken from west side 1500 block Park St. looking toward the southeast. 7. Photo No. 7-2



1. 2412 Webb Ave. parking alley southside 2400 block Webb Avenue Park Street Historic Commercial District 2. 3. 4. Alameda, California Photographer: Xandra Malandra Date: September 1981 5 Negative at Dept. of City Planning 6. Taken from 2400 block Webb Avenue looking south 7. Photo No. 7-3



2412 Webb Avenue 1. Park Street Historic Commercial District 2. Alameda, California 3. Photographer: Rhoda Alvarez 456 Date: September 1981 Negative at Dept. of City Planning Taken from mid-Webb Ave. looking South 7. Photo No. 7-4



2411 Webb Avenue Park Street Historic Commercial District Alameda, California Photographer: Rhoda Alvarez Date: September 1981 Negative at Dept. of City Planning Taken from south side Webb Ave. looking north Photo No. 7-5

1.

2.

3.

4.

5.

6.

7.



1500 Block Park Street (east side) Park Street Historic Commercial District Alameda, California Photographer: Xandra Malandra Date: October 1981 Negative at Dept. of City Planning Taken from northwest cor.Park St.&Lincoln Ave. looking toward the southwest Photo No. 7-6


1.

2.3.


4.

5.

7.



1. Detail: 1532 Park Street Park Street Historic Commercial District 2. Alameda, California 3. Photographer: Xandra Malandra 4. Date: October 1981 5. Negative at Dept. of City Planning 6. Taken from sidewalk looking east toward 1532 Park Street 7. Photo No. 7-7



Southeast cor. Park St. & Lincoln Avenue Park Street Historic Commercial District 1. 2. Alameda, California 3. Photographer: Xandra Malandra 4. Date: October 1981 5. Negative at Dept. of City Planning 6. Taken from nowest cor. Park St. & Lincoln Avenue looking toward the southeast 7. Photo No. 7-8



- 1. 2490 Block Lincoln Ave.(south side) Park Street Historic Commercial District
- 2. Alameda, California
- 3. Photographer: Xandra Malandra
- 4. Date: October 1981
- 5. Negative at Dept. of City Planning
- 6. Taken from northwest cor.Park St.&Lincoln Avenue looking toward the east
- 7. Photo No. 7-9