

Form No. 10-301a (Pev. 10-7)

UNITED STATES DEPARTMENT OF THE INTERIOR
NATIONAL PARK SERVICE

NATIONAL REGISTER OF HISTORIC PLACES PROPERTY PHOTOGRAPH FORM

FOR NPS USE ONLY

RECEIVED JUL 2.2 1975

DATE ENTERED SEP 2 1975

SEE INSTRUCTIONS IN HOW TO COL	MPLETE NATIONAL REGISTER FORMS
TYPE ALL ENTRIES	ENCLOSE WITH PHOTOGRAPH

1 NAME

HISTORIC

Downtown Versailles Historic District

AND/OR COMMON

Same

2 LOCATION

CITY, TOWN

Versailles

___VICINITY OF

COUNTY

STATE Kentucky

3 PHOTO REFERENCE

PHOTO CREDIT Jim Curtis

DATE OF PHOTO 1974

NEGATIVE FILED AT

Woodford Sun, Versailles, Kentucky

4 IDENTIFICATION

DESCRIBE VIEW, DIRECTION, ETC. IF DISTRICT, GIVE BUILDING NAME & STREET Block A (1 thru 3) East side of North Main Street.

РНОТО NO. 1 № /Q



Form No. 10-301a (Pev. 10-7)

UNITED STATES DEPARTMENT OF THE INTERIOR SATIONAL PARK SERVICE

NATIONAL REGISTER OF HISTORIC PLACES PROPERTY PHOTOGRAPH FORM FOR NPS USE ONLY
RECEIVED JUL 2 2 1975

DATE ENTERED SEP 2 1975

SEE INSTRUCTIONS IN HOW TO COMPLETE NATIONAL REGISTER FORMS

NAME

HISTORIC

Downtown Versailles Historic District

Same

LOCATION

NEGATIVE FILED AT

AND/OR COMMON

CITY, TOWN

Versailles

VICINITY OF

COUNTY Woodford

DATE OF PHOTO 1974

STATE Kentucky

PHOTO NO.

3 PHOTO REFERENCE

PHOTO CREDIT Jim Curtis

Woodford Sun, Versailles, Kentucky

TYPE ALL ENTRIES ENCLOSE WITH PHOTOGRAPH

4 IDENTIFICATION

DESCRIBE VIEW, DIRECTION, ETC. IF DISTRICT, GIVE BUILDING NAME & STREET

Block A (1 thru 3). East side of North Main Street.

20/10



NATIONAL REGISTER OF HISTORIC PLACES PROPERTY PHOTOGRAPH FORM

FOR NPS USE ONLY

RECEIVED JUL 2 2 1975

SEP 2 1975

DATE ENTERED

SEE INSTRUCTIONS IN HOW TO COMPLETE NATIONAL REGISTER FORMS

TYPE ALL ENTRIES ENCLOSE WITH PHOTOGRAPH

1	NAME
---	------

HISTORIC

Downtown Versailles Historic District

AND/OR COMMON

Same

2 LOCATION

CITY, TOWN

__VICINITY OF

COUNTY

STATE Kentucky

•

3 PHOTO REFERENCE

Versailles

PHOTO CREDIT Billy Frank

DATE OF PHOTO 1974

NEGATIVE FILED AT Billy Frank, Versailles, Kentucky

4 IDENTIFICATION

DESCRIBE VIEW, DIRECTION, ETC. IF DISTRICT, GIVE BUILDING NAME & STREET

рното NO. 3 of 19

Block B (4-8). West side of Main Street.



Form No. 10-301a (Pev. 10-7-)

UNITED STATES DEPARTMENT OF THE INTERIOR
NATIONAL PARK SERVICE

NATIONAL REGISTER OF HISTORIC PLACES PROPERTY PHOTOGRAPH FORM

FOR NPS USE ONLY

RECEIVED JUL 2 2 1975

SEP 2 1975

SEE INSTRUCTIONS IN HOW TO COMPLETE NATIONAL REGISTER FORMS

TYPE ALL ENTRIES ENCLOSE WITH PHOTOGRAPH

1 NAME

HISTORIC

Downtown Versailles Historic District

AND/OR COMMON

Same

2 LOCATION

CITY, TOWN

VICINITY OF

COUNTY Woodford STATE

Kentucky

3 PHOTO REFERENCE

Versailles

PHOTO CREDIT Jim Curtis

DATE OF PHOTO 1974

NEGATIVE FILED AT

Woodford Sun, Versailles, Kentucky

4 IDENTIFICATION

DESCRIBE VIEW, DIRECTION, ETC. IF DISTRICT, GIVE BUILDING NAME & STREET

рното NO. 4 **4**/9

Block B (4 - 8). West side of Main Street.



Form No. 10-301a (Pev. 10-7:1) UNITED STATES DEPARTMENT OF THE INTERIOR FOR NPS USE ONLY NATIONAL PARK SERVICE RECEIVEDIUL 2 2 1975 NATIONAL REGISTER OF HISTORIC PLACES PROPERTY PHOTOGRAPH FORM DATE ENTERED SEE INSTRUCTIONS IN HOW TO COMPLETE NATIONAL REGISTER FORMS TYPE ALL ENTRIES ENCLOSE WITH PHOTOGRAPH NAME HISTORIC Downtown Versailles Historic District AND/OR COMMON Same LOCATION VICINITY OF CITY, TOWN

Versailles

Woodford County Sun, Versailles, Kentucky

COUNTY Woodford

DATE OF PHOTO 1974

STATE Kentucky

PHOTO REFERENCE PHOTO CREDIT

Jim Curtis


NEGATIVE FILED AT

IDENTIFICATION

DESCRIBE VIEW, DIRECTION, ETC. IF DISTRICT, GIVE BUILDING NAME & STREET Block C (9). East elevation of courthouse.

РНОТО NO.





Form No. 10-301a

UNITED STATES DEPARTMENT OF THE INTERIOR
NATIONAL PARK SERVICE

NATIONAL REGISTER OF HISTORIC PLACES PROPERTY PHOTOGRAPH FORM

FOR NPS USE ONLY

RECEIVED JUL 2 2 1975

DATE ENTERED SEP 2 1975

SEE INSTRUCTIONS IN HOW TO COMPLETE NATIONAL REGISTER FORMS

TYPE ALL ENTRIES ENCLOSE WITH PHOTOGRAPH

1 NAME

HISTORIC

Downtown Versailles Historic District

AND/OR COMMON

Same

Versailles

2 LOCATION

CITY, TOWN

__VICINITY OF

COUNTY

STATE Kentucky

3 PHOTO REFERENCE

PHOTO CREDIT Jim Curtis

DATE OF PHOTO 1974

NEGATIVE FILED AT Woodford Sun, Versailles, Kentucky

4 IDENTIFICATION

DESCRIBE VIEW, DIRECTION, ETC. IF DISTRICT, GIVE BUILDING NAME & STREET

PHOTO NO. 7 07 19

Block D (10 thru 12).



NATIONAL REGISTER OF HISTORIC PLACES PROPERTY PHOTOGRAPH FORM

FOR NPS USE ONLY

RECEIVEDUL 2 2 1975

DATE ENTERED SEP 2 1975

SEE INSTRUCTIONS IN HOW TO COMPLETE NATIONAL REGISTER FORMS

TYPE ALL ENTRIES ENCLOSE WITH PHOTOGRAPH

	1	NAME
--	---	------

HISTORIC

Downtown Versailles Historic District

AND/OR COMMON

Same

2 LOCATION

CITY, TOWN

__VICINITY OF

COUNTY Woodford STATE Kentucky

3 PHOTO REFERENCE

Versailles

PHOTO CREDIT Jim Curtis

DATE OF PHOTO 1974

NEGATIVE FILED AT

Woodford Sun, Versailles, Kentucky

4 IDENTIFICATION

DESCRIBE VIEW, DIRECTION, ETC. IF DISTRICT, GIVE BUILDING NAME & STREET

Block D. View of county jail, east elevation, No. 12.

рното NO. 8 27/9



Form No. 10-301a (Pev. 10-74)

UNITED STATES DEPARTMENT OF THE INTERIOR NATIONAL PARK SERVICE

NATIONAL REGISTER OF HISTORIC PLACES PROPERTY PHOTOGRAPH FORM

FOR NPS USE ONLY

RECEIVED JUL 22 1975

DATE ENTERED

SEE INSTRUCTIONS IN HOW TO COMPLETE NATIONAL REGISTER FORMS

TYPE ALL ENTRIES • ENCLOSE WITH PHOTOGRAPH

1 NAME

HISTORIC

Downtown Versailles Historic District

AND/OR COMMON

Same

2 LOCATION

CITY, TOWN

Versailles

__VICINITY OF

Woodford

STATE Kentucky

3 PHOTO REFERENCE

PHOTO CREDIT Jim Curtis

DATE OF PHOTO 1974

NEGATIVE FILED AT

Woodford Sun, Versailles, Kentucky

4 IDENTIFICATION

DESCRIBE VIEW, DIRECTION, ETC. IF DISTRICT, GIVE BUILDING NAME & STREET

PHOTO NO. 9 0 19

Block D (12 thru 13) East elevation.



Form No. 10-301a (Pev. 10-7+)

UNITED STATES DEPARTMENT OF THE INTERIOR NATIONAL PARK SERVICE

NATIONAL REGISTER OF HISTORIC PLACES PROPERTY PHOTOGRAPH FORM

FOR NPS USE ONLY

RECEIVED JUL 2 2 1975

DATE ENTERED SEP 2 1975

SEE INSTRUCTIONS IN HOW TO COMPLETE NATIONAL REGISTER FORMS

TYPE ALL ENTRIES ENCLOSE WITH PHOTOGRAPH

1 NAME

HISTORIC

Downtown Versailles Historic District

AND/OR COMMON

Same

Versailles

2 LOCATION

CITY, TOWN

___VICINITY OF

COUNTY Woodford STATE Kentucky

3 PHOTO REFERENCE

PHOTO CREDIT Jim Curtis

DATE OF PHOTO 1974

NEGATIVE FILED AT Woodford Sun, Versailles, Kentucky

4 IDENTIFICATION

DESCRIBE VIEW, DIRECTION, ETC. IF DISTRICT, GIVE BUILDING NAME & STREET

PHOTO NO. 10 0/19

Block D (Brown House & Versailles Police Department 14, 15). North elevation.

The tell of the little and



NATIONAL REGISTER OF HISTORIC PLACES PROPERTY PHOTOGRAPH FORM

FOR NES USE ONLY
RECEIVED JUL 2 2 1975

DATE ENTERED SEP 2 1975

SEE INSTRUCTIONS IN HOW TO COMPLETE NATIONAL REGISTER FORMS

TYPE ALL ENTRIES ENCLOSE WITH PHOTOGRAPH _____

1 NAME

HISTORIC

Downtown Versailles Historic District

AND/OR COMMON Same

2 LOCATION

CITY, TOWN

Versailles

Woodford

STATE Kentucky

3 PHOTO REFERENCE

PHOTO CREDIT Jim Curtis

DATE OF PHOTO 1974

NEGATIVE FILED AT

Woodford Sun, Versailles, Kentucky

4 IDENTIFICATION

DESCRIBE VIEW, DIRECTION, ETC. IF DISTRICT, GIVE BUILDING NAME & STREET

рното NO. 11 of 19

Block D, north elevation (14 thru 15).



NATIONAL REGISTER OF HISTORIC PLACES PROPERTY PHOTOGRAPH FORM

FOR NPS USE ONLY

RECEIVED JUL 2.2 1975

DATE ENTERED SEP 2

SEE INSTRUCTIONS IN HOW TO COMPLETE NATIONAL REGISTER FORMS

TYPE ALL ENTRIES ENCLOSE WITH PHOTOGRAPH

1 NAME

HISTORIC

Downtown Versailles Historic District

AND/OR COMMON Same

2 LOCATION

CITY, TOWN

___VICINITY OF

COUNTY Woodford state Kentucky

3 PHOTO REFERENCE

Versailles

PHOTO CREDIT

Jim Sames

DATE OF PHOTO

November, 1974

NEGATIVE FILED AT Woodford Sun, Versailles, Kentucky

4 IDENTIFICATION

DESCRIBE VIEW, DIRECTION, ETC. IF DISTRICT, GIVE BUILDING NAME & STREET

рното NO. 12 0 / 19

Block E (16 thru 21). East side of Main Street.



Form No. 10-301a

UNITED STATES DEPARTMENT OF THE INTERIOR
NATIONAL PARK SERVICE

NATIONAL REGISTER OF HISTORIC PLACES PROPERTY PHOTOGRAPH FORM

FOR NPS USE ONLY

RECEIVED JUL 2 2 1975

SEP 2 1975

DATE ENTERED

SEE INSTRUCTIONS IN HOW TO COMPLETE NATIONAL REGISTER FORMS

TYPE ALL ENTRIES ENCLOSE WITH PHOTOGRAPH

1 NAME

HISTORIC

Downtown Versailles Historic District

AND/OR COMMON

Same

2 LOCATION

CITY, TOWN

____VICINITY OF

COUNTY

STATE Kentucky

3 PHOTO REFERENCE

PHOTO CREDIT

NEGATIVE FILED AT

Jim Sames

Versailles

Woodford Sun, Versailles, Kentucky

DATE OF PHOTO

November, 1974

4 IDENTIFICATION


DESCRIBE VIEW, DIRECTION, ETC. IF DISTRICT, GIVE BUILDING NAME & STREET

рното NO. 13.0 / 19

Block E (17 - 22).



NATIONAL REGISTER OF HISTORIC PLACES PROPERTY PHOTOGRAPH FORM



SEE INSTRUCTIONS IN HOW TO COMPLETE NATIONAL REGISTER FORMS

TYPE ALL ENTRIES ENCLOSE WITH PHOTOGRAPH _____

1 NAME

HISTORIC

Downtown Versailles Historic District

AND/OR COMMON

Same

2 LOCATION

CITY, TOWN

Versailles

___VICINITY OF

COUNTY Woodford STATE Kentucky

3 PHOTO REFERENCE

PHOTO CREDIT Jim Curtis

DATE OF PHOTO 1974

NEGATIVE FILED AT

Woodford Sun, Versailles, Kentucky

4 IDENTIFICATION

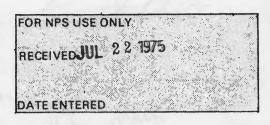
DESCRIBE VIEW, DIRECTION, ETC. IF DISTRICT, GIVE BUILDING NAME & STREET

Block E (21 - 22). Photo showing recent remodeling.

рното NO. 14 об 19



NATIONAL REGISTER OF HISTORIC PLACES PROPERTY PHOTOGRAPH FORM



SEE INSTRUCTIONS IN HOW TO COMPLETE NATIONAL REGISTER FORMS

TYPE ALL ENTRIES ENCLOSE WITH PHOTOGRAPH

1	NAME
	TALTIATIT

HISTORIC

Downtown Versailles Historic District

AND/OR COMMON

Same

2 LOCATION

CITY, TOWN

___VICINITY OF

Woodford

STATE Kentucky

3 PHOTO REFERENCE

Versailles

PHOTO CREDIT Jim Curtis

DATE OF PHOTO 1974

NEGATIVE FILED AT Woodford Sun, Versailles, Kentucky

4 IDENTIFICATION

DESCRIBE VIEW, DIRECTION, ETC. IF DISTRICT, GIVE BUILDING NAME & STREET Block E (21 - 22). Photo showing recent remodeling.

PHOTO NO. 15 4/9



Form No. 10-301a (Pev. 10-7)

UNITED STATES DEPARTMENT OF THE INTERIOR
NATIONAL PARK SERVICE

NATIONAL REGISTER OF HISTORIC PLACES PROPERTY PHOTOGRAPH FORM

FOR NPS USE ONLY

RECEIVEDUL 2 2 1975

DATE ENTERED SEP 2

SEE INSTRUCTIONS IN HOW TO COMPLETE NATIONAL REGISTER FORMS

TYPE ALL ENTRIES ENCLOSE WITH PHOTOGRAPH

1 NAME

HISTORIC

Downtown Versailles Historic District

AND/OR COMMON

Same

2 LOCATION

CITY, TOWN

Versailles

_VICINITY OF

COUNTY

STATE Kentucky

3 PHOTO REFERENCE

PHOTO CREDIT Jim Curtis

DATE OF PHOTO 1974

NEGATIVE FILED AT

Woodford Sun, Versailles, Kentucky

4 IDENTIFICATION

DESCRIBE VIEW, DIRECTION, ETC. IF DISTRICT, GIVE BUILDING NAME & STREET

Block F (28 - 22). East side of Main Street.

20-20

(see 8/20/75 letter within)

рното NO. 16 of 19



NATIONAL REGISTER OF HISTORIC PLACES PROPERTY PHOTOGRAPH FORM

FOR NPS USE ONLY

RECEIVEDUL 2 2 1975

DATE ENTERED SEP 2 1975

SEE INSTRUCTIONS IN HOW TO COMPLETE NATIONAL REGISTER FORMS

TYPE ALL ENTRIES ENCLOSE WITH PHOTOGRAPH

1 NAME

HISTORIC

Downtown Versailles Historic District

AND/OR COMMON

Same

2 LOCATION

CITY, TOWN

___VICINITY OF

COUNTY Woodford STATE Kentuc ky

3 PHOTO REFERENCE

Versailles

PHOTO CREDIT Jim Curtis

DATE OF PHOTO 1974

NEGATIVE FILED AT

Woodford Sun, Versailles, Kentucky

4 IDENTIFICATION

DESCRIBE VIEW, DIRECTION, ETC. IF DISTRICT, GIVE BUILDING NAME & STREET

Block G (29thru 30). West elevation.

рното NO. 17 X 19





Form No. 10-301a

UNITED STATES DEPARTMENT OF THE INTERIOR

NATIONAL REGISTER OF HISTORIC PLACES PROPERTY PHOTOGRAPH FORM

FOR NPS USE ONLY

RECEIVED JUL 2.2 1975

DATE ENTERED SEP 2 1975

SEE INSTRUCTIONS IN HOW TO COMPLETE NATIONAL REGISTER FORMS

TYPE ALL ENTRIES ENCLOSE WITH PHOTOGRAPH

1 NAME

HISTORIC

Downtown Versailles Historic District

AND/OR COMMON Same

2 LOCATION

CITY. TOWN

Versailles

__VICINITY OF

COUNTY Woodford

STATE Kentucky

3 PHOTO REFERENCE

PHOTO CREDIT

Jim Curtis

DATE OF PHOTO 1974

NEGATIVE FILED AT

Woodford Sun, Versailles, Kentucky

4 IDENTIFICATION

DESCRIBE VIEW, DIRECTION, ETC. IF DISTRICT, GIVE BUILDING NAME & STREET

Block G (No. 31 - 34). West side of Main.

рното NO. 18 of 19



NATIONAL REGISTER OF HISTORIC PLACES PROPERTY PHOTOGRAPH FORM

FOR NPS USE ONLY

RECEIVEDJUL 2.2 1975

DATE ENTERED SEP 2

SEE INSTRUCTIONS IN HOW TO COMPLETE NATIONAL REGISTER FORMS

TYPE ALL ENTRIES ENCLOSE WITH PHOTOGRAPH

1 NAME

HISTORIC

Downtown Versailles Historic District

AND/OR COMMON

Same

2 LOCATION

CITY TOWN

___VICINITY OF

COUNTY

STATE Kentucky

3 PHOTO REFERENCE

Versailles

PHOTO CREDIT

Jim Curtis

DATE OF PHOTO 1974

NEGATIVE FILED AT

Woodford Sun, Versailles, Kentucky

4 IDENTIFICATION

DESCRIBE VIEW, DIRECTION, ETC. IF DISTRICT, GIVE BUILDING NAME & STREET

Block H (No. 35). View of Dean House fronting on Morgan Street.

рното NO. 19 df / 9



Form No. 10-301a (Rev. 10-74)

UNITED STATES DEPARTMENT OF THE INTERIOR
NATIONAL PARK SERVICE

NATIONAL REGISTER OF HISTORIC PLACES PROPERTY PHOTOGRAPH FORM

FOR NPS USE ONLY

AUG 2 6 1975

RECEIVED

SEP 2

DATE ENTERED

SEE INSTRUCTIONS IN HOW TO COMPLETE NATIONAL REGISTER FORMS

TYPE ALL ENTRIES -- ENCLOSE WITH PHOTOGRAPH

1 NAME

HISTORIC
Downtown Versailles Historic District

AND/OR COMMON

2 LOCATION

CITY, TOWN Versailles ___VICINITY OF

COUNTY Woodford STATE Kentucky

3 PHOTO REFERENCE

PHOTO CREDIT

Jim Curtis

DATE OF PHOTO 1975

NEGATIVE FILED AT

Versailles

4 IDENTIFICATION

DESCRIBE VIEW, DIRECTION, ETC. IF DISTRICT, GIVE BUILDING NAME & STREET Building No. 30 in Glock G on west side of Main Street

PHOTO NO. 20 (lafer, addition)