

UNITED STATES DEPARTMENT OF THE INTERIOR NATIONAL PARK SERVICE

NATIONAL REGISTER OF HISTORIC PLACES PROPERTY PHOTOGRAPH FORM

FOR NPS USE ONLY

RECEIVED

MAR 2 2 1976

DATE ENTERED SEP 3 1976

SEE INSTRUCTIONS IN HOW TO COMPLETE NATIONAL REGISTER FORMS

TYPE ALL ENTRIES -- ENCLOSE WITH PHOTOGRAPH

1 NAME

HISTORIC

Old Saybrook South Green

AND/OR COMMON

2 LOCATION

CITY, TOWN Old Saybrook

___VICINITY OF

COUNTY Connecticut

STATE Middlesex

3 PHOTO REFERENCE

PHOTO CREDIT

Stephen J. Raiche

DATE OF PHOTO Dec. 31, 1975

NEGATIVE FILED AT

Connecticut Historical Commission

4 IDENTIFICATION

DESCRIBE VIEW, DIRECTION, ETC. IF DISTRICT, GIVE BUILDING NAME & STREET


PHOTO NO.

٦

Southwest side Pennywise Lane; view northwest showing Methodist Parsonage, ca. 1825 (rear ell) in foreground.



NATIONAL REGISTER OF HISTORIC PLACES PROPERTY PHOTOGRAPH FORM



SEE INSTRUCTIONS IN HOW TO COMPLETE NATIONAL REGISTER FORMS TYPE ALL ENTRIES -- ENCLOSE WITH PHOTOGRAPH



NAME

HISTORIC

Old Saybrook South Green

AND/OR COMMON



LOCATION

CITY, TOWN Old Saybrook

___VICINITY OF

COUNTY Connecticut Middlesex



PHOTO REFERENCE

PHOTO CREDIT

Stephen J. Raiche

DATE OF PHOTO Dec. 31, 1975

NEGATIVE FILED AT

Connecticut Historical Commission



IDENTIFICATION

DESCRIBE VIEW, DIRECTION, ETC. IF DISTRICT, GIVE BUILDING NAME & STREET

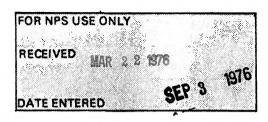
PHOTO NO.

2

North side Old Boston Post Road, view northwest showing Judge William Lynde House (1791) foreground and Captain William Clark House (1790) background.



NATIONAL REGISTER OF HISTORIC PLACES PROPERTY PHOTOGRAPH FORM



SEE INSTRUCTIONS IN HOW TO COMPLETE NATIONAL REGISTER FORMS TYPE ALL ENTRIES -- ENCLOSE WITH PHOTOGRAPH



NAME

HISTORIC

Old Saybrook South Green

AND/OR COMMON



LOCATION

CITY. TOWN Old Saybrook

___VICINITY OF

Connecticut

STATE Middlesex



PHOTO REFERENCE

PHOTO CREDIT

Stephen J. Raiche

DATE OF PHOTO Dec. 31, 1975

NEGATIVE FILED AT

Connecticut Historical Commission



IDENTIFICATION


DESCRIBE VIEW, DIRECTION, ETC. IF DISTRICT, GIVE BUILDING NAME & STREET

PHOTO NO.

East side Main Street, view southeast showing Samuel Pratt House (1874) foreground; Grace Episcopal Church (1872), center, and Episcopal Rectory (1873), background.



NATIONAL REGISTER OF HISTORIC PLACES PROPERTY PHOTOGRAPH FORM



SEE INSTRUCTIONS IN HOW TO COMPLETE NATIONAL REGISTER FORMS TYPE ALL ENTRIES -- ENCLOSE WITH PHOTOGRAPH _____



NAME

HISTORIC

Old Saybrook South Green

AND/OR COMMON



LOCATION

CITY. TOWN Old Saybrook

___VICINITY OF

Connecticut

STATE Middlesex



PHOTO REFERENCE

PHOTO CREDIT

Stephen J. Raiche

DATE OF PHOTO Dec. 31, 1975

NEGATIVE FILED AT

Connecticut Historical Commission



IDENTIFICATION

DESCRIBE VIEW, DIRECTION, ETC. IF DISTRICT, GIVE BUILDING NAME & STREET


PHOTO NO.

West side Main Street, view southwest showing James Pharmacy, foreground, and Deacon Timothy Pratt House (ca 1746), background.



UNITED STATES DEPARTMENT OF THE INTERIOR NATIONAL PARK SERVICE

NATIONAL REGISTER OF HISTORIC PLACES PROPERTY PHOTOGRAPH FORM



SEE INSTRUCTIONS IN HOW TO COMPLETE NATIONAL REGISTER FORMS

TYPE ALL ENTRIES -- ENCLOSE WITH PHOTOGRAPH



NAME

HISTORIC

Old Saybrook South Green

AND/OR COMMON



LOCATION

CITY. TOWN Old Saybrook

___VICINITY OF

COUNTY Connecticut STATE Middlesex



PHOTO REFERENCE

PHOTO CREDIT

Stephen J. Raiche

DATE OF PHOTO Dec. 31, 1975

NEGATIVE FILED AT

Connecticut Historical Commission



IDENTIFICATION


DESCRIBE VIEW, DIRECTION, ETC. IF DISTRICT, GIVE BUILDING NAME & STREET

PHOTO NO.

East side Main Street, view northeast, showing south to north Congregational Parish House (1875), Congregational Church (1840) and Samuel William Pratt House (National Register of Historic Places, 1767).



NATIONAL REGISTER OF HISTORIC PLACES PROPERTY PHOTOGRAPH FORM



SEE INSTRUCTIONS IN HOW TO COMPLETE NATIONAL REGISTER FORMS TYPE ALL ENTRIES -- ENCLOSE WITH PHOTOGRAPH



HISTORIC

Old Saybrook South Green

AND/OR COMMON



LOCATION

CITY. TOWN Old Saybrook

____VICINITY OF

COUNTY Connecticut STATE Middlesex



PHOTO REFERENCE

PHOTO CREDIT

Stephen J. Raiche

DATE OF PHOTO Dec. 31, 1975

NEGATIVE FILED AT

Connecticut Historical Commission



IDENTIFICATION

DESCRIBE VIEW, DIRECTION, ETC. IF DISTRICT, GIVE BUILDING NAME & STREET


PHOTO NO.

6

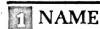
Richard Pratt House, circa 1800, Pennywise Lane, view northeast.



NATIONAL REGISTER OF HISTORIC PLACES PROPERTY PHOTOGRAPH FORM



SEE INSTRUCTIONS IN HOW TO COMPLETE NATIONAL REGISTER FORMS TYPE ALL ENTRIES -- ENCLOSE WITH PHOTOGRAPH



HISTORIC

Old Saybrook South Green

AND/OR COMMON



LOCATION

CITY. TOWN Old Saybrook

___VICINITY OF

Connecticut

STATE Middlesex



PHOTO REFERENCE

PHOTO CREDIT

Stephen J. Raiche

DATE OF PHOTO Dec. 31, 1975

NEGATIVE FILED AT

Connecticut Historical Commission



IDENTIFICATION

DESCRIBE VIEW, DIRECTION, ETC, IF DISTRICT, GIVE BUILDING NAME & STREET


PHOTO NO.

7

Samuel William Hart House (National Register of Historic Places, 1767), Main Street, view southeast. Restoration work in progress; financed in part by grant from National Park Service under National Historic Preservation Act.



NATIONAL REGISTER OF HISTORIC PLACES PROPERTY PHOTOGRAPH FORM



SEE INSTRUCTIONS IN HOW TO COMPLETE NATIONAL REGISTER FORMS TYPE ALL ENTRIES -- ENCLOSE WITH PHOTOGRAPH



NAME

HISTORIC

Old Saybrook South Green

AND/OR COMMON



LOCATION

CITY. TOWN Old Saybrook

____VICINITY OF

Connecticut

STATE Middlesex



PHOTO REFERENCE

PHOTO CREDIT

Stephen J. Raiche

DATE OF PHOTO Dec. 31, 1975

NEGATIVE FILED AT

Connecticut Historical Commission



IDENTIFICATION

DESCRIBE VIEW, DIRECTION, ETC. IF DISTRICT, GIVE BUILDING NAME & STREET


PHOTO NO.

8

Humphrey Pratt Tavern (1785), Main Street, view northwest



NATIONAL REGISTER OF HISTORIC PLACES PROPERTY PHOTOGRAPH FORM



SEE INSTRUCTIONS IN HOW TO COMPLETE NATIONAL REGIS	STER F	FORMS
TYPE ALL ENTRIES ENCLOSE WITH PHOTOG	RAPL	4

1 NAME

HISTORIC

Old Saybrook South Green

AND/OR COMMON

LOCATION

CITY. TOWN Old Saybrook

___VICINITY OF

COUNTY Connecticut STATE Middlesex

R PHOTO REFERENCE

Stephen J. Raiche

DATE OF PHOTO Dec. 31, 1975

NEGATIVE FILED AT

Connecticut Historical Commission

IDENTIFICATION

DESCRIBE VIEW, DIRECTION, ETC. IF DISTRICT, GIVE BUILDING NAME & STREET


PHOTO NO.

9

Congregational Parish House (1875), foreground and Congregational Church (1840), background, view northeast.



NATIONAL REGISTER OF HISTORIC PLACES PROPERTY PHOTOGRAPH FORM



SEE INSTRUCTIONS IN HOW TO COMPLETE NATIONAL REGISTER FORMS

TYPE ALL ENTRIES -- ENCLOSE WITH PHOTOGRAPH

nI

NAME

HISTORIC

Old Saybrook South Green

AND/OR COMMON

2

LOCATION

CITY, TOWN Old Saybrook

___VICINITY OF

COUNTY Connecticut

Middlesex

3

PHOTO REFERENCE

Stephen J. Raiche

DATE OF PHOTO Dec. 31, 1975

NEGATIVE FILED AT

Connecticut Historical Commission

4

IDENTIFICATION

DESCRIBE VIEW, DIRECTION, ETC. IF DISTRICT, GIVE BUILDING NAME & STREET

PHOTO NO.

10

James Pharmacy, Pennywise Lane, view southwest



UNITED STATES DEPARTMENT OF THE INTERIOR NATIONAL PARK SERVICE

NATIONAL REGISTER OF HISTORIC PLACES PROPERTY PHOTOGRAPH FORM

FOR NPS U	SE ONLY	'	3.2	
RECEIVED	MAR 2	2 1976		
DATE ENTE		SEP	3 1	976

SEE INSTRUCTIONS IN HOW TO COMPLETE NATIONAL REGISTER FORMS

TYPE ALL ENTRIES -- ENCLOSE WITH PHOTOGRAPH

า	NA	ME
ES. 255		

HISTORIC

Old Saybrook South Green

AND/OR COMMON

2 LOCATION

CITY. TOWN Old Saybrook

___VICINITY OF

COUNTY Connecticut STATE Middlesex

PHOTO REFERENCE

PHOTO CREDIT

Stephen J. Raiche

DATE OF PHOTO Dec. 31, 1975

NEGATIVE FILED AT

Connecticut Historical Commission

1 IDENTIFICATION

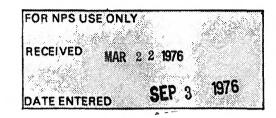
DESCRIBE VIEW, DIRECTION, ETC. IF DISTRICT, GIVE BUILDING NAME & STREET

PHOTO NO.

Residence at southeast corner Old Boston Post Road and Pennywise Lane; main house block, ca. 1850, built in style of late vernacular Greek Revival; side ell possibly circa 1790; view southwest.



NATIONAL REGISTER OF HISTORIC PLACES PROPERTY PHOTOGRAPH FORM



SEE INSTRUCTIONS IN HOW TO COMPLETE NATIONAL REGISTER FORMS TYPE ALL ENTRIES -- LENCLOSE WITH PHOTOGRAPH



HISTORIC

Old Saybrook South Green

AND/OR COMMON

LOCATION

CITY. TOWN Old Saybrook

___VICINITY OF

COUNTY Connecticut STATE Middlesex

PHOTO REFERENCE

Stephen J. Raiche

DATE OF PHOTO Dec. 31, 1975

NEGATIVE FILED AT

Connecticut Historical Commission

4 IDENTIFICATION

DESCRIBE VIEW, DIRECTION, ETC. IF DISTRICT, GIVE BUILDING NAME & STREET

PHOTO NO.


12

Augustus Busynell House, 1872, Old Boston Post Road, view south



UNITED STATES DEPARTMENT OF THE INTERIOR NATIONAL PARK SERVICE

NATIONAL REGISTER OF HISTORIC PLACES PROPERTY PHOTOGRAPH FORM



SEE INSTRUCTIONS IN HOW TO COMPLETE NATIONAL REGISTER FORMS TYPE ALL ENTRIES -- ENCLOSE WITH PHOTOGRAPH

NAME

HISTORIC

Old Saybrook South Green

AND/OR COMMON

2 LOCATION

CITY TOWN Old Saybrook

___VICINITY OF

COUNTY Connecticut STATE Middlesex

PHOTO REFERENCE

Stephen J. Raiche

DATE OF PHOTO Dec. 31, 1975

NEGATIVE FILED AT

Connecticut Historical Commission

4 IDENTIFICATION

DESCRIBE VIEW, DIRECTION, ETC. IF DISTRICT, GIVE BUILDING NAME & STREET


PHOTO NO.

13

Acton Library, 1873, Old Boston Post Road at Pennywise Lane, view south



NATIONAL REGISTER OF HISTORIC PLACES PROPERTY PHOTOGRAPH FORM



SEE INSTRUCTIONS IN HOW TO COMPLETE NATIONAL REGISTER FORMS TYPE ALL ENTRIES -- ENCLOSE WITH PHOTOGRAPH



HISTORIC

Old Saybrook South Green

AND/OR COMMON

LOCATION

CITY. TOWN Old Saybrook

___VICINITY OF

COUNTY Connecticut STATE Middlesex

PHOTO REFERENCE

Stephen J. Raiche

DATE OF PHOTO Dec. 31, 1975

NEGATIVE FILED AT

Connecticut Historical Commission

IDENTIFICATION

DESCRIBE VIEW, DIRECTION, ETC. IF DISTRICT, GIVE BUILDING NAME & STREET

PHOTO NO.

14

Episcopal Rectory (1873), Main Street, Grace Episcopal Church (1872) in background; view northeast.



Old Saybrook South Green
Old Saybrook, CT
Clark Strickland Photo 4/29/76
Connecticut Historical Commission
(meddlesse Co., Conn.

Northeast side of Pennywise Lane; view northwest; #11 Pennywise Lane in foreground.

Photo #15

9/8/76

JUN 2 3 1976



Old Saybrook South Green Old Saybrook, CT Clark Strickland Photo 4/29/76 Connecticut Historical Commission Musalum Co. Lown

Southwest side of Pennywise Lane; view southeast; #54 Pennywise Lane in foreground

Photo #16

9/3/74 JUN 2 3 1976



Old Saybrook South Green
Old Saybrook, CT
Clark Strickland Photo 4/29/76
Connecticut Historical Commission
The Malesuf Co. Comm

North side of Old Boston Post Road; view northwest; First Church of Christ Scientist (#25) foreground Photo #17 9/3/76 JUN 2 3 1976