

10 Z

0

2

S

Z

ш

ш

UNITED STATES DEPARTMENT OF THE INTERIOR NATIONAL PARK SERVICE

NATIONAL REGISTER OF HISTORIC PLACES PROPERTY PHOTOGRAPH FORM

Kentucky	
COUNTY	
Jefferson	
FOR NPS USE ON	LY
ENTRY NUMBER	DATE
FEB 7 1975	

(Type all entries - attach to or enclose with photograph) 1. NAME Old Louisville Residential District COMMON: Same AND/OR HISTORIC: 2. LOCATION STREET AND NUMBER: Boundaries shown on site plan map CITY OR TOWN: Louisville STATE: COUNTY: RECEIVED CODE CODE Kentucky 021 **Iefferson** 111 PHOTO REFERENCE Iohn I. Culli**n**ane PHOTO CREDIT: 11-17-73 DATE OF PHOTO: NATIONAL NEGATIVE FILED AT: REGISTER Preservation Alliance 4. IDENTIFICATION DESCRIBE VIEW, DIRECTION, ETC.

Landward House, 1387 South Fourth at Magnolia, looking east from Central Park.

OL-117323

Photo 1




UNITED STATES DEPARTMENT OF THE INTERIOR NATIONAL PARK SERVICE

PROPERTY PHOTOGRAPH FORM

STATE	
Kentucky	
COUNTY	
Jefferson	
FOR NPS USE ONL	Υ
ENTRY NUMBER	DATE
FEB 7 1975	

(Type all entries - attach to or enclose with photograph) 10 Z I. NAME Old Louisville Residential District 0 COMMON: Same AND/OR HISTORIC: 2. LOCATION STREET AND NUMBER: O Boundaries shown on site plan map CITY OR TOWN: K Louisville STATE: COUNTY: CODE CODE Kentucky 02efferson ME 3. PHOTO REFERENCE ohn J. Cullinane PHOTO CREDIT: 11 - 17 - 73DATE OF PHOTO: NATIONAL Ш NEGATIVE FILED AT: Preservation Alliance ш 4. IDENTIFICATION DESCRIBE VIEW, DIRECTION, ETC. Fourth Street looking southeast toward St. Catherine Street. OL-117306 Photo 2




10

UNITED STATES DEPARTMENT OF THE INTERIOR NATIONAL PARK SERVICE

NATIONAL REGISTER OF HISTORIC PLACES PROPERTY PHOTOGRAPH FORM

STATE	
Kentucky	
COUNTY	
Jefferson	
FOR NPS USE ONLY	
ENTRY NUMBER	DATE
FEB 7 1973	

	LED 1 1919
1. NAME	
common: Old Louisville F	Residential District
and/or historic: Same	
2. LOCATION	
STREET AND NUMBER:	(S) (N)
Boundaries shown on site pla	an map
CITY OR TOWN:	RECEIVED
Louisville	1075
STATE:	CODE COUNTY: FEB COD
Kentucky	021 Jefferson III
3. PHOTO REFERENCE	NATIONAL III
PHOTO CREDIT: John J. Cullinane	e \\\\\\\\\\\\\\\\\\\\\\\\\\\\\\\\\\\\
DATE OF PHOTO: 11-17-73	
NEGATIVE FILED AT:	
Preservation All	liance
4. IDENTIFICATION	
DESCRIBE VIEW, DIRECTION, ETC.	
	closed and boarded up), Third and
Ormsby, looking southeast.	•
3.	
OL-117308	Photo 3
1 1111/308	2000



10

R

S

SEE

OL-117312

UNITED STATS DEPARTMENT OF THE INTERIOR NATIONAL PARK SERVICE

PROPERTY PHOTOGRAPH FORM

STATE	
Kentucky	
COUNTY	
Jefferson	
FOR NPS USE ONL	Υ
ENTRY NUMBER	DATE
FEB 7 19/5	

(Type all entries - attach to or enclose with photograph)

I, NAME	· 11 D 11	. 1 5:				
	uisville Resident	ial Distri	ct			
AND/OR HISTORIC: Same	-	***************************************				
2. LOCATION						
STREET AND NUMBER:		1		1/6		
Boundaries shown	on site plan map			7	1	
CITY OR TOWN:		104		1	1	
Louisville		137	RECEIVE	ED	[]	
STATE:	co	DE COUNTY:			The second secon	CODE
Kentucky	0:	21 Jeffe	erson	175	-2	111
3. PHOTO REFERÊNCE		1-1			7-4	
PHOTO CREDIT: John J.	Cullinane	17	1-A-000	1	M	
date of photo: $11-17-7$	3	11-7		1	59/	
NEGATIVE FILED AT:		1				
Preser	vation Alliance	4				
4. IDENTIFICATION						
DESCRIBE VIEW, DIRECTION,	ETC.			*****		
Speed House, Ga	rvin Place and C	Ormsby S	treet,	looking	g north.	

Photo 4



NO

U

04

S

SEE

UNITED STATES DEPARTMENT OF THE INTERIOR NATIONAL PARK SERVICE

PROPERTY PHOTOGRAPH FORM

STATE	
Kentucky	
COUNTY	
Jefferson	
FOR NPS USE ONL	Υ.Υ
ENTRY NUMBER	DATE
FEB 7 1979	

NAME					
	ouisville Resid	dential	District		
AND/OR HISTORIC: Same				_	
LOCATION			_		
STREET AND NUMBER:				Z11411/i	
Boundaries shown of	n site plan m	ap		3)	1
CITY OR TOWN:			/ . >	/	10
Louisville			127	DECEIVED	1-1
STATE:		CODE C	OUNTY:	Ruch	co
Kentucky		021	Jefferson	1975	I
PHOTO REFERENCE					
PHOTO CREDIT: John J.	Cullinane			NATIONAL	1
DATE OF PHOTO: 11-17-73	}		No.	REGISTER	10
NEGATIVE FILED AT:			\ \ \ \ \ \ \ \ \ \ \ \ \ \ \ \ \ \ \	KEGIOTE	77
Pres	ervation Allia	nce	1		>
IDENTIFICATION					
DESCRIBE VIEW, DIRECTION,	ETC.				
Fourth and Park, Bacon house at ri				use at left;	
OL-117313				Photo 5	5.



UNITED STATES DEPARTMENT OF THE INTERIOR NATIONAL PARK SERVICE

PROPERTY PHOTOGRAPH FORM

STATE	
Kentucky	
COUNTY	
Jefferson	
FOR NPS USE ON	LY
ENTRY NUMBER	DATE
1 EB 7 1973	

(Type all entries - attach to or enclose with photograph) 10 Z 1. NAME 0 Old Louisville Residential District COMMON: Same AND/OR HISTORIC: 2. LOCATION STREET AND NUMBER: U Boundaries shown on site plan map = CITY OR TOWN: RECEIVED 00 Louisville -STATE: CODE COUNTY: CODE Kentucky FEB3 1975 021 **Iefferson** S 111 PHOTO REFERENCE NATIONAL Cullinane John I. PHOTO CREDIT: 11-17-73 REGISTER DATE OF PHOTO: ш NEGATIVE FILED AT: Preservation Alliance ш 4. IDENTIFICATION S DESCRIBE VIEW, DIRECTION, ETC. Semple house, Third Street south of Oak, looking southeast. OL-117318 Photo 6



10

UNITED STATES DEPARTMENT OF THE INTERIOR NATIONAL PARK SERVICE

PROPERTY PHOTOGRAPH FORM

STATE
Kentucky
COUNTY
Jefferson
FOR NPS USE ONLY
ENTRY NUMBER
DATE
FER 7 1975

•	(1) po an annia anada to di onologo il	an photograph.)	20	B 7 1975	
Z	NAME			2 (9/19/	
> _	COMMON: Old Louisville Histo	ric District			
	and/or historic: Same				
- 2.	LOCATION				
ر	STREET AND NUMBER:			THAIL 172	
)	Boundaries shown on site plan ma	ар	-(3)	mine	
2	Louisville		47	- CENTED	EI
100	STATE:	CODE COUNTY:	1 1	RECLI	CODE
n	Kentucky	021 Jeffers	on	1075	711-8
3.	PHOTO REFERENCE	10223	<u> </u>		111
ear.	рното сверіт: John J. Cullinane		1	'lavo-	1
	DATE OF PHOTO: 11-17-73		1	NATIO	1-9/
L	NEGATIVE FILED AT:		1	REGIST	- AC/
u	Preservation Alliance		1/2		
2	IDENTIFICATION				
	DESCRIBE VIEW, DIRECTION, ETC.	P		May 1700s	
	Dougherty Funeral Home, Third	d Street looki	ng west	•	
	OL-117318a			Photo 7	



UNITED STATES DEPARTMENT OF THE INTERIOR NATIONAL PARK SERVICE

PROPERTY PHOTOGRAPH FORM

Υ
DATE

(Type all entries - attach to or enclose with photograph) 10 Z 1. NAME Old Louisville Residential District COMMON: AND/OR HISTORIC: Same 2. LOCATION STREET AND NUMBER: U Boundaries shown on site plan map CITY OR TOWN: 2 Louisville STATE: COUNTY: CODE CODE Kentucky 021**Iefferson** PHOTO REFERENCE Cullinane PHOTO CREDIT: Iohn I. DATE OF PHOTO: Ш NEGATIVE FILED AT: Preservation Alliance ш 4. IDENTIFICATION DESCRIBE VIEW, DIRECTION, ETC. Third Street, south of Ormsby looking east. Photo 9 OL-117325



10

UNITED STATES DEPARTMENT OF THE INTERIOR NATIONAL PARK SERVICE

NATIONAL REGISTER OF HISTORIC PLACES PROPERTY PHOTOGRAPH FORM

Y
DATE

1. NAME	
COMMON: Old Louis	sville Residential District
and/or historic: Same	
2. LOCATION	
STREET AND NUMBER:	
Boundaries shown on si	ite plan map
CITY OR TOWN:	KILLEY V
Louisville	
STATE:	CODE COUNTY:
Kentucky	021 Jefferson CENED III
3. PHOTO REFERENCE	
	llinane
DATE OF PHOTO: 11-17-73	
negative filed at: Preservatio	on Alliance
4. IDENTIFICATION	
DESCRIBE VIEW, DIRECTION, ETC.	
Third Street looking n	orthwest toward Magnolia.
I III Otteet Tooking II	orthwest toward magnoria.
OL-117310	Photo 10



UNITED STATES DEPARTMENT OF THE INTERIOR NATIONAL PARK SERVICE

PROPERTY PHOTOGRAPH FORM

STATE	
Kentucky	
COUNTY	
Jefferson	
FOR NPS USE ONL	Υ
ENTRY NUMBER	DATE
FEB 7 1973	

COMMON: Old Louisville	Residential District	
and/or historic: Same		
2. LOCATION		
STREET AND NUMBER:		
Boundaries shown on site p	olan map	450
CITY OR TOWN:	/A /	1
Louisville	DECEME	15 Y
STATE:	CODE COUNTY:	co
Kentucky	021 Jefferson	AVE DE TH
3. PHOTO REFERENCE		7.9
PHOTO CREDIT: John J. Cullina	ine	1 -
DATE OF PHOTO: 11-17-73	D CICTE	- 1
NEGATIVE FILED AT:	REGISTE	19/
Preservation A	Alliance	
4. IDENTIFICATION		102
DESCRIBE VIEW, DIRECTION, ETC.		,,,
Carriage House Third St	reet south of Ormsby looking eas	t
Carriage nouse, initia of	leet south of offisby looking each	
		721 . 11
OL-117303		Photo II




UNITED STATES DEPARTMENT OF THE INTERIOR NATIONAL PARK SERVICE

PROPERTY PHOTOG FORM

STATE	
Kentucky	
COUNTY	
Jefferson	
FOR NPS USE ONL	Υ.Υ
ENTRY NUMBER	DATE
FEB 7 1375	

(Type all entries - attach to or enclose with photograph) 10 Z 1. NAME Old Louisville Residential District 0 COMMON: Same AND/OR HISTORIC: LOCATION STREET AND NUMBER: . U Boundaries shown on site plan map CITY OR TOWN: RECEIVED X Louisville COUNTY: -STATE: CODE CODE 021Kentucky **Iefferson** 111 S 3. PHOTO REFERENCE Z John I. Cullinane PHOTO CREDIT: DATE OF PHOTO: ш NEGATIVE FILED AT: Preservation Alliance ш 4. IDENTIFICATION DESCRIBE VIEW, DIRECTION, ETC. Belgravia Court West looking southwest from St. James Court. Photo 12 OL-117302



10 Z

Z

ш ш S


UNITED STATES DEPARTMENT OF THE INTERIOR NATIONAL PARK SERVICE

NATIONAL REGISTER OF HISTORIC PLACES

PROPERTY PHOTOGRAPIT ORM

TATE	
Kentucky	
OUNTY	
Jefferson	
FOR NPS USE ONLY	1
ENTRY NUMBER	DATE
FEB 7 19	5
	And the second second second

(1) pe an entres - attach to or encrose with photograph)	FEB 7 19 5
NAME	
COMMON: Old Louisville Residential Distr	ict
and/or historic: Same	
LOCATION	
Boundaries shown on site plan map	
CITY OR TOWN:	5.01116
Louisville	A LINE OF THE PARTY OF THE PART
STATE: CODE COUNTY:	CODE
	fferson CENED 111
PHOTO REFERENCE	/8-y NAV
рното сверит: John J. Cullinane	, 1910 / 1=1
DATE OF PHOTO: 11-17-73	- EEB3
Preservation Alliance	NITIONAL
DENTIFICATION	· / Mesca
DESCRIBE VIEW, DIRECTION, ETC.	
410 Belgravia Court East, looking south.	3
OL-117315	Photo 13



Form	No.	10-301	a
17/72	1		

10 Z

OC

UNITED STATES DEPARTMENT OF THE INTERIOR NATIONAL PARK SERVICE

NATIONAL REGISTER OF HISTORIC PLACES

PROPERTY PHOTOGRAPH FORM

TATE	
Kentucky	
OUNTY	
Jefferson	
FOR NPS USE ONL	Y
ENTRY NUMBER	DATE
FEB 7 1975	
	THE RESERVE AND ADDRESS OF THE PARTY OF THE

(Type all ellites - attach to of eliciose w	FEB 7 1975
1. NAME	
common: Old Louisville Res	idential District
and/or historic: Same	
2. LOCATION	
STREET AND NUMBER:	
Boundaries shown on site plan	map
CITY OR TOWN:	184
Louisville	TOTAL STATE OF THE
STATE:	CODE COUNTY: RUS
Kentucky	021 Jefferson 111
3. PHOTO REFERENCE	
рното скеріт: John J. Cullinane	TOTER
DATE OF PHOTO: 11-17-73	r.G.S.
NEGATIVE FILED AT:	No.
Preservation Allian	
4. IDENTIFICATION	
DESCRIBE VIEW, DIRECTION, ETC.	
Fourth Street north of Hill, look Court east. (Home in background in foreground. OL-117305	king northwest toward Belgravia nd burned 1974) Werne houses Photo 14



Z

2

S

SEE

UNITED STATES DEPARTMENT OF THE INTERIOR NATIONAL PARK SERVICE

PROPERTY PHOTOGRAPH FORM

STATE	
Kentucky	
COUNTY	
Jefferson	
FOR NPS USE ON	LY
ENTRY NUMBER	DATE
FEB 7 107E	

(Type all entries - attach to or enclose with photograph)

COMMON: Old Louisville Res	Idential I) loca loc		
and/or historic: Same				
LOCATION		· · · · · · · · · · · · · · · · · · ·	The second second	
STREET AND NUMBER:		18	1111/19	1
Boundaries shown on site pla	in map		Y	
CITY OR TOWN:				101
Louisville		184	RECEIVED	K
STATE:	CODE	OUNTY:		CO
Kentucky	021	Jefferson	EFR \$ 19/5	11
PHOTO REFERENCE				
PHOTO CREDIT: John J. Cullinane			MATIONAL	1
DATE OF PHOTO: 11-17-73			REGISTER	13
Preservation Alli	ance		-6	
IDENTIFICATION				
DESCRIBE VIEW, DIRECTION, ETC.				
Belgravia Court east, south		on at Equath	Stroot	

OL-117304

Photo 15



Z

2

Z N


SEE

UNITED STATES DEPARTMENT OF THE INTERIOR NATIONAL PARK SERVICE

NATIONAL	REGISTER	OF HIS	TORIC	PLACES
PROPER	TY PHOTO	GRAPH	FORM	

Kentucky	
COUNTY	
Jefferson	
FOR NPS USE ONL	_Y
ENTRY NUMBER	DATE
FEB 7 1975	

1. NAME			5// 3	
	isville Residential I	District		
AND/OR HISTORIC: Same				
2. LOCATION		and the second	100 T	
STREET AND NUMBER:			-C1101	
Boundaries shown	on site plan map	/8	111116	
Louisville	-			(3)
STATE:	CODE CO	DUNTY:	RECLIVE	CODE
Kentucky	021	Jefferson	1075	III
PHOTO REFERENCE			ceno ""	1
PHOTO CREDIT: John I. C	Cullinane			
DATE OF PHOTO: 11-17-73			NATIONAL	1
NEGATIVE FILED AT: Preserva	ation Alliance	(1)	REGISTER	1
DENTIFICATION				
DESCRIBE VIEW, DIRECTION, E	TC.			
Belgravia and St. over porch added	. James Courts, sou d later).	itheast corner	(rooms	
OL-117317			Photo 16	



in

UNITED STATES DEPARTMENT OF THE INTERIOR NATIONAL PARK SERVICE

PROPERTY PHOTOGRAPH FORM

STATE	
Kentucky	
COUNTY	
Jefferson	
FOR NPS USE ONL	Y
ENTRY NUMBER	DATE

1. NAME	
COMMON: Old Louisville	e Residential District
AND/OR HISTORIC: Same	
2. LOCATION	
Boundaries shown on site	te plan map
CITY OR TOWN: Louisville	
STATE:	CODE COUNTY:
Kentucky	021 Jefferson 111
3. PHOTO REFERENCE	/8.Y
рното сверит: John J. Cullina	ine / RECEIVED
DATE OF PHOTO: 11-17-73	
NEGATIVE FILED AT: Preservation	on Alliance FEB3 1975
4. IDENTIFICATION	T-A NATIONAL /
DESCRIBE VIEW, DIRECTION, ETC.	REGISTER /)
1361 South Third, lookin	
OL-117321	Photo 17



UNITED STATES DEPARTMENT OF THE INTERIOR NATIONAL PARK SERVICE

PROPERTY PHOTOGRAPH FORM

STATE	
Kentucky	
COUNTY	
Jefferson	
FOR NPS USE ONL	Υ
ENTRY NUMBER	DATE
FEB 7 1975	

(Type all entries - attach to or enclose with photograph) 10 Z 1. NAME Old Louisville Residential District 0 COMMON: Same AND/OR HISTORIC: LOCATION. STREET AND NUMBER: U Boundaries shown on site plan map CITY OR TOWN: N Louisville COUNTY: STATE: CODE CODE 021 Kentucky **lefferson** 111 S PHOTO REFERENCE Z John I. Cullinane PHOTO CREDIT: DATE OF PHOTO: ш NEGATIVE FILED AT: Preservation Alliance Ш 4. IDENTIFICATION S DESCRIBE VIEW, DIRECTION, ETC. Third Street looking southeast toward Burnett REGISTER (Heyburn House second from left). Photo 18 OL-117301



UNITED STATES DEPARTMENT OF THE INTERIOR NATIONAL PARK SERVICE

PROPERTY PHOTOGRAPH FORM

STATE	
Kentucky	
COUNTY	
Jefferson	1
FOR NPS USE ONL	Y
ENTRY NUMBER	DATE
FER 7 NE	

(Type all entries - attach to o	onoroso with photograph,	FER 7 DE	
1. NAME		FFB 7 5) 5	
	ille Residential Distr	ict	
AND/OR HISTORIC: Same			
2. LOCATION		en de la companya de	
Boundaries shown on si	te nlan man		
CITY OR TOWN:	te plan map	2.101.1	
Louisville		(4) 1111	2
STATE:	CODE COUNTY:		COD
Kentucky	021 Jeffe	rson	
3. PHOTO REFERENCE		Dev-	
PHOTO CREDIT: John J. Cullin	ane		975
DATE OF PHOTO: 11-17-73		2 FEBS	
NEGATIVE FILED AT: Preservation	on Alliance	NATION	AL FR
4. IDENTIFICATION	•	KEOLO.	
DESCRIBE VIEW, DIRECTION, ETC.		VA	10/
Third Street looking a	northwest from inters	section of Burnett	,

OL-117307

Photo 19



Z

U

2

Z Z

SEE

UNITED STATES DEPARTMENT OF THE INTERIOR NATIONAL PARK SERVICE

PROPERTY PHOTOGRAPH FORM

STATE	
Kentucky	
COUNTY	
Jefferson	
FOR NPS USE ON	LY
ENTRY NUMBER	DATE
FEB 7 19/5	

	1 20 1 2010
1. NAME	
common: Old Louisville Res	idential District
AND/OR HISTORIC: Same	
2. LOCATION	
Boundaries shown on site plan	map
CITY OR TOWN:	
Louisville	
	ODE COUNTY: COD
3. PHOTO REFERENCE	16V
PHOTO CREDIT: John J. Cullinane	RECEIVED
DATE OF PHOTO: 11-17-73	
Preservation Alliance	를 FEB3 1975
4. IDENTIFICATION	NATIONAL
DESCRIBE VIEW, DIRECTION, ETC.	REGISTER
Third Street looking northeast	
	AND STATE OF THE S
OL-117324	Photo 20



UNITED STATES DEPARTMENT OF THE INTERIOR NATIONAL PARK SERVICE

PROPERTY PHOTOGRAPH FORM

STATE	
Kentucky .	
COUNTY	
Jefferson	
FOR NPS USE ONLY	,
ENTRY NUMBER	DATE
FEB 7 1975	

(Type all entries - attach to or enclose with photograph) (.7) Z 1. NAME Old Louisville Residential District 0 COMMON: Same AND/OR HISTORIC: 2. LOCATION STREET IND NUMBER: U Boundaries shown on site plan map CITY OR TOWN: R Louisville STATE: COUNTY: CODE CODE Kentucky 021 S **Iefferson** 111 PHOTO REFERENCE John I. Cullinane PHOTO CREDIT: 11-17-73DATE OF PHOTO: ш NEGATIVE FILED AT: Preservation Alliance ш 4. IDENTIFICATION DESCRIBE VIEW, DIRECTION, ETC. ThirdStreet looking east, south of Hill Street. OL-117311 Photo 21




Form	No.	10-301a	
(7/72)		

UNITED STATES DEPARTMENT OF THE INTERIOR NATIONAL PARK SERVICE

NATIONAL REGISTER OF HISTORIC PLACES PROPERTY PHOTOGRAPH FORM

STATE	
Kentucky	
COUNTY	
Jefferson	
FOR NPS USE ON	LY
ENTRY NUMBER	DATE
7 EU 7 10/5	

Old Louisville Residential Distriction	et
2. LOCATION	
Boundaries shown on site plan map	
Louisville	191191
Kentucky Code County: 021 Jeffer	son III
3. PHOTO REFERENCE	SECENT TY 1-8
PHOTO CREDIT: John J. Cullinane	2/2/2/2/
	1975
DATE OF PHOTO: 11-17-73	- 4. 1
DATE OF PHOTO: 11-17-73 NEGATIVE FILED AT: Preservation Alliance	EE83 101 -0
DATE OF PHOTO: 11-17-73 NEGATIVE FILED AT: Preservation Alliance 4. IDENTIFICATION	EE83 101 -0
DATE OF PHOTO: 11-17-73 NEGATIVE FILED AT: Preservation Alliance	- 4. 1
DATE OF PHOTO: 11-17-73 NEGATIVE FILED AT: Preservation Alliance 4. IDENTIFICATION	EE83 101 -0



UNITED STATES DEPARTMENT OF THE INTERIOR NATIONAL PARK SERVICE

PROPERTY PHOTOGRAPH FORM

Kentucky	
COUNTY	
Jefferson ·	
FOR NPS USE ON	LY
ENTRY NUMBER	DATE
FEB 7 1975	

	mires attach to or encrose with photograph)	FEB 7 1975	
1. NAME			
COMMON:	Old Louisville Residential Distric	ct	*********
AND/OR HISTORIC:	Same		
LOCATION			
Boundaries	shown on site plan map	(ALLIED)	<u> </u>
CITY OR TOWN:		104	
Louisville		RECEIVED	
STATE:	CODE COUNTY:	RECEIVED	co
Kentucky	021 Jeffer	son	11
HOTO REFERENCE	·)	17/3	
PHOTO CREDIT:	John J. Cullinane	14	
DATE OF PHOTO:	11-17-73	NATIONAL -	
NEGATIVE FILED AT:		REGISTER	
	Preservation Alliance		
4. IDENTIFICATION		C/ Leat 171	
DESCRIBE VIEW, DI	RECTION, ETC.		
Glass car	nopy, 1369 South Third Street, loo	king east.	
OL-117320		Photo	2



UNITED STATES DEPARTMENT OF THE INTERIOR NATIONAL PARK SERVICE

PROPERTY PHOTOGRATH FORM

STATE	
Kentucky	
COUNTY	
Jefferson	
FOR NPS USE ON	LY
ENTRY NUMBER	DATE
VEB 7 1975	

(Type all entries - attach to or enclose with photogra	entry number	
(Type an entries - attach to of encrose with photogra	VEB ? 1975	
1. NAMES		
COMMON: Old Louisville Residential D	Old Louisville Residential District	
and/or historic: Same		
2. LOCATION		
Boundaries shown on site plan map		
Louisville		
Kentucky 021	Jefferson	
3. PHOTO REFERENCE		
рното сверит: John J. Cullinane	RECEIVED:	
DATE OF PHOTO: 11-17-73		
Preservation Alliance	FEB3 1975	
4. IDENTIFICATION	anaryonasa.	
DESCRIBE VIEW, DIRECTION, ETC.	DECISTED	
St. James Court, west side looking no	orthwest.	
OL-117309	Photo 2	