NPS Form 10-900 (Rev. 10-90)

United States Department of the Interior National Park Service

NATIONAL REGISTER OF HISTORIC PLACES REGISTRATION FORM



This form is for use in nominating or requesting determinations for individual properties and districts. See instructions in How to Complete the National Register of Historic Places Registration Form (National Register Bulletin 16A). Complete each item by marking "x" in the appropriate box or by entering the information requested. If any item does not apply to the property being documented, enter "N/A" for "not applicable." For functions, architectural classification, materials, and areas of significance, enter only categories and subcategories from the instructions. Place additional entries and narrative items on continuation sheets (NPS Form 10-900a). Use a typewriter, word processor, or computer, to complete all items.

1. Name of Property

historic name; Lauderdale Courts Public Housing Project Other names/site number; N/A

2. Location

street & number; Danny Thomas Blvd., Alabama Ave., Exchange Ave., Third St., and Winchester.

not for publication; N/A

city or town; Memphis vicinity; N/A state; Tennessee code; 047 county; Shelby code; 157 zip code; 38107

3. State/Federal Agency Certification

As the designated authority under the National Historic Preservation Act of 1986, as amended, I hereby certify that this _X_ nomination ___ request for determination of eligibility meets the documentation standards for registering properties in the National Register of Historic Places and meets the procedural and professional requirements set forth in 36 CFR Part 60. In my opinion, the property _X_ meets ___ does not meet the National Register Criteria. I recommend that this property be considered significant ___ nationally ___ statewide _X_ locally. (___ See continuation sheet for additional comments.)

Skihei	f L	. Huge	
Signature	of	certifying	official

6/11/96 Date

Deputy SHPO, Tennessee Historical Commission State of Federal agency and bureau In my opinion, the property ___ meets ___ does not meet the National Register criteria. (___ See continuation sheet for additional comments.) Signature of commenting or other official Date State or Federal agency and bureau ______ 4. National Park Service Certification ------I, he reby certify that this property is: entered in the National Register Removed in the Mational Register See continuation sheet. ____ determined eligible for the National Register See continuation sheet. determined not eligible for the National Register ___ removed from the National Register other(explain):

=======================================
5. Classification
Ownership of Property (Check as many boxes as apply) private public-local public-State public-Federal
Category of Property (Check only one box) building(s) _X_ district site structure object
Number of Resources within Property
Contributing Noncontributing _65
Number of contributing resources previously listed in the National Register $\{0}$
Name of related multiple property listing (Enter " N/A " if property is not part of a multiple property listing.)
Public Housing Projects in Memphis, Tennessee, 1936-1943
6. Function or Use
Historic Functions (Enter categories from instructions) Cat: Domestic Sub: Multiple Dwelling
Current Functions (Enter categories from instructions) Cat: Domestic Sub: Multiple Dwelling

7. Descri	
Architect	ural Classification (Enter categories from instructions)
Colo	nial Revival
foun roof wall	(Enter categories from instructions) dation; poured concrete ; asphalt shingles s; brick veneer r; decorative brick work & lintels
	Description (Describe the historic and current condition operty on one or more continuation sheets.)
8. Statem Applicabl	ent of Significance ent of Significance e National Register Criteria (Mark "x" in one or more r the criteria qualifying the property for National listing)
x A	Property is associated with events that have made a significant contribution to the broad patterns of our history.
В	Property is associated with the lives of persons significant in our past.
X C	Property embodies the distinctive characteristics of a type, period, or method of construction or represents the work of a master, or possesses high artistic values, or represents a significant and distinguishable entity whose components lack individual distinction.
D	Property has yielded, or is likely to yield information

important in prehistory or history.

Crite N/A	eria	Considerations (Mark "X" in all the boxes that apply.)
	A	owned by a religious institution or used for religious purposes.
	В	removed from its original location.
	С	a birthplace or a grave.
	D	a cemetery.
	E	a reconstructed building, object, or structure.
	F	a commemorative property.
	G	less than 50 years of age or achieved significance within the past 50 years.
Areas	of	Significance (Enter categories from instructions);
		Social History; Government; Architecture
Perio	d of	Significance; 1937-1943
Signi	fica	nt Dates; 1937
Signi N/A	fica	nt Person (Complete if Criterion B is marked above);
Cultu	ral i	Affiliation; N/A
Archi	tect	Builder; Harrison, E.L., Architect Smith, J. Frazer, Architect Highberger, John F., Landscape Architect
		Statement of Significance (Explain the significance of cty on one or more continuation sheets.)
		Bibliographical References
		books, articles, and other sources used in preparing this
		ne or more continuation sheets.)

Previous documentation on file (NPS) N/A preliminary determination of individual listing (36 CFR 67) has been requested. previously listed in the National Register previously determined eligible by the National Register designated a National Historic Landmark recorded by Historic American Buildings Survey # recorded by Historic American Engineering Record #
Primary Location of Additional Data _X_ State Historic Preservation Office _ Other State agency _ Federal agency _ Local government _ University _ Other Name of repository:
10. Geographical Data
Acreage of Property; 26 acres NW Memphis 404NE
UTM References (Place additional UTM references on a continuation sheet)
Zone Easting Northing Zone Easting Northing 1 16 769540 3893580 3 16 768950 3893520 2 16 769380 3893420 4 16 769000 3893720 See continuation sheet.
Verbal Boundary Description (Describe the boundaries of the property on a continuation sheet.)

Boundary Justification (Explain why the boundaries were selected on

a continuation sheet.)

11. Form Prepared By

name/title; Judith Johnson, Historic Preservation Analyst Julie Johnston, Intern

organization; Division of Housing and Community Development date; January 22, 1996

street & number; 701 N. Main Street telephone; (901) 576-7310 city or town; Memphis state; TN zip code; 38107

Additional Documentation

Owner Memphis Housing Authority

700 Adams Avenue Memphis, TN 38103

Contact Person: Diane Mosby (901) 544-1394 (Operations)

Submit the following items with the completed form:

Continuation Sheets

Maps

A USGS map (7.5 or 15 minute series) indicating the property's location.

A sketch map for historic districts and properties having large acreage or numerous resources.

Photographs

Representative black and white photographs of the property.

Additional items (Check with the SHPO or FPO for any additional items)

Paperwork Reduction Act Statement: This information is being collected for applications to the National Register of Historic Places to nominate properties for listing or determine eligibility for listing, to list properties, and to amend existing listings. Response to this request is required to obtain a benefit in accordance with the National Historic Preservation Act, as amended (16 U.S.C. 470 et seq.).

Estimated Burden Statement: Public reporting burden for this form is estimated to average 18.1 hours per response including the time for reviewing instructions, gathering and maintaining data, and completing and reviewing the form. Direct comments regarding this burden estimate or any aspect of this form to the Chief, Administrative Services Division, National Park Service, P.O. Box 37127, Washington, DC 20013-7127; and the Office of Management and Budget, Paperwork Reductions Project (1024-0018), Washington, DC 20503.

United States Department of the Interior National Park Service

National Register of Historic Places

Continuation Sheet

Section 7 Page 1

Name of Property; Lauderdale Courts Public Housing Project

county and State; Shelby County, Tennessee

Name of Multiple Property Listing; Public Housing in Memphis, Tennessee, 1936-1943

Description

The complex of residential apartment structures that comprise the Lauderdale Courts Public Housing development is located in the northern section of downtown Memphis. The area surrounding Lauderdale Courts has an assortment of different land use types. The I-40 interstate as well as St. Jude Hospital lie along the housing developments northern boundary. The historic Pinch, North Main Commercial District (National Register 10/18/79), which has a variety of commercial and industrial buildings, lies to the west of the project. To the south of the project lie the various commercial, retail, office and residential structures that make up downtown Memphis. Lauderdale Courts is somewhat different from its surrounding environment because of its Depression-era public housing characteristics. The housing project is a dense pattern of development with one and two story row-type buildings. Housing projects built throughout the United States during the same period as Lauderdale Courts all have similar qualities: a formal site plan dictating a symmetrical placement of buildings, conformity of design and scale, and an overall appearance of uniformity.

The development of Lauderdale Courts began in May of 1936 and the cornerstone of the Administration Building was placed in April of 1937. By January of 1938, Lauderdale Courts opened for occupancy with 449 apartment units. The stylistic influence of the structures in Lauderdale Courts is a minimalist version of Colonial Revival. The design conformity and symmetrical placement of the buildings is characteristic of government housing projects of the time. The apartments are arranged in either row-style or U-shaped patterns along street ways or a court or mall. The entire complex features mostly one and two story brick structures with steel sash and casement windows. An effort was made to place more decorative detailing on structures that surround the perimeter of the complex. Wrought-iron porch supports were placed only on those buildings along the public thoroughfares.

Through the survey process of the project several different building types were identified within the complex. To the west of Lauderdale Street the size and design of the building types varies between six and eight-unit one and two-story apartments. These buildings have hip roofs, copper roofing and a full porch which is original construction. Two three-story apartment

United States Department of the Interior National Park Service

National Register of Historic Places

Continuation Sheet

Section 7 Page 2

Name of Property; Lauderdale Courts Public Housing Project

county and State; Shelby County, Tennessee

Name of Multiple Property Listing; Public Housing in Memphis, Tennessee, 1936-1943

buildings lie along the western boundary of North Third Street between Winchester and Exchange. To the east of Lauderdale Street a more wide array of building types are found. The eight-unit and six-unit apartments are also found here along with a thirteen-unit building that is comprised of one two-story six-plex along with two one-story five-unit and two-unit buildings. The one-story buildings are stepped to conform with the topography of the area. A ten-unit structure is also found in this area near Alabama Avenue. It consists of a center two-story six-plex flanked by two one-story two-unit sections. The one-story sections of these buildings predictably have full porches with hipped roofs, copper roofing and decorative porch supports. Also found in this area is a three-unit structure with the same characteristics.

The complex has maintained its architectural and historic integrity over the years. To date no major changes or alterations have been made to any of the buildings in the project. Window and door replacement over approximately 20% of the project is the extent of rehabilitation. Only one structure has been demolished since the projects development, to allow for a high-rise apartment complex on Lauderdale, leaving 65 remaining buildings.

The complex also contains several other building functions along with single-family housing. The Memphis Police Activities Gymnasium is located on Winchester at Lauderdale and the Memphis Housing Authority carpenter shop is on Lauderdale near Exchange. The carpenter shop building was the original use for this structure. However, the police gymnasium was a boiler room when the project was developed. Finally, the housing project's original Administration Building/Community Center, which is now a day care center, fronts Lauderdale Street.

Each apartment consists of two, three, four or five rooms, with every apartment having a depth of only two rooms to ensure plenty of light and air. The interior walls are of plaster and the ceilings of concrete with a hard plaster-like finish. At the time of its opening, modern bath and kitchen facilities were placed in each unit to enhance their appeal. Each unit also boasted a garden plot and clothesline for the inhabitants, which was part of the original development and is maintained today.

United States Department of the Interior

National Park Service

National Register of Historic Places

Continuation Sheet

Section 7

Page 3

Name of Property; Lauderdale Courts Public Housing Project

county and State; Shelby County, Tennessee

Name of Multiple Property Listing; Public Housing in Memphis, Tennessee, 1936-1943

One street was closed to through traffic during the construction of Lauderdale Courts. This was Market Street. This bisecting street was converted into a green space pedestrian mall renamed Market Mall. A fountain was placed in the mall on the eastern end of the project near Lauderdale Street. Although the fountain is now gone, the mall still serves as a recreational and transit area for the project residents.

United States Department of the Interior National Park Service

National Register of Historic Places

Continuation Sheet

Section 8

Page 4

Name of Property; Lauderdale Courts Public Housing Project

county and State; Shelby County, Tennessee

Name of Multiple Property Listing; Public Housing in Memphis, Tennessee, 1936-1943

Statement of Significance

The Lauderdale Courts Public Housing Project in Memphis, Tennessee is eligible for the National Register of Historic Places under criterion A for its context in the social history of Memphis and the governments involvement in planning the project and providing employment. It is also significant under criterion C for its association to significant events and architecture. It is nominated under the registration requirements for public housing projects set forth in the Multiple Property Documentation form for Public Housing Projects in Memphis, Tennessee 1936-1943.

Lauderdale Courts was part of President Roosevelt's nation-wide slum clearance and Depressionera public housing projects. President Roosevelt's hope was to provide jobs and to also provide clean, safe, decent places to live for those who could not afford otherwise. According to the laws of the time, public housing projects were to be separated by race but equal in services and quality. The development of Lauderdale Courts was for low-income white families.

Lauderdale Courts is a prime example of Depression-era public housing projects. The architectural significance of the site lies in both the design of the individual buildings as well as their placement within the framework of the complex. Lauderdale Courts displays a formal site plan imposing a regular placement of 65 structures, of which 62 are multi-family Colonial Revival units, which characterizes government housing projects of the time.

Additional information regarding Lauderdale Courts can be found in the Public Housing in Memphis, Tennessee MPDF.

United States Department of the Interior

National Park Service

National Register of Historic Places

Continuation Sheet

Section 9

Page 5

Name of Property; Lauderdale Courts Public Housing Project

county and State; Shelby County, Tennessee

Name of Multiple Property Listing; Public Housing in Memphis, Tennessee, 1936-1943

Bibliography

"A Chance for a Better Life." Memphis, Tennessee: Memphis Housing Authority, 1946.

"A Survey of Public Housing Developments." Memphis, Tennessee: Memphis Housing Authority, 1993.

Commercial Appeal, Memphis, Tennessee, 21 January 1936.

Commercial Appeal, Memphis, Tennessee, 5 July 1936.

Commercial Appeal, Memphis, Tennessee, 11 November 1986.

"Lauderdale Courts Coverform." Memphis, Tennessee: Memphis Heritage, Inc., 1988.

"Low-Rent Housing." Department of Interior, United States Housing Authority, 1941.

Sanborn Map Company. "Insurance Maps of Memphis, Shelby County, Tennessee." New York: Pelham, Vol. 3, 1952/1959.

United States Department of the Interior

National Park Service

National Register of Historic Places

Continuation Sheet

Section 10

Page 6

Name of Property; Lauderdale Courts Public Housing Project

county and State; Shelby County, Tennessee

Name of Multiple Property Listing; Public Housing in Memphis, Tennessee, 1936-1943

Verbal Boundary Description

The Lauderdale Courts Public Housing Project encompasses an area of approximately 26 acres. The project area is bounded by Winchester Avenue to the north, Exchange Avenue to the south, Danny Thomas Blvd to the east, Alabama Avenue to the northeast and Third Street to the west.

Boundary Justification

These are the physical boundaries set by the Memphis Housing Authority when the public housing project was originally designed and constructed. These boundaries have not changed since that time.

United States Department of the Interior

National Park Service

National Register of Historic Places

Continuation Sheet

Section Photos

Page 7

Name of Property; Lauderdale Courts Public Housing Project

county and State; Shelby County, Tennessee

Name of Multiple Property Listing; Public Housing in Memphis, Tennessee, 1936-1943

Photo Log

Lauderdale Courts Public Housing Project, Memphis, Tennessee

Photos By:

Judith Johnson

Division of Housing and Community Development

Date:

January 22, 1996

Negatives:

Tennessee Historical Commission, Nashville, Tennessee

489 Alabama, facing southwest, 1 of 13

461-469 Alabama, facing southeast, 2 of 13

441-449 Alabama, facing southwest, 3 of 13

290 Lauderdale, facing northeast, 4 of 13

245 Winchester - MHA Woodshop, facing west, 5 of 13

264 Lauderdale - Community Center, facing southeast, 6 of 13

274 Lauderdale, facing northeast, 7 of 13

234 Lauderdale, facing east, 8 of 13

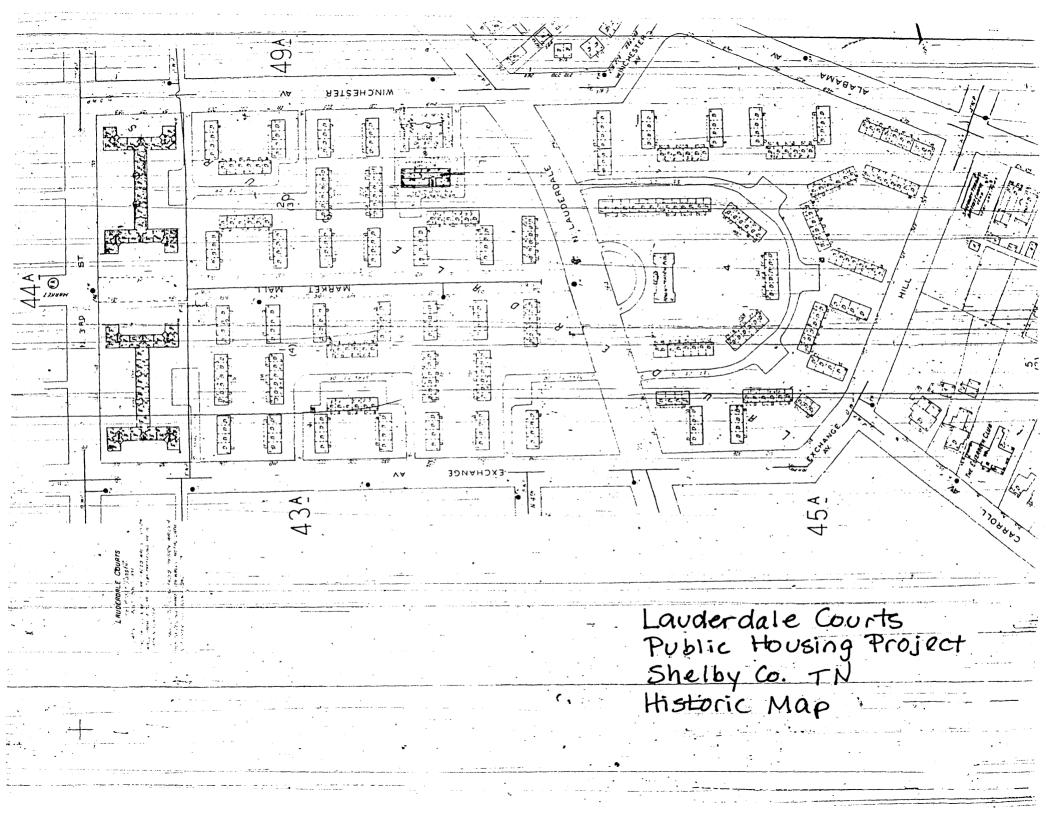
224 Lauderdale, facing northeast, 9 of 13

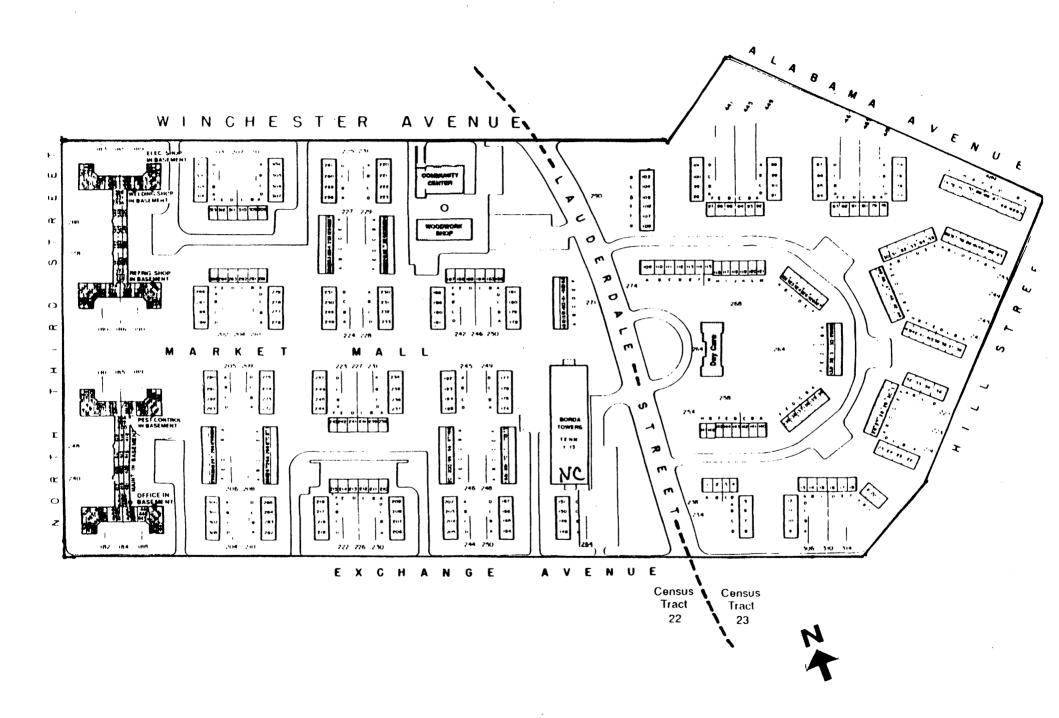
Semi-Circle Court (from Exchange), facing north, 10 of 13

182 Exchange, facing northeast, 11 of 13

Court Mall (from Third), facing east, 12 of 13

Elvis's Home (Third & I-40), facing southeast, 13 of 13





LAUDERDALE COURTS

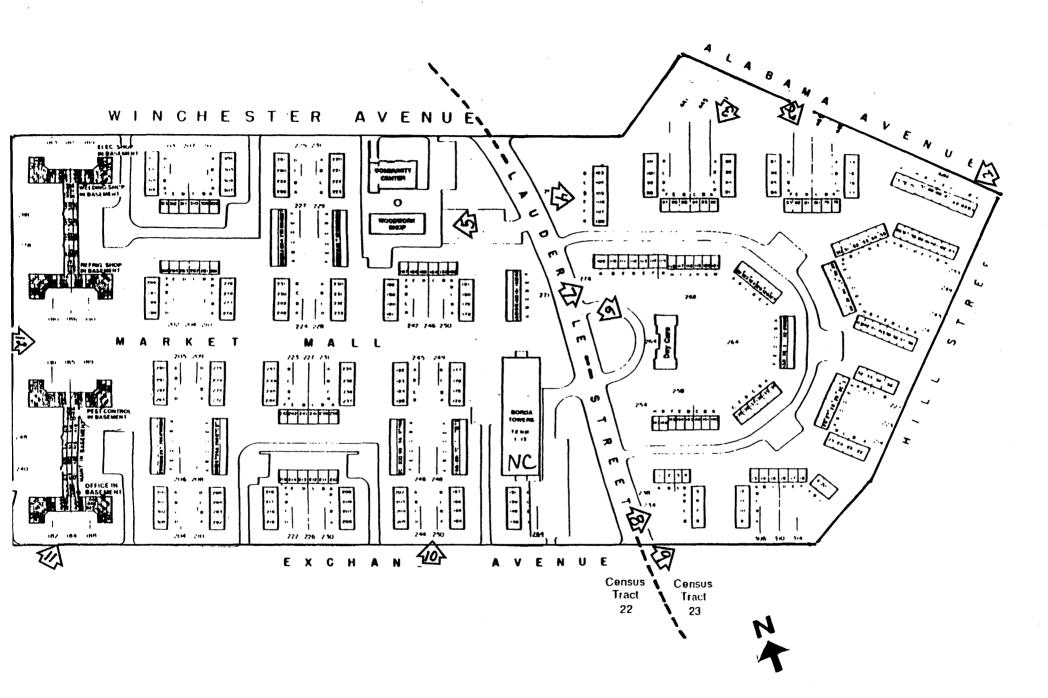
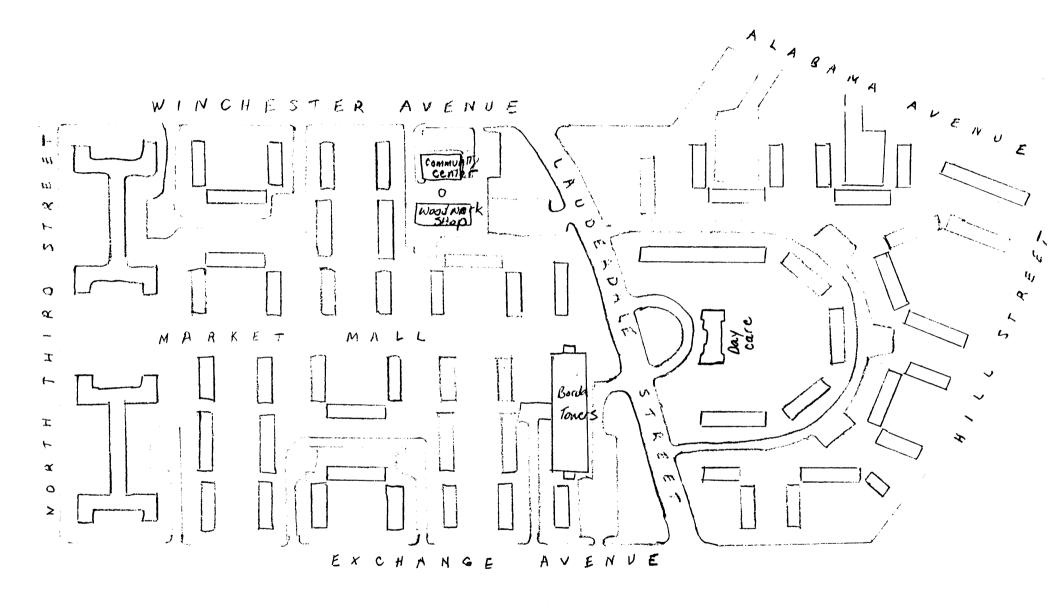
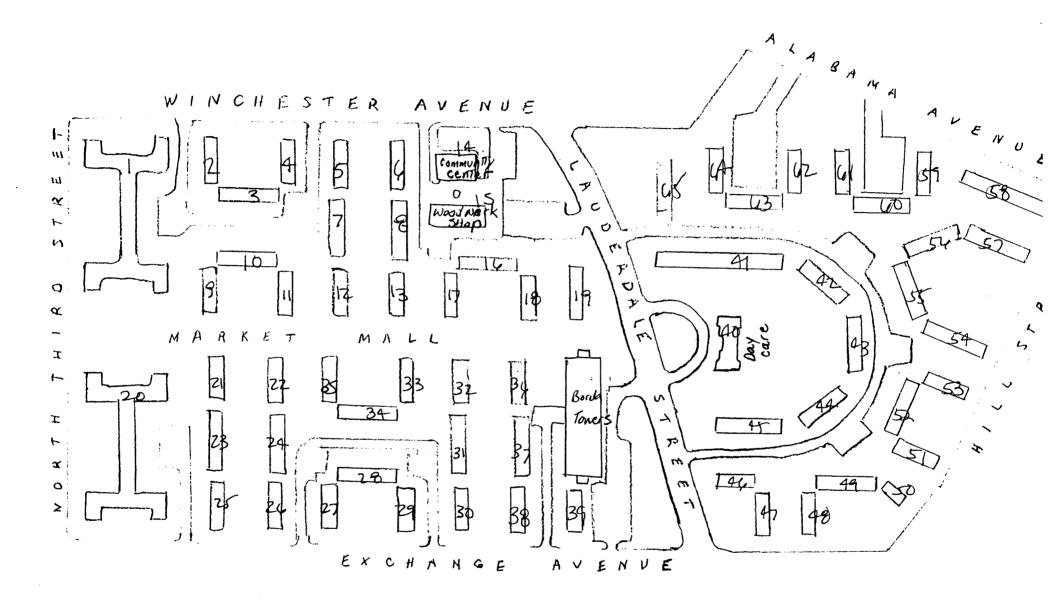


Photo Key Map LAUDERDALE COURTS PUBLIC HOUSING PROJECT < LAIN, CA



76

Lauderdale Courts Public Housing Project Shelling Co. 7111 Sketch man



公公

Lauderdale Courts Public Housing Project Shelby Co. TN Sketch ma