

Rock Landmark Pylon at N/E corner of site. #1

Photographer: Jerry Kannapinn State Historic Office Photo taken July 1981



Overview looking south Baggage Building in center #3#

Photographer: Jerry Kannapinn State Historic Office Photo taken July 1981





N/E elevation - Depot #3

Photographer: Jerry Kannapinn State Historic Office Photo taken July 1981





N/W elevation - Depot

Photographer; Jerry Kannapinn State Historic Office Photo taken July 1981





West Yellowstone Historic District West Yellowstone, Montana Gallatin County Entrance Depot/Museum #3: Photographer: Jerry Kannapinn State Historic Office SEP 20 1002 Photo taken: 7 - 1981





N/W Elevation - Depot #3

Photographer: Jerry Kannapinn State Historical Office Photo taken July 1981 SFP 20 1982



SFP 20 1988

South elevation - Depot #3

Photographer: Jerry Kannapinn State Historical Office Photo taken July 1981



Overview looking west from S/E Depot corner #3

Photographer: Jerry Kannapinn State Historic Office Photo taken July 1981 CFP 20 19



Overview looking S/E Baggage Building in center of photo

Photographer: Jerry Kannapinn State Historic Office Photo taken July 1981 SFP 20 1982



S/W elevation - Baggage Building Photographer: Jerry Kannapinn State Historic Office Photo taken July 1981 SEP 20 1920



±5

S/E elevation Dining Lodge

Photographer: Jerry Kannapinn State Historic Office Photo taken July 1981 SEP 20 1911




West elevation - Dining Lodge #5

Photographer: Jerry Kannapinn State Historic Office Photo taken July 1981 SEP 20 1922



Overview N/E corner Dining Lodge #5

Photographer: Jerry Kannapinn State Historic Office Photo taken July 1981 SEP 20 1963



Dining Lodge Assembly Room (West) #5 Photographer: Jerry Kannapinn State Historic Office Photo taken July 1981



Dining Lodge Assembly Room #5 Looking east to entry & lounge area

Photographer; Jerry Kannapinn State Historic Office Photo taken July 1981 CFP 20 1092



SEP 20 13616)


N/E elevation Dining Lodge

Photographer: Jerry Kannapinn State Historic Office Photo taken : July 1981




Northwest elevation Generator House with wood storage shed # 16

Photographer: Jerry Kannapinn State Historic Office Photo taken July 1981 SEP 20 1982



West Yellowstone Historic District West Yellowstone, Montana Gallatin County North Elevation Boiler House Photographer: Jerry Kannapinn #7 State Historic Office Photo taken: 7 - 1981

SEP 21 138(78)



South elevations - Boiler House (Left) Generator House (Right) #5 \$ #7 Photograpgher: Jerry Kannapinn State Historic Office Photo taken July 1981 SEP 21 13829



N/W elevation Men's Dormitory Photographer: Jerry Kannapinn State Historic Office Photo taken July 1981





Men's Dormitory - Fire damage reconstruction #9





Overview looking N/E Dormitory, stone pylons, Dining Lodge, and Depot #9, #5, #3, #8



N/E looking S/W at Women's Dormitory Rock pylons after fire





North Elevation - Tourist Center Intrusion # 2





S/W view Mobile Home intrusion






N/E elevation - Warehouse/garage intrusion ± 15 SEP 2J 1982





N/W view Water Tower and Accessory Sheds # 11, 412, #13

Photographer: Jerry Kannapinn State Historic Office Photo taken July 1981 SEP 20 (27)



South view - Water Tower and Accessory Shed 413



N/W rear elevation - Freight House # 14 Photographer: Jerry Kannapinn² 1382 State Historic Office Photo taken July 1981



S/E elevation - Freight House Photographer: Jerry Kannapinn 44 State Historic Office Photo taken July 1981 CFP 20 1982