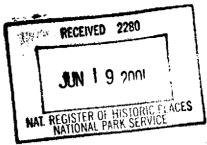
(Oct. 1990)

United States Department of the Interior National Park Service

NATIONAL REGISTER OF HISTORIC PLACES REGISTRATION FORM 110



| 1. NAME OF PROPERTY | | | |
|---|---|--|---|
| HISTORIC NAME: Monte Vista and College 'OTHER NAME/SITE NUMBER: N/A | View Historic District | | |
| 2. LOCATION | | | |
| STREET & NUMBER: Roughly bounded by Campus and Monte Vista boulevards CITY OR TOWN: Albuquerque STATE: New Mexico CODE: NM | Girard and Lomas boul | NOT F VICIN | OR PUBLICATION: N/A ITY: N/A |
| 3. STATE/FEDERAL AGENCY CERTIFICATION | N | | |
| As the designated authority under the National Historicrequest for determination of eligibility meets the do Historic Places and meets the procedural and professionx_meetsdoes not meet the National Register crite_statewide _x_locally. (Sec_continuation sheet foSignature of certifying officialState Historic Preservation OfficerState or Federal agency and bureaudoes not meet (See continuation sheet for additional comments.) | cumentation standards for renal requirements set forth in eria. I recommend that this pradditional comments.) | egistering properti 36 CFR Part 60. property be consid | es in the National Register of In my opinion, the property |
| Signature of commenting or other official | | | Date |
| State or Federal agency and bureau | | | |
| 4. NATIONAL PARK SERVICE CERTIFICATION | N | | |
| entered in the National Register See continuation sheet determined eligible for the National Register See continuation sheet determined not eligible for the National Register removed from the National Register | (fw) Signature of the F | Keeper) - Popse | Date of Action 8 3 0 |

5. CLASSIFICATION

OWNERSHIP OF PROPERTY: Private; Public-local

CATEGORY OF PROPERTY: District

| Number of Resources within Property: | CONTRIBUTING | Noncontributing | |
|--------------------------------------|--------------|-----------------|--|
| | 702 | 157 BUILDINGS | |
| | 0 | 0 SITES | |
| | 0 | 0 STRUCTURES | |
| | 0 | 0 objects | |
| | 702 | 157 TOTAL | |

NUMBER OF CONTRIBUTING RESOURCES PREVIOUSLY LISTED IN THE NATIONAL REGISTER: 2

NAME OF RELATED MULTIPLE PROPERTY LISTING: Twentieth Century Growth of Albuquerque New Mexico

6. FUNCTION OR USE

HISTORIC FUNCTIONS: DOMESTIC: single dwelling, multiple dwelling; RELIGION: church; RECREATION AND CULTURE: outdoor recreation; EDUCATION: school

CURRENT FUNCTIONS: DOMESTIC: single dwelling, multiple dwelling; RELIGION: church; RECREATION AND CULTURE: outdoor recreation; EDUCATION: school

7. DESCRIPTION

ARCHITECTURAL CLASSIFICATION: LATE 19TH AND 20TH CENTURY REVIVALS: Mission/Spanish Colonial Revival, Pueblo

MATERIALS: FOUNDATION CONCRETE

WALLS STUCCO ROOF ASPHALT

OTHER WOOD; BRICK; CONCRETE; METAL: aluminum; GLASS

NARRATIVE DESCRIPTION (see continuation sheets 7-5 through 7-31).

8. STATEMENT OF SIGNIFICANCE

APPLICABLE NATIONAL REGISTER CRITERIA

| _x_ A Property is associated with events that have made a significant contribution to the broad |
|---|
| PATTERNS OF OUR HISTORY. |
| B PROPERTY IS ASSOCIATED WITH THE LIVES OF PERSONS SIGNIFICANT IN OUR PAST. |
| _x_ C Property embodies the distinctive characteristics of a type, period, or method of |
| CONSTRUCTION OR REPRESENTS THE WORK OF A MASTER, OR POSSESSES HIGH ARTISTIC VALUE, OR |
| REPRESENTS A SIGNIFICANT AND DISTINGUISHABLE ENTITY WHOSE COMPONENTS LACK INDIVIDUAL DISTINCTION. |
| D Property has yielded, or is likely to yield, information important in prehistory or history. |
| CRITERIA CONSIDERATIONS: Criteria Consideration G |
| AREAS OF SIGNIFICANCE: Architecture; Community Planning and Development |
| Period of Significance: 1926-1957 |
| SIGNIFICANT DATES: 1926 |
| Significant Person: N/A |
| Cultural Affiliation: N/A |
| ARCHITECT/BUILDER: Leverett, William Sr.; McDuffie, Charles; Roberts, Paul, builders. |

9. MAJOR BIBLIOGRAPHIC REFERENCES

BIBLIOGRAPHY (see continuation sheets 9-39).

PREVIOUS DOCUMENTATION ON FILE (NPS): N/A

_ preliminary determination of individual listing (36 CFR 67) has been requested.

NARRATIVE STATEMENT OF SIGNIFICANCE (see continuation sheets 8-32 through 8-38).

- _ previously listed in the National Register
- _ previously determined eligible by the National Register
- _ designated a National Historic Landmark
- _ recorded by Historic American Buildings Survey #
- _ recorded by Historic American Engineering Record #

PRIMARY LOCATION OF ADDITIONAL DATA:

- x State historic preservation office (Historic Preservation Division, Office of Cultural Affairs)
- _ Other state agency
- _ Federal agency
- _Local government
- _ University
- _ Other -- Specify Repository:

10. GEOGRAPHICAL DATA

ACREAGE OF PROPERTY: 206

UTM REFERENCES Zone Easting Northing Zone Easting Northing

1 13 352980 3883960 3 13 354120 3883000

2 13 354130 3883940 4 13 352970 3883220

VERBAL BOUNDARY DESCRIPTION (see continuation sheet 10-40)

BOUNDARY JUSTIFICATION (see continuation sheet 10-40)

11. FORM PREPARED BY (with assistance from John W. Murphey, HPD Architectural Historian)

NAME/TITLE: David Kammer, Ph.D., consulting historian, and Edgar Boles, historical architect

ORGANIZATION: City of Albuquerque Planning Department

DATE: April 1999

STREET & NUMBER: 600 Second Street, N.W.

TELEPHONE: (505) 924-3860

CITY OR TOWN: Albuquerque STATE: NM ZIP CODE: 87102

ADDITIONAL DOCUMENTATION

CONTINUATION SHEETS

MAPS

PHOTOGRAPHS (see continuation sheets Photo-41 through Photo-42)

ADDITIONAL ITEMS

PROPERTY OWNER

NAME: List of property owners kept on file with City of Albuquerque Planning Department

STREET & NUMBER: 600 Second Street, N.W.

TELEPHONE: (505) 924-3860

CITY OR TOWN: Albuquerque STATE: NM ZIP CODE: 87102

National Register of Historic Places Continuation Sheet

Section 7 Page 5

Monte Vista and College View Historic District Albuquerque, Bernalillo County, New Mexico

Description:

Located on Albuquerque's East Mesa on gently sloping terrain broken by a broad arroyo, the Monte Vista and College View Historic District encompasses a suburban residential area consisting of approximately 52 blocks and 206 acres. Platted in 1926, the street plans of the Monte Vista and College View additions comprising the district reflect the two approaches to land use employed in suburban additions of the World War II era. The College View Addition is defined by a series of streets arranged in a grid comprising sixteen blocks, and the Monte Vista Addition is defined by a series of obliquely arranged streets responsive to its more uneven terrain. Residences line all of the streets in the district with facades set back from each street at a uniform distance. The vast majority of the 859 buildings in the district, 702 of which are considered contributing, employ a range of regionally inspired architectural styles. The spatial organization of the houses on these residential blocks and the appearance of the houses as to their setting, workmanship, materials and modest use of regional stylistic details convey a strong feeling of the ideal associated with suburban development in Albuquerque from the mid-1920s through the late 1950s. Although some houses have been altered and the landscape has matured over a half-century, the district retains a high degree of its character-defining elements.

The district is bordered on the west by the University of New Mexico campus and on the east by Morningside Drive, so named because it was the easternmost street opened for development prior to World War II (see Figure 7-1). The district is bordered by Lomas Boulevard on the north and on the south approximately by Monte Vista and Campus Boulevards, Purdue Place and Copper Avenue. A commercial node characterized by small, locally-owned shops employing a similar scale and stylistic details as nearby residences is located at the northern periphery of the district at the intersection of Lomas and Monte Vista Boulevards, the main diagonal street through the district. More relevant to a recent multiple property submission treating auto-oriented commercial development in Albuquerque, it has not been included within the district's boundaries (Wilson 1997). Central Avenue, one block south of the district's southern boundary and formerly part of the Bernalillo County portion of the alignment of U.S. 66, marks the Nob Hill commercial strip anchored by the Nob Hill Business Center, listed on the National Register in 1995.

Over its eight-mile rise from the sandhills lining the Rio Grande Valley to the foothills of the Sandia Mountains, the East Mesa, geologically an alluvial fan, appears as a gently tilting plateau creased by natural drainages, or arroyos. The terrain of the mesa in the historic district exhibits a slight upward tilt toward the east, broken by a broad arroyo that drains to the west. The street system that accompanied the platting of the two subdivisions reflects both the mesa and the arroyo. The College View Addition to the east consists of a four-block long grid in which houses on most blocks are arranged on 50 feet wide lots along four north-south running streets. To the west in the Monte Vista Addition, where the arroyo's descent becomes more pronounced and where flooding frequently occurred creating an intermittent pond at the western boundary of the district, many

National Register of Historic Places Continuation Sheet

Section 7 Page 6

Monte Vista and College View Historic District Albuquerque, Bernalillo County, New Mexico

streets are laid obliquely to the contours to reduce the threat of flooding. As a result, many of the north-south streets course the subdivision intermittently, intersecting Campus Boulevard, aligned along the arroyo's flood channel, at oblique angles. At the same time the subdivision plan sought to maximize the number of residential lots, sometimes resulting in wide, shallow, irregularly shaped lots at the ends of blocks with oblique corners. Occasional irregular parcels of land serve non-residential purposes and include the Monte Vista Elementary School, listed on the National Register in 1981, three churches, and two commercial nodes.

In both subdivisions, houses are uniformly arranged on lots with standard facade lines along each street ranging from approximately 30 to 40 feet. All blocks in the Monte Vista Addition contain alleys, while those in the College View Addition do not permitting the latter's lots to extend to a depth of 150 feet. In both subdivisions, occasional blocks with wider lots or, in a few instances, a buyer's purchase of two lots permitted houses with wider plans. Duplexes and triplexes, discussed in the multiple property listing, are located toward the south end of the College View Addition. Most of the former appear discreetly in the line of blocks immediately north of the southern boundary, while the latter appear at corner lots where their elongated plans permit them to face on both the north-south and east-west running streets.

In all instances, the front yards offered an area that permitted landscaping as a setting for the house. Traditionally, landscaping efforts were standard with one or two Siberian elms, catalpas, honey locusts, evergreens or, rarely, cottonwoods set in the middle of a lawn. More recently, fruitless mulberries have replaced some of those original tree varieties. A second landscape element consists of shrubs or flowerbeds bordering the houses and, sometimes, driveways. Included in many of these landscape compositions are low walls, extending away from the house to the property line and often punctuated with an arched gateway. Less common are low walls or lines of vegetation serving to transform the front yard from a semi-public to a more private space. Recent efforts to promote water conservation in Albuquerque are resulting in an increase within the district in efforts to promote drought-tolerant designs. As a result, the overall appearance of front yards within the district has become more eclectic. Increasing numbers of yards landscaped with plant materials such as desert willows, various cacti, and native flowers and grasses are interspersed with yards employing traditional lawns and shade trees.

Due to the aggressive marketing of these subdivisions and the acute housing shortage that affected Albuquerque during the late 1930s, most of the lots within both of the historic district's subdivisions were developed within a quarter century. As a result the workmanship, materials, design and use of decorative elements suggesting popular regional styles are prevalent. As discussed in the 20th Century Suburban Growth of Albuquerque, New Mexico multiple property documentation, suburban housing in Albuquerque between the wars and in the years following World War II was typically constructed by small contractors who purchased lots in subdivisions and then built houses on contract or speculation. Most of these builders drew a few sets of standard plans, with most containing five or six rooms that fit on the 50 foot-wide lots marking most subdivisions. Using standard building materials, including wood framing and lath, hollow clay tile and, only rarely and usually upon the request of the homebuyer, adobe bricks, they constructed one or two houses at a time. The majority of those houses were one story and remain so today. Most have flat roofs, with a minority

National Register of Historic Places Continuation Sheet

Section 7 Page 7

Monte Vista and College View Historic District Albuquerque, Bernalillo County, New Mexico

having broadly pitched or hipped roofs, and hardwood floors set on wood joists above half cellars or crawl spaces housing natural gas furnaces. The majority of the houses are coated with white or earth-toned stucco cement ranging in finish from smooth to roughly and artistically textured. Many of the earliest houses include original wood sash windows and the later ones metal casement units.

Stylistic ornamentation associated with the majority of houses consists of a range of details derived from traditional Southwestern architecture as well as elements derived from the Mediterranean and California Mission Revival styles. Treated as subtypes in the associated property type section of the multiple property listing, these styles include the Southwest Vernacular style and the Pueblo, Territorial, and Mediterranean Revival styles. Predominant on all blocks of all streets within the district and interrupted only rarely by other styles of houses, most notably the Ranch style, this concentration of houses employing these regionally-inspired styles imbues the district with its distinct character. Interspersed among these subtypes are two bungalows and two houses employing variants of the Tudor Revival style, and a few non-contributing houses built after the period of significance or that have been significantly remodeled.

Although building continued on a limited basis during all of the wartime years, the eight years following World War II, in which construction within the district was virtually completed, were marked by changes in materials, plans and styles. Concrete block wall construction became nearly universal beginning with permits issued in 1947. Postwar houses became larger, especially as houses with Ranch style plans began to appear on undeveloped lots. The repositioning of the garage also contributed to the changing character of the district's later houses. First located at the rear corner of a lot, its position shifted to being adjacent to but slightly behind the house's facade and often connected with a wall broken by an entry arch to the backyard. Later, it became an integral part of the house's mass and, in some cases as with the Ranch style houses of the post-war years, expanded to accommodate two cars. Examples of this evolving relationship of garage to house characterize many of the contributing properties. Finally, most of the duplexes and triplexes in the district appeared during this last period of construction, contribute to a higher density of settlement, particularly at the southern portion of the College View Addition.

In the half century that has elapsed since the main period of construction within the district, it has continued to retain its character-defining elements. The landscape, much of it dating to the houses' first residents, has matured, creating a more shaded appearance than when the district's additions were being carved from the treeless East Mesa lands. The overall upkeep of the landscape and houses continues to illustrate the suburban ideals that drew the district's first residents. The most notable changes to houses involve window alterations and porch and garage infill additions. In many instances where metal casement windows have been replaced with double-glazed metal sash windows or sliding windows, the replacements adhere to original window location and size. Infill additions reflect efforts of growing families, especially in the post-war years, to add space to these mostly five- or six-room houses through the enclosure of a porch or the conversion of a garage to a den or additional bedroom. Many of these alterations, however, have been rendered sympathetically and do not detract from the historic feeling the house conveys. Less frequently, owners have made additions to the rear of houses or added a second story. Few houses, however, reveal a substantial enlargement of their

National Register of Historic Places Continuation Sheet

Section 7 Page 8

Monte Vista and College View Historic District Albuquerque, Bernalillo County, New Mexico

original massing, especially when viewed from the district's streets.

Contributing buildings include those resources that contribute to the district's overall historic character. A contributing property must have been constructed before 1957 and retain a majority of its historic integrity. Although a building need not be completely unaltered to be considered contributing, recent changes (post-1957) can compromise its historic integrity. Building less than 50 years old are considered contributing if they are integral to the character of the district and fall within the period of significance. Buildings are contributing if they meet the following criteria:

- 1. The pre-1957 massing is unaltered, or if the house has received additions, the pre-1957 massing is easily discernable despite the added massing and the additions are in scale architecturally with the original house. This does not necessarily preclude a one-story house with a two-story addition from being considered contributing.
- 2. The character-defining features, materials, textures, and details of the house's architectural style are intact or minimally altered so that the style remains evident. For example, a Mediterranean style house whose original tile roofs has been replaced with a similarly styled modern shingle composition can still be classified as contributing if it retains sufficient stylistic characteristics to be identifiable with the Mediterranean style.
- 3. Alteration of front yards, front porches, attached garages, and doors and windows has not substantially changed the house's relationship to its streetscape, including its visibility from the street and its ability to communicate its historic significance as a house built in Albuquerque between 1926 and 1957. This criterion is applied with special consideration for properties at busy street corners where a yard wall or fence is needed to make the front yard reasonably habitable. Most houses where the front yard has been converted to car parking are classified non-contributing. The few exceptions to this rule successfully mitigate this conversion with accent landscaping. When garages have been altered so that they no longer exhibit the features associated with the period of significance, they are considered non-contributing. If they do, they are considered contributing.

Information on contributing and non-contributing buildings is organized to include the address and the date of construction. Photographs of individual buildings are indicated with numbers corresponding to those shown on the sketch map of the district.

Contributing Properties

134 Girard NE, 1928

136 Girard NE, 1931

138 Girard NE, 1928, P-1

140 Girard NE, 1931

202 Girard NE, 1942

214 Girard NE, 1948

National Park Service

National Register of Historic Places Continuation Sheet

Section 7 Page 9

602 Dartmouth NE, 1947 603 Dartmouth NE, 1941 Monte Vista and College View Historic District Albuquerque, Bernalillo County, New Mexico

222 Girard NE, 1928 408 Girard NE, 1941 414 Girard NE, 1941 418 Girard NE, 1941 422 Girard NE, 1941, P-2 426 Girard NE, 1941 432 Girard NE, 1941, P-60 600 Girard NE, 1941 606 Girard NE, 1941 612 Girard NE, 1941 618 Girard NE, 1941 622 Girard NE, 1941 626 Girard NE, 1941 630 Girard NE, 1941 209 Dartmouth NE, 1928 212 Dartmouth NE, 1928 213 Dartmouth NE, 1928, P-5 217 Dartmouth NE, 1927 218 Dartmouth NE, 1927 220 Dartmouth NE, 1931, P-6 221 Dartmouth NE, 1927 225 Dartmouth NE, 1928 229 Dartmouth NE, 1931 301 Dartmouth NE (William Leverett House), 1930, P-7 309 Dartmouth NE, 1957 313 Dartmouth NE, 1928 319 Dartmouth NE, 1931 400 Dartmouth NE, 1950 405 Dartmouth NE, 1953 406 Dartmouth NE, 1948 409 Dartmouth NE, 1947 415 Dartmouth NE, 1947 419 Dartmouth NE, 1948, P-59 425 Dartmouth NE, 1947 429 Dartmouth NE, 1947 433 Dartmouth NE, 1947 439 Dartmouth NE, 1947

National Park Service

National Register of Historic Places Continuation Sheet

Section 7 Page 10

- 605 Dartmouth NE, 1941
- 606 Dartmouth NE, 1945
- 609 Dartmouth NE, 1941
- 610 Dartmouth NE, 1945
- 614 Dartmouth NE, 1946
- 617 Dartmouth NE, 1941
- 618 Dartmouth NE, 1946
- 621 Dartmouth NE, 1941
- 622 Dartmouth NE, 1946
- 625 Dartmouth NE, 1941, P-8
- 626 Dartmouth NE, 1946
- 629 Dartmouth NE, 1941
- 630 Dartmouth NE, 1946
- 207 Richmond NE, 1927
- 410 Richmond NE, 1947
- 414 Richmond NE, 1947
- 418 Richmond NE, 1947
- 422 Richmond NE, 1947
- 426 Richmond NE, 1947
- 430 Richmond NE, 1947
- 434 Richmond NE, 1947
- 438 Richmond NE, 1947
- 442 Richmond NE, 1947
- 500 Richmond NE, 1952, P-9 601 Richmond NE, 1950
- 602 Richmond NE, 1950
- 606 Richmond NE, 1941
- 607 Richmond NE, 1940
- 610 Richmond NE, 1940
- 611 Richmond NE, 1940
- 614 Richmond NE, 1941
- 615 Richmond NE, 1940
- 619 Richmond NE, 1941
- 620 Richmond NE, 1941
- 621 Richmond NE, 1941
- 624 Richmond NE, 1942
- 629 Richmond NE, 1941
- 630 Richmond NE, 1941, P-10
- 202 Bryn Mawr NE, 1937

National Park Service

National Register of Historic Places Continuation Sheet

Section 7 Page 11

- 204 Bryn Mawr NE, 1940
- 601 Bryn Mawr NE, 1941
- 606 Bryn Mawr NE, 1940
- 609 Bryn Mawr NE, 1940
- 613 Bryn Mawr NE, 1940
- 614 Bryn Mawr NE, 1941, P-58
- 619 Bryn Mawr NE, 1940
- 623 Bryn Mawr NE, 1941
- 625 Bryn Mawr NE, 1941
- 626 Bryn Mawr NE, 1940
- 628 Bryn Mawr NE, 1940
- 630 Bryn Mawr NE, 1940
- 631 Bryn Mawr NE, 1940
- 632 Bryn Mawr NE, 1940
- 404 Lafayette NE, 1954
- 408 Lafayette NE, 1953
- 412 Lafayette NE, 1952
- 418 Lafayette NE, 1940
- 421 Lafayette NE, 1939
- 424 Lafayette NE, 1940, P-12
- 427 Lafayette NE, 1941
- 431 Lafayette NE, 1940
- 432 Lafayette NE, 1940
- 435 Lafayette NE, 1940
- 436 Lafayette NE, 1940
- 439 Lafayette NE, 1939
- 440 Lafayette NE, 1940
- 501 Lafayette NE, 1940
- 506 Lafayette NE, 1954
- 507 Lafayette NE, 1939
- 511 Lafayette NE, 1940
- 512 Lafayette NE, 1944 516 Lafayette NE, 1942
- 510 Early Cite 1111, 1512
- 517 Lafayette NE, 1940 520 Lafayette NE, 1941
- 524 Lafayette NE, 1941
- 530 Lafayette NE, 1942
- 600 Lafayette NE, 1941
- 601 Lafayette NE, 1939

National Park Service

National Register of Historic Places Continuation Sheet

Section 7 Page 12

- 606 Lafayette NE, 1937
- 609 Lafayette NE, 1940
- 610 Lafayette NE, 1937
- 614 Lafayette NE, 1941
- 615 Lafayette NE, 1940
- 619 Lafayette NE, 1947
- 620 Lafayette NE, 1939
- 621 Lafayette NE, 1940
- 622 Lafayette NE, 1939
- 623 Lafayette NE, 1940
- 631 Lafayette NE, 1940
- 112 Wellesley NE, 1936
- 116 Wellesley NE, 1931
- 122 Wellesley NE, 1941
- 202 Wellesley NE, 1931-42
- 205 Wellesley NE, 1931-42
- 211 Wellesley NE, 1948
- 215 Wellesley NE, 1929
- 312 Wellesley NE, 1950
- 315 Wellesley NE, 1941
- 317 Wellesley NE, 1941
- 318 Wellesley NE, 1947
- 320 Wellesley NE, 1946
- 321 Wellesley NE, 1942
- 322 Wellesley NE, 1939
- 330 Wellesley NE, 1947
- 334 Wellesley NE, 1939 401 Wellesley NE, 1935
- 405 Wellesley NE, 1936
- 408 Wellesley NE, 1950
- 414 Wellesley NE, 1947
- 415 Wellesley NE, 1957 420 Wellesley NE, 1950
- 425 Wellesley NE, 1947
- 428 Wellesley NE, 1950 434 Wellesley NE, 1949
- 435 Wellesley NE, 1950
- 604 Wellesley NE, 1941
- 605 Wellesley NE, 1936

National Park Service

National Register of Historic Places Continuation Sheet

Section 7 Page 13

- 610 Wellesley NE, 1947
- 611 Wellesley NE, 1940
- 612 Wellesley NE, 1941
- 615 Wellesley NE, 1947
- 616 Wellesley NE, 1941
- 619 Wellesley NE, 1938
- 620 Wellesley NE, 1940
- 621 Wellesley NE, 1941
- 624 Wellesley NE, 1940
- 627 Wellesley NE, 1940
- 629 Wellesley NE, 1936
- 630 Wellesley NE, 1942
- 108 Tulane NE, 1935
- 117 Tulane NE, 1941
- 121 Tulane NE, 1931
- 310 Tulane NE 1941
- 311 Tulane NE, 1942
- 314 Tulane NE, 1942
- 315 Tulane NE, 1942, P-18
- 318 Tulane NE, 1949
- 319 Tulane NE, 1942
- 321 Tulane NE, 1950
- 322 Tulane NE, 1942
- 326 Tulane NE, 1942
- 327 Tulane NE, 1942
- 331 Tulane NE, 1938
- 332 Tulane NE, 1942
- 335 Tulane NE, 1938
- 336 Tulane NE, 1939
- 400 Tulane NE, 1939
- 100 Tulane IVE, 1939
- 401 Tulane NE, 1940
- 404 Tulane NE, 1939 405 Tulane NE, 1940
- 409 Tulane NE, 1939
- 412 Tulane NE, 1940
- 413 Tulane NE, 1939, P-19
- 416 Tulane NE, 1940
- 417 Tulane NE, 1939
- 421 Tulane NE, 1939

National Park Service

National Register of Historic Places Continuation Sheet

Section 7 Page 14

Monte Vista and College View Historic District Albuquerque, Bernalillo County, New Mexico

```
423 Tulane NE, 1939
426 Tulane NE, 1939
430 Tulane NE, 1939
433 Tulane NE, 1939
436 Tulane NE, 1940, P-20
500 Tulane NE, 1940
501 Tulane NE, 1939
504 Tulane NE, 1940
506 Tulane NE, 1940
507 Tulane NE, 1940
508 Tulane NE, 1940
515 Tulane NE, 1941
516 Tulane NE, 1940
520 Tulane NE, 1942
525 Tulane NE, 1947
601 Tulane NE, 1940
605 Tulane NE, 1955
606 Tulane NE, 1940
609 Tulane NE, 1940, P-21
610 Tulane NE, 1941
614 Tulane NE, 1941
617 Tulane NE, 1941
618 Tulane NE, 1940
624 Tulane NE, 1942
625 Tulane NE, 1940
629 Tulane NE, 1942
631 Tulane NE, 1941
3200 Monte Vista NE, 1928
3204 Monte Vista NE, 1931-42
3208 Monte Vista NE, 1930
3211 Monte Vista NE (Monte Vista School), 1931
3216 Monte Vista NE, 1929
3300 Monte Vista NE, 1928
3301 Monte Vista NE, 1928
3306 Monte Vista NE, 1930
3307 Monte Vista NE, 1928
3311 Monte Vista NE, 1929
```

3314 Monte Vista NE, 1928 3315 Monte Vista NE, 1928

National Park Service

National Register of Historic Places Continuation Sheet

Monte Vista and College View Historic District Albuquerque, Bernalillo County, New Mexico

Section 7 Page 15 3318 Monte Vista NE, 1928 3321 Monte Vista NE, 1928 3322 Monte Vista NE, 1928 3325 Monte Vista NE, 1928 3328 Monte Vista NE, 1928 3332 Monte Vista NE, 1929 3335 Monte Vista NE, 1928 3401 Monte Vista NE, 1927 3402 Monte Vista NE, 1945 3406 Monte Vista NE, 1946 3409 Monte Vista NE, 1929 3417 Monte Vista NE, 1928 3431 Monte Vista NE, 1931 3434 Monte Vista NE, 1948 3502 Monte Vista NE, 1934, P-24 3506 Monte Vista NE, 1953 3508 Monte Vista NE, 1953 3507 Monte Vista NE, 1929 3510 Monte Vista NE, 1947 3515 Monte Vista NE, 1930 3521 Monte Vista NE, 1930, P-25 3525 Monte Vista NE, 1929 3526 Monte Vista NE, 1948 3529 Monte Vista NE, 1931 3530 Monte Vista NE, 1935 3612 Monte Vista NE, 1941 3615 Monte Vista NE, 1942 3616 Monte Vista NE, 1941 3620 Monte Vista NE, 1941 2901 Campus NE, 1930 2902 Campus NE, 1950 2906 Campus NE, 1930, P-3 2908 Campus NE, 1929 2909 Campus NE, 1930 2913 Campus NE, 1930, P-4

2914 Campus NE, 1929 2918 Campus NE, 1929 2920 Campus NE, 1930 3005 Campus NE, 1937

National Park Service

National Register of Historic Places Continuation Sheet

Page _ 16 Section 7

- 3105 Campus NE, 1931
- 3113 Campus NE, 1931
- 3117 Campus NE, 1931
- 3201 Campus NE, 1931
- 3205 Campus NE, 1931
- 3209 Campus NE, 1928
- 3211 Campus NE, 1931, P-16
- 3217 Campus NE, 1931
- 3305 Campus NE, 1928
- 3401 Campus NE, 1930
- 3410 Campus NE, 1928
- 3415 Campus NE, 1932
- 3416 Campus NE, 1928
- 3417 Campus NE, 1930
- 3420 Campus NE, 1928
- 3421 Campus NE, 1930
- 3424 Campus NE, 1929
- 3425 Campus NE, 1928
- 3504 Campus NE, 1929, P-29
- 3508 Campus NE, 1930
- 3517 Campus NE, 1930
- 3518 Campus NE, 1929
- 3602 Campus NE, 1929
- 3604 Campus NE, 1928
- 3605 Campus NE, 1929
- 3610 Campus NE, 1930
- 3612 Campus NE, 1930
- 3615 Campus NE, 1931
- 3616 Campus NE, 1929 3619 Campus NE, 1930, P-30
- 3620 Campus NE, 1928
- 3629 Campus NE, 1930
- 3705 Campus NE, 1955
- 3709 Campus NE, 1929
- 3711 Campus NE, 1948
- 3717 Campus NE, 1929 (front)
- 3202 Purdue NE, 1928
- 3204 Purdue NE, 1928
- 3315 Purdue NE, ca. 1931

National Park Service

National Register of Historic Places Continuation Sheet

Section 7 Page 17

- 3317 Purdue NE, 1931, P-26
- 3321 Purdue NE, 1931
- 3323 Purdue NE, 1931
- 3329 Purdue NE, 1931
- 3333 Purdue NE, ca. 1931
- 3400 Purdue NE, 1932
- 3401 Purdue NE, ca. 1932
- 3404 Purdue NE, 1935
- 3405 Purdue NE, 1932
- 3408 Purdue NE, 1938
- 3409 Purdue NE, 1931
- 3411 Purdue NE, 1939
- 3414 Purdue NE, 1935
- 3417 Purdue NE, 1931
- 3418 Purdue NE, 1935
- 3421 Purdue NE, 1931 3422 Purdue NE, 1931
- 3425 Purdue NE, 1940
- 3426 Purdue NE, 1954
- 3429 Purdue NE, 1931 3201 Berkeley NE, 1954
- 3507 Berkeley NE, 1942
- 3511 Berkeley NE, 1941
- 3515 Berkeley NE, 1942
- 3519 Berkeley NE, 1942
- 210 Amherst NE, 1952
- 214 Amherst NE, 1936
- 215 Amherst NE, 1929
- 216 Amherst NE, 1931, P-31
- 217 Amherst NE, 1931
- 222 Amherst NE, 1931
- 223 Amherst NE, 1930
- 226 Amherst NE, 1936
- 301 Amherst NE, 1930, P-32
- 305 Amherst NE, 1929
- 306 Amherst NE, 1930
- 309 Amherst NE, 1930
- 313 Amherst NE, 1930
- 316 Amherst NE, 1930

National Park Service

National Register of Historic Places Continuation Sheet

- Section 7 Page 18 317 Amherst NE, 1929 320 Amherst NE, 1930 321 Amherst NE, 1930 324 Amherst NE, 1935 325 Amherst NE, 1929 328 Amherst NE, 1935 329 Amherst NE, 1930 332 Amherst NE, 1930 338 Amherst NE, 1931 340 Amherst NE, 1935 344 Amherst NE, 1930 400 Amherst NE, 1930 401 Amherst NE, 1930 404 Amherst NE, 1930 405 Amherst NE, 1930 408 Amherst NE, 1935 411 Amherst NE, 1929 412 Amherst NE, 1931 415 Amherst NE, 1930 416 Amherst NE, 1931
- 420 Amherst NE, 1930
- 421 Amherst NE, 1929
- 422 Amherst NE, 1935
- 425 Amherst NE, 1935
- 428 Amherst NE, 1931
- 435 Amherst NE, 1947 440 Amherst NE, 1935
- 444 Amherst NE, 1931
- 500 Amherst NE, 1937
- 504 Amherst NE, 1941
- 601 Amherst NE, 1942
- 605 Amherst NE, 1942
- 609 Amherst NE, 1946
- 208 Carlisle NE, 1936
- 215 Carlisle NE, 1934 216 Carlisle NE, 1937
- 217 Carlisle NE, 1947
- 221 Carlisle NE, 1929
- 225 Carlisle NE, 1930

National Park Service

National Register of Historic Places Continuation Sheet

Section 7 Page 19

- 231 Carlisle NE, 1950
- 235 Carlisle NE, 1950
- 236 Carlisle NE, 1937
- 239 Carlisle NE, 1954
- 242 Carlisle NE, 1945
- 300 Carlisle NE, 1939
- 304 Carlisle NE, 1939
- 305 Carlisle NE, 1931
- 308 Carlisle NE, 1935
- 309 Carlisle NE, 1937
- 312 Carlisle NE, 1929, P-33
- 313 Carlisle NE, 1936
- 315 Carlisle NE, ca. 1941
- 316 Carlisle NE, 1929
- 318 Carlisle NE, 1932
- 320 Carlisle NE, 1941
- 321 Carlisle NE, 1937
- 322 Carlisle NE, 1937
- 324 Carlisle NE, 1937
- 325 Carlisle NE, 1937
- 329 Carlisle NE, 1937
- 222 Cultion TE, 1987
- 333 Carlisle NE, 1938
- 334 Carlisle NE, 1937, P-34
- 337 Carlisle NE, 1937
- 338 Carlisle NE, 1937
- 341 Carlisle NE, 1936
- 343 Carlisle NE, 1931
- 344-48 Carlisle NE, 1940
- 400 Carlisle NE, 1936
- 401 Carlisle NE, 1936
- 404 Carlisle NE, 1931
- 405 Carlisle NE, 1937
- 409 Carlisle NE, 1937
- 412 Carlisle NE, 1933
- 415 Carlisle NE, 1937
- 416 Carlisle NE, 1936 417 Carlisle NE, 1939
- 420-22 Carlisle NE, 1950
- 421 Carlisle NE, 1942

National Park Service

National Register of Historic Places Continuation Sheet

Section 7 Page 20

- 424 Carlisle NE, 1938 425 Carlisle NE, 1938
- 428 Carlisle NE, 1937
- 429 Carlisle NE, 1938
- 432 Carlisle NE, 1936
- 433 Carlisle NE, 1940, P-35
- 436 Carlisle NE, 1936
- 437 Carlisle NE, 1942
- 441 Carlisle NE, 1940
- 442 Carlisle NE, 1936
- 444 Carlisle NE, 1938
- 445 Carlisle NE, 1937
- 500 Carlisle NE, 1939
- 501 Carlisle NE, ca. 1941
- 504 Carlisle NE, 1936
- 508 Carlisle NE, 1936
- 509 Carlisle NE, ca. 1941, P-36
- 512 Carlisle NE, 1936
- 513 Carlisle NE, 1939
- 516 Carlisle NE, 1936
- 517 Carlisle NE, 1939
- 520 Carlisle NE, 1936
- 521 Carlisle NE, 1939
- 524 Carlisle NE, 1936
- 525 Carlisle NE, 1936
- 528 Carlisle NE, 1936
- 529 Carlisle NE, 1941
- 532 Carlisle NE, 1936
- 536 Carlisle NE, 1937
- 544 Carlisle NE, 1937
- 3304 Roma NE, 1954
- 3311 Roma NE, 1942
- 3402 Grand NE, 1942
- 3406 Grand NE, 1947
- 3500 Grand NE, 1957
- 3504 Grand NE, 1957, P-53
- 204 Hermosa NE, 1930
- 211 Hermosa NE, 1938, P-37
- 212 Hermosa NE, 1947

National Park Service

National Register of Historic Places Continuation Sheet

Section 7 Page 21

- 213 Hermosa NE, 1938
- 216 Hermosa NE, ca. 1947
- 217 Hermosa NE, 1937
- 220 Hermosa NE, 1929
- 221 Hermosa NE, 1937
- 228 Hermosa NE, 1947
- 229-231 Hermosa NE, 1947, P-38
- 230 Hermosa NE, 1947
- 232-234 Hermosa NE, 1943
- 233-235 Hermosa NE, 1947
- 237 Hermosa NE, ca. 1941
- 240 Hermosa NE, 1952
- 242 Hermosa NE, 1931
- 301 Hermosa NE, 1939
- 302-04 Hermosa NE, 1950
- 305 Hermosa NE, 1931
- 307 Hermosa NE, 1930
- 310 Hermosa NE, 1931
- 314 Hermosa NE, 1931
- 315 Hermosa NE, 1936
- 316 Hermosa NE, 1932
- 317 Hermosa NE, 1931
- 320 Hermosa NE, 1931
- 321 Hermosa NE, 1933
- 324 Hermosa NE, 1931
- 325-327 Hermosa NE, 1931
- 328 Hermosa NE, 1931, P-39
- 330 Hermosa NE, 1933
- 333 Hermosa NE, 1930
- 338 Hermosa NE, 1931
- 340 Hermosa NE, 1932
- 343 Hermosa NE, 1936
- 346-348 Hermosa NE, 1930
- 400 Hermosa NE, 1947
- 401 Hermosa NE, 1931
- 404-406 Hermosa NE, 1945
- 405 Hermosa NE, 1932
- 408 Hermosa NE, 1937
- 409-411 Hermosa NE, 1947

National Park Service

National Register of Historic Places Continuation Sheet

Section 7 Page 22

- 412 Hermosa NE, 1932
- 413 Hermosa NE, 1947
- 416-418 Hermosa NE, 1947
- 417 Hermosa NE, 1931, P-40
- 419 Hermosa NE, 1936
- 420-422 Hermosa NE. 1947
- 427 Hermosa NE, 1930
- 429 Hermosa NE, 1938
- 432 Hermosa NE, 1930
- 433 Hermosa NE, 1936
- 436 Hermosa NE, 1930
- 437 Hermosa NE, 1936
- 438 Hermosa NE, 1931
- 440 Hermosa NE, 1930
- 443 Hermosa NE, 1932
- 444 Hermosa NE, 1931
- 445 Hermosa NE, 1930
- 448 Hermosa NE, 1930
- 501 Hermosa NE, 1931
- 502 Hermosa NE, 1953
- 505 Hermosa NE, 1929
- 512 Hermosa NE, 1954
- 515 Hermosa NE, 1931
- 516 Hermosa NE, 1931
- 519 Hermosa NE, 1928
- 522 Hermosa NE, 1949
- 504 II..... NIE 1020
- 524 Hermosa NE, 1938
- 526 Hermosa NE, 1947
- 529 Hermosa NE, 1930
- 531 Hermosa NE, 1932
- 536 Hermosa NE, 1931, P-41
- 537 Hermosa NE, 1937
- 538 Hermosa NE, 1954
- 204-206 Solano NE, 1939
- 210 Solano NE, 1939
- 211 Solano NE, 1942
- 212 Solano NE, 1927
- 213-215 Solano NE, 1946
- 217-219 Solano NE, 1940

National Park Service

National Register of Historic Places Continuation Sheet

Section 7 Page 23

- 218 Solano NE, 1930, P-42
- 220-222 Solano NE, 1946
- 221 Solano NE, 1930
- 223 Solano NE, 1950
- 224 Solano NE, 1937
- 225-227 Solano NE, 1947
- 230 Solano NE, 1947
- 232 Solano NE, 1939
- 233-235 Solano NE, 1947
- 236 Solano NE, 1939
- 237-239 Solano NE, 1947
- 241 Solano NE, 1931
- 244-246 Solano NE, 1947
- 245 Solano NE, 1947
- 300-302-304 Solano NE, 1947, P-43
- 301 Solano NE, 1942
- 305 Solano NE, 1942
- 306 Solano NE, 1934
- 310 Solano NE, 1947
- 311 Solano NE, 1926
- 312-314 Solano NE, 1947
- 315 Solano NE, 1926
- 318 Solano NE, 1933
- 319 Solano NE, 1929
- 320 Solano NE, 1947
- 323 Solano NE, 1935
- 327 Solano NE, 1935
- 328 Solano NE, 1947
- 331 Solano NE, 1935
- 332 Solano NE, 1947
- 336 Solano NE, 1947
- 337 Solano NE, 1931
- 342 Solano NE, 1933
- 343-345 Solano NE, 1932
- 344 Solano NE, 1932, P-44
- 346 Solano NE, 1931
- 402 Solano NE, ca. 1947
- 401 Solano NE, 1937
- 404 Solano NE, 1931

National Park Service

National Register of Historic Places Continuation Sheet

Section _7 Page _24

204-06 Aliso NE, 1952 205-07 Aliso NE, 1950 208 Aliso NE, 1941

```
405 Solano NE, 1932
407 Solano NE, 1933
412 Solano NE, 1936
413 Solano NE, 1936
416 Solano NE, 1935
417 Solano NE, 1936
420 Solano NE, 1936
421 Solano NE, 1936
424 Solano NE, 1937
425 Solano NE, 1935
428 Solano NE, 1936
433 Solano NE, 1935
434 Solano NE, 1937
440 Solano NE, 1936
444 Solano NE, 1936
445 Solano NE, 1936
500 Solano NE, 1936
501 Solano NE, 1931
504 Solano NE, 1936
505 Solano NE, 1936
510 Solano NE, 1936
515 Solano NE, 1937
516 Solano NE, 1936
524 Solano NE (Charles McDuffie House), 1935
528 Solano NE, 1935
532 Solano NE, 1936
533 Solano NE, 1937
535 Solano NE, 1937, P-47
536 Solano NE, 1936
539 Solano NE, 1937
540 Solano NE, 1937
541 Solano NE, 1937
544 Solano NE, 1936
545 Solano NE, 1937
200-02 Aliso NE, 1950
201 Aliso NE, 1941
```

National Park Service

National Register of Historic Places Continuation Sheet

Monte Vista and College View Historic District Albuquerque, Bernalillo County, New Mexico

```
Section 7 Page 25
212 Aliso NE, 1941
213 Aliso NE, 1941
216 Aliso NE, 1941
217 Aliso NE, 1941
221 Aliso NE, 1940
224 Aliso NE, 1940
225 Aliso NE, 1940
227-229 Aliso NE, 1947
228 Aliso NE, 1941
232 Aliso NE, 1940
233 Aliso NE, 1947
237 Aliso NE, 1957
240 Aliso NE, 1940
241-42 Aliso NE, moved to site in 1949
244 Aliso NE, 1940
248 Aliso NE, 1942
300 Aliso NE, 1942
301 Aliso NE, 1939
305 Aliso NE, 1939
308 Aliso NE, 1947
309 Aliso NE, 1939
312 Aliso NE, 1947
313 Aliso NE, 1939
316 Aliso NE, 1945
317 Aliso NE, 1938
320 Aliso NE, 1941
321 Aliso NE, 1938
324 Aliso NE, 1941
325 Aliso NE, 1938
328 Aliso NE, 1940
329 Aliso NE, 1939
332 Aliso NE, 1939
333 Aliso NE, 1938
335 Aliso NE, 1940
```

336 Aliso NE, 1939 340 Aliso NE, 1939 341 Aliso NE, 1941 344 Aliso NE, 1938 345 Aliso NE, 1939

National Park Service

National Register of Historic Places Continuation Sheet

Section 7 Page 26

- 400 Aliso NE, 1939
- 401 Aliso NE, 1949
- 404 Aliso NE, 1940
- 405-407 Aliso NE, 1947
- 408 Aliso NE, 1940
- 412 Aliso NE, 1940
- 416 Aliso NE, 1941
- 419 Aliso NE, 1940
- 420 Aliso NE, 1941
- 423 Aliso NE, 1939
- 424 Aliso NE, 1941
- 425 Aliso NE, 1940
- 428 Aliso NE, 1942
- 429 Aliso NE, 1938
- 431-33 Aliso NE, 1950
- 432 Aliso NE, 1942
- 436 Aliso NE, 1942
- 437 Aliso NE, 1938
- 440 Aliso NE, 1942
- 441 Aliso NE, 1939
- 444 Aliso NE, 1940, P-49
- 445 Aliso NE, 1940
- 501 Aliso NE, 1939
- 502 Aliso NE, 1940
- 505 Aliso NE, 1939
- 506 Aliso NE, 1934
- 510 Aliso NE, 1939
- 513 Aliso NE, 1940
- 514 Aliso NE, 1940
- 517 Aliso NE, 1941
- 517 IMBO 1723, 19 11
- 518 Aliso NE, 1939
- 521 Aliso NE, 1940
- 522 Aliso NE, 1940
- 525 Aliso NE, 1940
- 526 Aliso NE, 1941
- 529 Aliso NE, 1941 530 Aliso NE, 1940
- 533 Aliso NE, 1941
- 534 Aliso NE, 1940

National Park Service

National Register of Historic Places Continuation Sheet

Section 7 Page 27

- 537 Aliso NE, 1940
- 538 Aliso NE, 1942
- 541 Aliso NE, 1941
- 542 Aliso NE, 1940
- 545 Aliso NE, 1940
- 546 Aliso NE, 1942
- 205-07 Morningside NE, 1950
- 219 Morningside NE, 1945
- 221 Morningside NE, 1945
- 223 Morningside NE, 1945
- 225 Morningside NE, 1945
- 227 Morningside NE, 1945
- 229 Morningside NE, 1940
- 231-33 Morningside NE, 1949
- 235-37 Morningside NE, 1948
- 239-41 Morningside NE, 1948
- 245 Morningside NE, 1942
- 301 Morningside NE, 1948
- 305 Morningside NE, 1946
- 309 Morningside NE, 1945
- 313 Morningside NE, 1945
- 317 Morningside NE, 1945
- 321 Morningside NE, 1945
- 325 Morningside NE, 1947
- 329 Morningside NE, 1946
- 333 Morningside NE, 1947
- 335 Morningside NE, 1947
- 337-39 Morningside NE, 1947
- 343 Morningside NE, 1946
- 413 Morningside NE, 1945
- 421 Morningside NE, 1945
- 425 Morningside NE, 1945
- 429 Morningside NE, 1945
- 433 Morningside NE, 1945
- 441 Morningside NE, 1947
- 445 Morningside NE, 1946 501 Morningside NE, 1939
- 505 Morningside NE, 1939
- 513 Morningside NE, 1941

OMB Approval No. 1024-0018

NPS Form 10-900-a (8-86)

United States Department of the Interior

National Park Service

National Register of Historic Places Continuation Sheet

Section 7 Page 28

Monte Vista and College View Historic District Albuquerque, Bernalillo County, New Mexico

- 517 Morningside NE, 1940
- 521 Morningside NE, 1940
- 525 Morningside NE, 1940
- 529 Morningside NE, 1941
- 533 Morningside NE, 1940
- 537 Morningside NE, 1941
- 541 Morningside NE, 1941

Non-contributing Properties

- 142 Girard NE, 1935Girard NE, 1935
- 206 Girard NE, 1935
- 210 Girard NE, 1927
- 218 Girard NE, 1929
- 226 Dartmouth NE, 1930
- 443 Dartmouth NE, 1947
- 431 Richmond NE, 1938
- 208 Bryn Mawr NE, 1929
- 212 Bryn Mawr NE, 1931
- 600 Bryn Mawr NE, 1947, P-11
- 417 Lafayette NE, 1947
- 443 Lafayette NE, 1940
- 500 Lafayette NE, 1940
- 618 Lafayette NE, 1940
- 630 Lafayette NE, 1940, P-13
- 210 Wellesley NE, ca. 1985
- 311 Wellesley NE, ca. 1937
- 323 Wellesley NE, ca. 1955, P-14
- 331 Wellesley NE, 1949
- 501 Wellesley NE, ca. 1987
- 601 Wellesley NE, 1936
- 602 Wellesley NE, 1940
- 600 Tulane NE, 1940
- 630 Tulane NE, 1940
- 3212 Monte Vista NE, 1931-42
- 3324 Monte Vista NE, 1928
- 3329 Monte Vista NE, 1929
- 3333 Monte Vista NE, 1928
- 3410 Monte Vista NE, 1929

National Park Service

National Register of Historic Places Continuation Sheet

Section 7 Page 29

Monte Vista and College View Historic District Albuquerque, Bernalillo County, New Mexico

3416 Monte Vista NE, 1930

3421 Monte Vista NE, 1931, P-22

3430 Monte Vista NE, 1950, P-23

3501 Monte Vista NE, 1985, P-56

2905 Campus NE, 1930

2917 Campus NE, 1930

3111 Campus NE, 1930

3301 Campus NE, 1929

3501 Campus NE,

3512 Campus NE, 1994

3601 Campus NE, 1987

3611 Campus NE, 1931

3623 Campus NE, 1928

3717 Campus NE, 1993 (rear)

3214 Purdue NE, 1942

3215 Purdue NE, post-1957

3218 Purdue NE, 1942

3433 Purdue NE, 1930

3503 Berkeley NE, 1931, P-28

202-08 Amherst NE, ca. 1957

227 Amherst NE, 1930

300 Amherst NE, 1960

436 Amherst NE, 1935

508 Amherst NE, 1941

204 Carlisle NE, 1946

212 Carlisle NE, ca. 1932

214 Carlisle NE, 1936

224 Carlisle NE, 1941

228 Carlisle NE, 1934

230 Carlisle NE, 1931

246 Carlisle NE, 1939

408 Carlisle NE, 1945

505 Carlisle NE, ca. 1941

540 Carlisle NE, 1937

3210 Roma NE, ca. 1958

3203 Marquette NE, ca.1955

3515 Grand NE, 1960

200 Hermosa NE, ca. 1975

201 Hermosa NE, 1926

National Park Service

National Register of Historic Places Continuation Sheet

Section 7 Page 30

- 203 Hermosa NE, 1947
- 208-210 Hermosa NE, 1950
- 222 Hermosa NE, 1930
- 225-227 Hermosa NE, 1947
- 243 Hermosa NE, 1932
- 245 Hermosa NE, 1931
- 300 Hermosa NE, 1947
- 331 Hermosa NE, 1979
- 335 Hermosa NE, 1969
- 345 Hermosa NE, 1969
- 520 Hermosa NE, 1949
- 523 Hermosa NE, 1930
- 530 Hermosa NE, 1947
- 200 Solano NE, 1957
- 240 Solano NE, 1939
- 341 Solano NE, 1932
- 408 Solano NE, 1935
- 429 Solano NE, 1935
- 437 Solano NE, 1937
- 441 Solano NE, 1936
- 446 Solano NE, 1936
- 521 Solano NE, 1936, P-46
- 525 Solano NE, 1935
- 529 Solano NE, 1937
- 203 Aliso NE, 1941
- 220 Aliso NE, 1941
- 245 Aliso NE, 1940
- 304 Aliso NE, 1945, P-48
- 421 Aliso NE, 1940
- 509 Aliso NE, 1940
- 201 Morningside NE, 1946
- 403 Morningside NE, 1947, P-51
- 409 Morningside NE, 1945
- 417 Morningside NE, 1945
- 509 Morningside NE, 1940
- 545 Morningside NE, 1940

NPS Form 10-900-

OMB Approval No. 1024-0018

United States Department of the Interior National Park Service

National Register of Historic Places Continuation Sheet

Section 7 Page 31

Monte Vista and College View Historic District Albuquerque, Bernalillo County, New Mexico

Figure 7-1 Monte Vista and College View Historic District Map (see reverse side)

Jefferson Middle School ← Monte Vista Fire Station CENTRAL AVENUE Nob Hill Business Center

MONTE VISTA & COLLEGE VIEW HISTORIC DISTRICT


Albuquerque, Bernalillo County, New Mexico USA

LEGEND

- Contributing building
- unevaluated accessory building
- District boundary
- Photo number and direction



Scale in Feet



City of Albuquerque Planning Department 2000 NPS Form 10-900-a *OMB Approval No. 1024-0018* (8-86)

United States Department of the Interior National Park Service

National Register of Historic Places Continuation Sheet

Section 8 Page 32

Monte Vista and College View Historic District Albuquerque, Bernalillo County, New Mexico

Statement of Significance:

The district consists of the Monte Vista and College View Additions both platted in 1926, the year following a major annexation to Albuquerque's east side in which the size of the city more than tripled. The first subdivisions on the East Mesa to be platted and then quickly developed, the Monte Vista and College View Additions, represented a significant step in determining the city's future growth eastward based upon the development of automobile-oriented suburbs. With its restrictions regarding minimum housing costs, its dedication of a parcel of land for construction of a school, and efforts to limit potential flooding damage through an innovative street plan, the Monte Vista Addition anticipated developers' efforts to develop land use plans in subsequent generations of subdivisions. With developer Charles McDuffie's precedent-setting efforts to make widespread use of Federal Housing Administration (FHA) loans in the mid-1930s, the College View Addition anticipated the means by which expanding suburban housing would lead to greater numbers of homeowners. Although both additions' developers, particularly McDuffie, played significant roles in constructing individual houses, independent builders continued to construct many of the district's houses. Their use of standard plans and materials and the range of regionally inspired stylistic elements applied to the houses imbued the district with the appearance of a distinctly southwestern suburb. The district's period of significance extends between 1926 and 1957, the period of which the two additions began to the point where they fulfilled their role as developed subdivisions. The properties less than fifty years of age are integral to the district and contribute to its history and setting. The Monte Vista and College View Historic District meets Criterion A in the area of Community Planning and Development and C in the area of Architecture, at the local level of significance.

In the years following Albuquerque's annexation of 4,166 acres of land on the East Mesa, developers platted numerous subdivisions on the mesa, anticipating the growth of the city in that direction. Their vision of the city's future growth was based upon emergence of the automobile as the primary means of transportation and the planning of subdivisions and individual lots to accommodate it. Subsequent development of many of these subdivisions lagged, however, as the extension of city services to the vast new area and then the Depression retarded the anticipated rate of growth. Two exceptions were the Monte Vista and College View Additions. Lying just east of the

National Register of Historic Places Continuation Sheet

Section 8 Page 33

Monte Vista and College View Historic District Albuquerque, Bernalillo County, New Mexico

university and aggressively promoted by their respective developers, William Leverett Sr. and Charles McDuffie, these two additions grew rapidly, with 90 percent of the lots developed by 1942 (Wilson 1995:3). Taking the then unusual step to develop a street plan appropriate to the terrain of the addition, Leverett hired planner and architect S.R. DeBoer to arrange streets in a way that would minimize flooding. He also dedicated a parcel of land for public school construction. Farther east in College View, McDuffie adopted a more traditional approach to his relatively flatter subdivision land, arranging streets on long, rectangular blocks.

Both developers were aided by the city government's efforts to boost the East Mesa suburbs as a means of attracting newcomers during the late 1920s and 1930s. By 1930, four years after the additions had been platted, the city had extended water services and made plans to extend sewer lines. Additionally, the city had paved many of the obliquely arranged streets of the Monte Vista Addition, landscaping Campus Boulevard with Lombardy poplars. In a pamphlet the city published in 1929 celebrating its progress, the addition was featured as one of the improved suburban areas of the growing city (Cooper 1929: np). Seeking to capitalize on this favorable publicity, William Leverett ran frequent newspaper ads extolling the virtues of the addition. Among them he noted its uncrowded streets, safe access to a new elementary school planned for construction in the heart of the subdivision, building restrictions protecting homeowners' investments, paved streets with landscaping, and convenience to buses for commuting downtown (Albuquerque Journal 3/19/30: np). As a result of Leverett and McDuffie's efforts, by 1930 the city directory listed 104 and 16 houses respectively in the Monte Vista and College View Additions.

Despite the two developers' initial success, building permit records indicate that new house construction slowed considerably from 1932 through 1934, as the grip of the Depression tightened and the city's construction industry collapsed. The traditional means of home financing disappeared, and many small builders found themselves unable to undertake even a single construction project on speculation. In late 1935, however, that pattern began to reverse as Federal Housing Administration monies became available in Bernalillo County. Charles McDuffie and William Leverett were among the first developers to understand the potential these guaranteed low-interest loans held for rejuvenating the housing industry.

By 1937, McDuffie had become so efficient at connecting potential homebuyers with those administering FHA loans, that he began to undertake numerous construction

National Register of Historic Places Continuation Sheet

Section 8 Page 34

Monte Vista and College View Historic District Albuquerque, Bernalillo County, New Mexico

projects himself. Building permits indicate, for example, that while other small builders continued to be active in the College View Addition, McDuffie undertook the majority of houses constructed during the late 1930s on Solano Drive, including his own residence. On North Aliso Drive, developed between 1938 and 1939, McDuffie built almost exclusively Pueblo Revival style houses on the west side of the drive, while competing builder Paul Roberts constructed more streamlined box-like dwellings on the east side (see Figures 8-1 and 8-2).

At times McDuffie was involved in as many as fifteen construction projects, with some houses in preliminary stages of construction and with others nearing completion. Typically, McDuffie relied on subcontractors for electrical and plumbing work, maintaining his own crews for the actual construction work. As window preferences changed from wood sash to metal casement, McDuffie found he could cut the time required to complete costly trim work by simply having his carpenters shape a rough frame into which the metal frame windows were set. Increasingly, he included picture windows, especially on east-facing houses, permitting owners an "unobstructed view of the Sandia Mountains across the mesa" (Albuquerque Progress September 1938:7). So successful was McDuffie in taking this first step toward the mass construction of suburban housing that he was given the title of "Albuquerque's house a week man" (Albuquerque Progress January 1937:11).

Adding to the developer's efforts to promote the two subdivisions were other developments occurring on the East Mesa. The growth of such institutions as UNM, the Veterans Hospital, the State Fair Grounds, Albuquerque Municipal Airport and, then, Albuquerque Army Air Base, led to the creation of nearby jobs. Other New Deal projects, especially WPA and PWA projects such as curbs and sidewalks, street paving, additional miles of water and sewage lines, neighborhood schools, and a fire station near the district's southern boundary contributed to the vitality of these suburbs. With the realignment of U.S. 66 onto Central Avenue in 1937, an automobile-oriented commercial district began to appear along Central Avenue. While the strip is quickly associated with automobile tourism, the majority of businesses catered to nearby suburban residents, offering convenient access to goods and services previously only available downtown. During the post-World War II years additional commercial nodes also appeared along other portions of the additions' edges.

In addition to its close association with the design and development of Albuquerque's eastern suburbs, the district also conveys a sense of historic and architectural cohesiveness through the setting, materials, and designs of its residences.

NPS Form 10-900-a *OMB Approval No. 1024-0018*(8-86)

United States Department of the Interior National Park Service

National Register of Historic Places Continuation Sheet

Section 8 Page 35

Monte Vista and College View Historic District Albuquerque, Bernalillo County, New Mexico

As discussed in 20th Century Suburban Growth of Albuquerque, New Mexico, the extension of the city's boundaries to include vast portions of the East Mesa was marked by a continuing shift in architectural styles, as well. Suburbs that embraced an eclectic range of earlier popular architectural styles were succeeded by ones in which regionally inspired styles, described in the associated property section of the multiple property listing, prevailed.

First appearing in the Country Club Addition (1923) but more widespread in the Monte Vista and College View Additions were the Southwest Vernacular style as well as the Pueblo, Mediterranean, then, Territorial Revival styles. Available in pamphlets distributed by the local homebuilders association, in articles appearing in New Mexico Magazine, and in the repertory of designs of most homebuilders, plans incorporating these styles were plentiful. Although they differed in their manifestation from builder to builder, they shared common characteristics. Referring to such plans, one writer noted that they "definitely follow the established Southwestern style of architecture," combining historic forms and adding others "that are quite harmonious" (Albuquerque Progress November 1936:3).

While some additions with larger, architect-designed homes offer notable examples of more elaborately detailed regionally-inspired residences, the Monte Vista and College View district offers the greatest concentration of these popular styles in Albuquerque. This architectural cohesiveness may be attributed, in part, to the prevailing popular tastes during the fifteen years of the district's peak development, which coincided with the emphasis given to regionalism as a result of many of the New Deal's public works projects. It is partially attributable, as previously discussed, to the conscious effort of local boosters to promote the style, to the relative ease with which small builders could adapt these details to their design skills, and to the relatively lower costs related to flat-roofed and stucco-coated construction. By the late 1950s, those factors no longer held, and subsequent suburban additions surrendered much of their regional identity.

In recent decades, as Albuquerque's suburban growth has filled much of the East Mesa and spread west of the Rio Grande, many older suburban neighborhoods have fallen into neglect or been subjected to the pressures of redevelopment. The Monte Vista and College View district has thus far experienced only a modicum of those problems. The residential district remains, however, vulnerable to intrusions. This is especially true along its periphery where the effects of nearby commercial strips as they have decayed and then, in some cases such as the Nob Hill commercial district, undergone a revitalization, impinge on the residential area. To mitigate such potential intrusions,

NPS Form 10-900-a *OMB Approval No. 1024-0018*(8-86)

United States Department of the Interior National Park Service

National Register of Historic Places Continuation Sheet

Section 8 Page 36


Monte Vista and College View Historic District Albuquerque, Bernalillo County, New Mexico

residents of the district participate actively in the local neighborhood association. Through this organization, they participated in the development of a sector development plan that advocates emphasizing and retaining the historic character of the area. Other residents have formed a history committee, which sponsors annual neighborhood house tours. Residents regard listing the district in the register as a positive step toward preserving the historic character of the area.

National Register of Historic Places Continuation Sheet

Section 8 Page 37

Figure 8-1 Images of the College View Addition (<u>Albuquerque Progress</u> February 1939: 6)



West Side of North Aliso Drive




West Side of North Aliso Drive


National Register of Historic Places Continuation Sheet

Section 8 Page 38

Figure 8-2 Images of the College View Addition (<u>Albuquerque Progress</u> February 1939: 6)



East Side of North Aliso Drive



East Side of North Aliso Drive

National Park Service

National Register of Historic Places Continuation Sheet

| Section 9 Page 39 | Albuquerque, Bernalillo County, New Mexico |
|--|--|
| Major Bibliographical Reference | es |
| Albuquerque Progress March 1930 | O: np. |
| November 1936: 3. | |
| January 1937: 11. | |
| September 1938: 7. | |
| February 1939: 6. | |
| | ost of It: Public Works in Albuquerque during the Great buquerque: Museum, 1986. |
| | querque, New Mexico, 1900-1940," in <u>History of ports</u> . Albuquerque: Albuquerque Museum, 1981. |
| Bunting, Bainbridge. "Abstract of Fine Arts Library, UNM. | Albuquerque Building Permits, 1913-1938." MS., |
| City of Albuquerque Planning Dep | partment. "Nob Hill Sector Development Plan," 1987. |
| - | querque: A Story of FourYears of Accomplishment. son Print Co.,1930. CSR-UNM. |
| Hudspeth Directory Company. <u>Hud</u> 1901, 1904, 1907-1956. | dspeth's Albuquerque CityDirectory. El Paso: author, |
| Leverett, William Jr. Interview wi | th David Kammer. August, 1987. |
| - | orn Maps of Albuquerque, N.M." Chicago:author. ed updates), 1954 (with 1956 pasted updates). |
| Savage, George. Interview with Da | avid Kammer. September, 1987. |
| | nmercial Development in Albuquerque, New Mexico, ster Multiple Property Listing, 1997. |

Deidre Gerbeth and Lisa Kersavage. "Nob Hill Historic Building Inventory, Final

Report." Albuquerque: City Planning Department, 1995.

Monte Vista and College View Historic District

National Register of Historic Places Continuation Sheet

Section 10 Page 40

Monte Vista and College View Historic District Albuquerque, Bernalillo County, New Mexico

Verbal Boundary Description:

The Monte Vista and College Historic District is clearly delineated on the accompanying U.S.G.S. quadrangle map. The district boundaries follow for the most part the centerline of the streets and alleys bounding the historic district.

Beginning at the southeast corner of Lomas and Girard boulevards (1), proceed east along the centerline of Lomas Boulevard to Morningside Drive (2). Proceed south along the centerline of Morningside Drive to the intersection of Morningside Drive and Copper Avenue (3). Then proceed west along the centerline line of Copper Avenue to where it intersects with Campus Boulevard. Proceed then in a general west direction along the centerline of Campus Boulevard to a point where it intersects with Amherst Drive. Then proceed south along the centerline of Amherst Drive to a point midway where it intersects with an unnamed alley to the west. Proceed west along unnamed alley until intersecting with Tulane Drive. At Tulane Drive, proceed north along the centerline until intersecting with an unnamed alley to the west. Then proceed west along unnamed alley until it terminates with Wellesley Drive. Proceed along the centerline of Wellesley Drive until the point where it intersects with an unnamed alley to the west. Proceed west along the unnamed alley until it intersects with Bryn Mawr Drive. At Bryn Mawr Drive, proceed north along the centerline until the point where it intersects with an unnamed alley to the west. Proceed then along the unnamed alley in a westerly direction until it intersects with a separate unnamed alley to the north. Then proceed in a north direction along the unnamed alley to the point where the alley shifts in a northwest direction. At this point, the boundary proceeds in northeast direction along an artificial line until it intersects again with Bryn Mawr Drive. At Bryn Mawr Drive, proceed in a general north direction along the centerline of the road until intersecting with Monte Vista Boulevard. Then proceed in a general west direction along the centerline of Monte Vista Boulevard until intersecting with Richmond Drive. At Richmond Drive, proceed in a general north direction along the centerline until intersecting with an unnamed alley to the west. Then proceed along unnamed alley in a general west direction until intersecting with an unnamed alley to the north (4). Proceed along unnamed alley in a north direction until the point where it intersects with a separate unnamed alley to the west. Then proceed west along unnamed alley until intersects with Girard Boulevard. Proceed north along the centerline of Girard Boulevard until reaching the point of origin at the southeast corner of Girard and Lomas boulevards (1).

Boundary Justification:

Boundaries have been drawn to retain a high concentration of contributing properties and follow the historic boundaries of the two historic residential subdivisions.

National Park Service

National Register of Historic Places Continuation Sheet

Section PHOTO Page 41

Monte Vista and College View Historic District Albuquerque, Bernalillo County, New Mexico

PHOTO LOG

The following information pertains to all photographs unless otherwise noted:

Monte Vista and College View Historic District

Albuquerque

Bernalillo County, New Mexico

David Kammer

Negatives on file at the New Mexico State Historic Preservation Office

November 1999

- 1. 138 Girard NE, Looking E
- 2. 422 Girard NE, Looking E
- 3. 2906 Campus NE, Looking S
- 4. 2913 Campus NE, Looking N
- 5. 213 Dartmouth NE, Looking W
- 6. 220 Dartmouth NE, Looking E
- 7. 301 Dartmouth NE, Looking NW
- 8. 625 Dartmouth NE, Looking W
- 9. 500 Richmond NE, Looking E
- 10. 630 Richmond NE, Looking E
- 11. 600 Bryn Mawr NE, Looking N
- 12. 424 Lafayette NE, Looking E
- 13. 630 Lafayette NE, Looking E
- 14. 323 Wellesley NE, Looking W
- 15. 408 Wellesley NE, Looking E
- 16. 3211 Campus NE, Looking N
- 17. Streetscape, 3200 Block, Campus NE, Looking N
- 18. 315 Tulane NE, Looking W
- 19. 413 Tulane NE, Looking W
- 20. 436 Tulane NE, Looking E
- 21. 609 Tulane NE, Looking W
- 22. 3421 Monte Vista NE, Looking W
- 23. 3430 Monte Vista NE, Looking E
- 24. 3502 Monte Vista NE, Looking NE
- 25. 3521 Monte Vista NE, Looking W

National Park Service

National Register of Historic Places Continuation Sheet

Monte Vista and College View Historic District Section PHOTO Page 42 Albuquerque, Bernalillo County, New Mexico

| 26. | 2217 | Durdua | NIE | Look | rina | 117 |
|-----|------|--------|------|------|------|-----|
| ZO. | 331/ | Purdue | INE, | LOOP | ang | VV |

- 27. Streetscape, 3300 Block, Purdue, NE, Looking SW
- 28. 3503 Berkeley NE, Looking NE
- 29. 3504 Campus NE, Looking S
- 30. 3619 Campus NE, Looking N
- 31. 216 Amherst NE, Looking E
- 32. 301 Amherst NE, Looking W
- 33. 312 Carlisle NE, Looking E
- 34. 343 Carlisle NE, Looking W
- 35. 433 Carlisle NE, Looking W
- 36. 509 Carlisle NE, Looking W
- 37. 211 Hermosa NE, Looking W
- 38. 229-31 Hermosa NE, Looking W
- 39. 328 Hermosa NE, Looking E
- 40. 417 Hermosa NE, Looking W
- 41. 536 Hermosa NE, Looking E
- 42. 218 Solano NE, Looking E
- 43. 300 Solano NE, Looking NW
- 44. 344 Solano NE, Looking E
- 45. Streetscape, 400 Block, Solano NE, Looking N
- 46. 521 Solano NE, Looking W
- 47. 535 Solano NE, Looking W
- 48. 304 Aliso NE, Looking E
- 49. 444 Aliso NE, Looking E
- 50. 231-33 Morningside NE, Looking W
- 51. 403 Morningside NE, Looking SW
- 52. Streetscape, 400 Block Solano NE, Looking NW
- 53. 3504 Grand NE, Looking S
- 54. 448 Hermosa NE, Looking E
- 55. Streetscape, Monte Vista, Amherst, Roma Triangle Looking NW
- 56. 3501 Monte Vista NE, Looking W
- 57. Streetscape, 200 Block Wellesley NE, Looking SE
- 58. 614 Bryn Mawr NE, Looking E
- 59. 419 Dartmouth NE, Looking SE
- 60. 432 Girard NE, Looking E