


PHOTO NO, 1 Gierra Lime KILN NO.2 POINT REYES NATIONAL SEASHORE ALIFORNIA COUNTY, CALIFORNIA NATIONAL PARK SERVICE PHOTO BY GORDON CHAPPELL SPRING 1975




Form No. 10-301a (Pev. 10-7.+)

.


UNITED STATES DEPARTMENT OF THE INTERIOR NATIONAL PARK SERVICE

NATIONAL REGISTER OF HISTORIC PLACES PROPERTY PHOTOGRAPH FORM



SEE INSTRUCTIONS IN HOW TO COMPLETE NATIONAL REGISTER FORMS TYPE ALL ENTRIES ENCLOSE WITH PHOTOGRAPH


1 NAME				
HISTORIC OL	ema Lime Kilns			
AND/OR COMMON				-
2 LOCATIO	N	and the second		
CITY, TOWN	· ·	VICINITY OF	county Marin	state California
3 PHOTO R PHOTO CREDIT	EFERENCE National Park S Gordon Chap	ervice photo by pell	DATE OF PHOTO S	pring 1975
NEGATIVE FILED AT		Service, Western Re San Francisco, Cali		Golden Gate Avenue,
4 IDENTIFI	CATION			
DESCRIBE VIEW, DI	RECTION, ETC. IF DISTRIC	T, GIVE BUILDING NAME & STREET		PHOTO NO 3
of kiln by	iln No. 2 from Douglas fir tr	southwest, showing d ee which during the is Kilns 1 and 2	estruction of corne 1870s sprouted on	r



Form No. 10-301a (Pev. 10-7.)

> UNITED STATES DEPARTMENT OF THE INTERIOR NATIONAL PARK SERVICE

NATIONAL REGISTER OF HISTORIC PLACES PROPERTY PHOTOGRAPH FORM



SEE INSTRUCTIONS IN HOW TO COMPLETE NATIONAL REGISTER FORMS TYPE ALL ENTRIES ENCLOSE WITH PHOTOGRAPH

1	NAME						
	HISTORIC	Olema Lime Kilns					
	AND/OR COM	MON			S		
2	LOCAT	TION					
	CITY, TOWN		X VICINITY OF Olema	county Marin	STATE California		
3	3 PHOTO REFERENCE PHOTO CREDIT National Park Service photo by Gordon Chappell DATE OF PHOTO Spring 1975						
	NEGATIVE FIL	EDAT National Parl Box 36063	k Service, Western Regi , San Francisco, Califo	onal Office, 450 rnia, 94102	Golden Gate Avenue,		
4	IDENT	IFICATION					
	DESCRIBE VIE	W, DIRECTION, ETC. IF DISTRIC	T, GIVE BUILDING NAME & STREET		PHOTO NO 2		
		me Kiln No. 2 from d entrance to fire	n west, showing top of abox	partially buried			