By Charles W. Snell



and east side (right) Negative No.

1605

Date 9/22/67 Locality Boston, Mass. Subject_ Old North Church, 1723 South (front) elevation (left), Charles W. Snell



Date

4004



Subject Old North Church, 1723 South (front) elevation

Date 9/22/67

Locality_


Boston, Mass.

By Charles W. Snell



Subject Old North Church, 1723 West (side) elevation


Date 9/22/67 Locality Boston, Mass.



Date 9/22/67 Boston, Mass. Charles W. Snell

Locality

Subject_






Form No. 10-301a (Rev. 10-74)

UNITED STATES DEPARTMENT OF THE INTERIOR NATIONAL PARK SERVICE

NATIONAL REGISTER OF HISTORIC PLACES PROPERTY PHOTOGRAPH FORM



SEE INSTRUCTIONS IN HOW TO COMPLETE NATIONAL REGISTER FORMS

TYPE ALL ENTRIES -- ENCLOSE WITH PHOTOGRAPH

1 NAME

HISTORIC

Old North Church; Christ Church in the City of Boston

AND/OR COMMON Old North Church

2 LOCATION

CITY, TOWN Boston

____VICINITY OF

COUNTY Suffolk

STATE Massachusetts

3 PHOTO REFERENCE

PHOTO CREDIT Polly M. Rettig, Landmark Review Project

DATE OF PHOTO

July 1975

NEGATIVE FILED AT Historic Sites Survey, National Park Service, 1100 L Street, NW. Wash.D.C.

4 IDENTIFICATION

DESCRIBE VIEW, DIRECTION, ETC. IF DISTRICT, GIVE BUILDING NAME & STREET

PHOTO NO. 4

Southeast (front) and northeast elevations of Clough House and entrance to adjacent Courtyard.


INT: 2983-75



Form No. 10-301a (Rev. 10-74)

UNITED STATES DEPARTMENT OF THE INTERIOR
NATIONAL PARK SERVICE

NATIONAL REGISTER OF HISTORIC PLACES PROPERTY PHOTOGRAPH FORM



SEE INSTRUCTIONS IN HOW TO COMPLETE NATIONAL REGISTER FORMS

TYPE ALL ENTRIES -- ENCLOSE WITH PHOTOGRAPH

1 NAME

HISTORIC

Old North Church: Christ Church in the City of Boston

AND/OR COMMON Old North Church

2 LOCATION

CITY, TOWN

Boston

___VICINITY OF

COUNTY Suffolk

STATEMassachusetts

3 PHOTO REFERENCE

PHOTO CREDIT

Polly M. Rettig, Landmark Review Project DATE OF PHOTO

July, 1975

NEGATIVE FILED AT Historic Sites Survey, National Park Service, 1100 L Street, NW. Wash. D.C.

4 IDENTIFICATION

DESCRIBE VIEW, DIRECTION, ETC. IF DISTRICT, GIVE BUILDING NAME & STREET

PHOTO NO. 1

Northwest (front) elevations of Old North (center), Vicarage (3 bays -left) and Italian Chapel (right).

INT: 2983-75



Form No. 10-301a (Rev. 10-74)

UNITED STATES DEPARTMENT OF THE INTERIOR
NATIONAL PARK SERVICE

NATIONAL REGISTER OF HISTORIC PLACES PROPERTY PHOTOGRAPH FORM

FOR NPS USE ONLY
RECEIVED

DATE ENTERED

SEE INSTRUCTIONS IN HOW TO COMPLETE NATIONAL REGISTER FORMS

TYPE ALL ENTRIES -- ENCLOSE WITH PHOTOGRAPH

1 NAME

HISTORIC

Old North Church; Christ Church in the City of Boston

AND/OR COMMON Old Nort

Old North Church

2 LOCATION

CITY, TOWN

Boston

___VICINITY OF

COUNTY Suffolk

Massachusetts

3 PHOTO REFERENCE

PHOTO CREDIT

Polly M. Rettig, Landmark Review Project

DATE OF PHOTO

July 1975

NEGATIVE FILED AT Historic Sites Survey, National Park Service, 1100 L Street, NW. Washington, D.C.

4 IDENTIFICATION

DESCRIBE VIEW, DIRECTION, ETC. IF DISTRICT, GIVE BUILDING NAME & STREET

PHOTO NO.

2


Interior of Church - view toward altar (southeast)



Form No. 10-301a (Rev. 10-74)

UNITED STATES DEPARTMENT OF THE INTERIOR
NATIONAL PARK SERVICE

NATIONAL REGISTER OF HISTORIC PLACES PROPERTY PHOTOGRAPH FORM



SEE INSTRUCTIONS IN HOW TO COMPLETE NATIONAL REGISTER FORMS TYPE ALL ENTRIES -- ENCLOSE WITH PHOTOGRAPH

1 NAME

HISTORIC Old North Church: Christ Church in the City of Boston

AND/OR COMMON

Old North Church

2 LOCATION

CITY, TOWN Boston

____VICINITY OF

COUNTY folk

Massachusetts

3 PHOTO REFERENCE

PHOTO CREDIT

Polly M. Rettig, Landmark Review Project DATE OF PHOTO

July, 1975

NEGATIVE FILED AT

Historic Sites Survey, National Park Service, 1100 L Street, NW. Wash. D.C

4 IDENTIFICATION

DESCRIBE VIEW, DIRECTION, ETC. IF DISTRICT, GIVE BUILDING NAME & STREET

PHOTO NO.

3

Interior of Church - view toward entrance (northwest