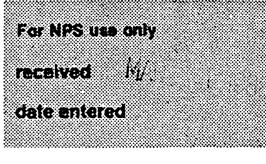
National Register of Historic Places Inventory—Nomination Form



Continuation sheet 77

Item number 7

Page 78

- 1. NAME: Historic Warwick Lighthouse Common - Warwick Light Station
- 2. LOCATION

1350 Warwick Neck Avenue Warwick, Rhode Island Kent County

3. CLASSIFICATION

Category - building(s), structure Ownership - public Status - occupied Accessible - yes, restricted Present Use - government, transportation, other: active lighthouse

4. OWNER OF PROPERTY

U. S. Government, Department of Transportation First U. S. Coast Guard District Headquarters 150 Causeway Street Boston, Massachusetts 02114

5. LOCATION OF LEGAL DESCRIPTION

First U. S. Coast Guard District Headquarters 150 Causeway Street Boston, Massachusetts 02114

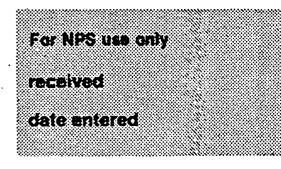
6. REPRESENTATION IN EXISTING SURVEYS

Warwick, Rhode Island Statewide Historical Preservation Report K-W-1 Rhode Island Historical Preservation Commission Providence, Rhode Island 02903

Historic American Engineering Record Inventory of Historic Engineering and Industrial Sites in Rhode Island, 1978

Historic American Engineering Record U. S. Department of the Interior Washington, D. C. 20240

National Register of Historic Places Inventory—Nomination Form



Continuation sheet	78	Item number 7	
	10		raye / 9

7. DESCRIPTION

Condition - good/altered/original site

Warwick Light stands on a 1-1/2-acre site at the southern tip of Warwick Neck, a point of land which divides Greenwich Bay from the western approach to the Providence River. All traffic from the West Passage of Narragansett Bay en route to Providence must pass through the narrow half mile straight separating Warwick Neck from Patience Island to the south. Still an active light, it is one of two lighthouses in Rhode Island that has not been automated. A keeper and his family live on the station grounds.

Although the light was established in 1826, the earliest surviving structure is the 1899 keeper's dwelling. The first light consisted of an 18-foot clapboarded tower which projected through the center of the roof in the middle of a long, onestory, stone keeper's dwelling. The design of the square tower was unusual in that at the top, the four corners had been cut back to form an octagon on which the lantern rested.

Due to the poor condition of the first keeper's quarters, \$8,000 was appropriated in 1889 to construct a new dwelling. Built in a subdued Stick Style, this one-and-half-story cottage is still used as a residence for the present keeper. Its steeply pitched cross-gable roof with bracketing and exposed rafter ends beneath the overhanging eaves, extends over a porch at the northwest and southeast corners. The original clapboards have recently been covered over with white aluminum siding.

The original 1826 tower and dwelling were torn down in 1932 after the construction of the present tower. A cylindrical castiron structure, 51 feet high and similar to the caisson type towers at Conimicut, Hog Island Shoal, Plum Beach and Sakonnet, it was the last traditional lighthouse to be built in Rhode island. Initially it was located closer to the shore but was moved 50 feet north to its present position in 1939 after its foundation was undermined by the 1938 hurricane. At that time, the tower was placed on an 8-foot high concrete base. A small fog horn rests on a metal bracket just above the concrete base.

The ten-sided cast-iron lantern is of the same type as those used on the towers at Conimicut, Hog Island, and Point Judith. The bottom of the lantern is covered with a band of rectangular iron plates while ten large plates of glass are found above.

National Register of Historic Places Inventory—Nomination Form

For NPS use only received date entered

Continuation sheet 7

79

Item number 7

Page 80

Capping the conical roof is a spherical ventilator with a long lightning rod spike. An iron balustrade and an overhanging circular gallery supported by twelve cast-iron brackets surrounds the lantern. The shaft of the tower is painted white while the lantern is black.

The inside of the tower is one large open space, broken only by an iron circular stairway which leads to the lantern. The lantern gallery's iron floor is pierced by seven round heavy glass plates which help to light the shaft of the tower below. The fourth-order light, 51 feet above sea level, has a 2233candle-power lamp that can be seen for a distance of 12 miles. Its occulting green light flashes every four seconds and the fog horn gives one blast every fifteen seconds.

Also on the site is a small gambrel roof wooden storage shed added probably in the 1960s, and a two-car garage, ca. 1940. The tower, dwelling, shed and garage are all in good condition.

8. SIGNIFICANCE

Period: 1800-1899, 1900- Specific Dates: 1899, 1932

Established in 1826, the fifth lighthouse in Rhode Island and the first non-harbor light on Narragansett bay, Warwick Light is significant for its role in the state's maritime economy. Because of the importance of Providence as an early center of trade, a light was needed at Warwick Neck to guide ships through the narrow straight between the Neck and Patience Island en route to the Providence River. The light's significance is enhanced by the fact that it is one of only two in the state manned by a resident keeper.

Three acres of land at the southern tip of Warwick Neck were purchased from the Green family on May 15, 1826, for the construction of a lighthouse. A wooden light tower mounted on the roof of a stone dwelling was completed the following year. The first light remained in operation until 1932, but as early as 1878 the dwelling was reported in the Lighthouse Board's annual report to be in a dilapidated state and in need of replacement. It was not until 1889, however, that a new dwelling was built to take its place. The old one, which remained standing, was placed on a new foundation in 1892 and remodeled into a barn. To the west of the tower was an oil house that no longer survives.

United States Department of the Interior National Park Service For NPS use only National Register of Historic Places received Inventory—Nomination Form date entered Continuation sheet 80 Item number 7 Page 81

The present tower was built in 1932 nearer to the shoreline than its present location. Shortly after its construction the original tower and the dwelling/barn, as well as the oil house, were torn down. At the time of the present light's construction, a small 6-by-8-foot brick fog signal building was built along the sea wall to the south of the tower.

Prior to the completion of the new tower, two keepers were needed at the station to tend the kerosene lamp of the first light. After 1932, only a single keeper was kept on as the new light was outfitted with an easier-to-operate electric lamp.

Erosion of the shoreline to the south of the light has been a continual problem at the station. In 1869 a large portion of the bank was washed away by a gale; in 1896, 250 feet of fencing was moved back from shore to prevent further undermining, and in 1924 a concrete retaining wall was installed. The present tower had to be moved 50 feet to the north of its original location in 1939 because its foundation had been undermined by the 1938 hurricane. The hurricane also destroyed the fog signal building, necessitating the placement of a new horn on the new base of the tower.

In 1958, a 1-1/4-acre lot to the west of the light was divided from the original parcel and sold for the construction of a private residence.

The station is one of only two in the state that has not been automated and the keeper and his family live on the grounds in the 1889 dwelling. However, this lighthouse, along with the other manned lights in the First Coast Guard District (those between Point Judith and Eastport, Maine), is scheduled to be automated by 1990.

10. GEOGRAPHICAL DATA

```
Acreage: 1.6 acres
Quadrangle name: East Greenwich, RI
Quadrangle scale: 1:24,000
UTM References: A 19 301970 4615320
```

Verbal Boundary Description: The nominated property occupies all of lot #1, Warwick City Accessor's plat #385. This boundary encompasses the entire resource and its immediate setting.


National Register of Historic Places Inventory—Nomination Form

Continuation sheet

81

Item number 7


OMB No. 1024-0018 Exp. 10-31-84



Page 82

Level of Significance: SHPO FFO Certification: Thuran for Milliams/n

National Register of Historic Places Inventory—Nomination Form



Continuation sheet 81A

1A

Item number

7

Page 82A

Significance: The period of significance dates from 1899, when the lighthouse keeper's dwelling was constructed, to 1938-1939.

Criteria Consideration B: The Warwick Lighthouse is a moved building. In 1939 the light was moved 50 feet north of its original location--the 1938 hurricane, a significant event in the history of Narragansett Bay shipping, had undermined its foundation. On its new site, the light is similarly oriented to the keeper's dwelling and to the shore. Its setting remains unchanged, and its architectural importance as the last light in Rhode Island built in a traditional form is unaffected by the move.

Level of Significance: State