


Tumwater Historic District Thurston County Tumwater, Washington The Upper Falls; view to the east showing

DEC 30 1977

modern-day structures of the Olympia Brewing Company (outside District boundary) MAY 2 2 1978

Florence K. Lentz

Office of Archaeology and Historic Preservation October, 1977



Thurston County
Tumwater, Washington DEU 3 U 1977 View from Upper Falls north (downstream). Note salmon ladders (left), and Lower Custer Way Bridge (concrete, 1916) in middleground. MAY 2 2 1978 Florence K. Lentz

Office of Archaeology and Historic Preservation


Tumwater Historic District

October, 1977



DEC 30 1977 Thurston Courty
Tumwater, Washington View to the south (upstream) from vicinity of middle Falls. Upper Custer Way Bridge (1957) and Lower Bridge (1916) are visible MAY 2 2 1978 Florence K. Lentz Office of Archaeology and Historic Preservation October, 1977

Tumwater Historic District



Tumwater Historic District DEC 30 1977

Thurston
Tumwater, Washington
The Lower Falls; note reconstructed wooden foot

Florence K. Lentz
Office of Archaeology and Historic Preservation
October, 1977



Tumwater Historic District Thurston County
Tumwater, Washington

View northeast from Lower Falls showing wooden foot bridge (reconstructed), and brewhouse of the old Olympia Brewery Complex

DEC 30 1977

1978 Florence K. Lentz

Office of Archaeology and Historic Preservation October, 1977



Tumwater Historic District DEC 30 1977 Thurston County
Tumwater, Washington View toward Tumwater archaeological site on west bank of Deschutes River, taken from east

bank at old brewery site MAY 2 2 1978 Florence K. Lentz Office of Archaeology and Historic Preservation

October, 1977



Tumwater Historic District Thurston County
Tumwater, Washington Shell midden visible through underbrush; west

of the Deschutes, Tumwater archaeological site. **DEC 30 1977** Florence K. Lentz Office of Archaeology and Historic Preservation

MAY 2 2 1978

October, 1977



House
Thurston County
Tumwater, Washington View to northwest showing south and east elevations DEC 30 1977 Florence K. Lentz Office of Archaeology and Historic Preservation October, 1977

8 of 14

MAY 2 2 1978

Tumwater Historic District, Nathanial Crosby



Thurston Courty
Tumwater, Washington View to northeast showing west and south elevations DEC 30 1977 Florence K. Lentz Office of Archaeology and Historic Preservation

MAY 2 2 1978

Tumwater Historic District, Henderson House


October, 1977



DEC 30 1977 Complex Thurston County Tumwater, Washington View east, from archaeological site on west bank of Deschutes MAY 2 2 1978

Tumwater Historic District, Old Olympia Brewery

Florence K. Lentz Office of Archaeology and Historic Preservation October, 1977



Tumwater Historic District, Brewhouse, old Olympia Brewing Complex
Thurston Tumwater, Washington DEC 30 1977
North elevation

Florence K. Lentz
Office of Archaeology and Historic Preservation October, 1977



Tumwater Historic District, Schmidt House
Thurston County
Tumwater, Washington South elevation DEC 3 0 1977 Florence K. Lentz Office of Archaeology and Historic Preservation October, 1977

MAY 2 2 1978



Tumwater Historic District, Schmidt House Thunston County
Tumwater, Washington DEC 30 1977 East elevation

Florence K. Lentz Office of Archaeology and Historic Preservation October, 1977 - MAY 2 2 1978



Tumwater Historic District

DEC 30 1977

Thurston County Tumwater, Washington View south from Interstate 5 at north end of

District. Note siltation islands at mouth of Deschutes. Roughly left to right: old Brewery, Schmidt House, Lower Falls, archaeological site.

Florence K. Lentz

Simmons Road.

Office of Archaeology and Historic Preservation October, 1977 MAY 2 2 1978



69

Lower Custer Way Crossing

BUILTEY

US LEE MAYOR

Lower Custer Way Crossing

nameplate



Lower Custer Way Crossing side elevation, looking north