
NPS Form 10-900 United States Department of the Interior National Park Service



NATIONAL REGISTER OF HISTORIC PLACES REGISTRATION FORM

This form is for use in nominating or requesting determinations of eligibility for individual properties or districts. See instructions in "Guidelines for Completing National Register Forms" (National Register Bulletin 16). Complete each item by marking "x" in the appropriate box or by entering the requested information. If an item does not apply to the property being documented, enter "N/A" for "not applicable." For functions, styles, materials, and areas of significance, enter only the categories and subcategories listed in the instructions. For additional space use continuation sheets (Form 10-900a). Type all entries.

1. Name of Property		
historic name H.B. Davis Buildin other names/site number	g/Hotel Roxy	
2. Location		
street & number 764-772 Marietta Street city, town Atlanta county Fulton code GA state Georgia code GA zip code 3	21) vicinity of
(n/a) not for publication		
3. Classification		
Ownership of Property:	Category of Property:	
(x) private() public-local() public-state() public-federal	(x) building(s)() district() site() structure() object	
Number of Resources within Property:	Contributing Noncontributing	
buildings sites structures objects total	1 0 0 0 0 0 0 0 1 0	

Contributing resources previously listed in the National Register: n/a

Name of previous listing: n/a

Name of related multiple property listing: n/a

that this nomination meets the documentation st	andards for registering properties in the National Register of rofessional requirements set forth in 36 CFR Part 60. In my or criteria. () See continuation sheet.
Manual Glurando	9 06 97 Date
Mark R. Edwards State Historic Preservation Officer	Date (
In my opinion, the property () meets () does not meet the National I	Register criteria. () See continuation sheet.
Signature of commenting or other official	Date
State or Federal agency or bureau	
5. National Park Service Certification	
I, hereby, certify that this property is:	@1 NR 11
(v) entered in the National Register	Colson /f Deall 9/11/97
() determined eligible for the National Register	
() determined not eligible for the National Regist	er
() removed from the National Register	
() other, explain:	
() see continuation sheet	Keeper of the National Register Date

2

4. State/Federal Agency Certification

H.B. Davis Building/Hotel Roxy Atlanta, Fulton County, Georgia

6. Function or Use

Historic Functions:

COMMERCE/specialty store DOMESTIC/hotel

Current Functions:

DOMESTIC/multiple dwelling

7. Description

Architectural Classification:

OTHER/Stripped Classical

Materials:

foundation brick

walls

brick

roof

asphalt

other

n/a

Description of present and historic physical appearance:

The three-story H.B. Davis Building/Hotel Roxy is the dominant building in this neighborhood of predominantly one- and two-story buildings. It replaced several existing buildings of mixed residential and commercial use. The H.B. Davis Building was built in 1921 at #s 764-772 Marietta Street. This property consisted of 1/2 of lot #3 and all of lots #4 and #5 of the McMillan Subdivision, which was platted in 1869. These were the first lots subdivided by William McMillan, therefore, they must have been seen as choice properties in this area. The building was adapted to function as loft apartments in 1995.

This three-story rectangular building, with a partial basement, was constructed of brick with steel trusses and iron posts. The two upper floors are set back in the rear (south) elevation. The restrained and unified Marietta Street elevation has yellow brick facing with a strong vertical thrust. This is accomplished by the use of decorative brick molding, creating the illusion of pilasters. These are topped with a frieze featuring rectangular horizontal paneling, cast stone diamonds, and a continuous cast stone cornice. The name H.B. Davis and the year 1921 appear in the center of the frieze on a cast stone panel. The yellow brickwork and the traditional three-part composition of

United States Department of the Interior National Park Service

National Register of Historic Places Continuation Sheet

Section 7--Description

base, shaft and capital on the front facade were very representative for its time, but not for its location. One would expect to find this kind of building in a more affluent area.

The ground floor was designed for a multiple-store arrangement. The seven stores had recessed cant entrances, display windows on either side, and large transoms above. The pavement changes from hexagon shaped pavers (a few are still present) to red unglazed quarry tile in the entries. The quarry tile can still be seen in several of the entries. Two of the seven stores still retain the original, or nearly original, configuration. In the remaining five, the recessed doors have been bricked-in and converted into display windows. However, evidence of the original configuration can be read in the bricks and floor treatments. The placement of the 20 windows and seven storefronts is symmetrical and reflects the design grid of the building. The large windows on this (north) side unfortunately are not original, but the size of the openings remain intact.

The rest of the building was constructed of red brick laid in a common bond with six stretcher courses interrupted by one dark header course. The east elevation has no windows as a one-story 5 & 10 Cent Store (Kays) is attached on that side. This elevation also has a painted sign on the brick, which has been retained. The west elevation features nine multi-light, steel, casement windows which are original. Two of these windows are very large and form a prominent feature of this elevation. The projecting first floor of the rear elevation has the windows and doors which provided entrances and some light to the stores. Many of the doors and windows have been retained when the interior space was adapted to apartments.

The ground floor housed seven stores, two of which were 30' and five only 15' wide. All were long, and narrow with natural light provided through the large display windows and transoms. The second floor was originally designed as office space and was adapted for hotel use in 1939. The second floor is accessible via two staircases. One straight closed staircase with a landing entered the building directly from Marietta Street. This led into a large, open, well-lit lobby area which was the main entrance to the second-floor office space. Another straight flight staircase, located in the center, leads from the rear of the building to a generously proportioned hallway running the full length of the building. Large transoms and a 36-light window at the west end of the hallway provided natural light and cross-ventilation for this area. The hallway could be closed off at the two-thirds point in case of fire by original sliding steel Allith fire doors with pockets. The fire doors remain but have been relocated within the building. From this central hall, one entered on either side into well-proportioned rooms with large windows. The third floor is also accessible through the same two

NPS Form 10-900-a

United States Department of the Interior National Park Service

National Register of Historic Places Continuation Sheet

Section 7--Description

staircases. The third floor has the same general layout as the second with the fire doors enabling the hall to be closed off. The staircases, interior doors, hallway, and windows have been retained.

The hotel adaptation was done as inexpensively as possible. The large open space of the third floor was subdivided into small hotel rooms. Privacy seemed not to be a major concern. One large single window served both smaller rooms with the dividing wall stopping approximately eight inches from the window. There were common bathrooms on the second floor, one for ladies and one for gentlemen. The third floor, which provided a home away from home for single men working in Atlanta for extended periods, only had one bathroom for men.

In 1995, the building was turned into loft apartments with retail stores through a certified rehabilitation project. Currently, the main floor consists of three stores and six apartments. The second and third floors each have six apartments. An enclosed patio for the BW-3 Grill and Pub, a tenant of one of the ground-floor stores, was added to the west side of the building. It is constructed with colored split face 8" concrete block and the windows are similar to those used along the ground level of the H.B. Davis Building/Hotel Roxy.

8. Stater	ment of Signi	ficance	
Certifying properties	~	considered t	the significance of this property in relation to other
() natio	nally ()	statewide	(x) locally
Applicab	le National R	legister Crite	ria:
(x) A	() B	(x) C	() D
Criteria (Consideration	ns (Exception	s): (x) N/A
() A ()	B () C ()	D ()E ()	F ()G
Areas of	Significance	(enter catego	ories from instructions):
ARCHITE COMMER			
Period of	f Significance	e :	
1921-194	7		
Significa	nt Dates:		
1921 1939		ion of the H.B. cy opened in th	. Davis building. ne building.
Significa	nt Person(s):		
n/a			
Cultural A	Affiliation:		
n/a			
Architect	(s)/Builder(s)):	•
unknown			

NPS Form 10-900-a

United States Department of the Interior National Park Service

National Register of Historic Places

Continuation Sheet

Section 8--Statement of Significance

Narrative statement of significance (areas of significance)

The H.B. Davis/Hotel Roxy is situated on a large city block fronting Marietta Street in northwest Atlanta, Fulton County, Georgia. The H.B. Davis/Hotel Roxy is significant in the areas of architecture and commerce. The building is significant in the area of <u>architecture</u> as an excellent example of a intact early 20th-century commercial building constructed in a predominately commercial section of the city of Atlanta. The H.B. Davis/Hotel Roxy building was built in 1921 as a three-story brick building with Stripped Classical features. The character-defining features include a simple masonry rectangular facade, wide frieze with decorative design in the cornice, and brick pilasters creating seven bays. At the time of its construction, the buildings along Marietta Street were one- or two-story buildings. The three-story yellow brick facade of the H.B. Davis/Hotel Roxy building stood as the dominant building along a developing commercial street, Marietta Street. The 145-foot front (north) facade along Marietta Street gave the building a presence which was unrivaled in the 1920s, and even today remains an imposing building within the streetscape.

The building is significant in the area of <u>commerce</u> for its function as a commercial store and hotel. When Davis built the building in 1921, the block of Marietta Between Means Street (originally Ponders Street) and Bankhead Highway (originally Bellwood Street) was an up-and-coming commercial street. Marietta Street was transitioning from residential to commercial due to the extension of the electric streetcar line down Marietta Street and the construction of the Empire Cotton Mill. The stores in the H.B. Davis building served those living in the nearby blue-collar neighbohood. The Depression forced the closure of some of the stores and the building was sold to a relative of Davis. The second and third floors were remodeled and the building reopened as the Hotel Roxy in 1939. Stores remained on the main floor, the second floor served as a regular hotel, and the third floor was reserved for long-term renters, such as railroad workers.

National Register Criteria

The H.B. Davis Building/Hotel Roxy is eligible under Criterion A for its association with the commercial development of Marietta Street in Atlanta during the early and mid-20th century, and eligible under Criterion C as an excellent example of a three-story brick commercial building with Stripped Classical features.

NPS Form 10-900-a

United States Department of the Interior National Park Service

National Register of Historic Places Continuation Sheet

Section 8--Statement of Significance

Criteria Considerations (if applicable)

n/a

Period of significance (justification)

The period of significance for the H.B. Davis Building/Hotel Roxy begins in 1921 with the construction of the building and ends in 1947, the end of the historic period.

Contributing/Noncontributing Resources (explanation, if necessary)

The H.B. Davis Building/Hotel Roxy is the only contributing resource located within the National Register boundary. There are no noncontributing resources.

Developmental history/historic context (if appropriate)

The land where the H.B. Davis Building/Hotel Roxy stands formed part of the McMillan subdivision which was platted in 1869 by W.B. Bass. The lots along the south side of Marietta Street were numbered 1-6 beginning with the corner of Marietta and Ponders Alley, an indication this was considered the prime property of the subdivision. The H.B. Davis Building/Hotel Roxy occupies the western half of lot #3 and all of lots #4 and #5. According to deed records, McMillan sold 764 Marietta in 1872, 766-68 Marietta in 1875 and 770-72 Marietta in 1871. The original lots had a 60-foot frontage on Marietta Street. They were soon divided into 30-foot lots, and were sold and resold in various combinations. By the time Davis bought them, 764 Marietta comprised the west half of lot #3, 766 Marietta comprised the east half of lot #4, and 768-72 Marietta comprised the west half of lot #4 and all of lot #5. The lots changed hands many times during those 50 years, and only a few of the land owners lived and worked on their properties. The Stegall family owned 764-66 Marietta from 1901 to 1911, and appears to have resided for part of the time in the dwelling on that property. During the same period, John N. Patrick and his wife Emma owned and operated a millinery establishment at 768-72 Marietta.

The 1892 Sanborn Map depicts an area of some residential development, with stores already located on most of the corners, foreshadowing the development of the street as a commercial area. The

United States Department of the Interior National Park Service

National Register of Historic Places Continuation Sheet

Section 8--Statement of Significance

1899 Sanborn Map shows no changes to the property at 764-72 Marietta; however the two story store shown at 782-84 Marietta has already been the residence/store of the Davis family for four years. The Atlanta City Directory for 1895 shows Thomas C. Davis residing at 782½ Marietta (the second floor) and the H.B. Davis dry goods store at 784 Marietta. By 1911, another residence has appeared at 786 Marietta, but the street is clearly becoming commercial in nature.

The H.B. Davis Building/Hotel Roxy was constructed in 1921 by Davis as evidenced by the date stone and building permit. The stores on the first floor rented well. Davis, a meticulous record-kepper, and his wife, Mary Ethel, carefully preserved family records and other important documents. Davis' 1922 records show his first tenants as E.R. Bates & Co., a grocery store; L.W. Rogers, a grocery store; and King Hardware. By the end of 1922, all but one of the stores were rented. In addition to the first floor stores, Davis had provided office space on the second story, with the intention of leasing it to doctors and dentists. The third floor would be finished if the rental bussiness justified the completion. However, that never happened, at least not during H.B. Davis' lifetime. That section of Marietta Street developed primarily as a shopping rather than a business area, and Horace Davis was never able to keep his second floor rooms rented for more than a year or two at a time.

The 1924 Sanborn Map shows the south side of Marietta Street had become a commercial area with dwellings replaced by one- and two-story stores. The west end of the block developed more rapidly than the east end and was dominated by the two H.B. Davis enterprises; the dry goods store at 782-84 Marietta and the H.B. Davis Building at 764-72 Marietta. By 1932, all the stores along this block of Marietta were two story, and the area was fully developed as a commercial street serving the nearby residential/industrial area.

The Depression hurt the businesses located in the building. National Furniture Company, a long-time tenant, went bankrupt in 1932, and Davis' next lease brought in only \$81.00 a month. The drug store in #770 also went bankrupt, and Davis was forced to reduce the rent received from King Hardware. In addition, there was a fire at #766b, the 5 & 10 cent store. During this time, Davis' health declined and on February 14, 1934 he died. Davis left half interest in his businesses to wife and a quarter interest to each of his sons, Ralph and Winfred. Ralph and his mother continued to operate both the building for a short time. They sold the store to a relative, Claude N. Davis, probably to finance the conversion of the H.B. Davis Building to the Hotel Roxy.

United States Department of the Interior National Park Service

National Register of Historic Places Continuation Sheet

Section 8--Statement of Significance

The Hotel Roxy took form in 1939, when Ralph Davis decided to make the unproductive spaces on the second and third floors of the H.B. Davis Building earn some needed income. He converted the offices of the second floor into hotel rooms, adding partitions and two bathrooms, one for ladies and one for gentlemen. The third floor, which had never been used, was also converted into rooms. The third floor was reserved for long-term renters such as railroad men, who were working temporarily in Atlanta without their families. With the influx of construction and other war workers during World War II, the Hotel Roxy was a busy place. The second floor was run as a regular hotel, for overnight and transient guests. The Hotel Roxy operated until 1954, when the building was purchased from the Davis family by brothers Julius and Harry Goldstein who operated the Sims 5c & 10c Store on the other side of Marietta.

The area began to decline during 1950s. The last electric streetcars ran in 1949, and a combination of the expansion of Georgia Tech, highway construction and urban renewal resulted in the demise of the residential neighborhoods the area depended on for most of its commercial traffic. The closing of the Empire Cotton Mill and the burgeoning suburban shopping centers of the 1950s and 1960s were the final blows. The Sanborn Fire Map of 1932 updated to 1965 serves as a record. While some of the large stores, including the H.B. Davis Building/ Hotel Roxy are still there, parking lots have already taken the place of several buildings, and other gaps have appeared in the once-solid facade of stores. The conversion of the Hotel Roxy into efficiency apartments with retail and restaurant spaces on the first floor and opening of the Engineer Bookstore on the corner of Marietta and Means are efforts to turn this area around again.

9. Major Bibliographic References

Ray, Bamby Z. "H.B. Davis Building/Hotel Roxy," <u>Historic Preservation Certification Application Form</u>, March 31, 1994. On file at the Historic Preservation Division of the Georgia Department of Natural Resources, Atlanta, Georgia, with supplemental information.

Previous documentation on file (NPS): () N/A				
() preliminary determination of individual listing (36 CFR 67) has been requested (x) preliminary determination of individual listing (36 CFR 67) has been issued date issued: May 24, 1994				
() previously listed in the National Register				
() previously determined eligible by the National Register				
() designated a National Historic Landmark				
() recorded by Historic American Buildings Survey #				
() recorded by Historic American Engineering Record #				
Primary location of additional data:				
(x) State historic preservation office				
() Other State Agency				
() Federal agency				
() Local government				
() University				
() Other, Specify Repository:				

Georgia Historic Resources Survey Number (if assigned): n/a

H.B. Davis Building/Hotel Roxy Atlanta, Fulton County, Georgia

10. Geographical Data

Acreage of Property

Approximately 0.5 acres.

UTM References

A) Zone 16

Easting 740370

Northing 3740100

Verbal Boundary Description

The National Register boundary of the H.B. Davis Building/Hotel Roxy property is indicated on the attached National Register Map with a heavy black line drawn to scale.

Boundary Justification

The National Register boundary for the H.B. Davis Building/Hotel Roxy encompasses the building and remaining historic acreage. It does not include the adjacent modern parking lot associated with the building.

11. Form Prepared By

State Historic Preservation Office

name/title Amy Pallante/National Register Specialist organization Historic Preservation Division, Georgia Department of Natural Resources street & number 500 The Healey Building, 57 Forsyth Street city or town Atlanta state Georgia zip code 30303 telephone (404) 656-2840 date July 1997

Consulting Services/Technical Assistance (if applicable) () not applicable

name/title Bamby Z. Ray/Consultant organization Ray & Associates street and number 328 7th Street N.E. city or town Atlanta state Georgia zip code 30308 telephone (404) 607-7703

- (x) consultant
- () regional development center preservation planner
- () other:

OMB Approved No. 1024-0018

NPS Form 10-900-a

United States Department of the Interior National Park Service

National Register of Historic Places Continuation Sheet

Photographs

(HPD form version 02-24-97)

Name of Property:

H.B. Davis Building/Hotel Roxy

City or Vicinity:

Atlanta

County: State:

Fulton Georgia

Photographer:

James R. Lockhart

Negative Filed:

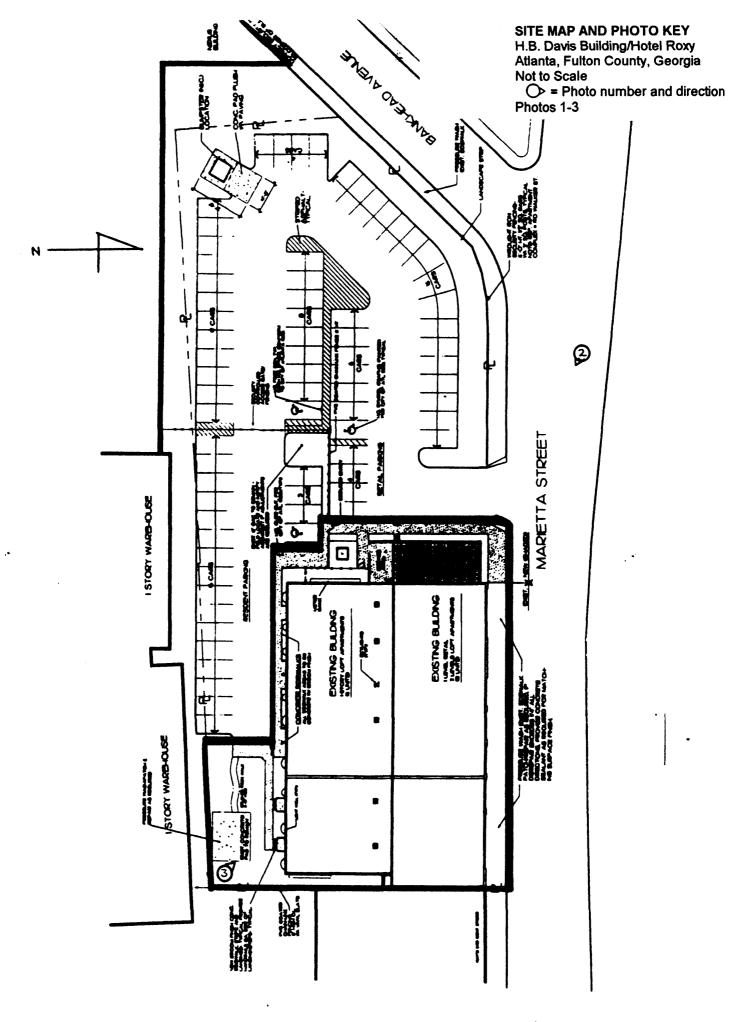
Georgia Department of Natural Resources

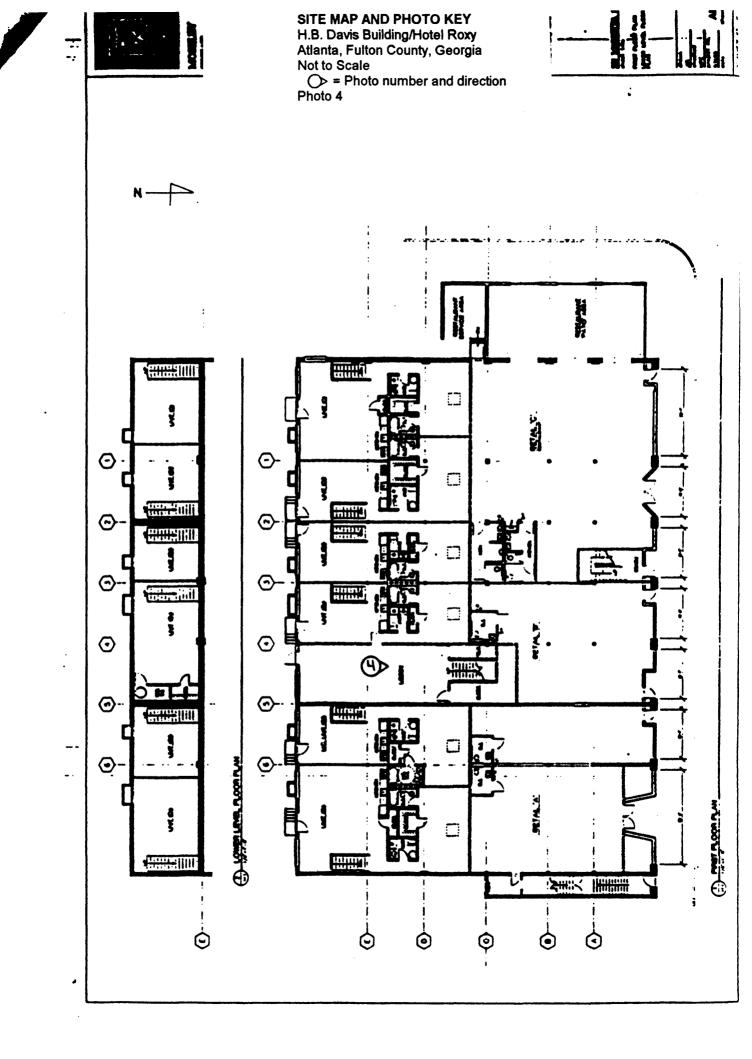
Date Photographed:

August 1996

Description of Photograph(s):

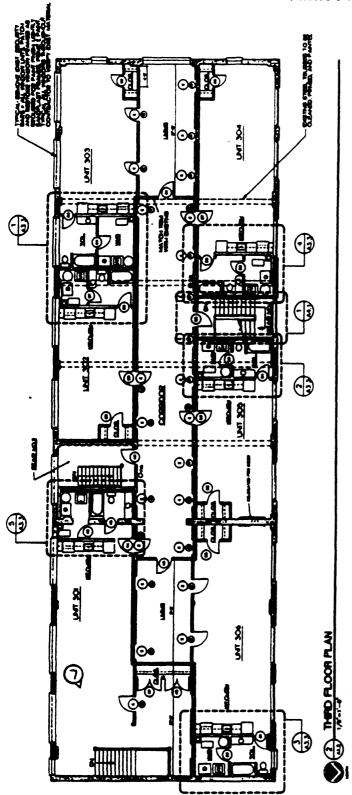
1 of 7	View of east facade of the building; photographer facing west.
2 of 7	View of west facade of the building; photographer facing east.
3 of 7	View of rear facade of the building; photographer facing north.
4 of 7	View of the main lobby on first floor; photographer facing north.
5 of 7	View of interior hallway with remaining bracing and original doors.
6 of 7	View of remaining fire door, historic windows, and historic doors.
7 of 7	View of interior hallway with historic door and original staircase.

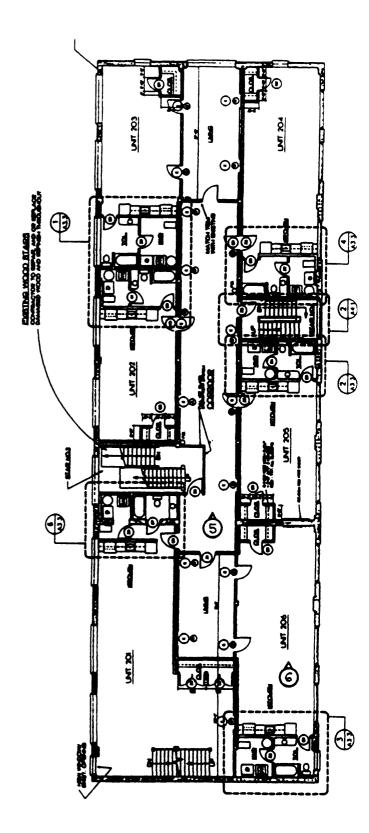




SITE MAP AND PHOTO KEY H.B. Davis Building/Hotel Roxy Atlanta, Fulton County, Georgia Not to Scale

> = Photo number and direction Photos 5-7

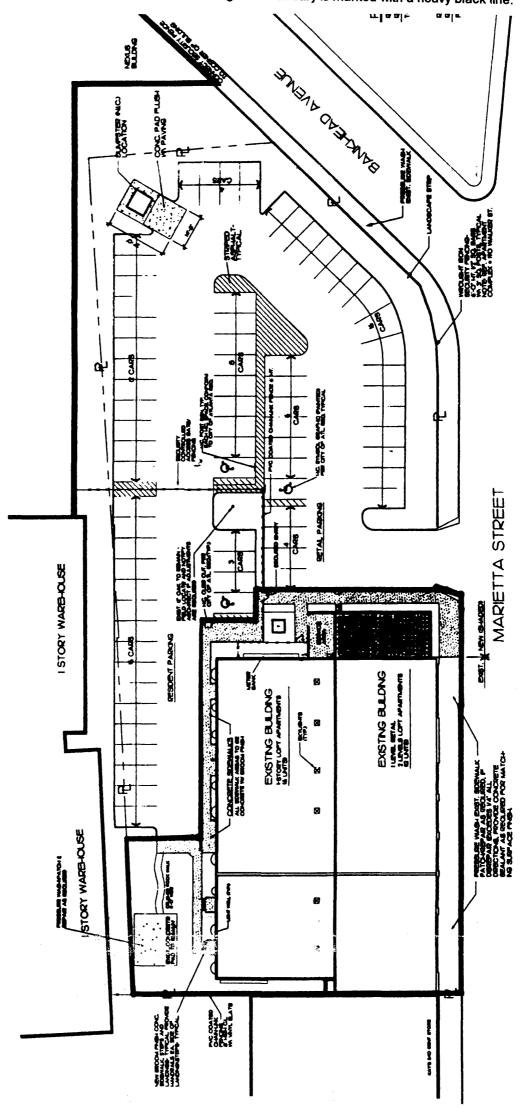







NATIONAL REGISTER MAP H.B. Davis Building/Hotel Roxy Atlanta, Fulton County, Georgia Scale 1"=20'

National Register boundary is marked with a heavy black line.





SITE PLAN