# National Register of Historic Places Registration Form

	RECE	IVE	2280		
	. LIN	MARKATY,	2	1007	
i NAT.	REGULA	()) ())	A.K	SERVICE	ALES 1

This form is for use in nominating or requesting determinations for individual properties and district. And Statistic in How to Complete the National Register of Historic Places Registration Form (National Register Bulletin 16A). Complete each item by marking "x" in the appropriate box or by entering the information requested. If any item does not apply to the property being documented, enter "N/A" for "not applicable." For functions, architectural classification, materials, and areas of significance, enter only categories and subcategories from the instructions. Place additional entries and narrative items on continuation sheets (NPS Form 10-900a). Use a typewriter, word processor, or computer, to complete all items.

#### 1. Name of Property

historic name Baton Rouge National Cemetery

other names/site number

			· · · · · · · · · · · · · · · · · · ·						
2. Locatio	<u>n</u>								
street & numb	er	220 North 19th	Street				🗆	not f	or publication N/A
city or town	Bat	on Rouge							vicinity N/A
state Louisi	ana		code	LA	county	E. Baton Rouge Parish	code	033	zip code 70806

#### 3. State/Federal Agency Certification

	s the designated authority under the National Historic Preservation Act of 1986, as amended, I hereby certify that this Information request for determination of eligibility meets the documentation standards for registering properties in the National Register of listoric Places and meets the procedural and professional requirements set forth in 36 CFR Part 60. In my opinion, the property
0	Meets D does not meet the National Register Criteria. I recommend that this property be considered significant
2	B nationally b statewide blocally (See continuation sheet for additional comments.)
1	Department of Veterans Affairs
s	tate of Federal agency and bureau
Ľ	
	n my opinion, the property 🗵 meets 🔲 does not meet the National Register criteria. ( 🔲 See continuation sheet for additional omments n
	May 6, 1997
1	ignature of commenting or other official/Title Date
	Jonathan Fricker, Deputy SHPO, Dept. of Culture, Recreation and Tourism
(	tate or Federal agency and bureau
Ľ	
A	Mational Park Service Certification
4.	by certify that this property is: Date of Action
M	entered in the National Register
	See continuation sheet. CALGALA Seall - 7/9/97
п	determined eligible for the
L	National Register
	See continuation sheet.
	determined not eligible for the National Register
	removed from the National Register
	other, (explain:)

Name of Property

5. Classi	fication						
Ownership of Property (Check as many boxes as apply)		Category (Check on	Category of Property (Check only one box)		Number of Resources within Property (Do not include previously listed resources in the co		ount.)
	private		building(s)	1	Contributing	Noncontributing	
	public-local		district		2	0	buildings
	public-State	×	site		1	0	sites
X	public-Federal		structure		5	0	structures
			object		4	0	objects
					12	0	Total
Name of rel (Enter "N/A" if p	ated multiple prop property is not part of a	perty listin	<b>g</b> erty listing.)		ber of contribute National Register	ting resources previo ster	usly listed
Civil War Era	National Cemeteries	5			N/A		
6. Functio	on or Use						
Funerary: Ce	es from instructions) metery			(Enter	ent Functions categories from ins ary: Cemetery	tructions)	
7. Descrip	al Classification			Mater	vialo		
	es from instructions)				categories from ins	tructions)	
Colonial Revi				found	- <b>O</b>		
				walls	Brick		
<u></u>				in and			
		<u>, , , , , , , , , , , , , , , , , , , </u>		roof	Asphalt		··
				other	Iron		

#### **Narrative Description**

(Describe the historic and current condition of the property on one or more continuation sheets.)

<u>8.</u>	tatement of Significance	
Applic	able National Register Criteria	Areas of Significance
	" in one or more boxes for the criteria qualifying the property	(Enter categories from instructions)
	nal Register listing.) Property is associated with events that have made	
XA	Property is associated with events that have made a significant contribution to the broad patterns of	Military
		171111001 y
	our history.	
- <b>D</b>	Property is associated with the lives of persons	
	Property is associated with the lives of persons	
	significant in our past.	
<b>– – – –</b>	Property embodies the distinctive characteristics	
	• •	<u></u>
	of a type, period, or method of construction or represents the work of a master, or possesses	
	high artistic values, or represents a significant and	
	distinguishable entity whose components lack	Period of Significance
	individual distinction.	Torrow of organization
		1867-1932
DD	Property has yielded, or is likely to yield,	
	information important in prehistory or history.	
	a Considerations	Significant Dates
(Mark "x	" in all boxes that apply.)	
		1867
Proper	ty is:	
<b>A</b>	owned by a religious institution or used for religious	
	purposes.	
		Significant Person
🗆 B	removed from its original location.	(Complete if Criterion B is marked above)
		N/A
🗆 C	a birthplace or grave.	
		Cultural Affiliation
x D	a cemetery.	NT/4
		<u>N/A</u>
	a reconstructed building, object or structure.	
	a construction of the second	
🖸 F	a commemorative property.	
<b>- -</b>	less then 50 years of any analytic of starting	Anakita at/Duildan
	less than 50 years of age or achieved significance	Architect/Builder
	within the past 50 years.	<u>N/A</u>
	ive Statement of Significance	
(Explain	the significance of the property on one or more continuation sheets.)	
9. M	ajor Bibliographical References	
	graphy	***************************************
	books, articles, and other sources used in preparing this form on one or	more continuation sheets.)
Previo	us documentation on file (NPS):	Primary location of additional data:
	preliminary determination of individual listing (36	State Historic Preservation Office
	CFR 67) has been requested	Other State agency
C		E Federal agency
X	previously determined eligible by the National Register	Local government
		University
		☐ Other
	· · · ·	Name of repository
	#	Department of Veterans Affairs
C	<pre>recorded by Historic American Engineering Record #</pre>	

10.	Geog	raphi	ical	Data

Acreage of Property 7.7	
<b>UTM References</b> (Place additional UTM references on a continuation sheet)	
1     1.5     675950     3369800       Zone     Easting     Northing       2	3     Zone  Easting    4     See continuation sheet.
Verbal Boundary Description (Describe the boundaries of the property on a continuation sheet.)	
<b>Boundary Justification</b> (Explain why the boundaries were selected on a continuation sheet.)	
11. Form Prepared By	
name/title Therese T. Sammartino, Staff Assistant, National Co	emetery System
organization Department of Veterans Affairs	date June 2, 1997
street & number 810 Vermont Avenue, N.W.	telephone (202) 565-4895
city or town Washington, D.C.	state zip code _20420
Additional Documentation	
Submit the following items with the completed form:	
Continuation Shoots	

#### **Continuation Sheets**

#### Maps

A USGS map (7.5 or 15 minute series) indicating the property's location.

A sketch map for historic districts and properties having large acreage or numerous resources.

#### Photographs

Representative black and white photographs of the property.

#### **Additional items**

(Check with the SHPO or FPO for any additional items)

Property Owner							
(Complete this item at the request of the SHPO or FPO.)							
name Department of Veterans Affairs							
street & number 810 Vermont Avenue, N.W.	telephone						
city or town Washington, D.C.	statezip code20420						

**Paperwork Reduction Act Statement:** This information is being collected for applications to the National Register of Historic Places to nominate properties for listing or determine eligibility for listing, to list properties, and to amend existing listings. Response to this request is required to obtain a benefit in accordance with the National Historic Preservation Act, as amended (16 U.S.C. 470 et seq.).

Estimated Burden Statement: Public reporting burden for this form is estimated to average 18.1 hours per response including the time for reviewing instructions, gathering and maintaining data, and completing and reviewing the form. Direct comments regarding this burden estimate or any aspect of this form to the Chief, Administrative Services Division, National Park Service, P.0. Box 37127, Washington, DC 20013-7127; and the Office of Management and Budget, Paperwork Reductions Project (1024-0018), Washington, DC 20503.

## National Register of Historic Places Continuation Sheet

Section number 7 Page 1

#### **DESCRIPTION (Continued)**

#### MATERIALS

Walls: Stucco Other: Bronze, marble, granite

#### NARRATIVE DESCRIPTION

The Baton Rouge National Cemetery is located at 220 North 19th Street, Baton Rouge, Louisiana, in East Baton Rouge Parish, about 1 1/4 miles from the grounds of the state capitol. It is adjacent to the city cemetery. The grounds are rectangular in shape and were originally enclosed by a wooden picket fence, which was replaced with a brick wall constructed in 1878. The entire wall was surfaced with stucco in 1936. The main entrance is located on 19th Street at the center of the west side and is protected by a double iron gate with a pedestrian gate on each side. These gates were constructed in 1933. There are two additional gates, one on Convention Street near the utility building, and a service gate on the east side along 22nd Street, which was constructed in 1952. The lodge is located near the main entrance, and the utility building is situated just south of the lodge. As you enter the cemetery, the flagpole is located across the avenue from the lodge. It is situated on a mound with a six-inch concrete coping laid in octagon shape. Near the center of the cemetery is a rostrum.

The cemetery was established in 1867. Henry W. Taylor, a discharged 1st Sergeant of Company B, Forty-fifth Regiment of Infantry, was the first superintendent. His appointment was dated June 1, 1868. Graves were originally marked by wooden headboards that were later replaced with upright marble headstones. As of January 31, 1997, there were 5,046 sites used for the interment of 5,362 casketed remains and 25 sites used for the interment of 31 cremated remains. The cemetery closed in 1960, except for interments in occupied and reserved graves. As of January 31, 1997, there were 24 gravesites available (22 reserved) for the interment of casketed remains and 262 sites available for the interment of cremated remains.

The original superintendent's lodge was a wooden cottage containing three rooms with a piazza all around and shutters on all windows. This structure was later replaced with a 1 1/2-story brick lodge. The present lodge, constructed in 1931, is a one-story, seven-room stucco structure, with a sun porch and basement. The roof is asphalt shingles and replaced the original slate roof. The enclosed porch was renovated in 1962. A wall of the same material as the cemetery perimeter wall surrounds the lodge.

OMB No. 10024-0018

**Civil War Era National Cemeteries** 

# National Register of Historic Places Continuation Sheet

Section number 7 Page 2

#### NARRATIVE DESCRIPTION (Continued)

The brick utility building, containing public restrooms, was constructed in 1932. The original roof was made of asbestos shingles and was replaced circa 1992 with an asphalt shingle roof.

The octagon-shaped rostrum is constructed of iron frame with the lower section made of brick with a stucco surface. The posts and supporting steps are made of cast iron, with black steel railings. The galvanized iron roof has been removed.

A brick public rest room building with an asbestos shingle roof, constructed in 1932, was removed in 1952.

There is one commemorative monument in the Baton Rouge National Cemetery:

**Massachusetts Monument** - A large granite monument erected in 1909 by the Commonwealth of Massachusetts. In 1908, the legislature authorized the monument in memory of the officers of the 31st and 41st Infantry and the men from Massachusetts who lost their lives in the Department of the Gulf during the Civil War. It was constructed by J. N. White and Sons of first-class Quincy monumental granite at a cost of \$5,000. The eagle, Massachusetts seal, etc., are made of bronze. The monument is inscribed as follows:

MASSACHUSETTS IN MEMORY OF THE OFFICERS AND MEN OF THE FEDERAL ARMY AND NAVY FROM MASSACHUSETTS WHO LOST THEIR LIVES IN THE DEPARTMENT OF THE GULF DURING THE CIVIL WAR 1861 - 1865 ORGANIZATIONS THAT SERVED IN THE DEPARTMENT

#### **Civil War Era National Cemeteries**

### National Register of Historic Places **Continuation Sheet**

Section number 7&8 Page 3

#### NARRATIVE DESCRIPTION (Continued)

#### **4TH INFANTRY**

**30TH INFANTRY 31ST INFANTRY 38TH INFANTRY 41ST INFANTRY 42ND INFANTRY** 2ND LIGHT BATTERY

**26TH INFANTRY** 

**4TH LIGHT BATTERY 6TH LIGHT BATTERY** 

**12TH LIGHT BATTERY 13TH LIGHT BATTERY** 

**47TH INFANTRY** 

**48TH INFANTRY** 

**49TH INFANTRY** 

**50TH INFANTRY** 

**52ND INFANTRY** 

#### **15TH LIGHT BATTERY**

The numbers shown for contributing resources within the property reflect the following:

Buildings: Lodge, utility building

Sites: Cemetery

Structures: Gates (3), perimeter wall, rostrum

Objects: Flagpole, Massachusetts monument, Bronze plaque affixed to flagpole, plaque in front of cemetery

#### NARRATIVE STATEMENT OF SIGNIFICANCE

The Baton Rouge National Cemetery is significant under Criterion A and is an important component of the multiple property submission of Civil War Era National Cemeteries. It is significant under Criterion A because of its association with the Civil War. The cemetery is also significant beyond the Civil War era, as it includes the remains of veterans associated with every war and branch of service who have served their country throughout its history.

The period of significance ends in 1932, the year of construction of the utility building.

# **Civil War Era National Cemeteries**

**Baton Rouge National Cemetery** East Baton Rouge Parish, Louisiana

53RD INFANTRY **7TH LIGHT BATTERY** 

#### National Register of Historic Places Continuation Sheet

Section number 8 Page 4

#### NARRATIVE STATEMENT OF SIGNIFICANCE (Continued)

In early May 1862, Captain Thomas T. Craven, with seven vessels, was sent to Baton Rouge to take the capital city. On May 7, 1862, Commander James S. Palmer from Craven's detachment, proceeded to Baton Rouge aboard the *Iroquois* and demanded the surrender of the city. Receiving no satisfactory answer, Palmer landed a force on the morning of the ninth and claimed possession of the arsenal and barracks. Captain David G. Farragut also moved up to Baton Rouge.

At Baton Rouge, James B. Kimball, the chief engineer of the Hartford, had dumped his dirty laundry into a small boat manned by four sailors and started for a house near the wharf to find a wash woman. As the party neared the shore, about forty guerrillas rushed down the levee and blasted the boat with buckshot, slightly injuring Kimball and two of the sailors. When Farragut learned of this, he ordered the *Hartford* and *Kennebec* to open fire. Surprisingly, only one woman was killed, three were wounded, and two drowned while trying to escape. The gunboats continued to shell the town as long as they thought they could see any trace of the guerrillas. Later, Farragut assured the citizens, and later the mayor, that unless he were attacked again, he would not fire into the city. The next morning, May 29, General Thomas Williams arrived in Baton Rouge with his troops. Farragut requested that he go ashore and protect the lives and property of the loyal citizens. The guerrillas had threatened to return and destroy Baton Rouge in order to keep the Federal troops from taking over the city. General Williams landed and took possession of the United States barracks and set up his artillery. Feeling that Baton Rouge was relatively safe, Farragut left two gunboats to aid General Williams and departed for New Orleans to obtain supplies. Williams subsequently left a small force to protect Baton Rouge and left for Vicksburg, Mississippi.

On July 16, Williams was urged by General Butler to return down-river as soon as possible to blockade Red River and help protect Baton Rouge. He arrived in Baton Rouge on July 26. Williams was a stickler for petty regulations. In the enervating heat of Baton Rouge, he continued to hold regular drill and frequent full-dress inspections. More and more men sickened and died. Nearly half of the entire garrison at Baton Rouge was on the sick list.

When the Federal fleet took leave of Vicksburg, Major General Earl Van Dorn quickly assumed the offensive and ordered General John G. Breckinridge to lead an expedition to strike at Baton Rouge. He and his men reached the capital in the early morning of August 5. Breckinridge placed his forces on the left and right side of the Greenwell Springs Road in a single line of battle. The Confederate troops waited in line for daylight to begin the attack. The citizens of Baton Rouge had been awakened at dawn by the fire of musketry and the deeper roar of the cannon. As the battle neared, many persons panicked. Men, women, and children ran to escape the horrors of the bursting shells, the flying bullets, and the hand-to-hand fighting in the city.

#### **Civil War Era National Cemeteries**

# National Register of Historic Places Continuation Sheet

Section number 8 Page 5

#### NARRATIVE STATEMENT OF SIGNIFICANCE (Continued)

Some three hundred miles above Baton Rouge, the ram *Arkansas* had completed her repairs and hastily left Vicksburg to reinforce the Confederate force in its attack on Baton Rouge. Delays were caused by several stops for repairs. The troops had done all that could be done until the coming of the *Arkansas*. Just four miles above Baton Rouge, the ram developed new difficulties and was tied up to the bank. Enemy gunboats appeared. The last engine trouble proved worse than expected, and when the enemy gunboats began their cautious approach, the *Arkansas* could not be moved. Several shots were exchanged by the two forces with little or no effect. Lieutenant Henry K. Stevens ordered the crew ashore, set the ship afire, cut the moorings, and set her adrift. When the flames reached the shotted guns, they discharged. The fire finally reached the magazine, and the ship exploded. At four o'clock in the afternoon, Breckenridge learned of the fate of the *Arkansas* and abandoned all plans to resume the attack. Around dark he ordered his troops to withdraw to the Comite River. The following day, they reached the river and went into camp. An outpost was established at Pratt's far, only five miles from Baton Rouge, but the Confederates were in no danger, as the enemy did not leave the city.

The battle had lasted only a short time, but the fighting had been severe. The Union had 383 casualties: 84 killed, 266 wounded, and 33 either captured or missing. Confederate losses were estimated to be 84 killed, 315 wounded, and 57 missing.

For nearly two weeks, the work of building up defenses for Baton Rouge went forward, in anticipation of a second attack from the Confederates. One third of the town was burned or torn down so that the gunboats, located above and below town, would have a clean sweep and be able to converge their fire on the rear and side approaches to the town. Colonel H. E. Paine of the Fourth Wisconsin assumed command on August 6.

General Butler, who had previously decided to hold Baton Rouge, changed his mind. He feared that the next Confederate target would be New Orleans and wanted to concentrate his men there. He ordered Colonel Paine to burn Baton Rouge to the ground. Three days later, he countermanded his orders and advised Paine to leave Baton Rouge as intact as possible. Butler also ordered the release of several hundred convicts from the Penitentiary and ordered them to enlist in the United States army. On August 21, the troops with all their guns, equipment and spoils, moved down to Carrolton, just above New Orleans, and began strengthening the defenses of Camp Parapet in anticipation of a Confederate movement against New Orleans.

Two gunboats, the *Essex* and the *No.* 7, remained before Baton Rouge and threatened to shell the entire town if Confederate forces entered. Citizens who had fled before the battle began to move back into town.

**Civil War Era National Cemeteries** 

## National Register of Historic Places Continuation Sheet

Section number 8 Page 6

#### NARRATIVE STATEMENT OF SIGNIFICANCE (Continued)

Captain David G. Farragut had suggested that Baton Rouge should be reoccupied without delay. About half the expeditionary force, several thousand men, under Brigadier General Cuvier Grover, was ordered to accompany the *Richmond* and four of Farragut's gunboats up to Baton Rouge and to occupy the place. On December 17, 1862, the mission was successfully accomplished.

The town presented a desolate appearance. Many of the houses had been punctured by cannon balls. Work was started to clean up the battle debris and strengthen the fortifications. On the night of December 28, the beautiful Gothic capitol building was set on fire by careless troops occupying the place. All through the night, the Baton Rouge skyline was lighted up by the bright flames. Despite the efforts of the Union commander to extinguish the fire, the next morning the building was a shell with only blackened scorched and windowless walls remaining.

The Battle of Baton Rouge was fought in close proximity to the site on which the Baton Rouge National Cemetery was established. Some troops were stationed directly behind the Magnolia Cemetery, which is adjacent to the national cemetery.

A marker of interest is that of General Philemon Thomas. Thomas directed the capture of Baton Rouge from the Spanish in 1810 and fought in both the Revolutionary War and the War of 1812. At the request of the Mayor of Baton Rouge, his remains were disinterred from an abandoned cemetery and reinterred in the Baton Rouge National Cemetery in 1886. The large flat marker at his grave in Section 3, is inscribed as follows:

TO THE MEMORY OF GEN'L. PHILEMON THOMAS WHO WAS BORN IN ORANGE COUNTY, VA. FEBY. 9TH, 1763 AND DIED IN BATON ROUGE, LA. NOV. 18TH 1847 THIS TABLET ERECTED BY HIS CHILDREN

**Civil War Era National Cemeteries** 

## National Register of Historic Places Continuation Sheet

Section number 8 Page 7

#### NARRATIVE STATEMENT OF SIGNIFICANCE (Continued)

HE WAS A SOLDIER OF '76' AND OF '14', A MEMBER OF THE CONVENTION THAT FRAMED THE CONSTITUTION OF KENTUCKY AND A MEMBER OF HER LEGISLATURE HE REMOVED TO LOUISIANA IN 1806 COMMANDED THE FORCES WHICH CAPTURED THE SPANISH FORT AT BATON ROUGE IN 1810. SERVED MANY YEARS IN THE LEGISLATURE OF LOUISIANA, AND WAS TWICE ELECTED TO THE CONGRESS OF THE U.S. THROUGHOUT HIS CAREER, HE WAS CALLED A PATRIOT AND A GOOD CITIZEN - WE KNOW HIM TO BE A KIND FATHER AND A FIRM CHRISTIAN. "SIC TIBI IN TERRA LEVIS"

There is a total of 20 of these large flat markers in Section 3. Many are cracked and much of the inscription has been worn away by the elements. Some of these markers were placed in other cemeteries as early as 1830 and the remains, along with the large markers, were moved to the Baton Rouge National Cemetery circa 1890. The decedents were both adults as well as children of of officers Removal of a levee by the U. S. Army Engineers necessitated discontinuance of a cemetery known as the Old Post Cemetery of the Arsenal Grounds.

A cast bronze plaque affixed to the flagpole is inscribed as follows:

UNITED STATES NATIONAL MILITARY CEMETERY BATON ROUGE ESTABLISHED 1867. INTERMENTS 2936. KNOWN 2442. UNKNOWN 494.

In many national cemeteries, such a plaque was affixed to a large monument made of an original cast iron seacoast artillery tube, secured by a concrete base. Records indicate that there were two large gun monuments placed in the central avenue of the Baton Rouge National Cemetery. These monuments were subsequently removed, but the plaque was preserved and restored.

#### **Civil War Era National Cemeteries**

## National Register of Historic Places **Continuation Sheet**

Section number 8 8 Page

#### NARRATIVE STATEMENT OF SIGNIFICANCE (Continued)

A plaque in front of the cemetery reads as follows:

CEMETERY Federal soldiers killed in the Battle of Baton Rouge August 5, 1862, were buried on this site which became a National Cemetery in 1867. Among soldiers buried here is General Philemon Thomas remembered for his attack on the Spanish fort at Baton Rouge in 1810, which established the West Florida Republic

When the national cemetery was established in 1867, the original burials were of soldiers who fell on the battlefield near Baton Rouge or died in the hospitals and the remains of Union soldiers removed from Plaquemine, Louisiana, and Camden Arkansas. There are three Confederate soldiers buried in the cemetery.

Three former superintendents of the national cemetery are buried here:

Aden & Emma King - Aden was superintendent from 1920-1924. He died during his service as superintendent, and his wife, Emma, was appointed to the position upon his death. Both are buried in Section 2 (Graves 3145 and 3145A).

Levi S. Porter - Superintendent from 1932-1934. He is buried in Section 7, Grave 5.

In 1878, when the brick wall was being built around the cemetery to replace the picket fence, the Government had let a contract to Michael and Bernard Jodd, thought to be from Boston, Massachusetts. They brought with them a crew of bricklayers and hired local men to carry brick and mortar. About this time, yellow fever was raging in the south and, before the wall was completed, both of the Judds contracted the fever and died in September 1878. They are buried in Section 44, and private headstones mark their graves. The wall was later completed by local men.

#### **Civil War Era National Cemeteries**

**Baton Rouge National Cemetery** East Baton Rouge Parish, Louisiana

NATIONAL

## National Register of Historic Places Continuation Sheet

Section number 8, 9, 10 Page 9

#### NARRATIVE STATEMENT OF SIGNIFICANCE (Continued)

The cemetery contains 7.7 acres. The site was formerly owned by Pierre Baron and Simonna Bareno, from whom the right and title, in fee simple, were purchased by the United States on October 16, 1868, for the sum of \$3,600.00. A small strip of land, ten inches wide, on Dufrocq Street and one of twenty-four inches on Florida Street, were donated to the United States on April 21, 1873, by the City of Baton Rouge.

#### MAJOR BIBLIOGRAPHICAL REFERENCES

National Cemetery System Microfilm Records

Department of Veterans Affairs Historic Preservation Office

Report of Inspector of the National Cemeteries of the United States for 1869

Report of the Inspector of the National Cemeteries for the years 1870 and 1871

Holt Dean W. American Military Cemeteries. North Carolina. McFarland and Company, Inc., 1992.

Winters, John D. The Civil War in Louisiana. Louisiana State University Press, 1963.

# **GEOGRAPHICAL DATA - VERBAL BOUNDARY DESCRIPTION**

The boundaries are indicated on the accompanying base map.

### **GEOGRAPHICAL DATA - BOUNDARY JUSTIFICATION**

The National Cemetery System has used the existing boundaries of the cemetery.

**Civil War Era National Cemeteries** 

# **National Register of Historic Places**

10 Section number РНОТО Page

# BATON ROUGE NATIONAL CEMETERY

East Baton Rouge Parish, Louisiana Armando A. Sammartino, photographer Date of Photographs: November 8, 1996

All negatives are stored with Technical Support Service (401B), National Cemetery System, Department of Veterans Affairs, 810 Vermont Avenue, N.W., Washington, D.C. 20420

VIEW OF: Main entrance gate, view looking east NEG. NO. 7748-1 PHOTO 1 of 23

VIEW OF: Service gate NEG. NO. 7748-7 PHOTO 2 of 23

VIEW OF: Back gate along 22nd Street NEG. NO. 7748-22 PHOTO 3 of 23

VIEW OF: Flagpole, view looking northwest NEG. NO. 7748-17 PHOTO 4 of 23

VIEW OF: Lodge, north elevation NEG. NO. 7748-2 PHOTO 5 of 23

VIEW OF Lodge, east elevation NEG. NO. 7748-3 PHOTO 6 of 23

VIEW OF: Lodge, south elevation NEG. NO. 7748-4 PHOTO 7 of 23

NEG. NO. 7748-5 PHOTO 8 of 23

VIEW OF: Lodge, west elevation NEG. NO. 7748-6 PHOTO 9 of 23

VIEW OF: Utility building, east elevation NEG. NO. 7748-8 PHOTO 10 of 23

VIEW OF: Utility building, north elevation NEG. NO. 7748-9 PHOTO 11 of 23

VIEW OF: Utility building, west elevation NEG. NO. 7748-10 PHOTO 12 of 23

VIEW OF: Utility building, south elevation NEG. NO. 7748-11 PHOTO 13 of 23

VIEW OF: Rostrum NEG. NO. 7748-21 PHOTO 14 of 23

#### OMB No. 10024-0018

**Civil War Era National Cemeteries** 

**Baton Rouge National Cemetery** East Baton Rouge Parish, Louisiana

VIEW OF: Lodge, southwest elevation

**Continuation Sheet** 

## National Register of Historic Places Continuation Sheet

Section number PHOTO Page 11

VIEW OF: Massachusetts monument NEG. NO. 7748-15 PHOTO 15 of 23

VIEW OF: Thomas grave NEG. NO. 7748-13 PHOTO 16 of 23

VIEW OF: Section 3 NEG. NO. 7748-14 PHOTO 17 of 23

VIEW OF: Plaque in front of cemetery NEG. NO. 7748-20 PHOTO 18 of 23

VIEW OF: Plaque at base of flagpole NEG. NO. 7748-18 PHOTO 19 of 23

#### **Civil War Era National Cemeteries**

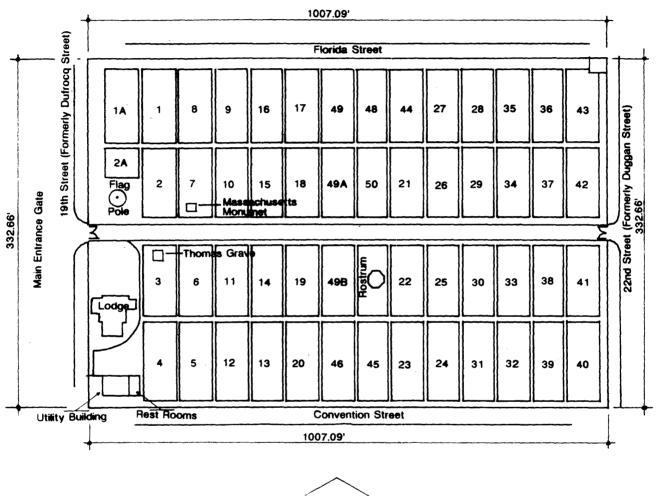
Baton Rouge National Cemetery East Baton Rouge Parish, Louisiana

VIEW OF: Cemetery, view looking northwest NEG. NO. 7748-16 PHOTO 20 of 23

VIEW OF: Cemetery, view looking northwest NEG. NO. 7748-24 PHOTO 21 of 23

VIEW OF: Cemetery, view looking northwest NEG. NO. 7748-24A PHOTO 22 of 23

VIEW OF: Cemetery, view looking southwest NEG. NO. 7748-23 PHOTO 23 of 23

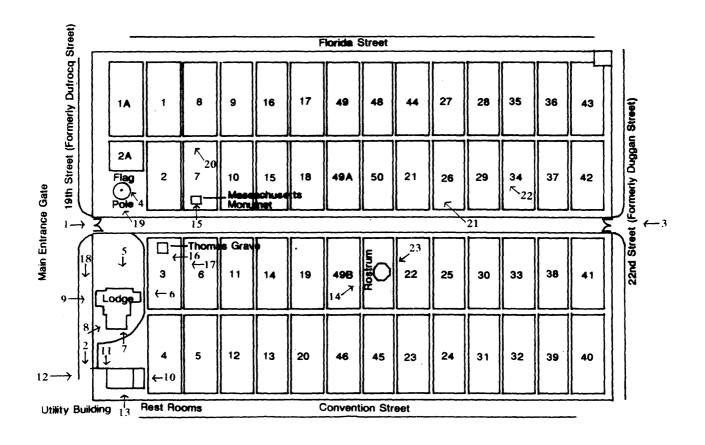


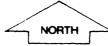
NOT TO SCALE

**?**,

Base Map Baton Rouge National Cemetery East Baton Rouge Parish, Louisiana

•





NOT TO SCALE

Sketch Map Baton Rouge National Cemetery East Baton Rouge Parish, Louisiana

Note: Numbered arrows correspond to the views in the accompanying photographs