National Register of Historic Places Continuation Sheet

Section number _____ Page _____

SUPPLEMENTARY LISTING RECORD

NRIS Reference Number: 93000962

Date Listed: 10/1/93

Sentinel Block Property Name <u>Hardin</u> <u>IA</u> County State

<u>Architectural & Historical Resources of Iowa Falls, Iowa MPS</u> Multiple Name

This property is listed in the National Register of Historic Places in accordance with the attached nomination documentation subject to the following exceptions, exclusions, or amendments, notwithstanding the National Park Service certification included in the nomination documentation.

atuck Andurs Signature of the Keeper

Date of Action

amended Items in Nomination:

Level of Significance: The level of significance for this resource is <u>local</u>.

UTM:

The UTM coordinates were omitted from the nomination form. The correct coordinates were obtained from the attached USGS map.

This information was confirmed with Beth Foster of the Iowa SHPO.

DISTRIBUTION:

National Register property file Nominating Authority (without nomination attachment)

National Register of Historic Places

AUG 2:0 1993

NATIONAL

This form is for use in nominating or requesting determinations for individual properties and districts. See instructions in Hiw to Complete the National Register of Historic Places Registration Form (National Register Bulliptin 16A). Complete each item by marking "x" in the appropriate box or by entering the information requested. If an item does not apply to the property being documented, enter "N/A" for "not applicable." For functions, architectural classification, materials, and areas of significance, enter only categories and subcategories from the instructions. Place additional entries and narrative items on continuation sheets (NPS Form 10-900a). Use a typewriter, word processor, or computer, to complete all items.

1.	Name	of	Property

Registration Form

city or town Iowa F	Vashington Avenue	not for publication vicinity 50126
2. Location 2. Location 2. Location 2. Location 2. Colored a number	Falls	vicinity
street & number 702 Wa city or town Iowa F state Iowa cod	Falls	vicinity
city or town Iowa F state Iowa cod	Falls	vicinity
state Iowa cod		· · · · · · · · · · · · · · · · · · ·
	de <u>IA</u> county <u>Hardin</u>	083 50126
3. State/Federal Agency Certification		
	n	
Image: state in the state	ational Historic Preservation Act, as amended, I here is the documentation standards for registering all and professional requirements set forth in 36 CF all Register criteria. I recommend that this property See continuation sheet for additional comments $S/3/93$ Date of Iowa	ig properties in the National Register of FR Part 60. In my opinion, the property be considered significant s.)
State or Federal agency and bureau		
4. National Park Service Certification I hereby certify that the property is:	Signature of the Keeper	Date of Action A 10/1/93

\Box	determined not eligible for th	16
	National Register.	
	removed from the National	

Register. C

•	-		
	other.	(explain:)	

RECEIVED

Name of the second seco		Hardin County. Iowa		
5. Classification				
Ownership of Property (Check as many boxes as apply)	Category of Property (Check only one box)		esources within Property reviously listed resources in the count.)	
 private public-local public-State public-Federal 	 building(s) district site structure object 		Noncontributing buildings sites structure objects	
Name of related multiple p (Enter "N/A" if property is not part	of a multiple property listing.)	in the Nation	ontributing resources previously liste	
Architectural & Hist	orical Resources of Iowa Fa	Ills, IA 0		
6. Function or Use				
Historic Functions (Enter categories from instructions) COMMERCE/Specia		Current Functio (Enter categories fro COMME)		
7. Description				
Architectural Classification (Enter categories from instructions		Materials (Enter categories fro	om instructions)	
Late 19th/Early 20	Oth Century Revival	foundation	Limestone	
		walls	Brick	
		 roof	Asphalt	
		other	Stone trim	
			Vertical metal siding	

Narrative Description (Describe the historic and current condition of the property on one or more continuation sheets.)

Name of Property

8. Statement of Significance

Applicable National Register Criteria (Mark "x" in one or more boxes for the criteria qualifying the property for National Register listing.)

- A Property is associated with events that have made a significant contribution to the broad patterns of our history.
- B Property is associated with the lives of persons significant in our past.
- C Property embodies the distinctive characteristics of a type, period, or method of construction or represents the work of a master, or possesses high artistic values, or represents a significant and distinguishable entity whose components lack individual distinction.

D Property has yielded, or is likely to yield, information important in prehistory or history.

Criteria Considerations

(Mark "x" in all the boxes that apply.)

Property is:

- □ A owned by a religious institution or used for religious purposes.
- □ B removed from its original location.
- **C** a birthplace or grave.
- D a cemetery.
- E a reconstructed building, object, or structure.
- □ F a commemorative property.
- G less than 50 years of age or achieved significance within the past 50 years.

Hardin County. Iowa

County and State

Areas of Significance (Enter categories from instructions) Architecture Period of Significance 1905 Significant Dates 1905 Significant Person (Complete if Criterion B is marked above) N.A. **Cultural Affiliation** N.A. Architect/Builder Unknown Narrative Statement of Significance Primary location of additional data: State Historic Preservation Office □ Other State agency Federal agency X Local government University □ Other Name of repository:

(Explain the significance of the property on one or more continuation sheets.)

9. Major Bibliographical References

Bibilography

(Cite the books, articles, and other sources used in preparing this form on one or more continuation sheets.)

Previous documentation on file (NPS):

- preliminary determination of individual listing (36) CFR 67) has been requested
- previously listed in the National Register
- previously determined eligible by the National Register
- designated a National Historic Landmark
- recorded by Historic American Buildings Survey
- I recorded by Historic American Engineering Record # _____

Sentinel Block

Name of Property

10. Geographical Data

Acreage of Property ___

Less than one acre.

UTM References

(Place additional UTM references on a continuation sheet.)

115	47,820,0	14,710,713,2,01
Zone	Easting	Northing
2		

Verbal Boundary Description

(Describe the boundaries of the property on a continuation sheet.)

Boundary Justification

(Explain why the boundaries were selected on a continuation sheet.)

name/title	Molly Myers Naumann, Consulta	nt, & Brian Schultes	(515) 682-2743
organization	Iowa Falls Historic Preservation	Commission date	May 1993
street & number _	City Hall, 321 Stevens		(515) 648-2527
city or town	Iowa Falls	state	zip code

Submit the following items with the completed form:

Continuation Sheets

Maps

A USGS map (7.5 or 15 minute series) indicating the property's location.

A Sketch map for historic districts and properties having large acreage or numerous resources.

Photographs

Representative black and white photographs of the property.

Additional items

(Check with the SHPO or FPO for any additional items)

Property Owner				
(Complete this item at the request of SHPO or FPO.)				
name	Mary Hecht			
street & number	322 Jason	telephone _	(515) 648-4017	
	Iowa Falls	state	zip code	

Paperwork Reduction Act Statement: This information is being collected for applications to the National Register of Historic Places to nominate properties for listing or determine eligibility for listing, to list properties, and to amend existing listings. Response to this request is required to obtain a benefit in accordance with the National Historic Preservation Act, as amended (16 U.S.C. 470 et seq.).

Estimated Burden Statement: Public reporting burden for this form is estimated to average 18.1 hours per response including time for reviewing instructions, gathering and maintaining data, and completing and reviewing the form. Direct comments regarding this burden estimate or any aspect of this form to the Chief, Administrative Services Division, National Park Service, P.O. Box 37127, Washington, DC 20013-7127; and the Office of Management and Budget, Paperwork Reductions Projects (1024-0018), Washington, DC 20503.

- Hardin County. Iowa
- County and State

3 Zone Easting Northing
4 See continuation sheet

National Register of Historic Places Continuation Sheet

Section number 7 Page 1

CFN-259-1116

Sentinel Block Hardin County, Iowa

Description:

The two story brick Sentinel Block (1905) is located on the northwest corner of Washington and Main. It is rectangular in shape, measuring 22'x120', with the long side along Main. The primary facade on Washington consists of two large display windows divided by a recessed entrance. These display windows are topped by transoms which are presently covered by the "Office Supply" sign. Another large display window was originally located in the north third of the secondary (east) elevation. This has been filled in with brick. The southeast corner of the building features an oriel window with a crenelated parapet adding a romantic touch. The east elevation is crowned by a curvilinear pediment with date (the building was started in 1904, completed in 1905). A corbelled frieze and denticulated brick cornice are found on both elevations. These are typical of turn of the century commercial design. The brick pediment with stone cap illustrates the transition from the elaborate metal cornices of the Italianate era, to the simplified designs found on Neo-classical buildings, and the even simpler commercial buildings from the 'teens and twenties.

The interior of the first floor has been altered over the years, but the south half which originally contained a drug store, has remained commercial/retail space. The north half of the first floor, and all of the basement, housed the <u>Sentinel</u> offices. Much of the second floor which also contained offices retains the original woodwork and ceilings, but is now used for storage purposes. Since the focus of this project has been on exteriors, the integrity of the interior is not addressed here.

Alterations to the exterior include the bricking in of the east display window, replacement of four small side windows with new smaller windows, and the covering of all second floor windows and four small street level windows with panels (the windows remain intact behind the panels). The rear (alley) wall has been covered with modern vertical metal siding. The alteration which creates the biggest change visually is the covering of the windows with panels. Since these are removable this is not considered to have a negative impact on the integrity of the building.

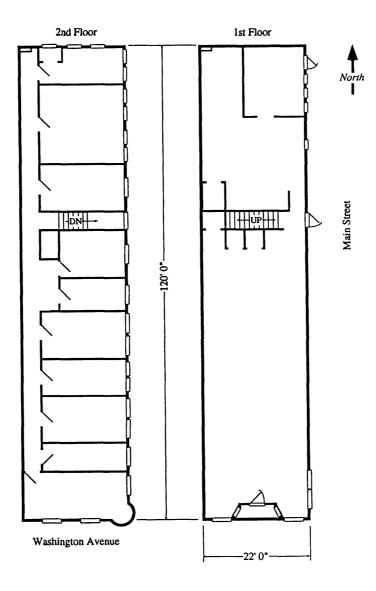
National Register of Historic Places Continuation Sheet

Section number ____7 Page _2

CFN-259-1116

Sentinel Block Hardin County, Iowa

Description (continued):



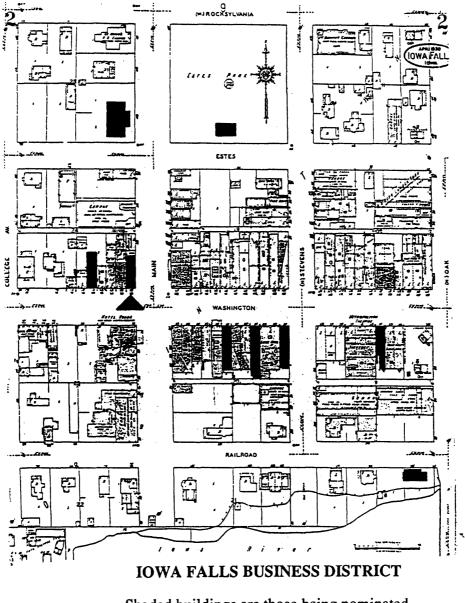
National Register of Historic Places Continuation Sheet

Section number _____ Page _____

CFN-259-1116

Sentinel Block Hardin County, Iowa

Description (continued):



Shaded buildings are those being nominated.

indicates specific building being nominated.

CFN-259-1116

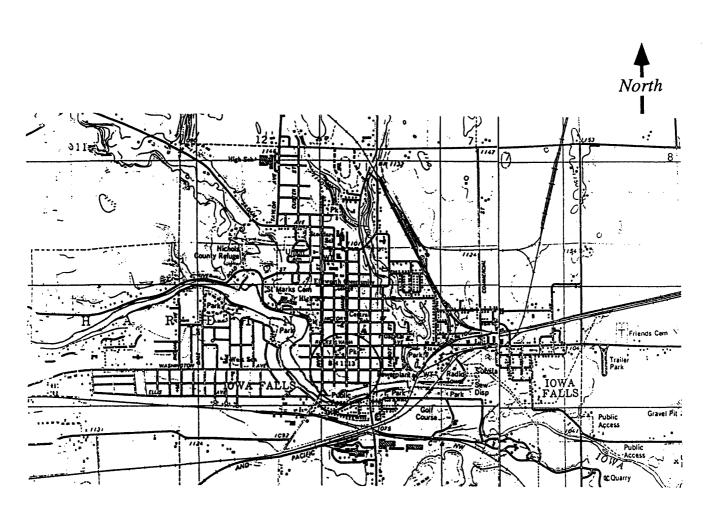
United States Department of the Interior National Park Service

National Register of Historic Places Continuation Sheet

Section number _____ Page _____

Sentinel Block Hardin County, Iowa

Description (continued):



Central Business District is circled. U.S.G.S. Map

National Register of Historic Places Continuation Sheet

Section number _____ Page _____

CFN-259-1116

Sentinel Block Hardin County, Iowa

Significance:

The Sentinel Block (1905) is locally significant under Criterion C as a good example of a romantic revival style commercial building from c.1900, and is of local historical interest as it illustrates the important position held by community newspapers in the late 19th and early 20th centuries. The period of significance is the date that the building was completed, 1905 (the "1904" on the pediment refers to the year construction was started).

The Sentinel Block represents a departure from earlier commercial buildings in Iowa Falls. These had almost all been Italianate in design with decorative hoodmolds and heavy metal cornices. With the new century came a new interest in a simpler form. The Sentinel Block represents an early expression of this. The hoodmolds have been replaced by rectilinear brick panels, and the cornice consists entirely of brick patterning with a very plain stone cap. The major decorative elements are restricted to the brick pediment with name and date, and the oriel window. The crenelated parapet on the oriel may have been a reaction to the Queen Anne influenced conical roof often found on buildings in the 1890s. This crenelation evoked visions of medieval castles, a rather romantic concept for a commercial block. Although the building is not as elaborate as its counterparts from earlier decades, it is not yet as simplified as those that will be built a decade later. The Sentinel Block is a transitional work.

The <u>Sentinel</u> regularly mentioned the progress of its new office building from the time the lot was purchased in August 1904, through the completion of the building the following year. At no time did it name the architect responsible for the design, although one account did identify Isaac Blackman as the general contractor. Locally it is said that the firm of Murphy and Ralston of Waterloo drew plans for the building, but documentation has not been located. Evidently the identity of the architect was not considered to be important, just as it had not been on the Ellsworth-Jones Building three years earlier.

The <u>Iowa Falls Sentinel</u> was born as the <u>Eldora Sentinel</u> in 1857. When Marcus Woodruff relocated the newspaper to Iowa Falls in 1865, he had an eye on the future. Business in Iowa Falls was brisk, the population was growing, and the promise of continued growth was strong. The year after Woodruff moved his paper, the town received rail transportation, a strong assurance to businessmen that growth would follow in Iowa Falls. The <u>Hardin County Citizen</u> was established in 1883 as competition for the <u>Sentinel</u>. Thus began the battle for supremacy among the editors of the two local newspapers. In 1895 Ira A. Nichols arrived in town and changed the name to the <u>Iowa</u> Falls Citizen.

The years 1904-05 mark the high point in the newspapers' battle for superiority. For the <u>Sentinel</u>, S.B. Stonebrook took charge and decided to erect a new office for his paper. Nichols judged that it was also in his best interest to construct a new building to house his paper, and began construction of an "artificial stone" (concrete block) building on Stevens. Apparently the town was strong enough to support two newspapers until 1927. In that year Nichols won the twenty year battle when he purchased the <u>Sentinel</u> and silenced its presses. The Sentinel Block was the last home of Iowa Falls' first newspaper.

CFN-259-1116

United States Department of the Interior National Park Service

National Register of Historic Places Continuation Sheet

9 & 10 6 Section number _____ Page _____

> Sentinel Block Hardin County, Iowa

Bibliography:

Abstract of Title, City of Iowa Falls, Original Plat, Block 24, E 22' Lot 8, except N 12'.
Iowa Falls Sentinel, August 30, 1904, Local, bottom half of page
September 27, 1904, Local, c 4
April 11, 1905, Local c 2
May 2, 1905, Local, c 1
May 30, 1905, Local, c 4
July 25, 1905, Local, c 4
August 22, 1905, front page
Iowa Falls Citizen-Hardin County Times, "Scenic City Centennial", June 14, 1955,
Section 14, p 1, c 2 & 3.
Nichols, Ira A. <u>History of Iowa Falls: 1900–1950</u> . Iowa Falls: Hecht Printing Co.,
1956, pp 233–5.
Sanborn Fire Insurance Maps

Verbal Boundary Description:

City of Iowa Falls, Original Plat, Block 24, E. 22' Lot 8, except for N 12'.

Boundary Justification:

This is the area historically associated with this resource.