National Register of Historic Places Registration Form

NATIONAL REGISTER

This form is for use in nominating or requesting determinations of eligibility for individual properties or districts. See instructions in *Guidelines* for Completing National Register Forms (National Register Bulletin 16). Complete each item by marking "x" in the appropriate box or by entering the requested information. If an Item does not apply to the property being documented, enter "N/A" for "not applicable." For functions, styles, materials, and areas of significance, enter only the categories and subcategories listed in the instructions. For additional space use continuation sheets (Form 10-900a). Type all entries.

1. Name of Property				
historic name	Insane Asylı	m at the County	Poor Farm	
other names/site number				
2. Location	m . t t 3	-1 D -3 xxC4 /C)[(AL)- 3 \	I hat for publication
street & number		ounty Road Y61 (2	250th Ave)	not for publication X vicinity
city, town state Iowa	Andrew code IA	county Jackso	on code	097 zip code 52030
state IOWa	COGO IA	county backse)11 COGO	2.p code 32030
3. Classification				
Ownership of Property	Categ	ory of Property	Number of Re	esources within Property
private	Хы	uilding(s)	Contributing	Noncontributing
X public-local		strict	1	0 buildings
public-State	☐ si	te		sites
public-Federal	☐ st	ructure		structures
	ot	oject		objects
			1	0Total
Name of related multiple pr				ontributing resources previously
Limestone Archi	tecture of Ja	<u>ackso</u> n County, Io	wa listed in the h	National Register0
4. State/Federal Agenc	v Certification	****		
Signature of certifying office State Historic State or Federal agency an In my opinion, the prope Signature of commenting of State or Federal agency an	al Society of d bureau erty meets d	oes not meet the Nation	aal Register criteria. S	
5. National Park Service	a Cartification			
I, hereby, certify that this p			Antered in	the
entered in the National See continuation shee determined eligible for the Register. See continuation shee Hegister. See continuation shee National Register.	Register. t. the National lation sheet.	Alons	Byus Bo	7/24/92
removed from the Natio				
		Signal	ure of the Keener	Date of Action

6. Function or Use	,				
Historic Functions (enter categories from instructions) HEALTH CARE/Hospital	Current Functions (enter categories from instructions) VACANT				
7. Description					
Architectural Classification (enter categories from instructions)	Materials (enter categories from instructions)				
	foundation _ Limestone				
Mid-19th Century	walls Limestone				
Vernacular					
	roof <u>Composition</u> shingles				
	other				

Describe present and historic physical appearance.

This two and one-half story limestone building is located on the east side of County Road Y61, across from the county care facility. Rectangular in shape with a gable roof, it measures 26'2" x 30'4" with the axis of the building parallel to the road. Although it was built specifically as an insane asylum, from the road it does not appear that different from the stone houses in the county that have an entry on the gable end. The north elevation has a central door at the first and second levels with an attic window centered in the gable, the west elevation has three symmetrically placed windows on each floor, and the south elevation features a single window in the center at each All but one of the windows on these three elevations are 6/6 double hung. A departure from symmetry is found on the east elevation. On that side a door and a 6/6 double hung window are located at the first floor level in a seemingly random arrangement. At the second floor are found three small windows covered with iron grates. A similar grate is found on the attic window on the south end. Stonework here is of coursed cut stone of varying size and shape. Larger blocks are used on the corners and on the eave sides. Windows and doors are segmental arched with dressed stone sills. A wooden cornice is located just below the roofline. Wood panels presently cover some of the windows. The limestone architecture survey did not address interiors.

In the past two years changes have been made in the area around the building. A fence separated it from the road, and the building was used for storage purposes. Today the area has been cleared of this debris and is part of a demonstration farm. A new county care facility on the west side of the road replaces the original wood frame and brick buildings of the 19th century county poor farm. The limestone insane asylum is the only remaining building from the original complex. While the physical condition of this building is a concern due to deterioration, there is strong local interest in the restoration of this building.

Ctotomont of Cimilianne									
8. Statement of Significance Certifying official has considered the			_					s:	
	n	ationali	y L	statev	vide	X loc	ally		
Applicable National Register Criteria	□ A	□в	Хc	□D					
Criterla Considerations (Exceptions)	□ A	□в	□с	□D	□E	□F	□G		
Areas of Significance (enter categorie Architecture	s from i	nstructi	ons)		Period 1872	of Signi	ficance		Significant Dates 1872
			<u>.</u>		Cultura N.A.	I Affiliat	ion		
				•					
									
Significant Person N.A.						ct/Build sser &		cht, conti	ractors
								mason	

State significance of property, and justify criteria, criteria considerations, and areas and periods of significance noted above.

This limestone building is significant under Criterion C as a good example of the use of local limestone for a variety of building types in 19th century Jackson County.

The insane asylum (1872) is one of 217 limestone structures recorded during a county-wide survey. While most of these were houses (101), there were schools, churches, commercial buildings, barns, farm outbuildings, and "other." The asylum falls under "other" along with mills and lime kilns. It follows the pattern of vernacular stone buildings in the county: rectangular with a gable roof, with stones of various sizes and shapes laid in courses, in this case with segmental arches rather than lintels. However, since it is a public building, public records exist concerning its construction. In the 1879 Jackson County history there was a discussion of the poor farm which included

In 1870 and 1872, there was a stone building, 26×30 feet, two and one-half stories, erected by the county, in which might be accommodated the incurably insane returned from the State Asylum. Each floor is divided into rooms or cells, with doors of iron grating, opening into the halls, by which means the cells are heated in winter from stoves located in the halls. In this department are nineteen insane persons, eleven of whom have been pronounced incurable.

The minutes from the Jackson County Board of Superviors' meetings from 1870 are missing, but throughout 1871 there was discussion concerning the insane asylum. The July meeting noted that the auditor was authorized to draw a warrant on the insane fund favor of Strasser and Schlecht for one hundred dollars for work on the insane asylum, to pay J.H. Merritt for two hundred and twenty perches of stone which he

AEA 9	•	
A.T. Andre	as Illustrated Historical Atlas c	of the State of Iowa.
	p 443.	
Atlas & Pla	at Book of Jackson County, Iowa.	1893; 1913.
History of	Jackson County, Iowa. 1879, pp	343-4.
Proceeding	s of the Jackson County Board of	Supervisors July Term
1871.	·	
		See continuation sheet
Previous documentation	on file (NPS):	
	nation of individual listing (36 CFR 67)	Primary location of additional data:
has been requested	- , -,	State historic preservation office
	the National Register	Other State agency
·	ed eligible by the National Register	Federal agency
	nal Historic Landmark	X Local government
	c American Buildings	University
Survey #	Transfer Danumge	Other
	c American Engineering	Specify repository:
Record #	Transcissing Engineering	oposity represents.
10. Geographical D	ata	Web)
	Less than one acre.	
UTM References		
A 115 6 9 7 3	13 ₁ 0 4 ₁ 6 7 ₁ 4 4 ₁ 2 ₁ 0 B Northing	
Zone Easting	Northing	Zone Easting Northing
		See continuation sheet
Verbal Boundary Desci	ription ·	
		V Con continuation shoot
		X See continuation sheet
Boundary Justification		
This nomin	ation includes only the limestone	e building noted above.
	dings associated with the Jackson	
	the west side of the road and ar	=
1000000	the west side of the roda and the	.0 (1.04.0)
		See continuation sheet
11. Form Prepared		
77		nt (515) 682-2743
name/title	lly Myers Naumann, Consulta	nt (515) 682-2743
		date May 1992
organization Ja	ckson County H.P.C.	date May 1992
organizationJa_street & numberJ.		date May 1992

Architecture of Andrew. A Sesquicentennial Project by the Sixth

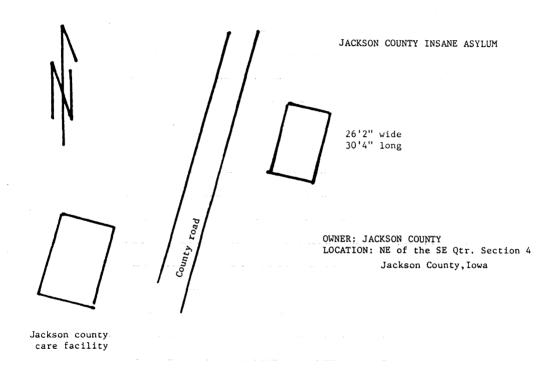
Grade of 1991 (the Class of 1997). Printed by Mississippi Bend

9. Major Bibliographical References

National Register of Historic Places Continuation Sheet

Section number ____7 Page ___2

CFN-259-1116



National Register of Historic Places Continuation Sheet

Section number _____7 Page __3 CFN-259-1116 Gerhard Wilms Brown ren. M.Gleuson uun C. He He 119.AB Little Tield H. 111.84 at nn Molenhaff 13 G.lk 83.42 40 68 y Poo Farm. Coun Henry Insane Asylum 7:70 160 zlÚšlerrit<u>a</u>l 1/5 P. H. & O.C. Julinson Tiffibio 40 80 Tebbe n Thomas Slye House Johnson .89 Julinson Philo Samuel. Miller Gibson Mary Validalah 20 ... 7 160 160 Thomas Murk Glockson or James Kinley A. Irwin dille J. L. Kinley J. L. Geetler . Est. Ale Alierra 67 % Tebben 270 140 50 Jun March 80 31) Nathaniel Butterworth German Ludheran House 200 n.u.Ho 30/z 1291/2 150

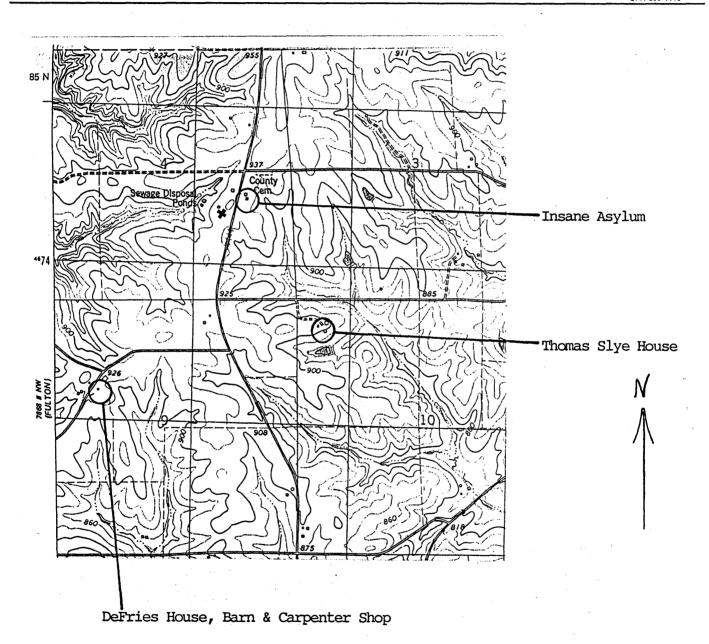
Perry Twp., 1893 Jackson County Atlas

DeFries House, Barn & Carpenter Shop

National Register of Historic Places Continuation Sheet

Section number _____7 Page __4

CFN-259-1116

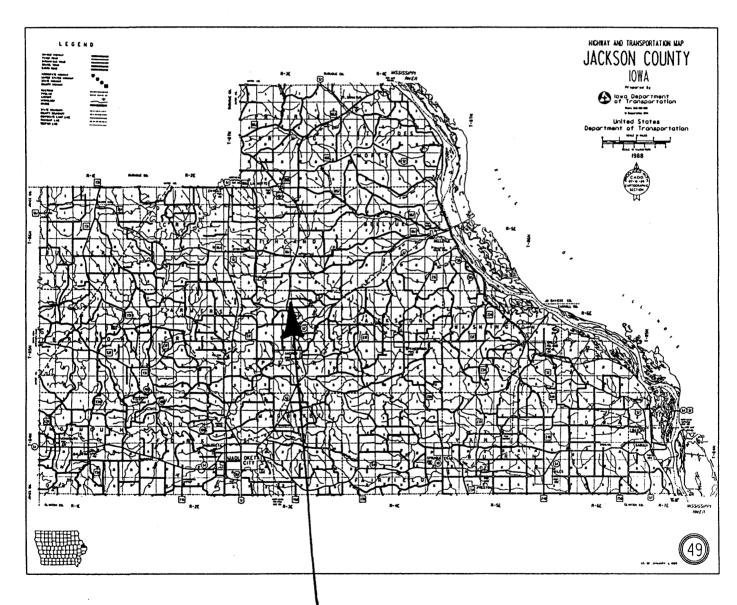


U.S.G.S. Map

National Register of Historic Places Continuation Sheet

Section number ____7 Page __5

CFN-259-1116



Location of the Insane Asylum, Perry Twp.

National Register of Historic Places Continuation Sheet

3	Section numl	ber	8	Page -	2		
				_		CFN	-259-1116

had provided for the asylum (at 45¢ per perch), plus \$2.00 for sills furnished by him, and to pay John Weis the balance of \$61.50 due him for mason work on the insane building. In the September minutes we find Wm. Buchanan being paid for plastering the asylum and another \$5.00 for building the chimney. Strasser and Schlecht received \$92.05 in September, and \$13.75 in October 1871 for their work on the asylum. With these minutes the major craftsmen involved with the building have been identified. Adam Strasser and Frank Schlecht were contractors, builders and lumber dealers from Bellevue who were involved with the construction of most of the major buildings in that area. John Weis is listed in the 1860 census as a Luxembourgian stone mason living in Bellevue. No information has been located about Wm. Buchanan. J.H. Merritt owned the farm just south of the county poor farm. Since he provided the stone for the insane asylum from his farm, it is possible that this was also the source for the stone used in the neighboring Thomas Slye house and nearby A.B. DeFries house (see map from 1893 atlas).

It is interesting that the Supervisors chose limestone as the building material for the asylum at a time when limestone construction had reached its peak and was starting to decline in the county. The majority of the houses, farm buildings, and commercial buildings were built during the 1850s and '60s. Most of the limestone buildings constructed during the late 1860s and '70s appear to have been public buildings such as schools, the jail, and this asylum. The cost difference between brick and limestone has not been determined, but the ready availability of the stone was probably a major factor.

National Register of Historic Places Continuation Sheet

Section number -	 Page -			
	 	 	 	CFN-259-1116

Verbal Boundary Description

A parcel of land located on the east side of County Road Y61 in T85N R3E Sec $4 \text{ NW}_4^1 \text{ SE}_4^1$. The parcel is rectangular in shape with a N/S axis, slightly off the cardinal points. Beginning at a point 10' north of the NE corner of the building, thence west to the public right of way along Y61, thence south along right of way 50'4", thence east to a point 10' south of the SE corner of the building, thence east an additional 10', thence north 50'4", thence west 10' to the point of beginning.