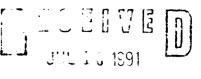
#### United States Department of the Interior National Park Service

# National Register of Historic Places Registration Form



NATIONAL

This form is for use in nominating or requesting determinations of eligibility for individual properties or districts. See instructions in *Guldelines* for Completing National Register Forms (National Register Bulletin 16). Complete each item by marking "x" in the appropriate box or by entering the requested information. If an item does not apply to the property being documented, enter "N/A" for "not applicable." For functions, styles, materials, and areas of significance enter only the cohordina and subologonia listed in the instructions. and areas of significance, enter only the categories and subcategories listed in the instructions. For additional space use continuation sheets

(Form 10-900a). Type all entries.			
1. Name of Property			
historic name N.A.			
other names/site number			
2. Location			T
street & number 306 S. Seco	nd		not for publication
city, town Bellevue			
state Iowa code IA	county Jackson	code(	<u>197 zip code 52031</u>
	A <u>n 19 - 19 - 19 - 19 - 19 - 19 - 19 - 19 </u>	·····	
3. Classification		Number of Deer	
	jory of Property		ources within Property
	uilding(s)	Contributing	Noncontributing
	strict		0 buildings
public-State			sites
	ructure		structures
	pject		objects
blame of related multiple property listing.		Number of contr	
Name of related multiple property listing: Limestone Architecture of J	ackson County Town		ibuting resources previously
<u>Himestone Alchitectule of D</u>	ackson councy, iowa	insted in the Nati	ional Register <u>0</u>
4. State/Federal Agency Certification			
In my opinion, the property meets do Signature of certifying official State Historical Society o State or Federal agency and bureau		er criteria. 🛄 See	continuation sheet.  Date
In my opinion, the property meets do	oes not meet the National Regist	er criteria. 🗌 See	continuation sheet.
Signature of commenting or other official			Date
State or Federal agency and bureau			
5. National Park Service Certification		entered	in the
I, hereby, certify that this property is:	A <sup>0</sup>	Archite	1 Reciste
<ul> <li>entered in the National Register.</li> <li>See continuation sheet.</li> <li>determined eligible for the National Register.</li> <li>See continuation sheet.</li> <li>determined not eligible for the National Register.</li> </ul>	Alousta	Jegen	
removed from the National Register.			
	funsignature of the	Көөрөг	Date of Action

Historic Functions (enter categories from instructions)	Current Functions (enter categories from instructions)				
7. Description Architectural Classification	Materials (enter	categories from instructions)			
(enter categories from instructions)	foundation	Limestone			
Mid-19th century	walls	- • •			
	roof other	Asphalt			

Describe present and historic physical appearance.

This two story square limestone building (40'x40') features symmetrical facades on both primary elevations (Second Street and Chestnut Street). Wide central doors are flanked by a single window on each side. On the second floor level, this tripartite division continues, with three windows along Second Street, and a door flanked by a window on each side on Chestnut Street. The roof is flat, with a gentle slope to the rear. Doors and windows throughout feature stone lintels, and all doors have transoms. The stonework here is of coursed stone blocks, varying in size, the average appears to be about eight inches high. Dressed stone is used for sills, lintels, and the watertable. The stonework is very similar to that found on the other commercial buildings that appear to date from the 1850s. There are two extant chimneys.

The shape of this building, design of the two primary elevations, and location (south of the business district, closer to the mills), all indicate a possible original use as some sort of industrial site, but no specific original function has been determined.

Few alterations have been made to this building. A historic photograph, and some Sanborn maps, show a single story wing to the west side, but this does not appear on the earliest (1885) Sanborn. The windows remain double hung, but the sash is now 1/1, rather than the original 6/6. At least one door appears original (second floor), and it is possible that the wide ones at street level are too.

While the focus of this survey was on exteriors, in some instances interior information has been provided by the owners. The floor plans on the following page illustrate the openess of the design.

8. Statement of Significance									
Certifying official has considered the	-	nce of t ationally		erty in i ]statev		o other X loc		s:	
Applicablo National Registor Critoria	□^	្រា		D					
Criteria Considerations (Exceptions)	<b>A</b>	В	□c	D	Ē	F	G		
Areas of Significance (enter categorie Architecture	es from i	instructio	ons)		Period	of Signi 1859			Significant Dates <u>1859</u>
					Cultura	I Affiliat N.A.			
Significant Person					Archite Joh		-	s or An	ton Muller

State significance of property, and justify criteria, criteria considerations, and areas and periods of significance noted above.

This two story limestone building is significant under Criterion C as an example of limestone construction used for a commercial/industrial building in the 1850s.

217 limestone buildings and structures were recorded in Jackson County, twenty of these being commercial buildings. These commercial buildings appear to have been constructed between c.1850 and c.1870, with the majority (thirteen) located in the town of Bellevue. Bellevue was surveyed and platted in 1835, though land sales did not actually take place until 1844. The community served as the first county seat, and was a major trading center due to riverboat traffic. Some of the earliest commercial buildings in the county are located in Bellevue.

This two story square commercial/industrial building is one of the few for which a date of construction is known. It is said to have been built in March 1859 by John Commions, though it is uncertain whether Commions was the owner or the actual builder. Another name associated with the building is Anton Muller of Galena, Illinois. The stonework on this building is similar to that found on other buildings in Bellevue from the 1850s. Research continues to determine both owner and builder. Both the design and location indicate a function as some type of processing plant. The suggestion has been made that it was a pork processing plant, producing salt pork to be shipped down the Mississippi. The earliest documented business is identified from the 1885 Sanborn map, the 1893 Jackson County Atlas, and a historic photograph: Haney & Campbell Creamery and Dairy Supplies. Sanborn maps from the 20th century show it first as a saloon, then a pool hall, and finally, in 1928, as a dwelling.

This building, along with others from the Bellevue business district, is representative of the widespread use of limestone as a building material in this part of Jackson County. The integrity of this vernacular building makes it a significant site.

Atlas & Plat Book of Jackson County, Iowa. 18 History of Jackson County, Iowa. 1879; 1897. Sanborn Fire Insurance Maps, 1885, 1894, 1902 Historic photographs, Bellevue Public Library Sopciety Library. Information from William Rieckens, owner.	, 1914, 1928.
·	
	See continuation sheet
Previous documentation on file (NPS):	
preliminary determination of individual listing (36 CFR 67)	Primary location of additional data:
has been requested previously listed in the National Register	Other State agency
previously determined eligible by the National Register	Federal agency
designated a National Historic Landmark	X Local government
recorded by Historic American Buildings	University
Survey #	Other
recorded by Historic American Engineering	Specify repository:
Record #	
10. Geographical Data	
Acreage of property Less than one acre.	
	· · · · · · · · · · · · · · · · · · ·
UTM References         A [1.5]       [7]1.2 [5.4.0]       [4.6 [8.1]1.8.0]       B [         Zone       Easting       Northing       D [	Zone Easting Northing
	See continuation sheet
Verbal Boundary Description	
City of Bellevue, Original Town, Block 19, Lot	t 176 (S 44').
	See continuation sheet
Boundary Justification	
This is the area historically associated with	h this resource.
	See continuation sheet
11. Form Prepared By	
name/title Molly Myers Naumann, Consultant	(515) 682–2743

name/title Morry Myers Naunanin, Consultant	(515) 682-2743
organization Jackson County H.P.C.	date May 1991
street & number	telephone (319) 652-3181
city or town <u>Maquoketa</u>	stateIAzip code 52060

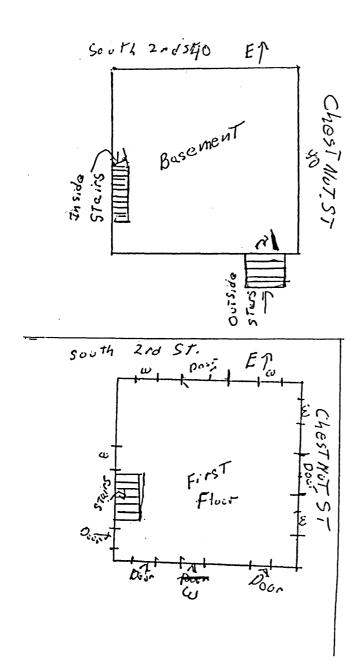
. . **.** .

CFN-259-1116

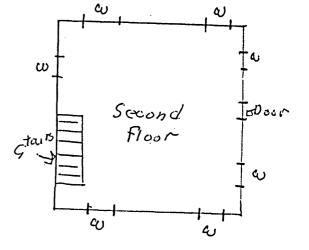
United States Department of the Interior National Park Service

### National Register of Historic Places Continuation Sheet

Section number \_\_\_\_7 Page \_\_\_2



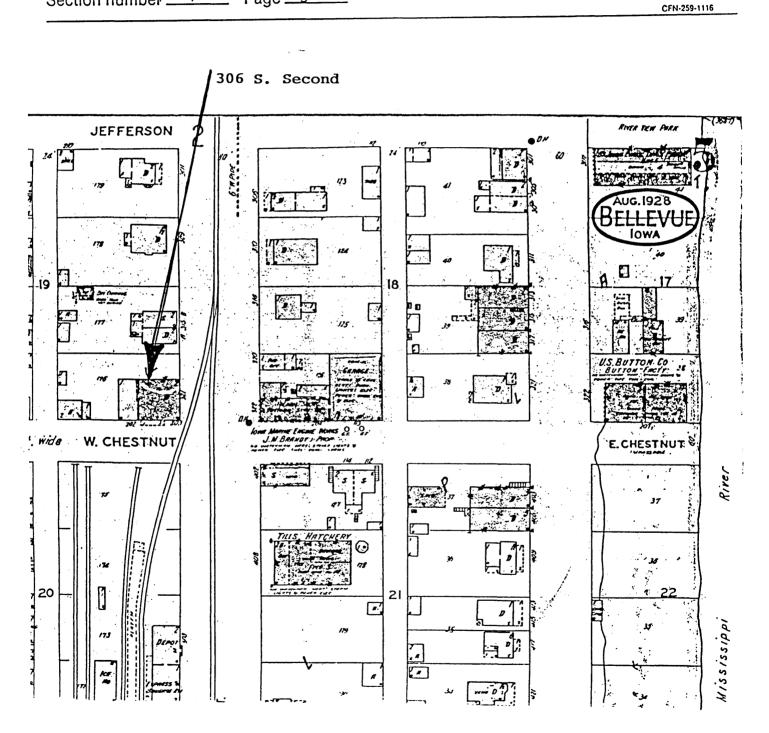
40 \$T X 40 \$T



United States Department of the Interior National Park Service

## National Register of Historic Places Continuation Sheet

Section number <u>7</u> Page <u>3</u>



United States Department of the Interior National Park Service

#### National Register of Historic Places Continuation Sheet



Town sites being nominated with this submission.

CEN-252-1116

NPS Form 10-000-a

United States Department of the Interior National Park Service

#### National Register of Historic Places Continuation Sheet

Section number \_\_\_\_8 Page \_\_2

CFN-259-1116

United States Department of the Interior National Park Service

## National Register of Historic Places Continuation Sheet

Section number <u>Photo</u> Page \_\_\_\_\_

N L H<sup>3</sup> H<sup>3</sup> H<sup>2</sup> H<sup>2</sup> CHESTNIUT A H<sup>3</sup> H<sup>3</sup>