1705

NPS Form 10-900 (Rev. 8/86) NPS/CHS Word Processor Format (Approved 03/88)

OMB No. 1024-0018

United States Department of the Interior National Park Service

NATIONAL REGISTER OF HISTORIC PLACES REGISTRATION FORM

NATIONAL REGISTER

This form is for use in nominating or requesting determinations of eligibility for individual properties or districts. See instructions in *Guidelines for Completing National Register Forms* (National Register Bulletin 16). Complete each item by marking "x" in the appropriate box or by entering the requested information. If an item does not apply to the property being documented, enter "N/A" for "not applicable". For functions, styles, materials, and areas of significance, enter only the categories and subcategories listed in the instructions. For additional space use continuation sheets (Form 10-900a). Type all entries. Use letter quality printers in 12 pitch. Use only 25% or greater cotton content bond paper.

1. Name of Property	7		
historic name: Bergen			
other names/site number	: 5JF.290		
2. Location			
street & number: Color	ado State Highway 74	(NA) not	for publication
city, town: Evergreen			nity
state: Colorado	code: CO county: Leffer		zip_code:80439
3. Classification			
Ownership of Property	Category of Property	No. of Resource	ces within Property
() private (x) public-local	<pre>() building(s) (x) district</pre>	contributing 2	noncontributingl buildings
() public-State	() site	1	sites
() public-Federal	() structure	1	structures
(, pases seems	() object	1	objects
	() 023000	5	1 Total
Name of related multiple	nronerty listing:	No of contrib	outing resources
rame of fefacea materpi	proporty riborng.	previously lis	•
Denver Mountain Park S	vetem	National Regis	
Donvoi mountain faik b	7 5 5 5 5 5 5 5 5 5 5 5 5 5 5 5 5 5 5 5	macronar negra	

4. State/rederal Agency Certifi	cation
1966, as amended, I hereby certify to determination of eligibility meets to properties in the National Register	the National Historic Preservation Act of that this (x) nomination () request for the documentation standards for registering of Historic Places and meets the procedural orth in 36 CFR Part 60. In my opinion, the the National Register criteria. 9-26-90 Date
Signature of certifying official	Date
State Historic Preservation Officer State or Federal agency and bureau	Colorado Historical Society
In my opinion, the property () meet criteria. () See continuation shee	s () does not meet the National Register t.
Signature of Commenting or Other Off	icial Date
State or Federal Agency and Bureau	
5. National Park Service Certif	ication
I, hereby, certify that this property	is: intered in the National Register
() entered in the National Register. () See continuation sheet	Helvres Byen 11/15/4
() determined eligible for the Nation Register. () See continuation sh	
() determined not eligible for the National Register.	
() removed from the National Register	·
() other, (explain:)	
	Signature of the Keeper Date of Action

Historic Functions	Current Functions
(enter categories from instructions)	
Recreation and Culture: outdoor	Recreation and Culture: outdoor
recreation	recreation
Landscape: park	Landscape: park
7. Description	
	Watarials
Architectural Classification	Materials (enter categories from instructions)
Architectural Classification (enter categories from instructions)	Materials (enter categories from instructions)
Architectural Classification	(enter categories from instructions)
Architectural Classification	(enter categories from instructions) foundationsconcrete
Architectural Classification (enter categories from instructions)	(enter categories from instructions)
Architectural Classification (enter categories from instructions)	(enter categories from instructions) foundationsconcrete

Describe present and historic physical appearance.

Bergen Park has been a resting place and roadway juncture for many centuries. The park site was a stage coach stop in the 1860's and 1870's and has always been a strategic intersection which provided travelers with access to the mountain lands to the north, south and west. This location became the juncture park for the Denver Mountain Park System. Other than locational and access importance, the park is an excellent recreational site due to its gentle slopes, well spaced Ponderosa Pines, ample grass areas for play and relaxation, and exceptional views of Mount Evans and other large mountains to the south and west.

Bergen Park, one of the smaller mountain parks, is the starting point for Squaw Pass Road which provides access to the subalpine and alpine lands of Echo Lake, Summit Lake, and Mount Evans. Construction on Squaw Pass Road began by 1918 and bisected the northern portion of Bergen park. The main portion of the park remains intact and no other roads have been put through the park since that early time.

Olmsted, Jr. recommended Bergen Park for purchase as part of the Denver Mountain Park System in his land acquisition plan. The city of Denver acquired the 25.06 acre park in 1915. In that same year the Bergen Park Pavilion, designed by J.J.B. Benedict, was constructed of white quartz with green mortar. By 1918, the city had added a playground, picnic tables, grills and a wellhouse to the park. This was one of the most popular parks in the entire system and is heavily used today. The park still has the original pavilion, wellhouse, and restroom. All are intact and in good condition, however, the well has been capped. These three buildings, together with the Thomas Bergen Monument, make up

United States Department of the Interior National Park Service

NATIONAL REGISTER OF HISTORIC PLACES CONTINUATION SHEET

Section number	7	Page2		
			Bergen 1	Park

the four contributing resources. The bronze marker, erected October 14, 1915, is located on a rubble stone monument and designates the location of Bergen's first log cabin and the acquisition of the land as a Denver Mountain Park. There is a modern restroom which is a non-contributing resource. Large Ponderosa Pines grow in the park and picnic sites are available. The playground has been replaced by volleyball and horseshoe areas. The park has changed little since the early days in 1915 except the removal of playground equipment. Changes in the parking policy have been made to protect the park. Originally, cars were allowed anywhere within the park. Later cars were assigned to a designated lot east of Highway 74 and in a small triangle on the eastern edge of the park. This restriction also resulted in a more peaceful park environment.

CONTRIBUTING RESOURCES: (5)

Site (1)

6. Bergen Park Site

Buildings (2)

- 1. Restroom pyramidal roof, stone construction
- 4. Bergen Park Pavilion (1915) constructed of white quartz and green mortar Designed by J.J.B. Benedict. Shingle clad hipped roof with log supports and a stone chimney

Structure (1)

3. Wellhouse - pyramidal roof, stone construction

Object (1)

2. Thomas Bergen Monument (1915) bronze and rubble stone.

NON-CONTRIBUTING RESOURCES: (1) Buildings (1)

5. Modern Restroom

8. Statement of Significance					
Certifying official has considered the relation to other properties: ()					
Applicable National Register Criteria	(x) A () B (x) C () D				
Criteria Considerations (Exceptions)	() A () B () C () D	() E () F () G			
Areas of Significance					
(enter categories from instructions)	Period of Significance	Significant Dates			
Entertainment/Recreation	1915 - 1940	1915			
Architecture	1915	1915			
Landscape Architecture	1915	1915			
Conservation	1915 - 1940	1915			
Community Planning and Development	1915 - 1940	1915			
	Cultural Affiliation				
Significant Person	Architect/Builder				
N/A	<u> Frederick Law Olmsted, Jr.</u>				
	Olmsted Brothers				
	J. J. B. Benedict				

State significance of property, and justify criteria, criteria considerations, and areas and periods of significance noted above.

Bergen Park meets criteria A for its historic significance to Community Planning and Development, Entertainment/Recreation and Conservation and C for the architectural significance of its buildings and Landscape Architecture. The park meets the registration requirements as they are defined in the Multiple Property Documentation Form for the Denver Mountain Parks. It is an important juncture point in the Denver Mountain Park System. The park, in the middle of the system, is a small parcel of land which is part of a big grassy valley surrounded by spruce and pine. This park is the central stopping place along the original circle loop scenic drive. Several roads converge here to guide travelers to the north, south, east or west including the famous Squaw Pass Road, which provided access to Mount Evans, one of the highest mountain roads in the nation.

This park has significance to landscape architecture, entertainment/recreation and community planning, along with the rest of the mountain parks, as it was recommended for purchase in Olmsted Jr.'s Plan and represents all of Olmsted's requirements for land parcels to be purchased as Denver Mountain Parks:

- Bergen Park is easily accessible by automobile.
- Bergen Park has gently sloping lands which provide excellent areas for peaceful and relaxing mountain recreation and has well spaced evergreens which provide natural shade and comfort during the summer months.
- Bergen Park provides exceptional views to Mt. Evans and other mountains to the west and south.

(x) See continuation sheet

United States Department of the Interior National Park Service

NATIONAL REGISTER OF HISTORIC PLACES CONTINUATION SHEET

Section number	8	Page 2	<u> </u>		
			Bergen	Park	

Thomas Cunningham Bergen saw the land which was to become Bergen Park when travelling west at the end of the nineteenth century and thought it was the most beautiful place he had ever seen. At the time, it was home to Cheyenne/Arapahoe Indians and wild game. The park and adjacent valley was called Elk Park by government surveyors and scouts. Thomas Bergen homesteaded the parcel, changed the name to Bergen Park and established a way station and stagecoach stop at the present Bergen Mountain Park site. The importance of the early toll roads waned with the arrival of the railroads, which bypassed Bergen Park to the north and south.

This mountain park demonstrates the importance of a juncture park within the park system. The park has significance for Entertainment and Recreation and Conservation as it provides recreational users with a clearly designated point where they can either turn around or continue in several directions to experience other portions of the system which include the steep mountain and tundra lands of the alpine slopes as well as the broad mountain valleys and steep stream canyons of the montane zones.

Bergen Park is significant for architecture due to the intact park buildings, designed by prominent Denver architect, J.J.B. Benedict and for landscaping because the park is a vital part of the Denver Mountain Park and Parkways system. It is also significant in the area of Entertainment and Recreation for its contributions as a Denver Mountain Park.

The period of significant for architecture marks when the first building was started. The significant date for landscape is 1915, the year Bergen Park became a mountain park. This date also marks the beginning of the period of significance for entertainment and recreation; the end date of 1940 is arbitrary which reflects the fifty year age criteria set by the National Register.

	(x) See continuation sheet
	(x) bee continuation sheet
Previous documentation on file (NPS): () preliminary determination of individual listing (36 CFR 67) has been requested () previously listed in the National Register () previously determined eligible by the National Register () designated a National Historic Landmark () recorded by Historic American Buildings Survey #	Primary location of additional data: () State Historic Preservation Office () Other State agency () Federal agency () Local government () University () Other Specify Repository:
10. Geographical Data	
Acreage of property: 25.06	······································
UTM References A 1 3 4 6 8 8 4 0 4 3 9 3 3 2 0 Zone Easting Northing	B 1 3 4 6 9 2 4 0 4 3 9 3 3 2 0 Northing
C 1 3 4 6 9 2 4 0 4 3 9 3 1 2 0 Northing	D 1 3 4 6 8 8 5 0 4 3 9 3 1 2 0 Northing
	(x) See continuation sheet
Verbal Boundary Description	
	f Section 20, T4S, R71W. That part of the , R71W, lying Southeasterly of the Bergen d Map. () See Continuation sheet
Boundary Justification	
The boundaries encompass all the lands	owned by the City and County of Denver
called Bergen Park.	, , ,
	() See continuation sheet
11. Form Prepared By	
Name/Title: Ann Moss, Landscape Archite	ect
Organization: Shapins/Moss, Inc.	Date: <u>October 3, 1988</u>
Street & Number: 1702 Mariposa Avenue	Telephone: (303)449-8450
City or Town: Boulder	State: <u>CO</u> Zip Code: <u>80302</u>

9. Major Bibliographical References

OMB No. 1024-0018

United States Department of the Interior National Park Service

NATIONAL REGISTER OF HISTORIC PLACES CONTINUATION SHEET

Section number <u>9</u>	Page2	
	Bergen Park	
	BIBLIOGRAPHY	

- Benson, Maxine, Duane A. Smith, Carl Ubbelohde, <u>A History of Colorado</u>. Pruett Publishing Company, Boulder, 1976.
- Brown, Georgina, The Shining Mountains, B and B Printers, 1976, Gunnison.
- Commanger, H.S. and Alan Melvins, <u>A Pocket History of the United States: Eighth</u>
 <u>Revised Edition</u>, Washington Square Press, a division of Simon and Schuster,
 Inc., New York, 1986.
- Dorsett, Lyle W. <u>The Queen City: A History of Denver</u>, Pruett Publishing Company, Boulder, 1977
- Johnson, Charles A. <u>A Denver's Mayor Speer</u>, Green Mountain Press, Denver, 1969.
- McAlester, Virginia and Lee McAlester, <u>A Field Guide to American Houses</u>, Alfred A. Knopf, New York, 1985.
- Mutel, Cornelia and John Emerick, <u>From Grasslands to Glacier: The Natural History of Colorado</u>, Johnson Publishing Company, Boulder, 1984.
- Newton, Norman T. <u>Design on the Land: The Development of Landscape</u>

 <u>Architecture</u>, Belknap Press of Harvard University Press, Cambridge,
 Massachusetts and London, 1971. Fifth Printing 1978.
- Noel, Thomas J. and Barbara S. Norgren, <u>Denver the City Beautiful</u>, Historic Denver, Inc. Denver, 1987.
- Paige, John C. The Civilian Conservation Corps and the National Park Service, 1933-1942. An Administrative History, National Park Service, U.S. Department of Interior. 1985.

United States Department of the Interior National Park Service

NATIONAL REGISTER OF HISTORIC PLACES CONTINUATION SHEET

Section number _	9 Page	3	
		Bergen	Park

Pearce, Sarah J. and Merrill A. Wilson, <u>A Guide to Colorado Architecture</u>, Colorado Historical Society, Denver, 1983.

Sternberg, Barbara and Gene Sternberg, <u>Evergreen our Mountain Community</u>. Johnson Publishing Company, Boulder, 1987.

Zamonski, Stanley, <u>Colorado Traveler: Buffalo Bill The Man and The Museum</u>, Renaissance House, A Division of Jende-Hagan, Inc., Frederick, Colorado, 1987.

NEWSPAPERS AND MAGAZINES

The Architectural Forum. May 1945.

Denver, City and County of, <u>Denver Municipal Facts</u>, August 10, 1912, May 4, 1912, August 1918, November 1918, March 1919, May 1919, February-March 1920, April-May 1920, June-July 1921, August 1921, September-October 1921, July August 1922, November-December 1924, March-April 1926, March-April 1927, July-August 1928, January-February 1928, September-October 1929.

<u>Denver Post</u>, January 10, 1917; November 24, 1917; June 8, 1937; January 31, 1940; June 4, 1940; July 24, 1949.

Denver Times, June 23, 1941.

Happy Home Chats, June 22, 1936.

Rocky Mountain News, January 10, 1936; June 16, 1941.

Steelways, May 1947.

COLLECTIONS

Boulder, Colorado. University of Colorado. Western Historical Collection. J.J.B. Benedict Collection.

United States Department of the Interior National Park Service

NATIONAL REGISTER OF HISTORIC PLACES CONTINUATION SHEET

Section number	er <u>9</u> Pag	e <u>4 </u>	
Denver. City	and County of:	Parks and Recreation Department,	Denver Mountain
	Photographic Co		
	<pre>and County of: Map Collection.</pre>	Parks and Recreation Department,	Denver Mountain

- Denver, City and County of: Parks and Recreation Department, Denver Mountain Parks, Civilian Conservation Corp Photo Collection.
- Denver Public Library, Western History Department. Scrapbook, Newspaper articles, 1914.

Denver Public Library, Western History Department, Lookout Mountain Drive: One Day in Denver, S New Mountain Parks, Denver, City and County of, 1916.

Homola, Marty, Denver Mountain Parks Postcard Collection.

Morrison, Colorado, Colorado Chapter of the National Association of the Civilian Conservation Corp/Mile High Chapter 7. Alumni Scrapbook.

PUBLIC DOCUMENTS

- Colorado Historical Society, Office of Archaeology and Historic Preservation.

 National Register Theme Nomination: "The Denver Park and Parkway System."

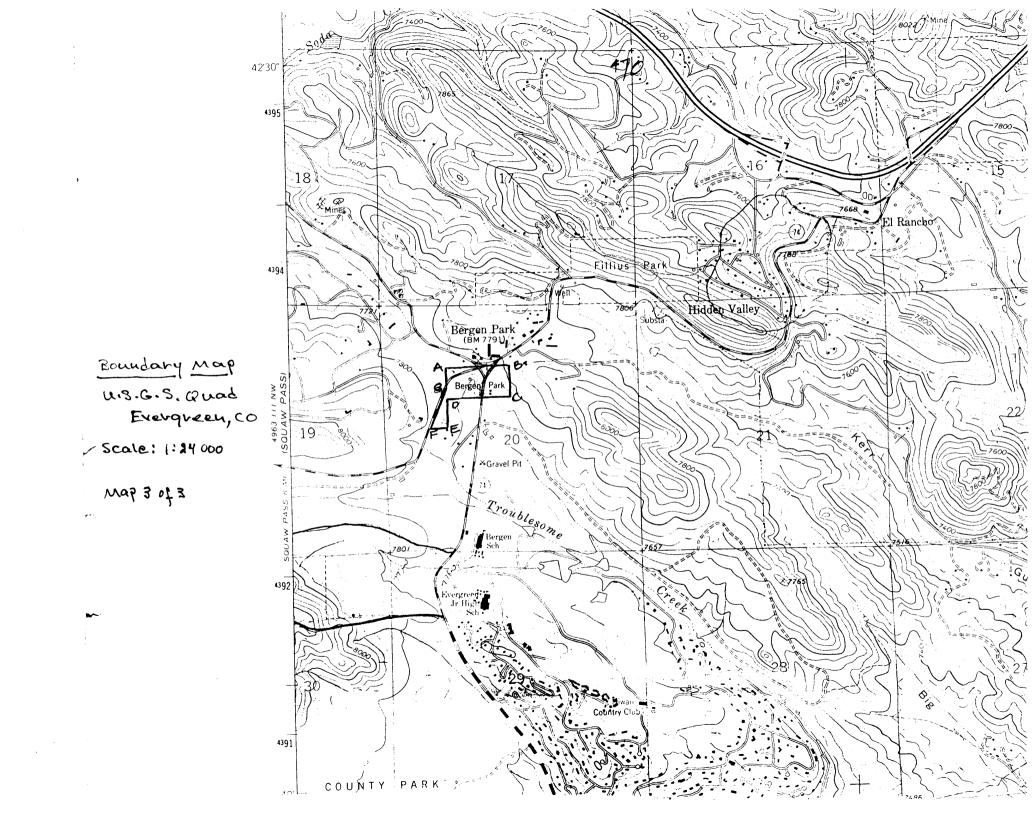
 1986
- Denver, City and County of: Parks and Recreation Department, Parks Commission Minutes, 1914-1920.
- National Recreational School, <u>Out-of-City Parks and Recreation Areas serving</u>
 <u>Cities of 50,000 and Over: A Study Report for the National Park Service,</u>
 New York, 1957.

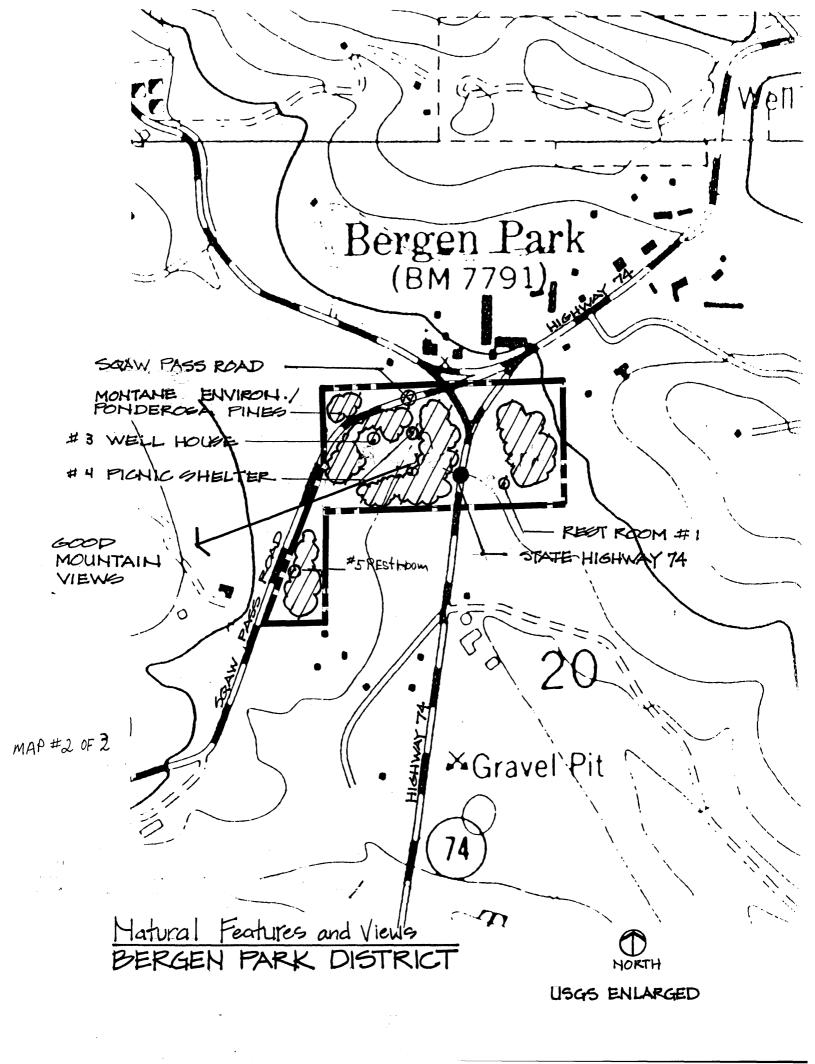
United States Department of the Interior National Park Service

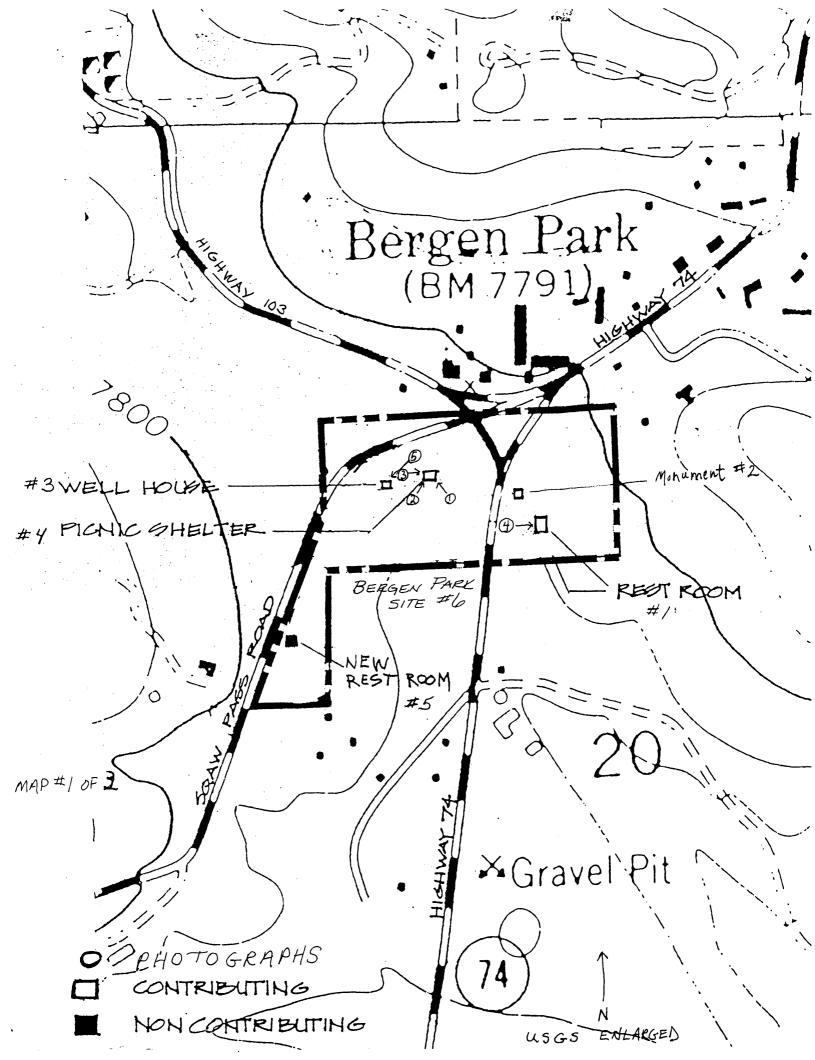
NATIONAL REGISTER OF HISTORIC PLACES CONTINUATION SHEET

Section no	umber	10	Page .	2				
					Bergen	Park	 	

- E. 13 468850 4392920
- F. 13 468745 4392920
- G. 13 468840 4393200







OMB No. 1024-0018

NPS Form 10-900a (Rev. 8/86) NPS/CHS Word Processor Format (Approved 03/88)

United States Department of the Interior National Park Service

NATIONAL REGISTER OF HISTORIC PLACES CONTINUATION SHEET

Section number	<u>photo</u>	Page	<u>1</u>	
			Bergen	Park

The following information will be the same for all photographs within the Bergen Park District:

Name of Property: Bergen Park District

Location: Jefferson County, Colorado. Nearest town, Bergen Park, Colorado

Photographer: Ann Moss

Date of Photograph: September, 1988

Location of Original Negative: City and County of Denver

Photo 1 Picnic shelter, looking northwest.

- 2 Picnic shelter, looking northeast.
- 3 Picnic shelter, looking east.
- 4 Bergen Park outhouse, looking east.
- 5 Wellhouse and natural environment, looking west.