
#### **United States Department of the Interior**National Park Service

# National Register of Historic Places Registration Form



NATIONAL REGISTER

This form is for use in nominating or requesting determinations of eligibility for individual properties or districts. See instructions in *Guidelines* for Completing National Register Forms (National Register Bulletin 16). Complete each item by marking "x" in the appropriate box or by entering the requested information. If an item does not apply to the property being documented, enter "N/A" for "not applicable." For functions, styles, materials, and areas of significance, enter only the categories and subcategories listed in the instructions. For additional space use continuation sheets (Form 10-900a). Type all entries.

1. Name of Property			
historic name Chipman Potato Hou	ise		
other names/site number CRS#-587	73		
		<u> </u>	
2. Location	261	NAnc	t for publication
street & number Road 465, Box 2	264		cinity
city, town Laure1 state Delaware code DE	county Sussex	<del></del>	zip code 19956
state Delaware code DE	county Sussex	<b>code</b> 005	2ip code 19936
3. Classification			
Ownership of Property Ca	tegory of Property	Number of Resources	within Property
x private x	building(s)	Contributing Nor	contributing
public-local	district	1N	/A buildings
public-State	site		sites
public-Federal	structure		structures
	object		objects
<u> </u>	100,000	1	A Total
Name of related multiple property listing			
Name of related multiple property listing: Sweet Potato Houses of Sussex	County Doloward	Number of contributing	
DWEET TOTATO HOUSES OF BUSSEX	County, Delaware	listed in the National F	register
4. State/Federal Agency Certification	1		
Signature of certifying official  Division of Historical and State or Federal agency and bureau  In my opinion, the property meets	Cultural Affairs  does not meet the National Re		Pate  Date  Justion sheet.
Signature of commenting or other official	NA	]	Date
State or Federal agency and bureau	le .	-	
5. National Park Service Certification	1		
I, hereby, certify that this property is:			
entered in the National Register.	Vatrick And		. 1
See continuation sheet.	Value And	1110	11/15/90
	100000000000000000000000000000000000000		— <i>"  '3  </i>
determined eligible for the National			·
Register. See continuation sheet.			<del></del>
determined not eligible for the			
National Register.			<del></del>
removed from the National Register.			
other, (explain:)	_		
			<del></del>
	√o <sub>y</sub> Signature of	the Keeper	Date of Action

6. Function or Use			
Historic Functions (enter categories from instructions)	Current Functions (enter categories from instructions)		
Agriculture/processing, storage	Agriculture/storage		
7. Description			
Architectural Classification (enter categories from instructions)	Materials (enter categories from instructions)		
	foundation brick		
Other: Potato House	walls wood/weatherboard		
	rooftin		
	other concrete (first floor)		

Describe present and historic physical appearance.

The Chipman Potato House is a large, two story, balloon frame structure of tall, narrow proportions measuring 24 feet by 36 feet. It was built in 1913 by Joseph and Ernest Chipman with the help of Alva Hudson of Laurel, Delaware. It is located two miles northeast of Laurel lying on the east side of Road 465A and the south side of Road 465. The surrounding environment consists of cultivated fields of Indian corn, meadows, and small stands of Chipman Pond lies directly to the northwest of the site and buildings in close proximity include the former Chipman Mills, Christ Church, and the former Joseph Chipman farm house. Additional outbuildings have been removed or rebuilt (i.e. cart shed into a garage). Originally the land and outbuildings of Ernest Chipman adjoined the property on the east and the two parcels functioned as one large family farm. There is no such unity today, and the potato house stands as the only remaining structure (with integrity) which reflects the former association of Joseph and Ernest Chipman's association. The farm finally passed from Chipman hands in the 1950s though parts of the adjoining farm of Ernest Chipman are still inhabited by his daughter Pauline Carmean. Crops grown on the Chipman Farm during the heyday of the sweet potato included Indian corn, and produce vegetables such as peas, tomatoes, and cucumbers as well as cantalopes and strawberries.

The Chipman Potato House stands as an exceptional example of potato house construction while representing a variation on the most frequently encountered potato house type. The greatest difference is found in the building's fenestration which has an unusual total of twelve windows as well as a main entry door on the front (south) gable end, and a side entry on the east lateral side of the building. Fenestration is generally limited to doors and windows on only the gable ends of the building. The main entrance at one time had interior

8. Statement of Significance	
Certifying official has considered the significance of this nationally	s property in relation to other properties:  statewide  locally
Applicable National Register Criteria 🔣 A 🔲 B [	□x C □ D
Criteria Considerations (Exceptions)	□C □D □E □F □G
Areas of Significance (enter categories from instruction: Agriculture	1012 1027
Architecture	
	Cultural Affiliation
Significant Person N/A	Architect/Builder Ernest Chipman
	Joseph Chipman
	Alva Hudson

State significance of property, and justify criteria, criteria considerations, and areas and periods of significance noted above.

The Chipman Potato House is eligible for nomination to the National Register of Historic Places as an excellent example of an architectural reflection of a broad historical trend, and as a significant architectural type. The potato house, as a functional type, relates to the Delaware Comprehensive Historic Preservation Plan's study III under the 1880-1940 period and is an example of that plan's property type 1B reflecting major economic and cultural trends relating to agriculture.

The broad historical pattern to which the potato house is directly linked is the modernization of agricultural practices in southern Delaware during the first half of the twentieth century including the emergence of truck farming, the growth of perishable produce crops, and the development of modern agricultural marketing. The growth of sweet potato cultivation in southern Delaware was one of the major manifestations of these changes in agricultural practices and crop choice. The potato house is the remaining physical evidence of a trend in Sussex County's agricultural history when the sweet potato was "king".

Sweet potato cultivation dominated the region particularly in the years between 1910-1940 and was one of the first crops to benefit from truck farming and modern agricultural marketing. The long (eight month) and multi-phased process of sweet potato production impacted the culture and economy of the rural community of Sussex County during the years of its prominence as one of the area's cash crops.

The potato house is significant as an architectural type. It was essential to the process of sweet potato production in both curing and storage capacities and

9. Major Bibliographical References	
Dalarrama Agmicultural Chatistica Historia 1	
<u>Delaware Agricultural Statistics</u> , Historical S Newark: University of Delaware, Agricultur	
newark. University of Delaware, Agricultur	at Experiment Station, 1976.
Hancock, Harold B. The History of Sussex Coun Committee, 1976.	ty, Sussex County Bicentennial
Herman, Bernard and Siders, Rebecca. The Dela Plan, prepared for the Delaware State Offi Preservation, 1987.	
Oral History Interviews with retired sweet pot Tapes with the Center for Historic Architectur	
Scharf, Thomas. <u>History of Delaware</u> , 1609-188	8, Philadelphia: L.J. Richards & Co., 1888.
	See continuation sheet
Previous documentation on file (NPS):	
preliminary determination of individual listing (36 CFH 67)	Primary location of additional data:
has been requested	State historic preservation office
previously listed in the National Register	Other State agency
previously determined eligible by the National Register	Federal agency
designated a National Historic Landmark	Local government
recorded by Historic American Buildings	University Other
Survey #	Specify repository:
Record #	
10. Geographical Data	
Acreage of property .46 acres (964 square feet)	
Acroage of property	
UTM References	
A 1 8 4 5 3 1 9 3 4 2 6 7 9 1 2 Zone Easting Northing	$B \ \ \ \ \ \ \ \ \ \ \ \ \ \ \ \ \ \ \$
Zone Easting Northing	Zone Easting Northing
C	
Tax Parcel Map #: 2-32-13, 47	See continuation sheet
Verbal Boundary Description	
The boundary for the site is a rectangle exten of the building on all sides.	ding ten feet from the roof line
	See continuation sheet
Boundary Justification	
The houndary is justifiable because this remin	ation asks for the soull house
The boundary is justifiable because this nomin of only the potato house. The property with w	
is not included in this nomination and therefo	
additional outbuildings/structures is not rele	
additional outballdings, structures is not lete	
	See continuation sheet
11. Form Prepared By	
name/title Judith Quinn	
organization Center for Historic Architecture & En	
street & number <u>Urban Affairs</u> , <u>University of Delaw</u>	
city or townNewark	state <u>Delaware</u> zip code <u>19716</u>

#### **United States Department of the Interior**National Park Service

### National Register of Historic Places Continuation Sheet

Section number	7	Page	1		CRS#-5873	

sliding doors characteristic in potato houses. This doorhas now been enlarged for tractor access but the sliding doors remain stored in the building. A second and third (attic) story loading door are also placed on the front gable end. Rear gable fenestration consists of first, second and third (attic) story windows. Lateral sides consist of two bays with two windows on first and second floors on the west elevation, and two second floor windows over a single window and side entry door on the east elevation. All windows and doors retain their original hinged shutters/hatches and hardware. In addition, windows on the lateral sides were originally glazed. Their six over six light window frames remain stored in the house. Glazed windows are an extraordinary feature in a potato house.

The building is of balloon frame construction with dimension cut lumber. A unique element in its structural system is the inclusion of four large samson posts which carry the major floor joists of second and third floors. These posts are mill cut posts measuring 6 by 6 (inches) and are capped by a trapezoidal cushion which in turn supports the overhead beam. Samson posts are generally found in more massive structures where additional support is required. Joseph and Ernest Chipman may have been imitating a structural device employed in their grist mill located just north of the potato house. The use of structural elements from the mill must remain purely speculative because the Chipman Mills were destroyed by fire in November, 1986.

The building's original narrow face, milled weatherboards are completely intact. Four layers of horizontal wood planking sheath the building. Insulating paper (red rosin) is still visible between the layers while sawdust and straw are packed around the interior brick chimney.

Like the fenestration, the plan of the Chipman Potato House is unique. The first and second floors do not follow the characteristic center aisle plan. Instead, intersecting partitions divided each (first and second) floors into four quadrants. Each quadrant contained at least three storage bins. Nailing patterns on overhead beams and floor boards indicate original placement

#### United States Department of the Interior National Park Service

## National Register of Historic Places Continuation Sheet

Section	number		Page	2
---------	--------	--	------	---

of the bins. A two and one half foot walk space on the inside perimeter of the building provided easy access to all bins. This plan is similar to that found in the Phillips Potato House (CRS# 6786)

The attic story was converted into a third functional storage floor. Its plan is a center aisle plan. The slated bins are intact. Eleven bins flank the west side of the aisle and ten flank the east side. They are narrow and rise to ceiling height. One whole identifying tag listing name of renter, rent charged, and number of bushels stored remains tacked to an attic story bin post. All the bins in the Chipman Potato House were numbered. Surviving numbers painted on bin end posts in the attic story establish that the house originally had fifty bins. The bins generally measure 9 by 3 feet.

The roof is a tin replacment for the original wood shingles. At the time the roof was replaced the exterior chimney stack was removed. The interior section of the chimney still stands in the north end of the building.

Originally the building was heated by two stoves. The main stove stood in the front of the house on the first floor and was connected by a tin stove pipe to the chimney in the opposite gable end. A second stove was located beside the chimney itself and was fired up in very cold weather. One of the original coal stoves survives in the building.

The Chipman complex is today dispersed. Originally it was the farm of the Chipman brothers and was run as a family business which included the farm, the Chipman Mills and a general store. According to Pauline Carmean, surviving daughter of Ernest Chipman, the potato house was largely the responsibility of her father though reportedly everyone was quite proud of building.

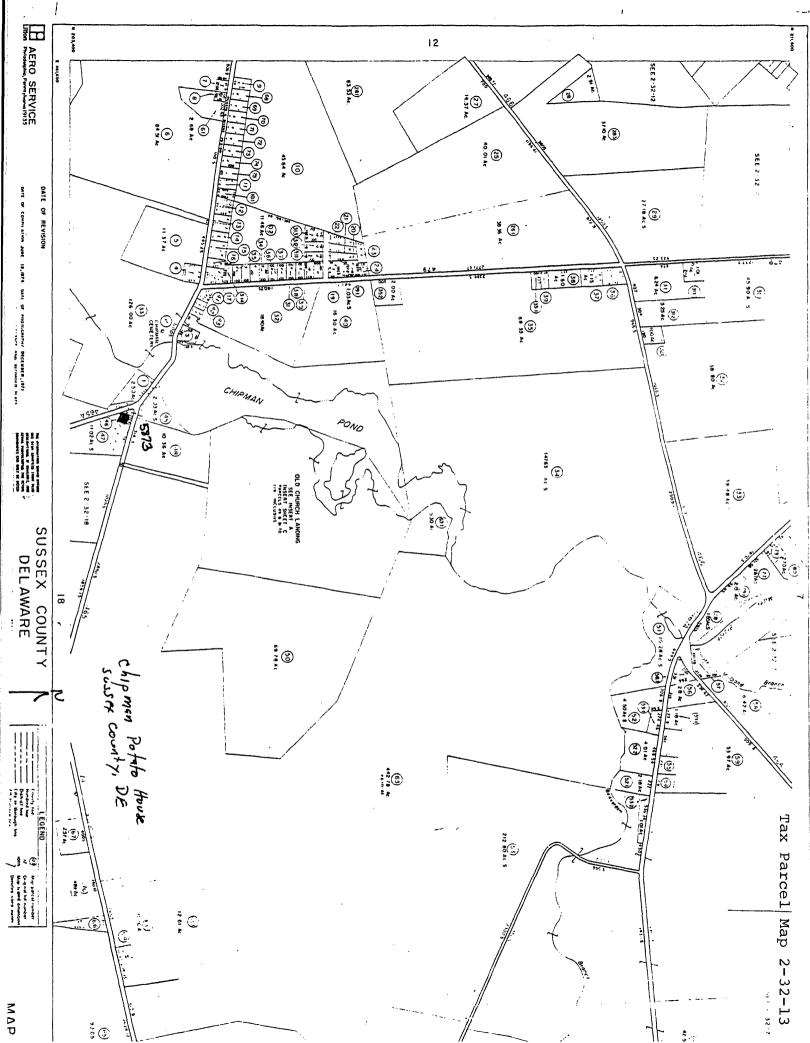
#### **United States Department of the Interior**National Park Service

### National Register of Historic Places Continuation Sheet

Section number	8	Page .	1	CRS#-5873

was developed as a distinct building type to provide the functional needs for a successful, saleable sweet potato crop. Potato houses share common construction elements and are recognizable on the landscape as belonging to this specific property type. The Chipman Potato House is an excellent example of the property type retaining elements characteristic of potato house construction and function. These elements include; multiple siding, tall and narrow proportions, interior chimney, window hatches, original coal stove, interior ventilation features, and extant storage bins.

The Chipman Potato House is an extraordinary example of this architectural type. Its exterior and interior conditions are unusually complete and intact. The fenestration of the building is unique while the plan and storage bin placement are likewise unusual. The cast iron stove, wooden bins, and identifying tags are rare manifestations of the overall function and production of the potato house. It is an important reflection of dominant agricultural and cultural trends in southwestern Delaware during the early 1900s, and an excellent example of architectural and aesthetic variation of the building type.



SOUTH ELEVATION

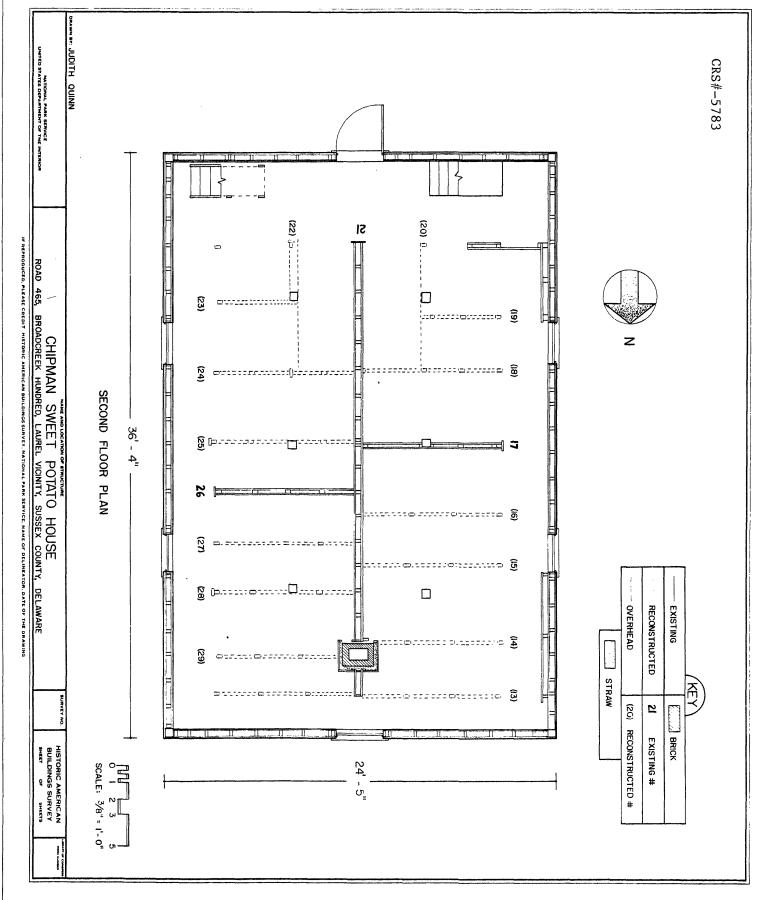
O 1 2 3 4 5 SCALE 1/4" = 1' - 0"

HISTORIC AMERICAN
BUILDINGS SURVEY
SHEET OF SHEETS

CRS#-5783 - 36'- 4" EARTH MISSING Ϋ́ EXISTING 24'-5"

NNIUD HTIQUE IN MAN

NATIONAL PARK SERVICE UNITED STATES DEPARTMENT OF THE INTERIOR



TRIM LIN