


- I. Emanuel Evangelical Lutheran Church (Hill Church)
- 2. Vicinity of Dubois, Indiana
- 3. Kay Anne Peake
- 4. 4-22-1985
- Indiana 15 Regional Planning Commission
  511 4th St., P.O. Box 70 Huntingburg, IN 47542
- 6. Front of Hill Church Camera facing Northwest
- 7. I OF 10



- I. Emanuel Evangelical Lutheran Church (Hill Church)
- 2. Vicinity of Dubois, Indiana
- 3. Kay Anne Peake
- 4. 4-22-1985
- 5. Indiana 15 Regional Planning Commission 511 4th St., P.O. Box 70 Huntingburg, IN 47542
- 6. View of Cemetery & north side of Church Camera facing south
- 7. 2 OF 10



- I. Emanuel Evangelical Lutheran Church (Hill Church)
- 2. Vicinity of Dubois, Indiana
- 3. Kay Anne Peake
- 4. 4-22-1985
- 5. Indiana 15 Regional Planning Commission 511 4th St., P.O. Box 70 Huntingburg, IN 47542
- 6. Front of Church & View of Schoolhouse through trees Camera facing Southwest
- 7. 3 OF 10



1. EMANUEL EVANGELICAL LUTHERAN CHURCH (HILL CHURCH)


5. INDIANA 15 REGIONAL PLANNING COMMISSION 511 444 St., P.O. Box 70 HUNTINGBURG, IN 47542 6. STEEPLE, CAMERA FACING UP

7. 4 of 10



- 1. EMANUEL EVANGELICAL LUTHERAN CHURCH (HILL CHURCH) 2. VICINITY OF DUBOIS, INDIANA 3. KAY ANNE PEAKE 4. 4-22-1985 5. INDIANA IS REGIONAL PLANNING COMMISSION 511 4th St, P.O. Box 70 HUNTINGBURG, IN 47542 6. DETAILED VIEW OF ENTRANCE DOOR
  - CAMERA FACING WEST

7. 5 of 10



- 1. EMANUEL EVANGELICAL LUTHERAN CHURCH (HILL CHURCH)
- 2. VICINITY OF DUBOIS, INDIANA
- 3. KAY ANNE PEAKE
- 4. 4-22-1985
- 5. INDIANA 15 REGIONAL PLANNING COMMISSION 511 4th St., P.O. Box 70 HUNTINGBURG, IN 47542
- 6. INTERIOR OF CHURCH, STANDING AT THE PULPIT CAMERA FACING EAST TOWARDS THE ENTRANCE
- 7. 60F 10



1. EMANUEL EUANGELICAL LUTHERAN CHURCH (HILL CHURCH) 2. VICINITY OF DUBOIS, INDIANA 3. KAY ANNE PEAKE 4. 4-22-1985 5. INDIANA 15 REGIONAL PLANNING COMMISSION 511 4th St., P.O. Box 70 HUNTINGBURG, IN 47542 6 INTERIOR OF CHURCH, CAMERA FACING WEST 7. 7 OF 10



- 1. EMANUEL EVANGELICAL LUTHERAN CHURCH (HILL CHURCH)
- 2. VICINITY OF DUBOIS, INDIANA
- 3. KAY ANNE PEAKE
- 4. 4-22-1985
- 5. INDIANA IS REGIONAL PLANNING COMMISSION 511 444 St., P.O. BOX 70 HUNTING BURG, IN 47542

6. CHURCH BELL, CAMERA FACING UP

7. 8 of 10



- 1. EMANUEL EVANGELICAL LUTHERAN CHURCH (HILL CHURCH)
- 2. VICINITY OF DUBOIS, INDIANA
- 3. KAY ANNE PEAKE
- 4. 4-22-1985
- 5. INDIANA IS REGIONAL PLANNING COMMISSION 511 4th St, P.O BOX 70 HUNTINGBURG, IN 47542
  - 6. SCHOOL HOUSE, CAMERA FACING NORTHEAST



- 1. EMANUEL EVANGELICAL LUTHERAN CHURCH (HILL CHURCH)
- 2. VICINITY OF DUBOIS, INDIANA
- 3. KAY ANNE PEAKE
- 4. 4-22-1985
- 5. INDIANA IS REGIONAL PLANNING COMMISSION 511 4th St., P.O. BOX 70 HUNTINGBURG, IN 47542

6. INTERIOR OF SCHOOL HOUSE, CAMERA FACING EAST

7. 10 OF 10



## I. PARSONAGE, EMANUEL EVANGELICAL LUTHERAN CHURCH (HILL CHURCH)

2. NEAR DUBOIS, IN

3. EMIL SCHIPP

4. 9/1989


5. INDIANA 15 REGIONAL PLANNING COMMISSION

6. FRONT VIEW, CAMERA FACING SOUTHWEST






- I. BARN WITH IVY, EMANUEL EVANGELICAL LUTHERAN CHURCH (HILL CHURCH)
- 2. NEAR DUBOIS, IN
- 3. EMIL SCHIPP
- 4. 9/1989
- 5. INDIANA 15 REGIONAL PLANNING COMMISSION 6. FRONT VIEW, CAMERA FACING SOUTHWEST
- 7. #月12



- I. OUTHOUSES, EMANUEL EVANGELICAL LUTHERAN CHURCH (HILL CHURCH)
- 2. NEAR DUBOIS, IN
- 3. EMIL SCHIPP
- 4. 9/1989
- 5. INDIANA 15 REGIONAL PLANNING COMMISSION
- 6. FRONT AND SIDE VIEW, CAMERA FACING SOUTHWEST

7. # 13



- I. GARAGE, EMANUEL EVANGELICAL LUTHERAN CHURCH (HILL CHURCH)
- 2. NEAR DUBOIS, IN
- 3. EMIL SCHIPP
- 4. 9/1989
- 5. INDIANA 15 REGIONAL PLANNING COMMISSION
- 6. FRONT AND SIDE VIEW, CAMERA FACING NORTHEAST
- 7. # 1/16 14