Form KHC1985-2 Page 1 of 4 pages

Adams House

Other Names:

Historic Site

6. Owner's Name:

8. Evaluation:

Nat.Register

None

5. Location:

3.

KENTUCKY HISTORIC RESOURCES

3352 DEC 2 9 1989

Mercer

Resource # Me-146

County

9 ſ

Individual Inventory Form

1. Name of Resource: 16. Date: Original Building 1790-1810 2. Original Owner: Addition Joseph Adams 17. Style: Architect/Builder: Unknown 4. Prehistoric Site Building Object 18. Х Structure Other Van Arsdell Pike Dogtrot Robert Christerson [P] 7. Owner's Address: Van Arsdell Pike LOR Salvisa, Kentucky 24. Exterior Material: Weatherboard N 9. Recognition & Date: Nat.Landmark Local Landmark Stone HABS/HAER 26. Major Alterations: KY Inventory 1982 Highway Marker Moved/Rebuilt **KY Landmark Certificate** Additions

ſ

2

10. N.R.Status & Date:		
11. N.R.Group:		
District Name:	Ι]
Mult.Resource Area: Mercer Co.]]
Thematic Name:]]
12. Historical Theme:		
Primary: Architecture	[0	30]
Secondary: Art	[04	40]
Other:	I	1

13. Statement of Significance:

See Attached.

Settlement Vernacular [2 V 19. No. of Stories: One and one-half [1 5 20. Original Floor Plan: [DT] 21. Single Pile X Double Pile N.A. 22. Roof Form & Material: Original Gable/asbestos Not Original Х 23. Structural Material: Ţ W 25. Foundation Material: [S None X Other 27. Special Features: Interior walls painted in w<u>atermelon pattern</u> 28. Outbuildings: None ſ 29. **Original Function:** Single family dwelling [01A] 30. Present Use: <u>Single family dwelling</u> [01A] 31. Condition: Fair 32. Endangered: Yes No 33. Attach Photos:

Roll: Photo Nos:

1

No. of Slides:



15. Source	of hist	orical	informatio	n and/or contac	t
person:	KHC	form	: Clay	Lancaster,	198

37.	New Survey		Re	survey	<u></u>
36.	Date: 1986				
35.	Organization:	Lap	ndmark_	Assoc	iation
34.	Prepared by:	Η.	Powel1	& F.	<u>Keightly</u>

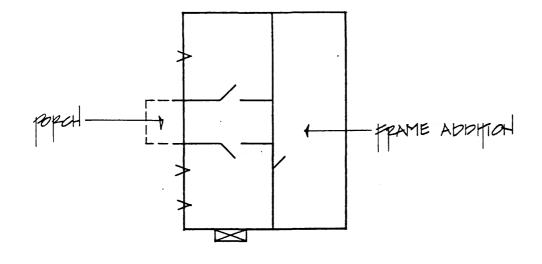
14. History:

KENTUCKY HISTORIC RESOURCES Individual Inventory Form

Resource # Me-146

38.	UTM Point of Primary Building: Quadrant: <u>McBrayer</u>	Zone	Easting <u>682420</u>	Northing 4194740		G.I.S. Mod. Coordi.Accuracy] []
41.	UTM Points of Boundary (for N. R A.	. eligibl	I					
	B. C	·	E			·	<u> </u>	
42.	Total Acreage in Present Property	y:	_	age included in p	ropose	d N.R. bou	ndary:	ndary:

44. Site Plan (and boundary description and justification for N.R. sites):



45. Description and House Plan:

According to an analysis of the Adams House done by Clay Lancaster in 1982, the original portion of the dwelling consists of the eastern two bays which have the exterior stone chimney. Ιt was a two-story hall with six over six windows. The interior of this section has beaded beams in the ceiling and an enclosed straight flight of stairs to the second story. The wooden vertical sheathing on the interior of the room has watermelon pattern painted on walls. One wall has building painted on it which resembles the early state capitol. There is a loft above. A similar room was added to the west across an eight foot hall. Hallway or dogtrot is open to the loft where the hewn logs can readily be seen.

14. History

Joseph McAfee sold Joseph Adams 239 acres for 60 pounds in 1792. Joseph Adams moved to Franklin County and sold the property to his son Martin Adams in 1700 Lancaster speculates that the son built the second section.

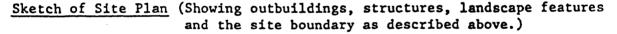
Page 3 of 4

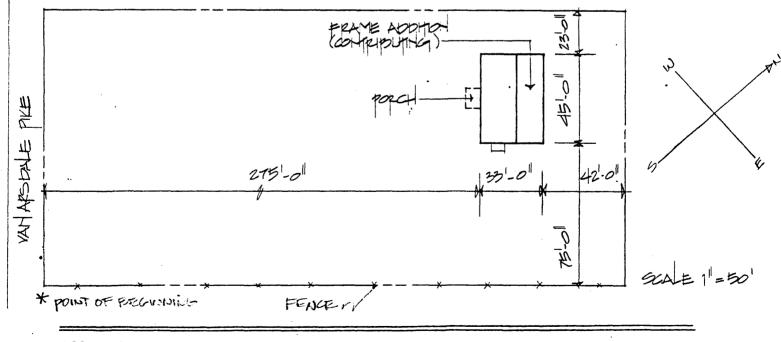
KENTUCKY HISTORIC RESOURCE INVENTORY SUPPLEMENT BOUNDARY AND LOCATION INFORMATION

Historic Property Name	Joseph	Adams H	ouse	Site #	<u>Me-146</u>
Multiple Resource/Thematic					
U.T.M. Coordinates - List m					
A		D			
B		E			
C		F			
Verbal Boundary Description	l	Acreage	1	. 15	

From a point in the north right of way of Van Arsdale Pike; then west 143 feet to a point; then north 350 feet to a point; then east 143 feet to a point; then south 350 feet to the point of beginning.

The point of beginning is 275 feet south and 75 feet east of the southeast corner of the building.





Official Courthouse Property Reference:

Page 4 of 4

Continuation Sheet: Me-146 Joseph Adams House

Significance Statement

The Adams House is significant under Criterion C for the early nineteenth century as an example of the dogtrot house form made of hewn logs. It is also significant for the interior ornamentation of hand painted watermelon pattern on the walls.

Verbal Boundary Justification

The boundary was chosen arbitrarily using Van Arsdale Pike as the southwestern boundary to preserve the setback from the road. The other boundary lines were chosen to provide a setting for the house.

The boundary contains one contributing building.