Form KHC1985-2

Page 1 of 5 pages

DEC 2 9 1988

3356

KENTUCKY HISTORIC RESOURCES Individual Inventory Form Resource # Me-129 Mercer County

1.	Name of Resource:			
	Boise House			
2.	0			
	Robert Boise			
3.	Other Names: Fountain Blue			
4.	Prehistoric Site Building X Object			
	Historic Site Structure Other			
5.	Location: north side of Bohon Road			
	east of Salt River			
6.	Owner's Name:			
	L. N. Votaw [P]			
7.	Owner's Address:			
	1383 Bohon Rd.			
	Harrodsburg, Ky. 40330			
8.	Evaluation:			
9.	Recognition & Date:			
	Nat.Landmark Local Landmark			
	Nat.Register HABS/HAER			
	Highway Marker KY Inventory 1970			
	KY Landmark Certificate 1971			
10.	N.R.Status & Date:			
11. N.R.Group:				
	District Name: []			
	Mult.Resource Area: Mercer Co. []			
Thematic Name: []				
12. Historical Theme:				
Primary: Architecture [030]				
	Secondary: []			
	Other: []			
13. Statement of Significance:				

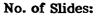
16.	Date:	
	Original Building 1817 Addition	
17.	Style:	
	Féderal	[2]] []]
18.	Architect/Builder:	
	Unknown	
19.	No. of Stories:	
$\frac{15.}{20.}$	Original Floor Plan:	<u> </u>
20.		
01	Central Hall	[CP]
21.	Single Pile Double Pile X	N.A.
22.		iginal
	gable/asbestos Not Or	iginal
23.	Structural Material:	
	Brick	[B]
24.	Exterior Material:	[B]
	Brick : Flemish bond	[]
25.	Foundation Material:	
	Stone	[s]
26.	Major Alterations: None	
		removal of
	Additions to northeast wi	ng porch
27.	Special Features:	ng poren
	None	
28.	Outbuildings:	·
20.	-	r 1
29.	None Original Function:	- <u> </u>
43.		
30.	Single family dwelling Present Use:	[01A]
30.		F
0.1	Single family dwelling	[01A]
31.	Condition:	
	Fair	
.32.	Endangered:	Yes
		No X
33.	Attach Photos:	

14. History: Fountain Blue was built on land included in one of the first five land claims filed for Ky. The land claim was filed in 1773. The home was sited on the 1876 Beers Map for the county as belonging to J. M. Forsythe. Later, in the 1890's, it belonged to Aaron Hogue Alexander.



Photo Nos:

Roll:







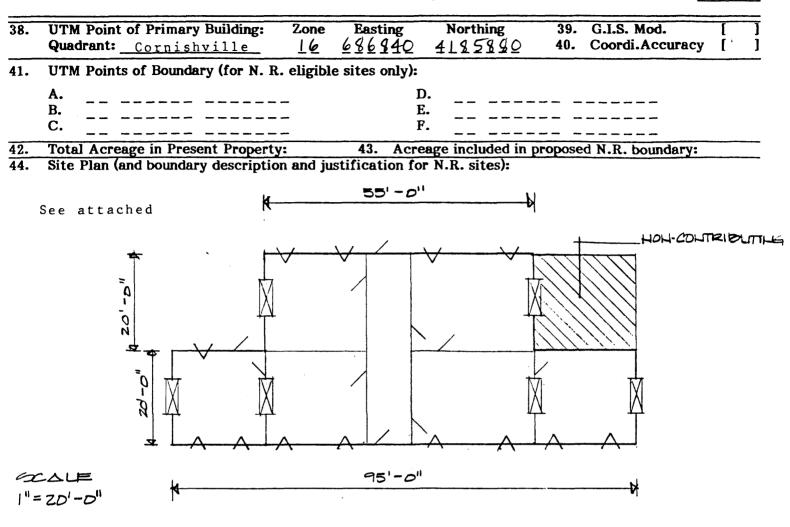
15. Source of historical information and/or contact 34	Prepared by: Keightley/H. Powell
person: KHC form: Clay Lancaster, 19813;	Organization:Harrodsb/Mercer Co. L. A.
Chinn and Conover: Through 200 Years, $\overline{36}$	Date: 1986
p. 174. 3 7	New Survey Resurvey X

Form KHC1985-2

Page 2 of 5 pages

KENTUCKY HISTORIC RESOURCES Individual Inventory Form

Resource # Me-129



45. Description and House Plan:

Fountain Blue is a one-and-one-half story brick residence. The main block of the house is five bays, flanked on either side by one-room, two-bay wings. The floor plan of the main structure is central hall, two rooms deep. Brick chimneys are placed on the interior in the gable ends. The foundation is dry-laid stone. The exterior doors into the central hall are arched as is the mid-point of the central hall. Windows are 6/6. Interior woodwork is attributed to Matthew Lowery. It retains a beaded chairrail, six-panel doors, rosetts in the door frames, and some of the mantels. The front porch has been removed and not replaced. A one-room brick addition has been built onto the wing on the northeast side.

The one-room addition on the east side of the house does not compromise the site's integrity. The room was added to the back or north side of the house and does not alter the roofline or major facade of the house. The essential propertions of the house are retained as are the view of the house or the approach from the main road. Its setting seems undisturbed from the south side of the house.

Me-129

Page 3 of 5













Page 4 of 5 KENTUCKY HISTORIC RESOURCE INVENTORY SUPPLEMENT BOUNDARY AND LOCATION INFORMATION

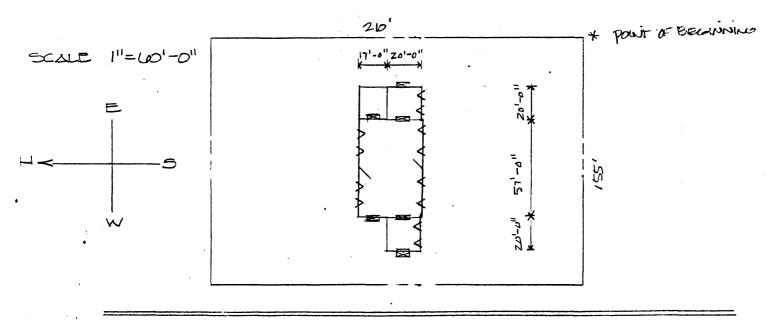
Historic Property Name	Fountain Blue	Site #9
Multiple Resource/Themati	c Nomination Title MER	CER COUNTY MRA
U.T.M. Coordinates - List	multiple UTMs if proper	ty is ten or more acres.
A	D	
B	E	
C	F	
Verbal Boundary Descripti	on Acreage	. 7 5

From the southeast corner of the house, the point of beginning is 30 feet east and 100 feet south. From the point of beginning, then west 155 feet to a point; then north 210 feet to a point; then east 155 feet to a point; then south 210 feet to the point of beginning.

The boundary includes all the elements which contribute to the domestic space.

The nominated area contains one contributing building.

Sketch of Site Plan (Showing outbuildings, structures, landscape features and the site boundary as described above.)



Official Courthouse Property Reference:

Page 5 of 5

Continuation Sheet: Me-129 Boyle or Boise House (Fountain Blue)

Significance Statement

The Boyle House is significant under Criterion C for the period 1817 as an example of a double-pile central passage plan, with flanking one room pavilions ornamented with elements from the Federal style including Flemish bond brickwork, fanlight over the central entrance, reeded window and door frames with rosettes, and beaded chair rail.

Verbal Boundary Justification

The boundary was chosen arbitrarily to provide a minimal setting for the house. On the north, the boundary excludes modern farm buildings. On the east, the boundary excludes a modern residence.

The boundary contains one contributing building.