


Macondray Lane (Sketch Map No. 11) Russian Hill/Macondray Lane District San Francisco. CA photo Carol Ann Rogers, February 1987 negative 151-5 with consultant

View looking east from Jones Street, on left No. 9 Photo 1 of 19




Macondrav Lane (No. 11) Russian Hill/Macondray Lane District San Francisco, CA photo Carol Ann Rogers, April 1987 negative 155-24 with consultant Near west end of lane looking east, 74 Macondray in foreground

Photo 2 of 19




Macondray Lane Cliff Russian Hill/Macondray Lane District San Francisco. CA photo Carol Ann Rogers, February 1987 negative 151-4 with consultant Right-of-way looking southeast from No. 18, in background No. 6 (left) & 7 Photo 3 of 19



View along Macondray Lane Russian Hill/Macondray Lane District San Francisco, CA photo Dana Sottile, January 1987 negative 147-7 with consultant From left No. 16, 15, 14; looking east along Macondray

Photo 4 of 19



Macondray Lane (No. 11) Russian Hill/Macondray Lane District San Francisco. CA photo Carol Ann Rogers, April 1987 negative 155-22 with consultant View looking south and uphill from No. 14;

Photo 5 of 19

in background No. 5 (left). No. 6



Macondray Lane (No. 11) Russian Hill/Macondray Lane District San Francisco, CA photo Carol Ann Rogers. April 1987 negative 155-6 with consultant

negative 155-6 with consultant


Near east end of lane, looking east toward
out-of-district house across Taylor Street

Photo 6 of 19




Aerial view, Green Street
Russian Hill/Macondray Lane District
San Francisco, CA
photo J. Nielsen Rogers, February 1987
negative 149-33 with consultant

From left: No. 7, 6, 5, 4, looking northeast from 999 Green Street Photo 8 of 19



Charles Lux Lewis House (Sketch Map No. 4) Russian Hill/Macondray Lane District San Francisco, CA photo Lothers & Young, 1924 from Architect & Engineer, May 1925:76 negative with San Francisco Archives. San Francisco Public Library

West elevation, looking northeast Photo 9 of 19



Russian Hill/Macondray Lane District San Francisco. CA photo Dana Sottile, January 1987 negative 147-2 with consultant

Charles Lux Lewis House (Sketch Map No. 4)

From left: Sketch Map No. 5, 4, & 2, looking northeast from south side of Green Street Photo 10 of 19



Edward A. Huber House (Sketch Map No. 7) Russian Hill/Macondray Lane District San Francisco, CA photo Carol Ann Rogers negative 154-18 with consultant Facade, front garden & carports (No. 6 at left) looking north from Green Street Photo 11 of 19



THIS PRINT MAY NOT BE USED WITHOUT WRITTEN PERMISSION FROM THE PROTEGRAPHIC ARCHIVES, CALIFORNIA HISTORICAL SOCIETY LIBRARY; 2099 PACIFIC AVENUE; SAN FRANCISCO, CA 94109-2896

SF-Macondray Lane FN-28321

View at Jones and Macondray
Russian Hill/Macondray Lane District
San Francisco, CA
photographer unknown, c.1910
courtesy California Historical Society, San
Francisco

negative FM-28321 with California Historical Society, San Francisco

From left: No. 10 roof, No. 11, 17, 15, 14, looking northeast from west side of Jones Street
Photo 12 of 19



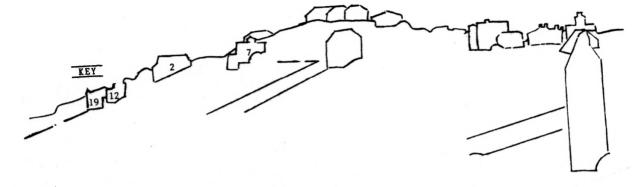
Russian Hill/Macondray Lane District San Francisco, CA photo Carol Ann Rogers, February 1987 negative 154-23 with consultant From left: No. 10, 9, 8 and out-ofdistrict, looking southeast from

Jones and Union Streets

Jones Street View

Photo 13 of 19





IF REPRODUCED CREDIT SAN FRANCISCO ARCHIVES

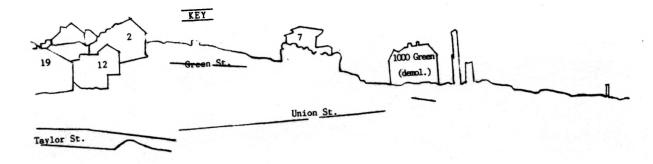
Survivors after 1906 fire
Russian Hill/Macondray Lane District
San Francisco, CA
photographer unknown, 1906
Courtésy San Francisco Archives
negative 3801 at San Francisco Archives,
San Francisco Public Library

Looking southeast from near Hyde & Union.

Key shows Sketch Map No.

Photo 14 of 19





"IF REFRODUCED CREDIT SAN FRANCISCO ARCHIVES

Survivors after 1906 fire
Russian Hill/Macondray Lane District
San Francisco, CA
photographer unknown, 1906
courtesy San Francisco Archives
negative 186 at San Francisco Archives, San
Francisco Public Library

Looking southwest from near Greenwich & Taylor. Key shows Sketch Map No. Photo 15 of 19



Maloney-Cadenasso Flats (No. 12) Russian Hill/Macondray Lane District San Francisco, CA photo Dana Sottile, January 1987 negative 147-6 with consultant


Facade detail, looking south from Macondray
Lane
Photo 16 of 19



Hans H. Christiansen-J. Mora Moss House Russian Hill/Macondray Lane District San Francisco, CA photo Anne Bloomfield, January 1984 negative 22-7 with consultant

South & east elevations, looking northwest from Green Street right-of-way Photo 17 of 19

Demolished June, 1987



J. Mora Moss Apartments (No. 1)
Russian Hill/Macondray Lane District
San Francisco, CA
photo Carol Ann Rogers, February 1987
negative 150-36 with consultant

South & west facades at courtyard, looking north from Green Street right-of-way Photo 18 of 19

Demolished June, 1987



Green Street Steps Russian Hill/Macondray Lane District San Francisco, CA photo Dana Sottile, January 1987 negative 148-21 with consultant

Green Street right-of-way, looking east toward Taylor Street

Photo 19 of 19