

Imlaystown, Upper Freehold Twp., Monmouth Co., Credit: Robert Zion, Zion & Breen Assoc., Inc August, 1982 View south from Rt. 526 looking into district;

3s 8, 9, and 21 are at left

Imlaystown Historic District



Imlaystown Historic District Imlaystown, Upper Freehold Twp., Monmouth Co. Credit: Robert Zion, Zion & Breen Assoc., Inc August 1982

View south on Imlaystown-Davis Station Road from north end of district. L-R #'s 2, 3, 26-33
Photo 2



Imlaystown Historic District
Imlaystown, Upper Freehold Twp., Monmouth Co.
 NJ
Credit: Robert Zion, Zion & Breen Assoc Inc,
 August 1982

View north of west side of Imlaystown-Davis
Station Road, north end of district.
L-R #'s 31-34.
Photo 3



Imlaystown, Upper Freehold Twp., Monmouth Co., Credit: Robert Zion, Zion & Breen Assoc. Inc. August 1982 View north of west side of Imlaystown-Davis Station Road, near center of district.

L-R #'s 26 (part), 27-30 (part)

Imlaystown Historic District



Imlaystown Historic District Imlaystown, Upper Freehold Twp., Monmouth Co., Credit: Henry White for Zion & Breen Assoc.. November 1982 View south of west side of Imlaystown-Davis Station Road, near center of district.

L-R #'s 23 (part), 24-29



Imlaystown Historic District Imlaystown, Upper Freehold Twp., Monmouth Co., Credit: Henry White for Zion & Breen Assoc., November 1982 View south across dam from mill; pond is to left. Building is #11. Photo 6



Imlaystown, Upper Freehold Twp., Monmouth Co., Credit: Henry White for Zion & Breen Assoc., November 1982 View north across dam on Imlaystown-Davis Station Road. Flanking road are mill


(L, #21) and former municipal building

Imlaystown Historic District

1. t-



Imlaystown Historic District Imlaystown, Upper Freehold Twp., Monmouth Co. Credit: Robert Zion, Zion & Breen Assoc. Inc. August 1982 View northwest at center of district. L-R #'s 24, 25, 26, 27 (part), 7 (part)



Imlaystown Historic District Imlaystown, Upper Freehold Twp., Monmouth Co., Credit: Robert Zion, Zion & Breen Assoc. Inc. August 1982 View northeast of #1 Photo 9




Imlaystown Historic District Imlaystown, Upper Freehold Twp., Monmouth Co., N.T Credit: Henry White for Zion & Breen Assoc. November 1982

View northeast of #2



Imlaystown Historic District Imlaystown, Upper Freehold Twp., Monmouth Co. Credit: Henry White for Zion & Breen Assoc.

November 1982 View southeast of #3.



Imlaystown Historic District Imlaystown, Upper Freehold Twp., Monmouth Co. Credit: Henry White for Zion & Breen Assoc. November 1982 View east of #4.



Imlaystown Historic District Imlaystown, Upper Freehold Twp., Monmouth Co. Credit: Henry White for Zion & Breen Assoc. November 1982 View east of #5.



Imlaystown Historic District Imlaystown, Upper Freehold Twp., Monmouth Co. N.T Credit: Robert Zion, Zion & Breen Assoc., August 1982 View southeast of (L-R) #'s 6. 7. Photo 14



Imlaystown Historic District Imlaystown, Upper Freehold Twp., Monmouth Co. Credit: Henry White for Zion & Breen Assoc. November 1982

View northeast of #7. Left facade also visible in Photo 14.



Imlaystown Historic District Imlaystown, Upper Freehold Twp., Monmouth Co Credit: Henry White for Zion & Breen Assoc. November 1982

November 1982
View northwest of #8.



Imlaystown Historic District Imlaystown, Upper Freehold Twp., Monmouth Co. Credit: Robert Zion, Zion & Breen Assoc., Inc. August 1982 View southeast of #9 Photo 17



Imlaystown Historic District Imlaystown, Upper Freehold Twp., Monmouth Co. Credit: Robert Zion, Zion & Breen Assoc., Inc. August 1982 View southeast of #10. Mill pond visible at right, part of #9 to left. Photo 18




View south of #11.



Imlaystown Historic District Imlaystown, Upper Freehold Twp., Monmouth Co. Credit: Henry White for Zion & Breen Assoc. November 1982 View southeast of #12: note door surround. cornice brackets.



View northeast of #12.





Imlaystown Historic District Imlaystown, Upper Freehold Twp., Monmouth Co.

Credit: Henry White for Zion & Breen Assoc. November 1982

View northeast of #15. Photo 23



Imlaystown Historic District Imlaystown, Upper Freehold Twp., Monmouth Co. Credit: Henry White for Zion & Breen Assoc. November 1982 View northwest of #16; #17 partly visible at

right.



View west of #17.



Imlaystown Historic District
Imlaystown, Upper Freehold Twp., Monmouth Co.
NJ

Credit: Henry White for Zion & Breen Assoc.

November 1982

View west of #18.





Imlaystown Historic District
Imlaystown, Upper Freehold Twp., Monmouth Co.
NJ

Credit: Henry White for Zion & Breen Assoc.
November 1982

View northwest of #20.
Photo 28



View west (along north bank of mill pond) of #21.
Photo 29



View southwest of #22; part of #21 visible at left.
Photo 30



Imlaystown Historic District Imlaystown, Upper Freehold Twp., Monmouth Co., NJ Credit: Henry White for Zion & Breen Assoc. November 1982 View southwest of #23. Photo 31



View west of #24.



November 1982

View west of #25; #26 partially visible to right

Photo 33



November 1982 View west of #26; #27 to right.



Imlaystown, Upper Freehold Twp., Monmouth. Co.

Imlaystown Historic District

Credit: Henry White for Zion & Breen Assoc. November 1982

View southwest of #27. Photo 35



Imlaystown Historic District
Imlaystown, Upper Freehold Twp., Monmouth Co.
NJ

Credit: Henry White for Zion & Breen Asses

November 1982
View northwest of #28.



Imlaystown Historic District
Imlaystown, Upper Freehold Twp., Monmouth Co.
 NJ
Credit: Henry White for Zion & Breen Assoc.

November 1982 View northwest of #29, #30 at right.



Imlaystown Historic District Imlaystown, Upper Freehold Twp., Monmouth Co. Credit: Henry White for Zion & Breen Assoc. November 1982 View west of #30. Photo 38



Imlaystown Historic District Imlaystown, Upper Freehold Twp., Monmouth Co. Credit: Henry White for Zion & Breen Assoc. November 1982

View northwest of #31; compare porch to #'s 5 and 20, note 3-story rear ell.

Photo 39



Imlaystown Historic District Imlaystown, Upper Freehold Twp., Monmouth Co. Credit: Henry White for Zion & Breen Assoc. November 1982 View northwest of #32; #33 to right.



Imlaystown Historic District Imlaystown, Upper Freehold Twp., Monmouth Co. Credit: Henry White for Zion & Breen Assoc. November 1982

View northwest of #33; #34 to right.



Imlaystown Historic District Imlaystown, Upper Freehold Twp., Monmouth Co. Credit: Henry White for Zion & Breen Assoc. November 1982

View northwest of #34; part of #33 visible to left.



Imlaystown Historic District
Imlaystown, Upper Freehold Twp., Monmouth Co., NJ
Credit: Dept. of Conservation and Economic Development
Division of Parks, Forestry and Recreation,
Bureau of Parks
February 1968

View: Aerial view looking west from above mill pond. Imlaystown-Davis Station Road is at center, parallel to horizon and crossing dam; Imlaystown-Red Valley Road enters frame at lower right. Rt. 526 and Allentown are in upper right corner. At extreme left center is #20; at right of dam are former mill, former store, former municipal building (behind conifers) and former hotel (#'s 21, 22, 10, and 9). House with barns at right center (between Imlaystown-Davis Station Road and photographer is Imlay House, #8. Across Imlaystown-Red Valley Road from it (and east of the former hotel), two houses are shown; the one nearer the former hotel has since been replaced by a new house. At extreme right, #34, facing camera, is last building shown; #1 is just out of frame. Character of land surrounding district, and contrast between district and environs, is clearly distinguishable.



View E on Red Valley Road from vicinity of #'s 8 and 9. Modern house and area beyond it are outside district boundary.



View NW across Route 526 at north edge of district; both buildings are outside boundary. Low area (former location of Buck Hole Pond) is beyond trees at right. Route 526 is strong man-made boundary.



View W on Route 526 from a point east of village; church (#1) and field at L are in district, metal building and store on R are not. Buck Hole Brook culvert is at dip in road.



View SW of boundary area east of #9, taken from Route 526. District boundary is to right of (and excludes) modern house; house to L of it is also excluded.