National Register of Historic Places Inventory—Nomination Form

For N	PS use on	NUN I	2 198	4
recei	ved			
		NO		
GRIE	entered	nu.	/ 1	1.54

Continuation sheet McClellan Heights District

Item number

8G

Page 1

McClellan Heights Historic District

Description:

McClellan Heights is located on the eastern edge of the City of Davenport, between the village of East Davenport (listed in National Register in 1979) and the west city line of Bettendorf. Occupying some 400 acres, McClellan Heights is a residential area of over 400 dwellings, most built between about 1905 and 1940. The land is rather irregular, with hills and ravines characteristic of other sections of the city, particularly the Hamburg, Fulton Addition, and LeClaire Reserve. However, unlike these older areas of Davenport, McClellan Heights is laid out in such a way that streets tend to follow the topography. The result is a system of winding roads and numerous odd-shaped lots, the latter particularly noticeable in the lower portion of the district. The main road through the district is McClellan Boulevard, which extends from River Drive on the south to Middle Road at the north, and is marked by median strips its entire length.

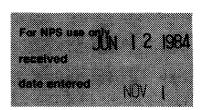
Other streets branch off in a dendritic pattern
west to Jersey Ridge Road or east into the neighboring city of Bettendorf.

Throughout most of the district, the houses are uniformly set back and even ly spaced, although the setback varies from street to street, and often from one side to another. Along roads that follow ravines, the houses are set high above street level along ridge crests. In a significant number of cases, bank construction has been utilized to take advantage of the topography and to provide additional floor space — often for basement garages. Much of the district is heavily wooded, particularly in the southern portion. Where streets follow ridges, the ravines to either side (behind the houses) are also left wooded in most cases.

McClellan Heights was developed from south to north, a pattern clearly reflected in the age of its residences. The district began as a rather exclusive suburb, among the first houses being four very large mansions, built just before World War I, that overlook the Mississippi River from Wood and Nichols lanes. Soon, however, the area became a popular address for middle- and upper-middle-class Davenport families, and over the next 20 years McClellan Heights experienced intensive development.

The resulting residential district is to a high degree a microcosim of American domestic architecture from the First to the Second World War. Most are 1-1/2 or 2 stories, with construction materials including frame, facebrick, stucco, concrete and half-timber. While some houses are self-conscious attempts to recreate past architectural styles, many exhibit

National Register of Historic Places Inventory—Nomination Form



Continuation sheet

McClellan Heights District Item number

8G

Page 2

a free-form eclecticism characteristic of their time. Major styles represented include Craftsman, Prairie, Tudor, Mediterranean, English Period revivals, and the American colonial revivals: Georgian, New England, and Dutch. The "American foursquare" is also present, along with a lower-profiled version incorporating assorted features of various styles.

The boundaries of the McClellan Heights district are the eastern Davenport city line, East River Drive and E. 11th Street on the south, Jersey Ridge Road on the west, and East Street and Middle Road on the north. These boundaries represent the effective limits of the Heights' naturalistic layout, which in large part does not allow any rational delineation of any smaller land area. Although most of the individually significant properties are located in the lower portions of the district, the Heights' very special sense of time and place is strongly evident throughout the area. Properties in the district have been rated A (of individual importance), B (contributing), or C (intrusive). All buildings built after 1934 have been automatically catagorized as non-contributing structures or "C".

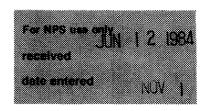
Significance

The McClellan Heights district is significant in the following respects:

1. It represents a form of urban land subdivision that was a notable departure from traditional patterns in Davenport. From the original town plat of 1833, Davenport followed the common midwestern rectangular grid pattern, oriented firmly to the points of the compass, that was imposed upon the landscape regardless of terrain or natural boundaries. While this system proved efficient for land sale, it was not always so with regard to land use. Beyond the flat floodplain of the Mississippi, the land was marked by bluffs, hills and narrow ravines. Superimposition of the grid system in these areas of Davenport produced lots with awkward siting and required expensive cutting of streets through natural landforms.

Not until the first subdivisions in McClellan Heights were laid out in 1906 was this traditional pattern altered. Deriving from the work of 19th century landscape architects such as Fredrick Law Olmstead, McClellan Heights was laid out in plat after plat according to principles of terrain utilization, in which streets followed natural contours, running along ravines or around hills, rather than cutting arbitrarily across them. The program was particularly effective in lower McClellan Heights, where the rugged attractiveness of the landscape was enhanced, rather than ignored.

National Register of Historic Places Inventory—Nomination Form



Continuation sheet McClellan Heights District

Item number

8G

Page

3

It contributed significantly to an almost parklike setting, in the tradition of Olmstead and Davenport's own Fejervary and Vander Veer parks; but in McClellan Heights, residents were able to live "within" the park, rather than around it. The theme was further emphasized through street names such as Edgehill, Crestwood, Forest, Wood Lane, and Hillcrest, which suggested various characteristics of the landscape.

2. The district comprises, in effect, a catalog of mainstream domestic architectural styles and influences for the 20th century before World War II. Until very recent years, this aspect of American architecture has been relatively ignored, and thus has not benefited from the attention architectural historians have given to earlier periods and the Modern movement. This lack of professional interest has been reinforced by popular attitudes that attribute a quality of significance to age and to the relatively rare. The fact that there seems to be "so much" early 20th century domestic architecture in American cities and towns has been seen as proof that such architecture is unimportant -- when on the contrary its very ubiquity is testament to its importance in the society of its time and its contribution to the character of so many communities.

In this regard, McClellan Heights offers an excellent opportunity to observe major trends in domestic architecture of the period, and its recognition may serve to enhance public appreciation of those characteristics.

Several important influences are seen in the architecture of McClellan Heights. The rising prosperity and increase in size of the middle class in early 20th century Davenport led to extensive new residential construction in new areas of the city. Increased use of prefabrication and standardization had its effect on costs, bringing new houses within the range of many families. Architects produced pattern books as well as custom designs, and would-be home builders had numerous catalogs from which to choose, produced by area firms such as Gordon-Van Tine of Davenport, and Huttig of Muscatine, as well as Sears Roebuck, Radford, and other nationwide promoters.

House design in Davenport began to undergo important changes at the turn of the century. There was increasing emphasis on functionalism, growing out of the Craftsman and Prairie idioms, that was expressed in more open plans and more efficient utilization of space. This functionalism was also expressed in rejection of applied ornament in favor of a more straightforward use of materials, and a tendency to let materials and construction techniques stand as decorative elements in themselves. In addition, the traditional front porch or veranda was gradually abandoned,

- };

National Register of Historic Places Inventory—Nomination Form

For NPS tree only
JUN | | 2 | 1984
received
date entered

Continuation sheet McClellan Heights District Item number

8G

Page L

replaced with a small stoop, or omitted altogher, and patios to the side or rear became more commonplace. The growing influence of the automobile was also evident in the design of garages to match houses, and also in incorporation of garages directly into the plans of houses themselves.

In contrast to the verticality typical of much Victorian architecture, Davenport's early 20th century housing displayed, again through Prairie influences, more horizontal profiles, achieved through lower roofs, broad eaves, and linear arrangement of fenestration. The concern for functionalism and naturalistic expression did not, however, end the popular enthusiasm for styles of former ages. Just as the 19th century saw revival of Greek classicism and the borrowing of Renaissance Italian and the medieval Gothic and Romanesque styles for American domestic design, the 20th century public enjoyed revival of colonial styles, from the New England and "Dutch" to Spanish, as well as the picturesque "Period" and Tudor styles from England. In general, however, the 20th century expression of past styles was less literary, and more simply conceived, through use of a few details to suggest, rather than literally recreate, earlier forms.

These features of popular domestic architecture in the first half of the 20th century are seen in numerous ways in McClellan Heights. Least representative, perhaps, are five of the most notable houses in the district, three on Wood lane, one above Nichols Lane and one on Hillcrest. All five are very large dwellings with long, rectangular plans below spreading roofs. All are arranged with a basic axial symmetry, which is carefully expressed on what might be called the "river" fronts. This symmetry, however, is markedly less pronounced on the opposite, "entrance" fronts, four of which feature prominent porte-cocheres. Four have gray stucco outer walls, and all display an understated use of exterior ornament as well as an overall horizontality achieved through spreading roof planes and tendency to group windows in bands. Out of these common characteristics, the houses still retain marked individuality, through selection of stylistic themes: one is clearly in the Prairie idiom, two borrow from the Tudor Revival, and the remaining two combine neoclassical and Prairie features.

While there are few "textbook" examples of the Prairie style in McClellan Heights, its influence was pervasive. It was particularly pronounced in adaptations of the turn of the century "American foursquare" and versions of the formalized Prairie style used by George Maher in Oak Park, Illinois. Broad roofs, horizontal openings and placement of upper story windows close beneath eaves were common characteristics which were then combined with features from revival styles, for example a neoclassical doorway, or Spanish stucco and round arches. A neo-Georgian theme was also popularly applied to

National Register of Historic Places Inventory—Nomination Form

Continuation sheet McClellan Heights District Item number

Page 5

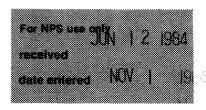
8G

the foursquare, usually with a slight elongation of the plan from the foursquare's cubic form. Numerous examples of these houses exist in McClellan Heights: a brief list might include: 124, 126 and 128 Forest, 2414 Fulton, 26 and 51 Glenwood, 17 Edgewood, 249 Fernwood and 2739 Middle Road.

The Craftsman style is also well-represented in McClellan Heights. The 1-1/2 story side-gable bungalow, with broad veranda subsumed under the main roof, is seen at 400 McClellan Blvd., 116 Hillcrest, and 2312 East River. Front and multi-gabled versions include 110 Ridgewood, 35 Edgehill, and 122 Ridgewood. An unusual front jerkin-head gable Craftsman house is located at 2505 Fulton; it features a subtle asymmetry and self-contained plan that brings corner entrances and porches within the shelter of the main roof. A pair of Craftsman houses in Edgehill (29 and 31 Edgehill), likely by the same builder, have extremely wide, shallow gable roofs that dominate what appear to be very low-profiled structures, but which, due to the fall-off of the bank at the rear, incorporate almost full ground floors beneath the main living areas. An excellent example of the quality achievable in the style is 2527 Middle Road, a deceptively low, rambling multiple-roofed dwelling which blends appropriately into its natural surroundings through use of textured brown-green brick and dark-stained wood.

The revival of colonial and early American styles was also popular in McClellan Heights. Three major themes were the Georgian, New England, and "Dutch" colonial, distinguished in large measure by their roof types (hipped, side-gable, and gambrel, respectively). In other respects they were rather similarly executed, with rectangular plans, main facades on the long sides, and usually a three- or five-part frontal symmetry in which the central entrance constituted the chief decorative element. Neo-Georgian colonials include 222 Hillcrest, 22 Kenwood, 2520 Fulton, 336 Forest, and 222 and 234 Fernwood. The gable roofed New England-inspired colonial appeared both as the Cape Cod cottage (29 Kenwood, 27 Kenwood, 335 Forest, 205 Fernwood) and the larger, two-story house (10 Roberts, 118, 144 and 145 Forest, and 59 Crestwood). In addition, there are several reinterpretations of Greek Revival "farmhouse" styles (141 Forest, 211 Fernwood). The Dutch colonial revival is represented in both brick and clapboard versions, usually with large shed dormers to illuminate upper stories (46 Kenwood, 327 McClellan, 2512 and 2423 Fulton, 70 Crestwood). Although most of the colonial houses are fairly large, their inspiration is carried over to far more modest dwellings as well. In the northern portions of the district, one can find numerous little cottage forms, their main entrances boldly articulated with gables suggestive of pediments, supported on sturdy "classical" columns (258 and 260 Fernwood, 2523 Middle Road, and 709 Ridgewood).

National Register of Historic Places Inventory—Nomination Form



Continuation sheet McClellan Heights District

Item number

8G

Page 6

The 1920's revival of "Mediterranean" styles, such as the Spanish Colonial and Mission, had only limited influence in Davenport. However, construction in 1924 of the Petersen Memorial Bandshell, clearly modelled on Bertram Goodhue's music pavilion for the Panama-Pacific Exposition of 1915, may have been responsible for generating at least a modicum of local interest in the Latin styles. Although a few Mediterranean-style structures exist elsewhere in Davenport, the best examples are located in McClellan Heights (129 Ridgewood, 2737 Wood Lane, 301 Hillcrest, 37 Glenwood, 11 Roberts). The Mediterranean theme was also expressed, though less directly, in an occasional round-arched doorway or window (241 Hillcrest, 119 Ridgewood, 312 Forest, 2506 East), and in at least one curved parapet gable (42 Hillcrest).

Davenport's 20th century interest in architectural styles of earlier centuries was not limited to America's colonial past. The high-gabled, half-timbered dwellings of medieval and Tudor England inspired the design of numerous houses in Davenport, with styles and sizes to fit nearly any budget. The city's wealthier inhabitants began to choose the style before World War I, as seen in two of the big houses on Wood Lane and at 5 Forest. The city's prosperous middle class soon embraced this style as well, particularly in McClellan Heights (232 and 240 Hillcrest, 217 Hillcrest, 33 Kenwood, 118 Ridgewood, 242 Fernwood). Still smaller versions, often known as "period cottages," were built in significant numbers in the late 1920's and 1930's. A few adopted the stuccoed exterior of the "Cotswold" style (42 Kenwood, 323 McClellan).

Although the city's medieval/Tudor style dwellings ranged from the overtly ostentatious to the rather self-consciously picturesque, the Walter Priester house at 8 Roberts develops the theme with marked distinction, restraint, and attention to quality of design and materials.

National Register of Historic Places Inventory—Nomination Form



Continuation sheetMcClellan Heights District

Item number 8

Page 7

McClellan Heights Historic District

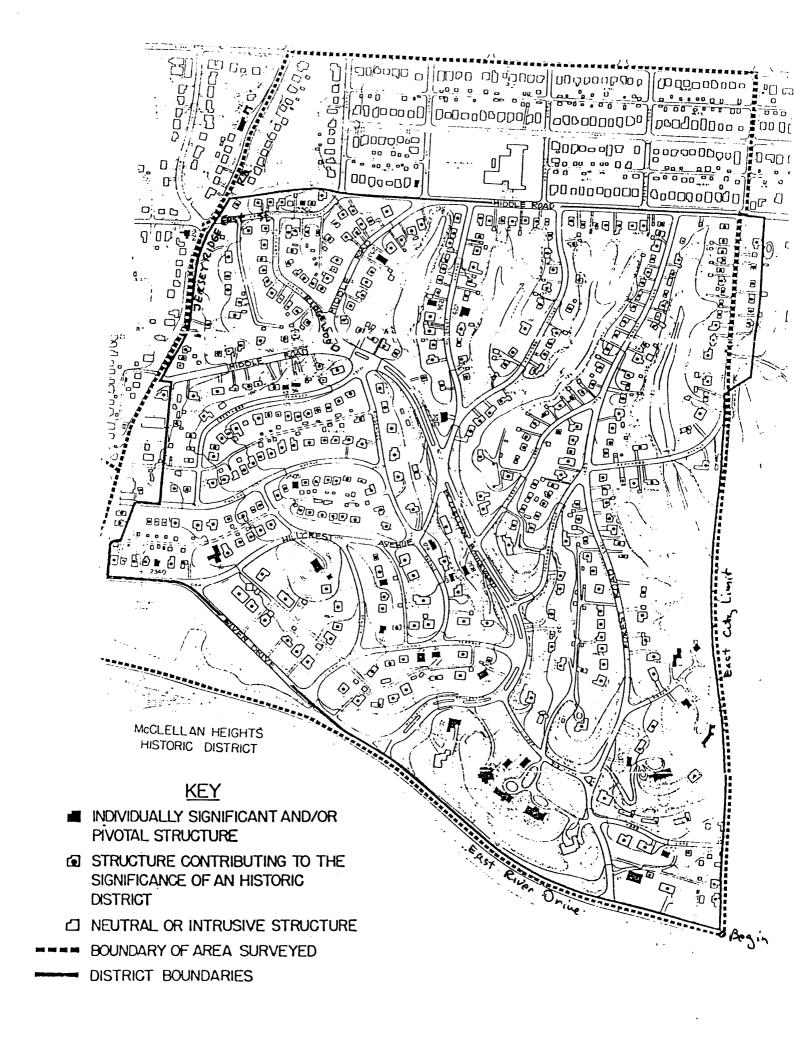
Verbal Boundary Description

Beginning at the intersection of E. River Drive with the east city limit of the City of Davenport; then northwest along East River Drive to a point directly south of the south end of Jersey Ridge Road; then north to Jersey Ridge Road; then north along Jersey Ridge Road to the northwest corner of the property at 2412 East Street; then east along north property lines of properties on north side of East Street, to intersection of Ridgewood, East Street, and Middle Road; then east along Middle Road to east city limit of the City of Davenport; then south along this line to beginning.

UTM References:

- A 15/705875 4601040
- B 15/705860 4599940
- C 15/704920 4600280
- D 15/705070 4600980

Acreage, 188.23 acres.



DAVENPORT SURVEY 1982 (

DISTRICT: McClellan Heights

Street: Glenwood

Map#: 5

date: c.1915

Classification: B

Site#: 82-10-GW-55

Owner: Christian M. Fredericksen and Wife

55 Glenwood Avenue

Davenport IA 52803

Title Holder: Same

Street#: 55

Photo Reference: 1753-24



DAVENPORT SURVEY 1982

DISTRICT: McClellan Heights

Street: Glenwood

Map#: 5

date: c.1920

Street#: 18

Classification: B

Site#: 82-10-GW-18

Owner: C. Dana Waterman III and Wife

18 Glenwood Avenue

Davenport IA 52803

Title Holder: Same

Photo Reference: 1753-15



date: c.1925

Street#: 20

Classification: B

Site#: 82-10-GW-20

Owner: Roger Peet

20 Glenwood Avenue

Davenport IA 52803

Title Holder: Same

Photo Reference: 1753-16



date: c.1920

Street#: 24

Classification: B

Site#: 82-10-GW-24

Owner: Michael L. Noyes and Wife

24 Glenwood Avenue

Davenport IA 52803

Title Holder: Same

Photo Reference: 1753-26



date: c.1920

Street#: 26 Classification: B


Owner: Eugene and Mary H. Collins

26 Glenwood Avenue

Davenport IA 52803

Title Holder: Same

Photo Reference: 1753-25



DAVENPORT SURVEY 1982

DISTRICT: McClellan Heights

Street: Hillcrest

Map#: 5

Street#: 2

date: c.1920 Classification: B

Site#: 82-10-HB-2

Owner: Frederic N. Hord and Wife

2 Hillcrest Avenue Davenport IA 52803

Title Holder: Same

Photo Reference - 1752-14



Street#: 16

Classification:

Owner: Elaine M. Schneff

16 Hillcrest Avenue Davenport IA 52803

Title Holder: Same

Photo Reference: 1752-13, 1759-29A



date: c.1910

Street#: 26

Classification: B

Site#: 82-10-HB-26

Owner: Thomas E. and Sheila C. Tallman

26 Hillcrest Avenue

Davenport IA 52803

Title Holder: Same

Photo Reference: 1752-12



date: c.1915

Street#: 30

Classification: B

Site#: 82-10-HB-30

Owner: Marjorie V. and Frederick Bergeson

30 Hillcrest Avenue

Davenport IA 52803

Title Holder: Same

Photo Reference: 1752-11



DAVENPORT SURVEY 1982

DISTRICT: McClellan Heights

Street: Hillcrest

Map#: 5

date: 1915

Street#: 34

Classifiction: B

Site#: 82-10-HB-34

Owner: William Henigbaum

34 Hillcrest Avenue

Davenport IA 52803

Title Holder: 52803

Photo Reference: 1752-10



date: c.1920

Street#: 42

Classification: B

Site#: 82-10-HB-42

Owner: Franklin L. and Patricia M. Barnard

42 Hillcrest Avenue

Davenport IA 52803

Title Holder: Same

Photo Reference: 1752-9



date: c.1920

Street#: 46

Classification: B

Site#: 82-10-HB-46

Owner: Lawrence V. Clough and Wife

46 Hillcrest Avenue

Davenport IA 52803

Title Holder: Same

Photo Reference: 1752-8

date: c.1920

Street#: 100

Classification: B

Site#: 82-10-HB-100

Owner: Lawrence B. Hayden

100 Hillcrest Avenue

Davenport IA 52803

Title Holder: Same

Photo Reference: 1752-7



DAVENPORT SURVEY 1982

DISTRICT: McClellan Heights Street: Hillcrest

Map#: 5

date: c.1915

Street#: 112

Classification: B

Site#: 82-10-HB-112

Owner: Larry L. Hepner and Wife

112 Hillcrest Avenue

Davenport IA 52803

Title Holder: Same

Photo Reference: 1752-6

date: c.1915

Street#: 116

Classification: B

Site#: 82-10-HB-116

Owner: Howard G. Staub and Wife

116 Hillcrest Avenue

Davenport IA 52803

Title Holder: Same

Photo Reference: 1752-5

Classification: B Site#: 82-10-HB-122.

date: c.1915 Street#: 122

Owner: Arthur A. and Laura H. Black

122 Hillcrest Avenue

Davenport IA 52803

Title Holder: Same

Photo Reference: 1752-4

date: c.1920

Street#: 124 Classification: B


Owner: Jerry Voss

124 Hillcrest Avenue

Davenport IA 52803

Title Holder: Same

Photo Reference: 1750-36,37



DAVENPORT SURVEY 1982 (

DISTRICT: McClellan Heights Street: Hillcrest

Map#: 5

date: c.1915

Street#: 128

Classification: B

Site#: 82-10-HB-128

Owner: David A. Sinclair and Wife

128 Hillcrest Avenue Davenport IA 52803

Title Holder: Same

Photo Reference: 1750-35

date: 1936

Street#: 212

Classification: C

Site#:

Owner: Lenor S. Bishop

212 Hillcrest Avenue

Davenport IA 52803

Title Holder: Same

Photo Reference: 1745-4A.

date: 1938

Street#: 220

Classification:

Site#: 82-10-HB-220

Owner: John H. Cole and Wife

220 Hillcrest Avenue

Davenport IA 52803

Title Holder: Same

Photo Reference: 1745-5A

date: 1936

Street#: 222

Classification: C

Site#: 82-10-HB-222

Owner: Jean B. Greer

222 Hillcrest Avenue

Davenport IA 52803

Title Holder: Same

Photo Reference: 1745-6A





82-10-HB-212

DAVENPORT SURVEY 1982

DISTRICT: McClellan Heights Street: Hillcrest

Map#: 5

date: 1936

Street#: 226

Classification: C

Site#: 82-10-HB-226

Owner: Peter J. Stephens and Wife

226 Hillcrest Avenue

Davenport IA 52803

Title Holder: Same

Photo Reference: 1745-7A

date: 1930

Street#: 232

Classification: B,

Site#: 82-10-HB-232

Owner: James W. Shetler and Wife

232 Hillcrest Avenue Davenport IA 52803

Title Holder: Same

Photo Reference: 1745-8A

Site#: 82-10-HB-236

Street#: 236

Classification: A

Owner: James F. and Theresa O. Stelk

236 Hillcrest Avenue Davenport IA 52803

Title Holder: Same

Photo Reference: 1745-9A

date: 1927

Street#: 240 Classification: B Site#: 82-10-HB-240


Owner: Mary A. Hall

240 Hillcrest Avenue

Davenport IA 52803

Title Holder: Same

Photo Reference: 1745-10A



DAVENPORT SURVEY 1982

DISTRICT: McClellan Heights

Street: Hillcrest

Map#: 5

date: 1932

Street#: 244

Classification: B

Site#: 82-10-HB-244

Owner: Gale B. Strank and Wife

244 Hillcrest Avenue

Davenport IA 52803

Title Holder: Same

Photo Reference: 1745-11A

Site#: 82-10-HB-248

date: 1938

Street#: 248

Classification: C

Owner: Elsey G. Wells

248 Hillcrest Avenue

Davenport IA 52803

Title Holder: Same

Photo Reference: 1745-12A

Site#: 82-10-HB-252

date: 1932
Street#: 252 Classification: B

Owner: James H. Shelton and Wife

252 Hillcrest Avenue

Davenport IA 52803

Title Holder: Same

Photo Reference: 1745-13A

Site#: 82-10-HB-254

date: 1925

Street#: 254 Classification: B

Owner: J. Timothy McNeil and Wife

254 Hillcrest Avenue

Davenport IA 52803

Title Holder: Same

Photo Reference: 1745-14A



DAVENPORT SURVEY 1982

DISTRICT: McClellan Heights

Street: Hillcrest

Map#: 5

date: 1925

Street#: 256

Classification: B

Site#: 82-10-HB-256

Owner: William O. Hueckstedt

256 Hillcrest Avenue

Davenport IA 52803

Mail To: Richard C. Owen

3434 Fillmore Lane

Davenport IA

Photo Reference: 1745-15A



date: 1926

Street#: 260 Classification: B

Site#: 82-10-HB-260

Owner: Terrence L. Loder and Wife

260 Hillcrest Avenue

Davenport IA 52803

Title Holder: Same

Photo Reference: 1745-16A



DAVENPORT SURVEY 1982

DISTRICT: McClellan Heights

Street: Hillcrest

Map#: 5

date: c.1915

Classification: B

Site#: 82-10-HB-15

Owner: Patricia G. Sears

15 Hillcrest Avenue

Davenport IA 52803

Title Holder: Same

Street#: 15

Photo Reference: 1756-4,5



date: 1956

Street#: 29

Classification: C

Site#: 82-10-HB-29

Owner: Donald H. Shaw and Wife

29 Hillcrest Avenue

Davenport IA 52803

Title Holder: Same

Photo Reference: 1751-7



Street#: 49

Classification: A

Site#: 82-10-HB-49

Owner: Dudley B. Priester

49 Hillcrest Avenue

Davenport IA 52803

Title Holder: Same

Photo Reference: 1751-2,3,4,5,6

date: 1938

Street#: 203

Classification: C

Site#: 82-10-HB-203

Owner: Kim P. Peterson and Wife

203 Hillcrest Avenue

Davenport IA 52803

Title Holder: Same

Photo Reference: 1746-2



DAVENPORT SURVEY 1982

DISTRICT: McClellan Heights

Street: Hillcrest

Map#: 5

date: 1926

Street#: 209

Classification: B

Site#: 82-10-HB-209

Owner: Lois A. Britt

209 Hillcrest Avenue

Davenport IA 52803

Title Holder: Same

Photo Reference: 1746-4



date: 1930

Street#: 217

Classification: B

date: 1929

Site#: 82-10-HB-217

Owner: Kurt S. Shafer and Wife

217 Hillcrest Avenue

Davenport IA 52803

Title Holder: Same

Photo Reference: 1746-5,6



date: 1936
Classification: C Site#: 82-10-HB-223

Owner: Ralph D. Sauer and Wife

223 Hillcrest Avenue

Davenport IA 52803

Title Holder: Same

Street#: 223

Photo Reference: 1746-7



Classification: C Site#: 82-10-HB-227

Owner: Terry D. Sarver and Wife


227 Hillcrest Avenue

Davenport IA 52803

Title Holder: Same

Street#: 227

Photo Reference 1746-8



DAVENPORT SURVEY 1982

DISTRICT: McClellan Heights

Street: Hillcrest

Map#: 5

Street#: 229

Classification: A

Site#: 82-10-HB-229

Owner: Frank H. Miller & Wife

229 Hillcrest Avenue

Davenport IA 52803

Title Holder: Same

Photo Reference: 1746-9

date: 1928

Street#: 233

Classification: B

Site#: 82-10-HB-233

Owner: Irvin W. Gierke and Wife

233 Hillcrest Avenue

Davenport IA 52803

Title Holder: Same

Photo Reference: 1746-10



Street#: 237

Classification: C

Site#: 82-10-HB-237

Owner: Michael J. Cebuhar and Wife

237 Hillcrest Avenue Davenport IA 52803

Title Holder: Same

Photo Reference 1746-11

date: 1925

Street#: 241

Classification: B

Site#: 82-10-HB-241

Owner: Gary L. Hammond and Wife

241 Hillcrest Avenue

Davenport IA 52803

Title Holder: Same

Photo Reference: 1746-12



DAVENPORT SURVEY 1982

DISTRICT: McClellan Heights

Street: Hillcrest

Map#: 5

date: 1925

Street#: 245

Classification: B

Site#: 82-10-HB-245

Owner: Marlo K. Buzzell

245 Hillcrest Avenue Davenport IA 52803

Title Holder: Same

Photo Reference: 1746-13

date: 1930

Street#: 249 Classification: B

Owner: Mark A. Steffen

249 Hillcrest Avenue

Davenport IA 52803

Title Holder: Same

Photo Reference: 1746-14,15



Site#: 82-10-HB-249



DAVENPORT SURVEY 1982

DISTRICT: McClellan Heights Street: Jersey Ridge

Map#: 5

Street#: 1125

Classification: B

date: c.1910

Site#: 82-10-JS-1125

Owner: Robert J. Knickrehm and Wife

1125 Jersey Ridge Davenport IA 52803

Title Holder: Herbert A. Micheel and Wife

2742 Middle Rd.

Davenport IA

Photo Reference: 1752-22



date; c.1890

Street#: 1127 Classification: B Site#: 82-10-J5-1127

Owner: Mary A. Preacher

2411 Fulton Avenue

Davenport IA 52803

Title Holder: Charles B. Preacher

2411 Fulton Avenue

Davenport IA 52803

Photo Reference: 1752-23



Street#: 1203

Classification: C

Site#: 82-10-J5-1203

Owner: Gerald and Vera Borcher

1203 Jersey Ridge

Davenport IA 52803

Title Holder: Helen V. Walters

1203 Jersey Ridge

Davenport IA 52803

Photo Reference: 1751/8



Street#: 1221

Classification: C

Site#: 82-10-J5-1221

Owner: Norman Moore and Wife

1221 Jersey Ridge

Davenport IA 52803

Title Holder: Same

Photo Reference: 1764-31



DAVENPORT SURVEY 1982

DISTRICT: McClellan Heights Street: Jersey Ridge

Map#: 5

Street#: 1227

Classification: C

Site#: 82-10-J5-1227

Owner: Jeanette M. Felling

2409 E. Garfield St.

Davenport IA 52803

Title Holder: Same

Photo Reference: 1764-32



Street#: 1301

Classification: C

Site#: 82-10-J5-1301

Owner: Religious Supply Center, Inc.

1309 Jersey Ridge Davenport IA 52803

Title Holder: Same

Photo Reference: 1764-33

date: c.1900

Street#: 1315

Classification:

Site#: 82-10-J5-1315

Owner: Total Maintenance, Inc.

1315 Jersey Ridge Davenport IA 52803

Title Holder: Same

Photo Reference: 1738-19



date: c.1910

Street#: 1407 Classification: Site#: 82-10-JS-1407


Owner: Edith M. Hansen

1407 Jersey Ridge

Davenport IA 52803

Title Holder: Same

Photo Reference: 1759-15A



DAVENPORT SURVEY 1982

DISTRICT: McClellan Heights Street: Jersey Ridge

Map#: 5

date: c.1890

Street#: 1411

Classification: B

Site#: 82-10-J9-1411

Owner: Victor W. Schwarz and Wife

1411 Jersey Ridge

Davenport IA 52803

Title Holder: Same

Photo Reference: 1759-16A

date: c.1890

Street#: 1413

Classification: B

Site#: 82-10-J9-1413

Owner: Victor W. and Catherine G. Schwarz

1411 Jersey Ridge Davenport IA 52803

Title Holder: Same

Photo Reference: 1759-17A



Street#: 1415

date: c.1910 Classification:

Site#: 82-10-JS-1415

Owner: Tony R. and Geraldine F. Schiebel

1415 Jersey Ridge Davenport IA 52803

Title Holder:

Steven J. Hunt and Wife

1415 Jersey Ridge

Davenport IA 52803

Photo Reference: 1759-18A



date: 1930

Street#: 1427

Classification:

Site#: 82-10-J5-1427

Owner: Bruce M. Schwarz

1411 Jersey Ridge

Davenport IA 52803

Title Holder: Josephine H. Berner

1427 Jersey Ridge

Davenport IA 52803

Photo Reference: 1759-21A



DAVENPORT SURVEY 1982

DISTRICT: McClellan Heights Street: Jersey Ridge

Map#: 5

date: c.1925

Street#: 1429

Classification: B

Site#: 82-10-J5-1429

Owner: Virginia M. Otto

1429 Jersey Ridge

Davenport IA 52803

Title Holder: Same

Photo Reference: 1759-22A; 1764-34

date: 1927

Street#: 1435

Classification: B

Site#: 82-10-J5-1435

Owner: Patrick J. Pohl and Marlene Seneca

1435 Jersey Ridge Davenport IA 52803

Title Holder: Ralph C. West and Wife

1435 Jersey Ridge Davenport IA 52803

Photo Reference: 1765-1



date: 1929

Street#: 1441

Classification: B

82-10-J5-1441 Site#:

Owner: Atie W. Zuurdeeg

1441 Jersey Ridge

Davenport IA 52803

Title Holder: Same

Photo Reference: 1759-23A



date: c.1930

Street#: 1505 Classification: B Site#: 82-10-J5-1505

Owner: James R. Bolton and

Margaret A. Spicola 1505 Jersey Ridge Davenport IA 52803

TitleHolder: Same

Photo Reference: 1759-24A



DAVENPORT SURVEY 1982

DISTRICT: McClellan Heights

Street: Jersey Ridge

Map#: 5

date: 1929

Street#: 1515

Classification:

Site#: 82-10-JS-1515

Owner: Thomas W. Myers and Wife

1515 Jersey Ridge

Davenport IA 52803

Title Holder: Same

Photo Reference: 1759-25A

date: c.1925

Classification: B

Site#: 82-10-J5-1523

Owner: Loren K. Srigley


1523 Jersey Ridge

Davenport IA 52803

Title Holder: Same

Street#: 1523

Photo Reference: 1759-26A



DAVENPORT SURVEY 1982

DISTRICT: McClellan Heights Street: Kenwood

Map#: 5

Classification: C

Site#: 82-10-KN-1

Owner: Clair L. Crawford and Wife

1 Kenwood Avenue Davenport, IA 52803

Title Holder: Same

Street#: 1

Photo Reference: 1746-3

date: 1955

Classification: Street#: 3

Owner: Clarence H. Savery and Wife

3 Kenwood Avenue Davenport, IA 52803

Title Holder: Same

Photo Reference: 1746-26

date: 1955

Classification:

Owner: Wallace R. Stringham and Wife

7 Kenwood Avenue Davenport, IA 52803

Title Holder: Same

Street#: 7

Photo Reference: 1746-25

date: 1949

Street#: 9 Classification:

Owner: Paul A. Slagle

Box 544

LeClaire, IA

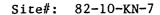
Title Holder: Same

Photo Reference: 1746-24



Site#: 82-10-KN-3







82-10-KN-9



DAVENPORT SURVEY 1982

DISTRICT: McClellan Heights Street: Kenwood

Map#: 5

Street#: 15

date: 1966 Classification: C

Site#: 82-10-KN-19

Owner: Mary & William Allard, Jr.

15 Kirkwood

Davenport, Iowa 52803

Title Holder: Same

Photo Reference: 1746-23

date: 1951

Street#: 19

Classification:

Site#: 82-10-KN-19

Owner: Harold Eastham and Wife

19 Kenwood Avenue

Davenport, IA 52803

Title Holder: Same

Photo Reference: 1746-22



date: 1941

Street#: 25

Classification: C

Site#: 82-10-KN-25

Owner: Joseph H. Handler and Wife

518 Harrison St.

Davenport, IA 52803

Title Holder: Same

Photo Reference: 1746-21



date: 1941

Street#: 29

Classification: C

Site#: 82-10-KN-29


Owner: Erling Larson III and Mary M. Larson

29 Kenwood Avenue

Davenport, IA 52803

Title Holder: Mary G. McGrath Trustee

Photo Reference: 1746-20



DAVENPORT SURVEY 1982

DISTRICT: McClellan Heights Street: Kenwood

Map#: 5

date: 1929

Street#: 33

Classification: B

Site#: 82-10-KN-33

Owner: Earl Papenbrock and Wife

33 Kenwood Avenue Davenport, IA 52803

Title Holder: Same

Photo Reference: 1746-19

date: 1926

Street#: 49

Classification: B

Site#: 82-10-KN-49

Owner: George D. Veon

49 Kenwood Avenue Davenport, IA 52803

Title Holder: Same

Photo Reference: 1746-18



date: c.1940

Street#: 51

Classification: 6

Site#: 82-10-KN-51

Owner: Michael A. and Kathleen V. Jaros

51 Kenwood Avenue

Davenport, IA 52803 Title Holder: Sophia N. Hapke

51 Kenwood Avenue

Davenport, IA 52803

Photo Reference: 1746-17



date: 1929

Street#: 61

Classification:

Site#: 82-10-KN-61

Owner: Eric H. and Diane S. Jenkins

61 Kenwood Avenue

Davenport, IA 52803

Title Holder: Same

Photo Reference: 1746-16



DAVENPORT SURVEY 1982

DISTRICT: McClellan Heights

Street: Kenwood

Map#: 5

date: 1942

Street#: 10

Classification: C

Site#: 82-10-KN-10

Owner: Jeffrey Stringham

10 Kenwood Avenue


Davenport, IA 52803

Title Holder: Wallace R. Stringham

7 Kenwood Avenue

Davenport, IA 52803

Photo Reference: 1745-27A



date: c.1925

Street#: 14 Classification: B

Owner: Gerald R. Eilers & Wife

14 Kenwood Avenue

Davenport, IA 52803

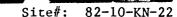
Title Holder: Same

Photo Reference: 1745-26A

Date: 1926

Street#: 22

Classification: B



Owner: Margaret E. James

22 Kenwood Avenue

Davenport, IA 52803

Title Holder: Same

Photo Reference: 1745-25A



date: 1924

Street#: 28 Classification: B

Site#: 82-10-KN-28

Owner: Harold F. Smith & Wife

28 Kenwood Avenue

Davenport, IA 52803

Title Holder: Same

Photo Reference: 1745-24A



DAVENPORT SURVEY 1982

DISTRICT: McClellan Heights

Street: Kenwood

Map#: 5

Street#: 40

date: 1931

Classification: B

Site#: 82-10-KN-40

Owner: Marjorie I. Kimmel

40 Kenwood Avenue

Davenport, IA 52803

Title Holder: Same

Photo Reference: 1745-22A, 23A

date: 1925

Street#: 42 Classification: B

Site#: 82-10-KN-42

Owner: Viola L. Hoffman

42 Kenwood Avenue Davenport, IA 52803

N. Edson HoffmanII 3816 Lorton Avenue Davenport, IA

Title Holder: Security State Trust & Savings

Photo Reference: 1745-21A

date: 1925

Street#: 46 Classification: B

Owner: John P. Riley & Wife

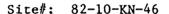
46 Kenwood Avenue

Davenport, IA 52803

Title Holder: Same

Photo Reference: 1745-19A,20A







DAVENPORT SURVEY 1982

DISTRICT: McClellan Heights Street: Kenwood Map#: 5

date: 1929

Street#: 50 Classification: B

Owner: Robert H. Witt & Wife

Box 2636

Davenport, IA 52803

Title Holder: Same

Photo Reference: 1745-18A

date: 1929

Street#: 56 Classification: B

Owner: Walter E. Jenkins & Wife

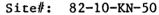
56 Kenwood Avenue

Davenport, IA 52803

Title Holder: Same

Photo Reference: 1745-17A







DAVENPORT SURVEY 1982

DISTRICT: McClellan Heights Street: McClellan Map#: 5

date: 1950

Street#: 5 Classification: C Site#: 82-10-MC-5

Owner: Don S. and Mary A. Challed

5 McClellan Bd. Davenport IA 52803

Title Holder: Same

Photo Reference: 1747-29, 1748-19,20, 21, 22, 31

Street#: 25 Classification: A Site#: 82-10-MC-25

Owner: Beverly A. Sinning

25 McClellan Bd.

Davenport IA 52803

Title Holder: Same

Photo Reference: 1747-30,31

Street#: 45 Classification: A Site#: 82-10-MC-45

Owner: M. H. Greenawalt

45 McClellan Bd.

Davenport IA 52803

Title Holder: Same

Photo Reference: Vacant Lot

date: 1936

Owner: J. H. and Kathleen A. Gardner

101 McClellan Bd.

Davenport IA 52803

Title Holder: Same

Street#: 101




Photo Reference: 1747-33

DAVENPORT SURVEY 1982

DISTRICT: McClellan Heights Street: McClellan

Map#: 5

date: 1937

Street#: 111

Classification: C

Site#: 82-10-MC-111

Owner: Katherine C. Kehoe

111 McClellan Bd.

Davenport IA 52803

Title Holder: Same

Photo Reference: 1747-34



date: c.1920

Street#: 115

Classification: B

Site#: 82-10-MC-115

Owner: Ralph R. Iaccarino and Sherry A. Kaufman

115 McClellan Bd.

Davenport IA 52803

Title Holder: Same

Photo Reference: 1748-12



Site#: 82-10-MC-119

Street#: 119

date: 1937 Classification: C

Owner: DeWolff F. Roberts and Wife

119 McClellan Bd.

Davanport IA 52803

Title Holder: Same

Photo Reference: 1748-13



date: 1951

Street#: 123

Classification: C

Site#: 82-10-MC-123


Owner: Steven C. Reid and Wife

1317 E. Dartmouth

Mesa AZ

Title Holder: Same

Photo Reference: 1748-14



DAVENPORT SURVEY 1982

DISTRICT: McClellan Heights

Street: McClellan

Map#: 5

date: 1924

Classification: B

Site#: 82-10-MC-209

Owner: Michael P. and Linda M. Orr

209 McClellan Bd. Davenport IA 52803

Title Holder: Mary E. Stringer

Apt. 203 1350 Kimbe

Bettendorf IA

Photo Reference: 1748-15,16



date: 1948

Street#: 223

Street#: 209

Classification: C

Site#: 82-10-MC-223

Owner: Eric and Ruth Cahn

Box 434

Davenport IA 52803

Title Holder: Same

Photo Reference: 1748-17

date: 1948

Street#: 235

Classification: C

Site#: 82-10-MC-235

Owner: Peter C. Petersen Jr. and Wife

235 McClellan Bd.

Davenport IA 52803

Title Holder: Same

Photo Reference: 1748-18



Street#: 301 Classification: A Site#: 82-10-MC-301

Owner: Gerald L. Harmanson and Wife

301 McClellan Bd.
Davenport IA 52803

Title Holder: Same

Photo Reference: 1745-1A,2A,3A

DAVENPORT SURVEY 1982

DISTRICT: McClellan Heights

Street: McClellan

Map#: 5

date: 1931

Street#: 317

Classification: B

Site#: 82-10-MC-317

Owner: Michael P. Schmidt and Cassie H. Vonachen

317 McClellan Bd.

Davenport IA 52803

Title Holder: Same

Photo Reference: 1745-28A



date: 1925

Street#: 323

Classification: B

Site#: 82-10-MC-323

Owner: George M. Embree and Wife

323 McClellan Bd. Davenport IA 52803

Title Holder: Same

Photo Reference: 1745-29A

date: 1923

Street#: 325

Classification: B

Site#: 82-10-MC-325

Owner: James P. Hamill and Wife

325 McClellan Bd.
Davenport IA 52803

Title Holder: Same

Photo Reference: 1745-30A



Site#: 82-10-MC-327

Street#: 327

date: 1927 Classification: I

Owner: Charles E. and Lorraine Y. Andrews

327 McClellan Bd.

Davenport IA 52803

Title Holder: Same

Photo Reference: 1745-31A



DAVENPORT SURVEY 1982

DISTRICT: McClellan Heights

Street: McClellan

Map#: 5

,

date: 1921

Street#: 401

Classification: B

Site#: 82-10-MC-401

Owner: Gary L. and Patricia A. Nelson

401 McClellan Bd.

Davenport IA 52803

Title Holder: Same

Photo Reference: 1745-32A



DAVENPORT SURVEY 1982

DISTRICT: McClellan Heights

Street: McClellan

Map#: 5

Street#: 10

Classification: B

date: c.1920

Site#: 82-10-MC-10


Owner: R. M. Johnson

10 McClellan Bd.

Davenport IA 52803

Title Holder: Same

Photo Reference: 1748-32



date: c.1920

Street#: 14

Classification: B

Site#: 82-10-MC-14

Owner: Christian S. Mueller and Wife

14 McClellan Bd.

Davenport IA 52803 Title Holder: Same

Photo Reference: 1748-33



date: c.1915

Street#: 20

Classification:

Site#: 82-10-MC-20

Owner: Monica A. and Betty M. Coughlin

20 McClellan Bd.

Davenport IA 52803

Title Holder: Same

Photo Reference: 1748-34



date: c.1915

Street#: 26

Classification: B

Site#: 82-10-MC-26

Owner: Thomas J. and Christine H. Shields

26 McClellan Bd.

Davenport IA 52803

Title Holder: Same



DAVENPORT SURVEY 1982

DISTRICT: McClellan Heights Street#: McClellan

Map#: 5

Street#: 108

Classification: A

Site#: 82-10-MC-108

Owner: Charles R. Fair & Wife

108 McClellan Bd. Davenport IA 52803

Title Holder: Same

Photo Reference: 1748-36

date: 1923

Street#: 110 Classification: B Site#: 82-10-MC-110

Owner: Mark J. Gould and Wife

110 McClellan Bd. Davenport IA 52803

Title Holder: Same

Photo Reference: 1747-32

Street#: 208

Classification: A

Site#: 82-10-MC-208

Owner: Charles F. Geisewite & Wife

208 McClellan Bd. Davenport IA 52803

Title Holder: Same

Photo Reference: 1747-14,15

date: 1953

Street#: 222 Classification: C Site#: 82-10-MC-222

Owner: David J. Hawes

222 McClellan Bd.

Davenport IA 52803

Title Holder: Same

Photo Reference: 1747-19,13



DAVENPORT SURVEY 1982

DISTRICT: McClellan Heights

Street: McClellan

Map#: 5

date: 1930

Street#: 302

Classification: B

Site#: 82-10-MC-302

Owner: John T. and Marie R. Howard

302 McClellan Bd.
Davenport IA 52803

Title Holder: Same

Photo Reference: 1746-27



date: 1937

Street#: 306

Classification: Q

Site#: 82-10-MC-306

Owner: Richard E. Yeargle and Wife

306 McClellan Bd. Davenport IA 52803

Title Holder: Same

Photo Reference: 1746-28



date: 1936

Street#: 310

Classification: C

Site#: 82-10-MC-310

Owner: David T. Quarton and Wife

310 McClellan Bd.
Davenport IA 52803

Title Holder: Same

Photo Reference: 1746-29,30

Site#: 82-10-MC-452

date: c.1930
Street#: 452 Classification: B

Owner: Marvin K. and Marcella H. Pfeil

452 McClellan Bd.

Davenport IA 52803

Title Holder: Same



DAVENPORT SURVEY 1982

DISTRICT: McClellan Heights Street: Middle Rd.

Map#: 5

date: c.1890

Street#: 2407

Classification: B

Site#: 82-10-MZ-2407

Owner: Robert M. Sieren

2706 Forest Rd.

Davenport IA 52803

Title Holder: Same

Photo Reference: 1765-2



Street#: 2409 Classification: C

Site#: 82-10-MZ-2409

Owner: Thomas J. Roederer

PO Box 3587

Davenport IA 52803

Title Holder: Same

Photo Reference: 1753-1



Street#: 2411 Classification: C

Site#: 82-10-MZ-2411

Owner: June D. McClean

2411 Middle Rd.

Davenport IA 52803

Title Holder: Same

Photo Reference: 1753-2



Street#: 2415

Classification: C


Site#: 82-10-MZ-2415

Owner: Samuel F. Hohenadel & Wife

2415 Middle Rd.

Davenport IA 52803

Title Holder: Same



DAVENPORT SURVEY 1982

DISTRICT: McClellan Heights Street: Middle Rd.

Map#: 5

Street#: 2419

Classification: C

Site#: 82-10-MZ-2419


Owner: Joseph N. Garnica & Wife

2419 Middle Rd.

Davenport IA 52803

Title Holder: Same

Photo Reference: 1753-4



Street#: 2421

Classification: C

Site#: 82-10-MZ-2421

Owner: Eugene L. Sternberg 2421 Middle Rd.

Davenport IA 52803

Title Holder: Robert W. Wooddy Jr. & Wife

2308 W. Lombard St. Davenport IA 52803



DAVENPORT SURVEY 1982

DISTRICT: McClellan Heights Street: Middle Rd.

Map#: 5

Street#: 2402 Classification: C

Site#: 82-10-MZ-2402


Owner: Richard E. Brei & Wife

2406 Middle Rd.

Davenport IA 52803

Title Holder: Same

Photo Reference: 1754-15A



Street#: 2406 Classification: C

Site#: 82-10-MZ-2406


Owner: Richard E. Brei & Wife

2406 Middle Rd.

Davenport IA 52803

Title Holder: Same

Photo Reference: 1754-16A



date: c.1900

Street#: 2412

Classification: B

Site#: 82-10-MZ-2412

Owner: Russell S. Hoban & Wife

2412 Middle Rd.

Davenport IA 52803

Title Holder: Same

Photo Reference: 1754-17A

date: 1924

Street#: 2414

Classification: B



Site#: 82-10-MZ-2414

Owner: John P. Malcuit

2414 Middle Rd.

Davenport IA 52803

Title Holder: Same

Photo Reference: 1754-18A



DAVENPORT SURVEY 1982

DISTRICT: McClellan Heights Street: Middle Rd.

Map#: 5

date: 1924

Street#: 2428

Classification: B

Site#: 82-10-MZ-2428

Owner: Loren V. Reed & Wife

2428 Middle Rd.

Davenport IA 52803

Title Holder: Same

Photo Reference: 1754-19A



Street#: 2434

Classification: C

Site#: 82-10-MZ-2434

Owner: Loren V. Reed & Wife

2428 Middle Rd.

Davenport IA 52803

Title Holder: Same

Photo Reference: 1754-20A



date: c.1920

Street#: 2440

Classification: B

Site#: 82-10-MZ-2440

Owner: Robert A. & Jennifer V. Busch

2440 Middle Rd.

Davenport IA 52803

Title Holder: Same

Photo Reference: 1754-21A



date: 1926

Street#: 2444


Classification: B

Owner: Donald R. Stroud Jr. 2444 Middle Rd.

Davenport IA 52803

Title Holder: Same

Photo Reference: 1754-22A



DAVENPORT SURVEY 1982

DISTRICT: McClellan Heights

Street: Middle Rd.

Map#: 5

date: 1925

Street#: 2460

Classification: B

Site#: 82-10-MZ-2460

Owner: Dennis D. & Ann S. Duffy

2460 Middle Rd.

Davenport IA 52803

Title Holder: Same



DAVENPORT SURVEY 1982

DISTRICT: McClellan Heights

Street: Middle Rd.

Map#: 5

date: 1940

Street#: 2501

Classification: C

Site#: 82-10-MZ-2501

Owner: Irene R. Coleman

PO Box 295

Olympia Field IL

Title Holder: Same

Photo Reference: 1758-6A

date: 1942

Classification: C

Site#: 82-10-MZ-2505

Owner: James A. Lorenzen

2505 Middle Rd.

Davenport IA 52803

Title Holder: Same

Street#: 2505

Photo Reference: 1758-3A

date: 1925

Street#: 2515

Classification:

Owner: Michael P. Sirna & Wife

2515 Middle Rd.

Davenport IA 52803

Title Holder: Same

Photo Reference: 1758-2A

date: 1924

Street#: 2523


Classification:

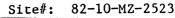
Owner: Margaret N. Chamberlain

2523 Middle Rd.

Davenport IA 52803

Title Holder: Same







DAVENPORT SURVEY 1982

DISTRICT: McClellan Heights Street: Middle Rd.

Map#: 5

date: 1923

Street#: 2529

Classification: B

Site#: 82-10-MZ-2529

Owner: Helen R. Knight

2529 Middle Rd.

Davenport IA 52803

Title Holder: Same

Photo Reference: 1757-30,31



Street#: 2537

Classification:

82-10-MZ-2537

Owner: Robert L. & Jacqueline J. Carlson

2537 Middle Rd.

Davenport IA 52803

Title Holder: Same

Photo Reference: 1757-27



date: 1927

Street#: 2545

Classification:

В

Site#: 82-10-MZ-2545

Owner: Juan O. Zamora & Wife

4835 W. Locust St.

Davenport IA 52803

Title Holder: Same

Photo Reference: 1757-21



date: 1923


Street#: 2553 Classification: Site#: 82-10-MZ-2553

Owner: Susan Stoltz

2553 Middle Rd.

Davenport IA 52803

Title Holder: Same



DAVENPORT SURVEY 1982

DISTRICT: McClellan Heights

Street: Middle Rd.

Map#: 5

date: moved 1939

Street#: 2561

Street#: 2569

Classification: C

Site#: 82-10-MZ-2561

Owner: Joseph G. Bushur & Wife

2561 Middle Rd.

Davenport IA 52803

Title Holder: Same

Photo Reference: 1757-19

date: c.1910

Classification: B

Site#: 82-10-MZ-2569

Owner: Joseph G. Busher & Wife

2561 Middle Rd.

Davenport IA 52803

Title Holder: Mary C. Ryan

2707 Forest Rd.

Davenport IA 52803



DAVENPORT SURVEY 1982

DISTRICT: McClellan Heights

Street: Middle Rd.

Map#: 5

date: 1922

Street#: 2508

Classification: B

Site#: 82-10-MZ-2508

Owner: Elwood B. Hallquist & Wife

2508 Middle Rd.

Davenport IA 52803

Title Holder: Same

Photo Reference: 1758-4A

date: 1920

Street#: 2516

Classification:

Site#: 82-10-MZ-2516

Owner: Robert E. West & Wife

2516 Middle Rd.

Davenport IA 52803

Title Holder: Same

Photo Reference: 1757-34



date: 1954

Street#: 2522

Classification:

Site#: 82-10-MZ-2522

Owner: Horace E. Kidd & Wife

2522 Middle Rd.

Davenport IA 52803

Title Holder: Same

Photo Reference: 1757-33



date: 1924

Street#: 2526

Classification:

Site#: 82-10-MZ-2526

Owner: Lauren A. & Dorothy V. Benson

2526 Middle Rd.

Davenport IA 52803

Title Holder: Same



DAVENPORT SURVEY 1982 (

DISTRICT: McClellan Heights

Street: Middle Rd.

Map#: 5

Street#: 2536

date: 1939

Classification: C

Site#: 82-10-MZ-2536

Owner: Arlo E. McCallister & Wife

2536 Middle Rd.

Daveport IA 52803

Title Holder: Same

Photo Reference: 1757-28



date: 1939

Street#: 2542 Classification: C

Site#: 82-10-MZ-2542


Owner: Opal I. Bick

2542 Middle Rd.

Davenport IA 52803

Title Holder: Same

Photo Reference: 1757-25



Site#: 82-10-MZ-2546

date: 1939

Street#: 2546

Classificaton: C

Owner: Thomas R. Corsiglia & Wife

2546 Middle Rd.

Davenport IA 52803

Title Holder: Same

Photo Reference: 1757-24



Site#: 82-10-MZ-2550

date; c.1910

Street#: 2550

Classification: B

Owner: Rachel Louise Dunn

2550 Middle Rd.

Davenport IA 52803

Title Holder: Same



DAVENPORT SURVEY 1982

DISTRICT: McClellan Heights

Street: Middle

Map#: 5

date: 1920

Street#: 2625

Classification: B

Owner: Donald W. Moline & Wife

2625 Middle Rd. Davenport IA 52803

Title Holder: Same

Photo Reference: 1757-17

date: c.1920

Street#: 2627

Classification:

Owner: Ronald H. Johnson & Wife

2627 Middle Rd. Davenport IA 52803

Title Holder: Same

Photo Reference: 1757-16

date: 1922

Street#: 2635

Classification: B

Owner: John N. & Catherine M. O'Halloran

2635 Middle Rd.

Davenport IA 52803

Title Holder: Same

Photo Reference: 1757-15

date: c.1920

Street#: 2641

Classification:

Owner: Barbara A. Bastian

2641 Middle Rd.

Davenport IA 52803

Title Holder: Same



Site#: 82-10-MZ-2627



82-10-MZ-2635 Site#:



Site#: 82-10-MZ-2641



DAVENPORT SURVEY 1982

DISTRICT: McClellan Heights

Street: Middle Rd.

 \times (i.

Map#: 5

date: 1924

Street#: 2647

Classificaton: B

Site#: 82-10-MZ-2647

Owner: John W. Parish & Wife

2647 Middle Rd.

Davenport IA 52803

Title Holder: Same

Photo Reference: 1757-13

date: c.1925

Street#: 2651

Classification: 1

Site#: 82-10-MZ-2651

Owner: John J. & Barbara B. Natelle

2651 Middle Rd.

Davenport IA 52803

Title Holder: Same

Photo Reference: 1757-12

date: 1923

Street#: 2655

Classification: B

Owner: Thomas R. Schwab & Wife

2655 Middle Rd.

Davenport IA 52803

Title Holder: Same

Photo Reference: 1757-11

date: c.1920 Classification:


Owner: Angeline & Roderick C. Petskeyes

2709 Middle Rd.

Davenport IA 52803

Title Holder: Same

Street#: 2709



Site#: 82-10-MZ-2709



DAVENPORT SURVEY 1982

DISTRICT: McClellan Heights

Street: Middle Rd.

Map#: 5

date: 1922

Street#: 2715

Classification: B

Site#: 82-10-MZ-2715

Owner: Lester M. Jones & Wife

2715 Middle Rd.

Davenport IA 52803

Title Holder: Same

Photo Reference: 1757-8

date: c.1920

Street#: 2721

Classification: B

Site#: 82-10-MZ-2721

Owner: Richard A. Jirus & Wife

2721 Middle Rd.

Davenport IA 52803

Title Holder: Same

Photo Reference: 1757-7

date: c.1920

Street#: 2727

Classification: B

Site#: 82-10-MZ-2727

Owner: Edwin J. Delarue

2727 Middle Rd.

Davenport IA 52803

Title Holder: Same

Photo Reference: 1757-6

date: c.1920

Street#: 2733


Classification: B

Owner: Paul E. Lenker & Wife

2733 Middle Rd.

Davenport IA 52803

Title Holder: Same



DAVENPORT SURVEY 1982

DISTRICT: McClellan Heights

Street: Middle Rd.

Map#: 5

date: c. 1920

Street#: 2739

Classification: B

Site#: 82-10-MZ-2733

Owner: G. D. Robison & Wife

2739 Middle Rd.

Davenport IA 52803

Title Holder: Same

Photo Reference: 1757-3,4

date: c. 1920

Street3: 2745

Classification:

Site#: 82-10-MZ-2745

Owner: Walter B. & Edythe L. Planner

2745 Middle Rd.

Davenport IA 52803

Title Holder: Same

Photo Reference: 1757-2

date: c. 1915

Street#: 2753

Classification:

Site#: 82-10-MZ-2753

Owner: Max R. Ramey & Wife

2753 Middle Rd.

Davenport IA 52803

Title Holder: Same



DAVENPORT SURVEY 1982

DISTRICT: McClellan Heights

Street: Nichols Lane

Map#: 5

date: 1967

Street#: 2717

Classification: C

Site#: 82-10-NI-2717

Owner: Dirk C. Jecklin

2717 Nichols Lane Davenport IA 52803

Title Holder: Same

Photo Reference: 1749-2; 1747-36



date: 1974

Street#: 2727

Classification:

Site#: 82-10-NI-2727

Owner: George L. Pentland & Wife

2727 Nichols Lane

Davenport IA 52803

Title Holder: Same

Photo Reference: 1759-34A, 35A

date: 1961

Street#: 2741

Classification: C

Site#: 82-10-NI-2741

Owner: Helen L. Schneckloth

2741 Nichols Lane

Davenport IA 52803

Title Holder: Same

Photo Reference: 1760-1



Street#: 2753

Classification: C


Site#: 82-10-NI-2753

Owner: Donald D. Kucharo, Jr. & Wife

2753 Nichols Lane

Davenport IA 52803

Title Holder: Same



DAVENPORT SURVEY 1982

DISTRICT: McClellan Heights

Street: Nichols Lane

Map#: 5

Street#: 2740

Classification: A

Site#: 82-10-NI-2740

Owner: Kevin R. Halligan & Wife

2740 Nichols Lane

Davenport, IA 52240

Title Holder: Same

Photo Reference: 1750-4A, 6A

date: 1968

Street#: 2752

Classification: C

Site#: 82-10-NI-2752

Owner: James F. Lardner

2752 Nichols Lane

Davenport IA 52803

Title Holder: Same



DAVENPORT SURVEY 1982

DISTRICT: McClellan Heights

Street: Ridgewood

Map#: 5

date: 1924

Street#: 117

Classification: B

Site#: 82-10-R0-117

Owner: Erling Larson Jr.

117 Ridgewood Avenue

Davenport IA 52803

Title Holder: Same

Photo Reference: 1747-10



Street#: 119

Classification: A

Site#: 82-10-RO-119

Owner: Marian F. Wetsell

119 Ridgewood Avenue

Davenport IA 52803

Title Holder: Same

Photo Reference: 1747-9

Street#: 123

С Classification:

Site#: 82-10-R0-123

Owner: James F. Spaeth and Wife

123 Ridgewood Avenue

Davenport IA 52803

Title Holder: Same

Photo Reference: 1747-8



Street#: 129

Classification: A

Site#: 82-10-RO-129

Owner: Elizabeth C. Balzer

129 Ridgewood Avenue

Davenport IA 52803

Title Holder: Same

Photo Reference: 1747-6,7,18

DAVENPORT SURVEY 1982 (

DISTRICT: McClellan Heights

Street: Ridgewood

Map#: 5

date: 1922

Street#: 207

Classification: B

Owner: Raj Sekharan and Wife

207 Ridgewood Avenue

Davenport IA 52803

Photo Reference: 1747-5

date: c.1925

Street#: 219

Classification: B

Owner: Michael W. Lannan and Wife

Apt. 6B - 4826 Jersey

Davenport IA

Title Holder: Same

Photo Reference: 1747-4

date: c.1920

Street#: 227 Classification: B

Owner: Ruth S.Tunison

227 Ridgewood Avenue

Davenport IA 52803

Title Holder: Same

Photo Reference: 1747-2

date: 1927

Street#: 237 Classification: B

Owner: David G. Losasso and Wife

237 Ridgewood Avenue

Davenport IA 52803

Title Holder: Same

Photo Reference: 1745-35A







Site#: 82-10-R0-227



Site#: 82-10-R0-237



DAVENPORT SURVEY 1982

DISTRICT: McClellan Heights

Street: Ridgewood

Map#: 5

Street#: 315

Classification: C

date: c.1935

Site#: 82-10-R0-315

Owner: Lewis M. Shuh and Wife

315 Ridgewood Avenue

Davenport IA 52803

Title Holder: Same

Photo Reference: 1745-34A

date: c.1920

Street#: 319

Classification: B

Site#: 82-10-R0-319

Owner: Helen L. Rodler

319 Ridgewood Avenue

Davenport IA 52803

Title Holder: Same

Photo Reference: 1745-33A

11 111

date: 1926

Street#: 709

Classification: B

Site#: 82-10-R0-709

Owner: Gregory D. Steele and Wife

709 Ridgewood Avenue

Davenport IA 52803

Title Holder: Same

Photo Reference: 1758-7A

date: 1922

Street#: 715

Classification: B

Site#: 82-10-R0-715

Owner: Wayne E. Clifton and Wife

715 Ridgewood Avenue Davenport IA 52803

Title Holder: Charlotte Shapiro and

Beverly Andich



DAVENPORT SURVEY 1982

DISTRICT: McClellan Heights

Street: Ridgewood

Map#: 5

date: 1938

Street#: 721

Classification: C

Site#: 82-10-R0-721

Owner: Wilbur J. Powers and Wife

721 Ridgewood Avenue Davenport IA 52803

Title Holder: Same

Photo Reference: 1758-9A

date: c.1910

Street#: 727

Classification: B

Site#: 82-10-RO-727

Owner: Daryl L. Mohr and Wife

727 Ridgewood Avenue

Davenport IA 52803

Title Holder: Same

Photo Reference: 1758-18A

date: c.1920

Street#: 735

Classification:

Site#: 82-10-R0-735

Owner: Charles S. and Catherine B. Boone

735 Ridgewood Avenue

Davenport IA 52803

Title Holder: Same

Photo Reference: 1758-19A



DAVENPORT SURVEY 1982

DISTRICT: McClellan Heights

Street: Ridgewood

Map#: 5

date: 1919

Street#: 110

Classification: B

Site#: 82-10-RO-110

Owner: A. Allen Peers and Wife

110 Ridgewood Avenue

Davenport IA 52803

Title Holder: Same

Photo Reference: 1748-9,10



date: `1923

Street#: 118

Classification: B

Site#: 82-10-R0-118

Owner: Robert A. Wolfe

2501 Blackhawk St.

Davenport IA

Title Holder: Same

Photo Reference: 1748-7,8



date: c.1920

Street#: 122

Classification: B

Site#: 82-10-R0-122

Owner: Margaret J. Richardson

122 Ridgewood Avenue

Davenport IA 52803

Title Holder: Same

Photo Reference: 1748-6

31tev. 82-10-k0-122

date: 1920

Street#: 126

Classification: B




Owner: George E. Randolph Jr. and Wife

126 Ridgewood Avenue

Davenport IA 52803

Davenport IA

Title Holder: Same



DAVENPORT SURVEY 1982

DISTRICT: McClellan Heights

Street: Ridgewood

Map#: 5

Street#: 206

Classification: B

date: c.1920

Owner: Robert J. Mester and Wife

206 Ridgewood Avenue Davenport IA 52803

Title Holder: Same

Photo Reference: 1748-4

date: c.1910

Street#: 210

Classification: B

Owner: Michael D. and Mary Stopulos

210 Ridgewood Avenue Davenport IA 52803

Title Holder: Jennette L. Balluff Schnecklot

210 Ridgewood Avenue Davenport IA 52803

Photo Reference: 1748-3

date: c.1920 Classification: B Street#: 218

Owner: Gilbert L. Koos and

Ronald W. Baltzer 218 Ridgewood Avenue Davenport IA 52803

Photo Reference: 1748-2

date; c.1920


Street#: 314 Classification: B

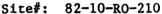
Owner: Paul M. Barton

314 Ridgewood Avenue

Davenport IA 52803

Title Holder: Same







Site#: 82-10-RO-218



Site#: 82-10-RO-314



DAVENPORT SURVEY 1982

DISTRICT: McClellan Heights

Street: Ridgewood

Map#: 5

date: c.1920

Street#: 320

Classification: B

Site#: 82-10-R0-320

Owner: Keith J. and Jean H. Williams

320 Ridgewood Avenue Davenport IA 52803

Title Holder: Same

Photo Reference: 1746-34

date: c.1920

Street#: 400

Classification: B

Owner: Corwin C. and Margaret Keenan

400 Ridgewood Avenue Davenport IA 52803

Title Holder: Same

Photo Reference: 1746-31,32,33

date: 1922

Street#: 710

Classification: B

Owner: Raymond L. Erwin and Wife

710 Ridgewood Avenue Davenport IA 52803

Title Holder: Same

Photo Reference: 1758-10A

date: 1918

Street#: 714

Classification: B

Owner: William M. Wanzell and Wife

714 Ridgewood Avenue Davenport IA 52803

Title Holder: Same

Photo Reference: 1758-11A



Site#: 82-10-R0-400



Site#: 82-10-R0-710



Site#: 82-10-RO-714



DAVENPORT SURVEY 1982

DISTRICT: McClellan Heights

Street: Ridgewood

Map#: 5

date: c.1915

Street#: 718

Classification: B

Site#: 82-10-R0-718

Owner: Carl M. Schwab and Wife

718 Ridgweood Avenue Davenport IA 52803

Title Holder: Same

Photo Reference: 1758-12A



date: c.1920

Street#: 722

Classification: B

Site#: 82-10-R0-722

Owner: Jane E. Schroeder

722 Ridgewood Avenue

Davenport IA 52803

Title Holder: Same

Photo Reference: 1758-13A



date: c.1915

Street#: 726

Classification:

Site#: 82-10-R0-726

Owner: Robert L. and Kay L. Barnard

726 Ridgewood Avenue

Davenport IA 52803

Title Holder: Same

Photo Reference: 1758-14A



date: 1921

Street#: 728

Classification: B


Site#: 82-10-RO-728

Owner: John H. Cleveland and Wife

728 Ridgewood Avenue Davenport IA 52803

Title Holder: Same

Photo Reference: 1758-15A



DAVENPORT SURVEY 1982

DISTRICT: McClellan Heights Street: Roberts Map#: 5

Street#: 8 Classification: A Site#: 82-10-RB-8

Owner: Alice D. Staak 8 Roberts Avenue

Davenport IA 52803

Title Holder: Same

Photo Reference: 1749-8A, 1759-30A

Street#: 9 Classification: A Site#: 82-10-RB-9

Owner: Charlotte Capen Foster

Mel Foster, Jr. 102 E. 3rd St. Davenport IA

Mail to: Mel Foster, Jr.

102 E. 3rd St. Davenport IA

Photo Reference: 1750-8A,-9A,-10A

Street#: 10 Classification: A Site#: 82-10-RB-10

Owner: Mary F. R. Hawkinson

10 Roberts Avenue Davenport IA 52803

Title Holder: Same

Photo Reference: 1749-9A

Street#: 11 Classification: A Site#: 82-10-RB-11

Owner: Peter F. & Barbara A. Priester

11 Roberts Avenue
Davenport IA 52803

Title Holder: Same

Photo Reference: 1749-6A,7A,10A

DAVENPORT SURVEY 1982

DISTRICT: McClellan Heights

Street: Ridgewood

Map#: 5

date: 1937

Street#: 732

Classification: C

Site#: 82-10-R0-732

Owner: Donato A. Petruccelli

732 Ridgewood Avenue

Davenport IA 52803

Title Holder: Same

Photo Reference: 1758-16A

date: c.1925

Street#: 740

Classification:

Site#: 82-10-R0-740

Owner: Fred P. Tague and Wife 740 Ridgewood Avenue

Davenport IA 52803

Title Holder: Same

Photo Reference: 1758-17A

date: 1929

Street#: 748

Classification:

Site#: 82-10-RO-748

Owner: James D. Morrison and Wife

748 Ridgewood Avenue

Davenport IA 52803

Title Holder: First Federal Savings

and Loan

Photo Reference: 1758-20A



DAVENPORT SURVEY 1982

DISTRICT: McClellan Heights Street: Wood Lane Map #: 5

date: 1926

Street#: 2612 Classification: B Site#: 82-10-XS-2612

Owner: Thomas O. Nobis & Wife

2612 Wood Lane

Davenport, IA 52803

Title Holder: Same

Photo Reference: 1747-21, 22, 23

Street#: 2625 Classification: A Site#: 82-10-XS-2625

Owner: James A. Leach, Jr.

2625 Wood Lane

Davenport, IA 52803

Title Holder: Same

Photo Reference: 1748-23, 24, 25, 29, 30

Street#: 2629 Classification: A Site#: 82-10-XS-2629

Owner: James A. Leach

2629 Wood Lane

Davenport, IA 52803

Title Holder: Same

Photo Reference: 1747-24, 25, 26, 27; 1748-27, 28

date: 1955

Street#: 2711 Classification: C Site#: 82-10-XS-2711

Owner: Marion J. & Geraldine V. Cook

2711 Wood Lane

Davenport, IA 52803

Title Holder: Same

Photo Reference: 1759-31A

DAVENPORT SURVEY 1982

DISTRICT: McClellan Heights

Street: Wood Lane

Map #: 5

Street#: 2723

date: 1952 Classification: C

Site#: 82-10-XS-2723

Owner: William F. Krebill

2723 Wood Lane

Davenport, IA 52803

Title Holder: Same

Photo Reference: 1759-32A

Street#: 2737

Classification: A

Site#: 82-10-XS-2737

Owner: John A. Turner & Wife

2737 Wood Lane

Davenport, IA 52803

Title Holder: Same

Photo Reference: 1760-6, 7, 8

date: 1922

Street#: 2745

Classification: I

Site#: 82-10-XS-2745

Owner: Barbara S. Brody

2745 Wood Lane

Davenport, IA 52803

Title Holder: Same



DAVENPORT

SURVEY 1982

DISTRICT: McClellan Heights

Street: E. River Dr.

Map#: 5

date: c.1920

Street#: 2412

Classification: B

Site#: 82-10-RD-E2412

Owner: Karen K. Rohlf

2412 E. River Dr.

Davenport IA 52803

Title Holder: Same

Photo Reference: 1756-3



uate: c.1915

Street#: 2422

Classification: B

Site#: 82-10-RD-E2422

Owner: Don M. and Evelyn F. Bates

2422 E. River Dr.

Davenport IA 52803

Title Holder: Same

Photo Reference: 1756-2;



date: c.1915

Street#: 2434

Classification: B

Site#: 82-10-RD-E2434

Owner: Michael R. Steffenson & Wife

2434 E. River Dr.

Davenport IA 52803

Title Holder: Same

Photo Reference: 1754-35A



date: c.1915

Street#: 2440 Classification: B

Site#: 82-10-RD-E2440


Owner: Ruth C. Waterman

2440 E. River Dr.

Davenport IA 52803

Title Holder: Same

Photo Reference: 1754-34A



Davenport Department of Community Development Iowa Office of Historic Preservation

DAVENPORT SURVEY 1982

DISTRICT: McClellan Heights date: c.1915

Dennett, Muessig & Associates, Ltd.

Street: E. River Rd. Map#: 5

Street#: 2446

Classification: B

Site#: 82-10-RD-E2446

Owner: Grace Cunningham

2446 E. River Dr.

Davenport IA 52240

Title Holder: Same

Photo Reference: 1754-33A



date: c.1915

Street#: 2500 Classification: B Site#: 82-10-RD-E2500

Owner: Harold R. and Marie H. Bechtel

2500 E. River Dr. Davenport IA 52240

Title Holder: Same

Photo Reference: 1753-27 1754-29A



date: c.1915

Street#: 2516 Classification: B

Site#: 82-10-RD-E2516

Owner: George K. & Antoinette Von Maur

2516 E. River Dr.

Davenport IA 52240

Photo Reference: 1754-30A,31A

Title Holder: Same

date: c.1915

Street#: 2526 Classification: B Site#: 82-10-RD-E2526

Owner: Joyce T. Whitlow

2526 E. River Dr.

Davenport IA 52240

Title Holder: Same

Photo Reference: 1754-32A



4

DAVENPORT SURVEY 1982

DISTRICT: McClellan Heights

Street: E. River Dr.

Map#: 5

date: 1961 Street#: 2726 Classification: C

Site#: 82-10-RD-E2726

Owner: Phyllis L. Jones

2726 E. River Dr.

Davenport IA 52803

Title Holder: Same



DAVENPORT SURVEY 1982

DISTRICT: McClellan Heights

Street: Busch

Map#: 5

Street#: 1305

date: c.1880

Classification: B

Site#: 82-10-BP-1305

Owner: Gail L. Neilson

2703 W. 34th St.

Davenport IA 52803

Title Holder: Herbert F. Burda and Wife

1305 Busch Avenue Davenport IA 52803

Photo Reference: 1751-35



date: c.1880

Street#: 1307

Classification: B

Site#: 82-10-BP-1307

Owner: Collene R. Williams

134 Forest Rd.

Davenport IA 52803

Title Holder: Same



DAVENPORT SURVEY 1982

DISTRICT: McClellan Heights

Street: Crestwood

Map#: 5

Street#: 11

Classification: B

date: 1919

Owner: Mary L. Dankert

11 Crestwood Terrace

Davenport, IA 52803

Title Holder: Same

Photo Reference: 1751-33

date: 1919

Street#: 15 Classification: B

Owner: David P. Miller & Wife

15 Crestwood Terrace

Davenport, IA 52803

Title Holder: Same

Photo Reference: 1751-31,32

date: 1924

Classification: B Street#: 19

Owner: John N. Hickey

19 Crestwood Terrace

Davenport IA 52803

Title Holder: Same

Photo Reference: 1751-30

date: 1924

Street#: 23 Classification: B

Owner: Gloria Dusenberry

23 Crestwood Terrace

Davenport IA 52803

Title Holder: Hilda A. Sluyter

Photo Reference: 1751-29



82-10-XM-15 Site#:



Site#: 82-10-XM-19



Site#: 82-10-XM-23



DAVENPORT SURVEY 1982

DISTRICT: McClellan Heights

Street: Crestwood

Map#: 5

Street#: 27

date: 1919

Classification: B

Site#: 82-10-XM-27

Owner: Sophie E. Roberts

James W. Roberts, Jr. 27 Crestwood Terrace Davenport IA 52803

Title Holder: Same

Photo Reference: 1751-28

date: 1951

Street#: 31

Classification: B

Site#: 82-10-XM-31

Owner: Perry W. Gere and Wife

31 Crestwood Terrace

Davenport IA 52803

Title Holder: Same

Photo Reference: 1751-27



date: 1926

Street#: 37

Classification: B

Site#: 82-10-XM-37

Owner: Gerald S. and Ellen E. Kertesz

37 Crestwood Terrace Davenport IA 52803

Title Holder: Florence M. Lindburg

37 Crestwood Trail
Davenport IA 52803

Photo Reference: 1751-26



date: 1949

Street#: 43

Classification: B

Owner: John A. Cogan and Wife

43 Crestwood Terrace

Davenport IA 52803

Title Holder: Same

Photo Reference: 1751-25



DAVENPORT SURVEY 1982

DISTRICT: McClellan Heights

Street: Crestwood

Map#: 5

date: 1924

Street#: 47

Classification: B

Site#: 82-10-XM-47

Owner: Richard F. Johnson

47 Crestwood Terrace

Davenport IA 52803

Title Holder: Same

Photo Reference: 1751-24



date: c.1925

Street#: 51

Classification: B

Site#: 82-10-XM-51

Owner: Daniel E. And Kathleen P. Winters

51 Crestwood Terrace

Davenport IA 52803

Title Holder: Same

Photo Reference: 1751-23



date: 1923

Street#: 55

Classification: B

Site#: 82-10-XM-55

Owner: Thomas J. and Lee Ann Dubert

55 Crestwood Terrace

Davenport IA 52803

Title Holder: Florence L. Richter

Photo Reference: 1751-22



date: 1922

Street#: 59

Classification: B

Site#: 82-10-XM-59

Owner: Dale B. Jones and Wife

59 Crestwood Terrace

Davenport IA 52803

Title Holder: Same

Photo Reference: 1751-21



DAVENPORT SURVEY 1982

DISTRICT: McClellan Heights

Street: Crestwood

Map#: 5

date: 1924

Street#: 63

Classification: B

Site#: 82-10-XM-63

Owner: Dennis A. and Elia L. Johns

63 Crestwood Terrace

Davenport IA 52803

Title Holder: Same

Photo Reference: 1751-20

date: 1923

Street#: 67

Classification: B

Site#: 82-10-XM-67

Owner: George H. Nitschke and Wife

67 Crestwood Terrace

Davenport IA 52803

Title Holder: Same

Photo Reference: 1751-19

date: 1950

Street#: 71

Classification: B

Site#: 82-10-XM-71

Owner: James C. Dynes and Wife

71 Crestwood Terrace

Davenport IA 52803

Title Holder: Same

Photo Reference: 1751-18



DAVENPORT SURVEY 1982

DISTRICT: McClellan Heights

Street: Crestwood

Map#: 5

date: 1925

Street#: 10

Classification:

Site#: 82-10-XM-10

Owner: Gerald R. Bernauer & Wife

10 Crestwood Terrace Davenport, IA 52803

Title Holder: Same

Photo Reference: 1754-13A

date: 1927

Street#: 12

Classification:

Site#: 82-10-XM-12

Owner: Larry L. Morse & Wife

12 Crestwood Terrace

Davenport, IA 52803

Title Holder: Same

Photo Reference: 1754-12A

date: 1925

Street#: 14

Classification:

82-10-XM-14 Site#:

Owner: David B. and Marion V. Rose

R.R. 1

Jim Falls, WI

Title Holder: Same

Photo Reference: 1754-11A

date: 1952

Street#: 18

Classification:

82-10-XM-18 Site#:

Owner: Glenn E. Major & Wife

18 Crestwood Terrace

Davenport, IA 52803

Title Holder: Same

Photo Reference: 1754-10A



DAVENPORT SURVEY 1982

DISTRICT: McClellan Heights

Street: Crestwood

Map#: 5

date: 1923

Street#: 20

Classification: B

Site#: 82-10-XM-20

Owner: Richard O. Litt & Wife 20 Crestwood Terrace Davenport, IA 52803

Title Holder: Same

Photo Reference: 1754-9A

date: 1927

Street#: 46

Classification: B

Site#: 82-10-XM-46

Owner: Hugh A. and Deborah S. Stafford

46 Crestwood Terrace
Davenport, IA 52803

TitleHolder: Same

Photo Reference: 1754-7A,8A

date: 1936

Street#: 52

Classification:

C

Site#: 82-10-XM-52

Owner: Michael A. Champion & Wife 52 Crestwood Terrace

Davenport, IA 52803

Title Holder: Same

Photo Reference: 1753-6; 1754-6A

date: 1936

Street#: 56

Classification:

Owner: Harry E. & Susan E. Hunt 56 Crestwood Terrace Davenport, IA 52803

Title Holder: Howard C. Zuber

4343 Wittman Dr.

Davenport, IA

Photo Reference: 1753-7,8; 1754-4A,5A

C

Site#: 82-10-XM-56



DAVENPORT SURVEY 1982

DISTRICT: McClellan Heights

Street: Crestwood

Map#: 5

....

date: c.1925

Classification: B

Site#: 82-10-XM-62

Owner: Marjorie W. Lee

62 Crestwood Terrace

Davenport, IA 52803

Title Holder: Same

Street#: 62

Street#: 70

Photo Reference: 1754-3A, 1752-37

date: 1923

Classification: B

Site#: 82-10-XM-70

Owner: James P. Enright & Wife

70 Crestwood Terrace

Davenport, IA 52803

Title Holder: Same

Photo Reference: 1752-35,36



DAVENPORT **SURVEY 1982**

DISTRICT: McClellan Heights

Street: East St.

Map#: 5

date: 1928

Street#: 2409

Classification: B

Site#: 82-10-EA-2409

Owner: Christine E. Donaldson

2409 East St.

Davenport IA 52803

Title Holder: Same

Photo Reference: 1758-21A

date: c.1925

Street#: 2501

Classificaton:

Site#: 82-10-EA-2501

Owner: Mary L. Villinis

2501 East St.

Davenport IA 52803

Title Holder: Same

Photo Reference: 1758-30A

date: c.1035

Street#: 2505

Classification:

Site#: 82-10-EA-2505

Owner: Paul J. Gardner & Wife

2505 East St.

Davenport IA 52803

Title Holder: Same

Photo Reference: 1758-31A

date: 1931

Street#: 2509

Classification:

Site#: 82-10-EA-2509

Owner: J. Ward Josephson

Lydia M. Edens

2509 East St.

Davenport IA 52803

Title Holder: Same

Photo Reference: 1758-32A





DAVENPORT SURVEY 1982

DISTRICT: McClellan Heights

Street: East St.

Map#: 5

Street#: 2513

date: c.1910

Classification:

Site#: 82-10-EA-2513

Owner: Forrest D. & Maureen J. Belzer

2513 East St.

Davenport IA 52803

Title Holder: Same

Photo Reference: 1758-33A

date: c.1940

Street#: 2517 Classification:

Site#: 82-10-EA-2517

Owner: Mabel Kress L/E

2517 East St.

Davenport IA 52803

Title Holder: Same

Photo Reference: 1757-29



date: 1939

Street#: 2521

Classification:

В

Site#: 82-10-EA-2521

Owner: Betty Weinzweig

2521 East St.

Davenport IA 52803

Title Holder: Same

Photo Reference: 1758-34A



Street#: 2529

date: c.1940 Classification:

eetr: 2329

Owner: Alan J. Smith 2529 East St.

Davenport IA 52803

Title Holder: Same

Photo Reference: 1758-35A



DAVENPORT SURVEY 1982

DISTRICT: McClellan Heights

Street: East St.

Map#: 5

date: moved 1939

Street#: 2533

Classification: B

Site#: 82-10-EA-2533

Owner: Maryanna Gravitt

2533 East St.

Davenport IA 52803

Title Holder: Same

Photo Reference: 1759-1A

date: 1915

Street#: 2557

Classification:

Owner: John V. Kennefick Jr. & Wife

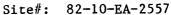
2557 East St.

Davenport IA 52803

Title Holder: Same

Photo Reference: 1757-20







DAVENPORT SURVEY 1982

DISTRICT: McClellan Heights

Street: East St.

Map#: 5

date: c.1925

Street#: 2412

Classification: B

Site#: 82-10-EA-2412

Owner: Richard R. & Linda H. Weeks

2412 East St.

Davenport IA 52803

Title Holder: Same

Photo Reference: 1758-22A

date: c.1915

Street#: 2422 Classification: B

Site#: 82-10-EA-2422

Owner: Ruth Cahn

Box 434

Davenport IA 52803

Title Holder: Same

Photo Reference: 1758-23A

date: c.1920

Street#: 2428

Classification: B

2420

Owner: Alfred L. Tate & Wife

2428 East St.

Davenport IA 52803

Title Holder: Same

Photo Reference: 1758-24A

date: c.1920

Street#: 2432

Classification:

Owner: Ricardo R. & Marie J. Sanchez

2432 East St.

Davenport IA 52803

Title Holder: Same

Photo Reference: 1758-25A



Site#:

Site#: 82-10-EA-2432

82-10-EA-2428



DAVENPORT SURVEY 1982

DISTRICT: McClellan Heights

Street: East St.

Map#: 5

Street#: 2506

Classification: A

Site#: 82-10-EA-2506

Owner: Frederick W. & Wendy A. Kremin

2506 East St.

Davenport IA 52803

Title Holder: Same

Photo Reference: 1758-26A,27A

date: 1942

Street#: 2512

Classification: C

Site#: 82-10-EA-2506

Owner: William C. and Evelyn Barton

2512 East St.

Davenport IA 52803

Title Holder: Same

Photo Reference: 1758-28A

date: c.1920

Street#: 2516

Classification: B

Owner: Dorothy M. Bronner

2516 East St.


Davenport IA 52803

Title Holder: Same

Photo Reference: 1758-29A



82-10-EA-2516



DAVENPORT SURVEY 1982

DISTRICT: McClellan Heights

Street: Edgehill

Map#: 5

Street#: 16

Classification: A

Site#: 82-10-EG-16

Owner: Raymond T. Walton & Wife

16 Edgehill Terrace Davenport IA 52803

Title Holder: Same

Photo Reference: 1753-13,14,17

date: c.1915

Street#: 22

Classification: B

Site#: 82-10-EG-22

Owner: William H. Webb

22 Edgehill Terrace

Davenport IA 52803

Title Holder: Same

Photo Reference: 1753-11,12

date: c.1915

Street#: 26

Classification: B

Site#: 82-10-EG-26

Owner: Larry W. and Kim A. Armer

26 Edgehill Terrace

Davenport IA 52803

Title Holder: Same

Photo Reference: 1753-10



date: c.1915

Street#: 36

Classification: B

Site#: 82-10-EG-36

Owner: Richard W. Stebens and Wife

36 Edgehill Terrace

Davenport IA 52803

Title Holder: Same

Photo Reference: 1747-11



DAVENPORT SURVEY 1982

DISTRICT: McClellan Heights

Street: Edgehill

Map#: 5

date: c.1920

Street#: 40

Classification: B

Site#: 82-10-EG-40

Owner: Thomas N. Kamp and Wife

40 Edgehill Terrace

Davenport IA 52803

Title Holder: Same

Photo Reference: 1747-12,13



DAVENPORT SURVEY 1982

DISTRICT: McClellan Heights

Street: Edgehill

Map#: 5

date: c.1915

Classification: B

Site#: 82-10-EG-11

Street#: 11

Owner: Donald E. and Linda E. Abel

11 Edgehill Terrace Davenport IA 52803

Title Holder: Same

Photo Reference: 1754-28A



date: c.1920

Street#: 17

Classification: B

Site#: 82-10-EG-17

Owner: William B. Farmer and Wife

17 Edgehill Terrace Davenport IA 52803

Title Holder: Same

Photo Reference: 1754-27A



date: c.1925

Street#: 23

Classification: B

Site#: 82-10-EG-23

Owner: Donald R. Wysoske and Wife

23 Edgehill Terrace Davenport IA 52803

Title Holder: Same

Photo Reference: 1754-25A



Street#: 29

Classification: A

Site#: 82-10-EG-29

Owner: Margaret T. Baldwin

29 Edgehill Terrace

Davenport IA 52803

Title Holder: Same

Photo Reference: 1754-24A, 1760-17

DAVENPORT SURVEY 1982

DISTRICT: McClellan Heights Street: Edgehill Map#: 5

Street#: 31 Classification: A Site#: 82-10-EG-31

Owner: Betty Kocher

31 Edgehill Terrace Davenport IA 52803

Title Holder: Same

Photo Reference: 1754-23A, 26A, 1760-16

date: c.1915

Street#: 35 Classification: B Site#: 82-10-EG-35

Owner: Timothy W. Lepzcyk
Susan S. Guess-Lepzcyk

35 Edgehill Terrace Davenport IA 52803

Title Holder: Same

Photo Reference: 1748-11



DAVENPORT SURVEY 1982

DISTRICT: McClellan Heights

Street: Essex

Map#: 5

Street#: 109

Classification: B

date: 1929

Site#: 82-10-EX-109

Owner: James D. and Pamela M. Anderson

109 Essex Lane

Davenport IA 52803

Title Holder: Same

Photo Reference: 1763-12A

date: c.1930

Street#: 121

Classification:

Site#: 82-10-EX-121

Owner: Connie J. Schrupp 121 Essex Lane

Davenport IA 52803

Title Holder: Jonathan Weigle

215 Bechtel Rd.

Bettendorf IA

Photo Reference: 1763-11A



date: 1922

Street#: 123

Classification:

Site#: 82-10-EX-123

Owner: Roger K. and Deanna L. Hains

309 Crestline Dr. Bettendorf IA

Title Holder: Same

Photo Reference: 1763-10A

date: c.1925

Street#: 125

Classification:

Site#: 82-10-EX-125

Owner: Meg M. McNamara 125 Essex Lane

Davenport IA 52803

Title Holder: Same

Photo Reference: 1763-9A



DAVENPORT SURVEY 1982

DISTRICT: McClellan Heights

Street: Essex

Map#: 5

date: 1939

Street#: 126

Classification:

Site#: 82-10-EX-126

Owner: Edmund H. Carleton

126 Essex Lane

Davenport IA 52803

Title Holder: Same

Photo Reference: 1763-14A

date: 1940

Street#: 202

Classification:

Site#: 82-10-EX-202

Owner: Laurence J. Weinecke and Wife

202 Essex lane

Davenport IA 52803

Title Holder: Same

Photo Reference: 1763-8A

date: 1940

Street#: 206

Classification:

Owner: Caroline Kimple

206 Essex Lane

Davenport IA 52803

Title Holder: Same

Site#: 82-10-EX-206

Photo Reference: 1763-7A

date: 1927

Classification: B Street#: 210

Owner: Rex E. Grove and Wife

210 Essex Lane

Davenport IA 52803

Title Holder: Same

Photo Reference: 1763-6A

Site#: 82-10-EX-210



DAVENPORT SURVEY 1982 (

DISTRICT: McClellan Heights

Street: Essex

Map#: 5

date: 1924

Street#: 214

Classification: B

Site#: 82-10-EX-210

Owner: Gary L. Freeman and Wife

214 Essex Lane

Davenport IA 52803

Title Holder: Same

Photo Reference: 1763-5A

date: 1937

Street#: 218

Classification:

Owner: Curtis E. and Caroline R. Beason

218 Essex Lane

Davenport IA 52803

Title Holder: Same

Photo Reference: 1763-4A

date: 1922

Owner: John S. Post and Wife

222 Essex Lane

Davenport IA 52803

Title Holder: Same

Street#: 222

Photo Reference: 1763-3A

date: 1920

Classification: B Street#: 230

Owner: Carolyn S. and Isadore J. Katz

230 Essex Lane

Davenport IA 52803

Title Holder: Same


Photo Reference: 1763-2A



82-10-EX-218



Site#: 82-10-EX-222



Site#: 82-10-EX-230



DAVENPORT SURVEY 1982

DISTRICT: McClellan Heights

Street: Fernwood

Map#: 5

date: 1924

Street#: 105

Classification: B

Site#: 82-10-FD-105

Owner: George R. Wissing

105 Fernwood Avenue

Davenport IA 52803

Title Holder: Same

Photo Reference: 1763-25A

date: 1931

Street#: 115

Classification:

Site#: 82-10-FD-115

Owner: Mark J. Schwab

115 Fernwood Avenue Davenport IA 52803

Title Holder: Raymond V. Dunlavy

Box 275

Davenport IA 52803

Photo Reference: 1763-23A,24A

date: 1924

Street#: 119

Classification:

Site#: 82-10-FD-119

Owner: Michael J. Laas and Wife

119 Fernwood Avenue

Davenport IA 52803

Title Holder: Same

Photo Reference: 1763-22A

date: 1949

Street#: 123

Classification:

Owner: Van J. Symons & Wife

2730 Arapahoe Lane

Provo, UT 84604

Title Holder: Same

Photo Reference: 1763-21A





DAVENPORT SURVEY 1982

DISTRICT: McClellan Heights Street: Fernwood

Map#: 5

date: 1940

Street#: 203

Classificaton: B

Site#: 82-10-FD-203

Owner: Carl H. Gehrmann

203 Fernwood AVenue

Davenport IA 52803

Title Holder: Same

Photo Reference: 1756-36,37

date: 1930

Street#: 205

Classification: B

Site#: 82-10-FD-205

Owner: John D. Stonebraker

205 Fernwood Avenue

Davenport IA 52803

Title Holder: Same

Photo Reference: 1756-35

date: 1936

Street#: 211

Classification: B

82-10-FD-211 Site#:

Owner: Byron W. Rovini and Wife

211 Fernwood Avenue

Davenport IA 52803

Title Holder: Same

Photo Reference: 1756-34



date: 1925

Street#: 215

Classification:

Owner: Fred W. and Ruth M. Adams

215 Fernwood Avenue

Davenport IA 52803

Title Holder: Same

Photo Reference: 1756-33



DAVENPORT SURVEY 1982

DISTRICT: McClellan Heights

Street: Fernwood

Map#: 5

date: 1941

Street#: 233

Classification:

Site#: 82-10-FD-233

Owner: Richard R. Weeks and Wife

233 Fernwood Avenue

Davenport IA 52803

Title Holder: Same

Photo Reference: 1756-30

date: 1928

Street#: 243

Classification:

Site#: 82-10-FD-243

Owner: Gilbert F. Miller and Wife

243 Fernwood Avenue

Davenport IA 52803

Title Holder: Same

Photo Reference: 1756-29



date: 1928

Street#: 249

Classification:

Site#: 82-10-FD-249

Owner: William F. Flaherty

249 Fernwood Avenue

Davenport IA 52803

Title Holder: Same

Photo Reference: 1756-28



date: 1931

Classification:

Site#: 82-10-FD-253

Owner: Robert L. Ray and Wife


253 Fernwood Avenue

Davenport IA 52803

Title Holder: Same

Street#: 253

Photo Reference: 1756-27



DAVENPORT SURVEY 1982 (

DISTRICT: McClellan Heights

Street:

Fernwood

Map#: 5

date: c.1925

Street#:

Classification:

Site#: 82-10-FD-257

Owner: Robert R. Hansen and Wife

257 Fernwood Avenue

Davenport IA 52803

Title Holder: Same

Photo Reference: 1756-25,26



DAVENPORT SURVEY 1982

DISTRICT: McClellan Heights

Street: Fernwood

Map#: 5

date: c.1915

Street#: 128

Classification:

Site#: 82-

: 82-10-FD-128

Owner: John C. Wirtz and Wife

128 Fernwood Avenue

Davenport IA 52803

Title Holder: Same

Photo Reference: 1763-204

date: 1934

Street#: 130

Classification: B

Site#: 82-10-FD-130

Owner: Marjorie L. Roberts

130 Fernwood Avenue

Davenport IA 52803

Title Holder: Same

Photo Reference: 1763-19A



date c.1915

Street#: 136

Classification:

Site#: 82-10-FD-136

Site#: 82-10-FD-142

Owner: Edwin G. Winborn and Wife

136 Fernwood Avenue

Davenport IA 52803

Title Holder: Same

Photo Reference: 1763-18A



date: 1921 Classification: B

Owner: Louis J. and Judith L. Diamond

142 Fernwood Avenue

Davenport IA 52803

Title Holder: Same

Street#: 142

Photo Reference: 1763-17A



DAVENPORT SURVEY 1982

DISTRICT: McClellan Heights

Street: Fernwood

Map#: 5

date: 1922

Street#: 158

Classification:

Owner: John C. and Ruth Ann Wirtz

128 Fernwood Avenue Davenport IA 52803

Title Holder: Carmel D. Lillis

158 Fernwood

Davenport IA 52803

Photo Reference: 1763-16A



Street#: 162

Classification:

Owner: Fred C. and Martha B. Burnham

162 Fernwood Avenue Davenport IA 52803

Title Holder: Same

Photo Reference: 1763-15A



date: c.1940

Street#: 206

Classificatoin: B

Site#: 82-10-FD-206

Owner: Catherine C. Graham 206 Fernwood Avenue

Davenport IA 52803

Title Holder: Same

Photo Reference: 1755-25A



date: 1929

Street#: 210

Classification: B


Site#: 82-10-FD-210

Owner: Anne T. and Paul H. Beckman

210 Fernwood Avenue Davenport IA 52803

Title Holder: Same

Photo Reference: 1755-23A,24A



DAVENPORT SURVEY 1982

DISTRICT: McClellan Heights

Street: Fernwood Map#: 5

date: 1948

Street#: 214

Classification: В

Site#: 82-10-FD-214

Owner: Margaret M. Wells

214 Fernwood Avenue

Davenport IA 52803

Title Holder: Same

Photo Reference: 1755-22A

date: 1928

Street#: 218

Classification:

Site#: 82-10-FD-218

Owner: David M. Votroubek

218 Fernwood Avenue

Davenport IA 52803

Title Holder: Same

Photo Reference: 1755-21A

date: 1925

Street#: 222

Classification: B

Site#: 82-10-FD-222

Owner: Ella M. McNamara

222 Fernwood Avenue

Davenport IA 52803

Title Holder: Same

Photo Reference: 1755-20A

date: 1934

Street#: 234

Classification:

Site#:

82-10-FD-234

Owner: Harry G. Friedman and Wife

234 Fernwood Avenue

Davenport IA 52803

Title Holder: Same

Photo Reference: 1755-19A









DAVENPORT SURVEY 1982 (

DISTRICT: McClellan Heights

Street: Fernwood

В

Map#: 5

date: 1938

Classifiction:

Site#: 82-10-FD-236

Street#: 236

Owner: Robert C. Coryn and Wife

236 Fernwood Avenue

Davenport IA 52803

Title Holder: Same

Photo Reference: 1755-18A

FUTABLE.

date: 1954

Street#: 238

Classification:


Site#: 82-10-FD-238

Owner: Dudley C. Lowry and Wife

238 Fernwood Avenue Davenport IA 52803

Title Holder: Same

Photo Reference: 1755-17A



date: 1929

Street#: 242

Classification:

Site#: 82-10-FD-242

Owner: Robert O. Votroubek and Wife

242 Fernwood Avenue Davenport IA 52803

Title Holder: Same

Photo Reference: 1755-16A



date: 1942

Classification:

Site#: 82-10-FD-246


Owner: Richard J. Permantier

250 Fernwood Avenue Davenport IA 52803

Title Holder: Same

Street#: 246

Photo Reference: 1755-15A



DAVENPORT SURVEY 1982

DISTRICT: McClellan Heights

Street: Fernwood

Map#: 5

date: 1942

Street#: 250

Classification: H

Site#: 82-10-FD-250

Owner: Mary L. Zieke

250 Fernwood Avenue

Davenport IA 52803

Title Holder: Same

Photo Reference: 1755-14A

date: 1927

Street#: 254

Classification:

Site#: 82-10-FD-254

Owner: Arthur H. Sebelien

254 Fernwood Avenue

Davenport IA 52803

Title Holder: Same

Photo Reference: 1755-13A

date: 1927 -

Street#: 256

Classification:

Owner: Richard F. Castner and Wife

256 Fernwood Avenue

Davenport IA 52803

Title Holder: Same

Photo Reference: 1755-12A

date: 1927

Street#: 258 Classification:

Owner: Paul E. Towne

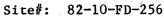
258 Fernwood Avenue

Davenport IA 52803

Title Holder: Same

Photo Reference: 1755-11A







Site#: 82-10-FD-258



DAVENPORT SURVEY 1982 (

DISTRICT: McClellan Heights

Street:

Fernwood

Map#: 5

date: 1925

Street#:

Classification: B

82-10-ED-260


Owner: Luman A. and Mabel E. Beaumont

260 Fernwood Avenue

Davenport IA 52803

Title Holder: Same

Photo Reference: 1755-10A



date: 1925

Street#: 262

Classification:

Site#: 82-10-FD-262

Owner: Antoinette A. Benson

262 Fernwood Avenue

Davenport IA 52803

Title Holder: Same

Photo Reference:



date: 1927

Street#:

Classification: B

Site#: 82-10-FD-266

Owner: Raphy P. Dadaian and Wife

266 Fernwood Avenue

Davenport IA 52803

Title Holder: Same

Photo Reference: 1755-8A



DAVENPORT **SURVEY 1982**

DISTRICT: McClellan Heights

Street: Forest

Map#: 5

Street#: 5

Classification: A

Site#: 82-10-FS-5

Owner: Daniel D. Palmer and Wife

5 Forest Rd.

Davenport IA 52803

Title Holder: Same

Photo Reference: 1760-13,14,15

Street#: 51

Classification: A

Site#: 82-10-FS-51

Owner: Dora B. Friederichs

4026 Jersey Ridge

Davenport IA 52803

Title Holder: Same

Photo Reference: 1749-3,3A, 1750-8

date: 1955

Street#: 67

Classification: C

Site#: 82-10-FS-67

Owner: Robert F. Heysinger

67 Forest Rd.

Davenport IA 52803

Title Holder: Same

Photo Reference: 1749-4A

date: 1950

Street#: 77

Classification: C


Owner: Raino J. Mongiat and Wife

77 Forest Rd.

Davenport IA 52803

Title Holder: Same

Photo Reference: 1749-5A



DAVENPORT SURVEY 1982

DISTRICT: McClellan Heights Street: Forest

Map#: 5

date: 1923

Street#: 111

Classification: B

Site#: 82-10-FS-111

Owner: Theodore F. Olt, Jr. and Wife

111 Forest Rd.

Davenport IA 52803

Title Holder: Same

Photo Reference: 1749-11A



date: 1923

Street#: 119

Classification: B

Site#: 82-10-FS-119

Owner: Charles H. Wallace and Wife

119 Forest Rd.

Davenport IA 52803

Title Holder: Same

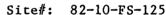
Photo Reference: 1749-12A



date: 1951

Street#: 125

Classification: C



Owner: John M. Searles

125 Forest Rd.

Davenport IA 52803

Title Holder: Same

Photo Reference: 1749-13A



date: 1951

Street#: 129

Classification: B


Site#: 82-10-FS-129

Owner: Elaine H. Gottlieb 129 Forest Rd.

Davenport IA 52803

Title Holder: Same

Photo Reference: 1749-14A



DAVENPORT SURVEY 1982

DISTRICT: McClellan Heights

Street: Forest

Map#: 5

date: 1928

Street#: 133

Classification: B

Site#: 82-10-FS-133

Owner: Richard L. Kreiter

133 Forest Rd.

Davenport IA 52803

Title Holder: Same

Photo Reference: 1749-15A



date: 1922

Street#: 137

Classification: B

Classification: B

Site#: 82-10-FS-137

Owner: Richard L. Wolfe and Wife

137 Forest Rd.

Davenport IA 52803

Title Holder: Same

Photo Reference: 1749-16A



Site#: 82-10-FS-139

date: 1931

Owner: Leslie W. Mooney and Wife

139 Forest Rd.

Davenport IA 52803

Title Holder: Same

Street#: 139

Photo Reference: 1749-17A



Site#: 82-10-FS-141

date: 1924 Street#:

Classification: B


Owner: Conrad J. and Eileen R. Reinhard

141 Forest Rd.

Davenport IA 52803

Title Holder: Same

Photo Reference: 1749-18A



DAVENPORT SURVEY 1982

DISTRICT: McClellan Heights

Street: Forest

Map#: 5

Street#: 143

Classification: C

Site#: 82-10-FS-143

Owner: Hugo C. and Mary J. Arp, Jr.

143 Forest Rd.

Davenport IA 52803

Title Holder: Same

Photo Reference: 1749-19A

date: c.1925

Street#: 145

Classification: B

Site#: 82-10-FS-145

Owner: Byron L. Tweeten and Wife

145 Forest Rd.

Davenport IA 52803

Title Holder: Same

Photo Reference: 1749-20A



n: B Site#: 82-10-FS-147

date: 1<u>9</u>21

Street#: 147

Classification: B

date: 1925

Owner: Richard J. and Carol Lindorfer

147 Forest Rd.

Davenport IA 52803

Title Holder: Same

Photo Reference: 1749-21A



Classification: B Site#: 82-10-FS-159

Street#: 159 Classifi

Owner: Arnold A. Vesely and Wife

159 Forest Rd.

Davenport IA 52803

Title Holder: Same

Photo Reference: 1749-22A



DAVENPORT SURVEY 1982

DISTRICT: McClellan Heights

Street: Forest

Map#: 5

Street#: 161

date: 1921 Classification: B

Site#: 82-10-FS-161

Owner: Viola D. Bawden 161 Forest Rd.

Davenport IA 52803

Title Holder: Same

Photo Reference: 1749-23A

date: 1921

Street#: 205

Classification: B

Owner: John F. and Patricia A. Blackman

205 Forest Rd.

Davenport IA 52803

Title Holder: Same

Photo Reference: 1756-7

date: 1921

Street#: 211

Classification: B

Owner: Dudley A. Stevenson

211 Forest Rd.

Davenport IA 52803

Title Holder: Same

Photo Reference: 1756-8

date: 1921

Street#: 217

Classification: B

Owner: Jane E. Werner

217 Forest Rd.

Davenport IA 52803

Title Holder: Same

Photo Reference: 1756-9




Site#: 82-10-FS-205



Site#: 82-10-FS-211



82-10-FS-217 Site#:



DAVENPORT SURVEY 1982

DISTRICT: McClellan Heights

Street: Forest

Map#: 5

date: c.1930

Street#: 223

Classification: B

Site#: 82-10-FS-223

Owner: Leon F. Wernentin and Wife

223 Forest Rd.

Davenport IA 52803

Title Holder: Same

Photo Reference: 1756-10

date: 1925

Street#: 227

Classification: B

Site#: 82-10-FS-227

Owner: Madeleine O. and Robert E. Sonneville

227 Forest Rd.

Davenport IA 52803

Title Holder: Same

Photo Reference: 1756-11

date: 1922

Street#: 301

Classification: B

Owner: Dorothy P. Wittenmeyer

301 Forest Rd.

Davenport IA 52803

Title Holder: Same

Photo Reference: 1756-12

date: 1922

Street#: 303 Classification: B

Owner: Daniel S. Riefe

303 Forest Rd.

Davenport IA 52803

Title Holder: Same

Photo Reference: 1756-13







Site#: 82-10-FS-303



DAVENPORT SURVEY 1982

DISTRICT: McClellan Heights

Street: Forest

Map#: 5

date: 1923

Street#: 307

Classification: B

Site#: 82-10-FS-307

Owner: Frances M. Collins 307 Forest Rd.

Davenport IA 52803

Title Holder: Same

Photo Reference: 1756-14

date: 1922

Street#: 309 Classificaton: B

Site#: 82-10-FS-309

Owner: Edna N. Echols, L/E 723 Lincoln Rd.

Bettendorf, IA

Title Holder: Same

Photo Reference: 1756-15



date: 1923

Street#: 317

Classification: B

Site#: 82-10-FS-317

Owner: Robert D. Gardner and Wife

317 Forest Rd.

Davenport IA 52803

Title Holder: Same

9

Site#: 82-10-FS-321

Photo Reference: 1756-16

date: 1922

Classification:

Owner: Ellen A. Morrissey 321 Forest Rd.

Davenport IA 52803

Title Holder: Same

Street#: 321

Photo Reference: 1756-17



DAVENPORT SURVEY 1982,

DISTRICT: McClellan Heights

Street: Forest

Map#: 5

Street#: 325

date: 1925

Classification: B

Site#: 82-10-FS-325

Owner: Jose L. Bucksbaum and Wife

325 Forest Rd.

Davenport IA 52803

Title Holder: Same

Photo Reference: 1756-18

-

date: 1924

Street#: 329

Classification: B

Site#: 82-10-FS-329

Owner: David L. and Karen R. Colgan

329 Forest Rd.

Davenport IA 52803

Title Holder: John A. Bowman and Wife

25 Riverview Park Bettendorf IA

Photo Reference: 1756-19



date: 1951

Street#: 333

Classification: B

Site#: 82-10-FS-333

Owner: Marjorie M. Roche

333 Forest Rd.

Davenport IA 52803

Title Holder: Same

Photo Reference: 1756-20

date: 1948

Street#: 335

Classification:

82-10-FS-335

Owner: Florence E. Bates

335 Forest Rd.

Davenport IA 52803

Title Holder: Same



DAVENPORT SURVEY 1982

DISTRICT: McClellan Heights

Site: Forest

Map#: 5

date: c.1940

Street#: 339

Classification:

Site#: 82-10-FS-339

Owner: Emily A. Giraldi

339 Forest Rd.

Davenport IA 52803

Title Holder: Same

Photo Reference: 1756-22

date: 1926

Street#: 351

Classification:

Site#: 82-10-FS-351

Owner: James A. and Ann Payne, Jr.

351 Forest Rd.

Davenport IA 52803

Title Holder: Same

Photo Reference: 1756-23

date: 1926

Street#: 353

Classifiction: B

Site#: 82-10-FS-353

Owner: Citizens Federal Savings and Loan Assn.

101 W. 3rd St.

Davenport IA 52803

Title Holder: Same





DAVENPORT SURVEY 1982,

DISTRICT: McClellan Heights Street: Forest

Map#: 5

date: 1954

Street#: 10

Classification: C

Site#: 82-10-FS-10

Owner: Karl W. Wagner and Wife

10 Forest Rd.

Davenport IA 52803

Title Holder: Henrietta B. and Phillip D. Adler

Photo Reference: 1748-26

date: 1915

Street#: 102

Classification: B

Site#: 82-10-FS-102

Owner: John J. Schmid

102 Forest Rd.

Davenport IA 52803

Title Holder: Same

Photo Reference: 1747-35

date: 1923

Street#: 112

Classification: B

Site#: 82-10-FS-112

Owner: Phyllis T. and Charles A. Ruhl

112 Forest Rd.

Davenport IA 52803

Title Holder: Same

Photo Reference: 1750-12

date: 1921

Street#: 118

Classification: B

Site#: 82-10-FS-118


Owner: Marshall E. Smith and Wife

118 Forest Rd.

Davenport IA 52803

Title Holder: Same







DAVENPORT SURVEY 1982

DISTRICT: McClellan Heights

Street: Forest

Map#: 5

date: 1921

Street#: 124

Classification: B

Site#: 82-10-FS-124

Owner: Dorothy H. Schwind

124 Forest Rd.

Davenport IA 52803

Title Holder: Same

Photo Reference: 1750-14

date: 1922

Street#: 126

Classification: B

Site#: 82-10-FS-126

Owner: Peter S. and Kay K. Runge

2541 Columbia Avenue

Davenport IA

Title Holder: Lawrence I. Satin and Wife

4508 Bunker Hill Dr.

Bettendorf IA

Photo Reference: 1750-15

date: 1922

Street#: 130

Classification: B

Site#: 82-10-FS-130

Owner: John G. Rock, Sr.

130 Forest Rd.

Davenport IA 52308

Title Holder: Same

Photo Reference: 1750-16,17

date: 1925

Street#: 134

Classification:


Site#: 82-10-FS-134

Owner: Collene R. Williams

134 Forest Rd.

Davenport IA 52803

Title Holder: Same



DAVENPORT SURVEY 1982

DISTRICT: McClellan Heights

Street: Forest

Map#: 5

date: c.1920

Street#: 136

Classification: B

Site#: 82-10-FS-136

Owner: Michael C. Hlavaty

136 Forest Rd.

Davenport IA 52803

Title Holder: Same

Photo Reference: 1750-19



date: c.1920

Street#: 140

Classification: B

Site#: 82-10-FS-140

Owner: George F. Leonard and Wife

140 Forest Rd.

Davenport IA 52803

Title Holder: Same

Photo Reference: 1750-20



Site#: 82-10-FS-142

Street#: 142

date: c.1920 Classification: B

Owner: Joseph L. and Jane P. Dagnon

142 Forest Rd.

Davenport IA 52803

Title Holder: Same

Photo Reference: 1750-21



Site#: 82-10-FS-144

date: 1921: 144 Classification: B

Street#: 144 Clas

Owner: Jack S. Green

144 Forest Rd.

Davenport IA 52803

Title Holder: Same



DAVENPORT SURVEY 1982

DISTRICT: McClellan Heights

Street: Forest

Map#: 5

Street#: 148

date: c.1920

Classification: B

Site#: 82-10-FS-148

Owner: Richard E. and Mary L. Erickson

148 Forest Rd.

Davenport IA 52803

Title Holder: Same

Photo Reference: 1750-23



date: 1921

Street#: 160

Classification: B

Site#: 82-10-FS-160

Owner: Virginia C. Burtt

160 Forest Rd.

Davenport IA 52803

Title Holder: Same

Photo Reference: 1750-24



date: c.1920

Street#: 202

Classification: B

Site#: 82-10-FS-202

Owner: Tim H. and Roberta J. Bates, Jr.

202 Forest Rd.

Davenport IA 52803

Title Holder: Same

Photo Reference: 1753-28

Site#: 82-10-FS-206

Street#: 206

date: 1924 Classification: B

Owner: Walter K. and Nancy D. Priester

206 Forest Rd.

Davenport IA 52803

Title Holder: Same



DAVENPORT SURVEY 1982(

DISTRICT: McClellan Heights

Street: Forest

Map#: 5

date: 1922

Street#: 210

Classification: B

Site#: 82-10-FS-210

Owner: Donald H. Sitz

210 Forest Rd.

Davenport IA 52803

Title Holder: Same

Photo Reference: 1753-30



date: 1922

Street#: 218

Classification: B

82-10-FS-218 Site#:

Owner: Robert C. Olson and Wife

218 forest Rd.

Davenport IA 52803

Title Holder: Same

Photo Reference: 1753-31



date: 1922

Street#: 302

Classification:

Owner: Harold R. Heath and Wife

302 Forest Rd.

Davenport IA 52803

Title Holder: Same

Photo Reference: 1763-1A



date: 1923

Street#: 304

Classification: B

Site#: 82-10-FS-304

Owner: Margaret I. Decker

304 Forest Rd.

Davenport IA 52803

Title Holder: Same



DAVENPORT SURVEY 1982

DISTRICT: McClellan Heights

Street: Forest

Map#: 5

date: c.1925

Street#: 306

Classification: B

Site#: 82-10-FS-306

Owner: Marie A. Ehlers

306 Forest Rd.

Davenport IA 52803

Title Holder: Same

Photo Reference: 1753-33

date: 1924

Street#: 312

Classification: B

Site#: 82-10-FS-312

Site#: 82-10-FS-314

Owner: Dorothy A. Goggin

312 Forest Rd.

Davenport IA 52803

Title Holder: Same

Photo Reference: 1753-34



Street#: 314 Classification:

Owner: Merwin V. and Rosie Hart

314 Forest Rd.

Davenport IA 52803

Title Holder: Carroll J. Williams

(Mail To:) 1169 St. Andrews Cr.

Dunwoody, GA

Photo Reference: 1753-35



date: 1924

Street#: 318

Classification: B

Site#: 82-10-FS-318

Owner: Marianne S. Benson

318 Forest Rd.

Davenport IA 52803

Title Holder: Same



DAVENPORT SURVEY 1982

DISTRICT: McClellan Heights

Street: Forest

Map#: 5

Street#: 320

date: 1923

Classification: B

Site#: 82-10-FS-320

Owner: David B. and Celene Easson

320 Forest Rd.

Davenport IA 52803

Title Holder: Same

Photo Reference: 1755-1A

date: 1926

Street#: 324 Classification:

Owner: Stephen L. Fissel

324 Forest Rd.

Davenport IA 52803

Title Holder: Same

Photo Reference: 1755-2A

date: 1930

Street#: 328 Classification:

Owner: Marjorie M. Roche

333 Forest Rd.

Davenport IA

Title Holder: Same

Photo Reference: 1755-3A

date: 1924

Street#: 332 Classification:

Owner: Jerry L. and Royetta Davidson


332 Forest Rd.

Davenport IA 52803

Title Holder: Same



Site#: 82-10-FS-324



Site#: 82-10-FS-328



Site#: 82-10-FS-332



DAVENPORT SURVEY 1982

DISTRICT: McClellan Heights

Forest Street:

Map#: 5

Street#: 336

date: 1923 Classification:

Site#: 82-10-FS-336

Owner: Charles A. DeVries and Wife

336 Forest Rd.

Davenport IA 52803

Title Holder: Same

Photo Reference: 1755-5A

date: c.1925

Street#: 340

Classification:

Owner: Alvis M. Huey

340 Forest Rd.

Davenport IA 52803

Title Holder: Same

Photo Reference: 1755-6A

date: 1922

Classification:

Owner: Phyllis Smith

344 Forest Rd.

Davenport IA 52803

Title Holder: Same

Street#: 344



82-10-FS-340 Site#:



82-10-FS-344 Site#:



DAVENPORT SURVEY 1982

DISTRICT: McClellan Heights Street: Fulton

Map#: 5

date: c.1915

Street: 2308

Classification: B

Site#: 82-10-X0-2308

Owner: Gerald & Vera Borcher

1203 Jersey Ridge Rd. Davenport IA 52803

Title Holder: Helen V. Walters

1203 Jersey Ridge Rd.

Davenport, IA 52803

Photo Reference: 1751-9

Site#: 82-10-X0-2310

Street#: 2310

Classification: B

date: c.1905

Owner: Harold M. Kaiser and Wife

2310 Fulton Ave. Davenport IA 52803

Title Holder: Same

Photo Reference: 1751-10

No. of the state o

date: c.1915

Street#: 2320

Classification: B

Site#: 82-10-X0-2320

82-10-X0-2336


Owner: David A. Sinclair

128 Hillcrest St.

Davenport IA

Title Holder: Donna J. Bullock

Photo Reference: 1751-11



date: 1950

Street#: 2336 Classification: C

Owner: Larry and Carol Minard

2336 Fulton Avenue

Davenport IA 52803

Title Holder: Walter S. Wendt

2336 Fulton Avenue Davenport IA 52803

Photo Reference: 1751-12



Site#:

DAVENPORT SURVEY 1982

DISTRICT: McClellan Heights

Street: Fulton

Map#: 5

date: c.1920

Street#: 2414

Classification: B

Site#: 82-10-X0-2414

Owner: Frank T. Bogdanowicz and Wife

2414 Fulton Avenue Davenport IA 52803

Title Holder: Same

Photo Reference: 1751-13

date: 1923

úate: c.1915

Classification: B

Street#: 2420

Classification: B

Site#: 82-10-X0-2420

Owner: Kenneth L. Sederstrom, Jr. and Wife

2420 Fulton Avenue

Davenport IA 52803

Title Holder: Same

Photo Reference: 1751-14

ili again

Site#: 82-10-X0-2424

date: 1937
Street#: 2424 Classification: B

Owner: George Neiley & Ellen O'Brien 2424 Fulton Avenue

Davenport IA 52803

Title Holder: Same

Photo Reference: 1751-15,16




Site#: 82-10-X0-2428

Owner: Richard A. Patterson and Wife

2428 Fulton Avenue Davenport IA 52803

Title Holder: Same

Street#: 2428



DAVENPORT SURVEY 1982

DISTRICT: McClellan Heights

Street: Fulton

Map#: 5

date: c.1915

Street#: 2432

Classification: B

Site#: 82-10-X0-2432

Owner: Polly F. Wright

2432 Fulton Avenue

Davenport IA 52803

Title Holder: Same

Photo Reference: 1749-24A

date: c.1925

Street#: 2508

Classification: B

Site#: 82-10-X0-2508

Owner: Rudolph M. Baker

2508 Fulton Avenue

Davenport IA 52803

Title Holder: Same

Photo Reference: 1749-25A

date: 1921

Street#: 2512

Classification: B

Site#: 82-10-X0-2512

Owner: Carl A. Julien and Wife

2512 Fulton Avenue

Davenport IA 52903

Title Holder: Same

Photo Reference: 1749-26A

date: c.1925

Street#: 2516

Classification: B


Owner: Gerald L. Miclot and Wife

2516 Fulton Avenue

Davenport IA 52803

Title Holder: Same

Photo Reference: 1749-27A



DAVENPORT SURVEY 1982

DISTRICT: McClellan Heights

Street: Fulton

W ·

Map#: 5

Street#: 2520

date: c.1920

Classification: B

Site#: 82-10-X0-2520

Owner: William Gottlieb

2520 Fulton Avenue

Davenport IA 52803

Title Holder: Same

Photo Reference: 1749-28A

Street#: 2524

Classification: A

Site#: 82-10-X0-2524

Owner: Betty B. Frank

2524 Fulton Avenue

Davenport IA 52803

Title Holder: Same

Photo Reference: 1759-9A, 1749-29A

date: c.1925

Street#: 2532

Classification:

Site#: 82-10-X0-2532

Owner: Terry L. White

2532 Fulton Avenue

Davenport IA 52803

Title Holder: Florence E. Weaver

2532 Fulton Avenue Davenport IA 52803

Photo Reference: 1759-10A



date: c.1920

Street#: 2536 Classification:

Owner: Robert J. Krush and Joy F. Colema

2536 Fulton Avenue

Davenport, IA 52803

Title Holder: Same

Photo Reference: 1759-11A,12A



DAVENPORT SURVEY 1982

DISTRICT: McClellan Heights

Street: Fulton

Map#: 5

date: c.1930

Street#: 2538

Classifiction: B

Site#: 82-10-X0-2538

Owner: George R. and Jean R. Bawden, Jr.

2538 Fulton Avenue

Davenport IA 52803

Title Holder: Same

Photo Reference: 1759-13A

date: c.1920

Street#: 2540

Classification: B

Site#: 82-10-X0-2540

Owner: James H. TeBockhorst and Wife

2540 Fulton Avenue > Davenport IA 52803

Title Holder: Same

Photo Reference: 1759-14A



DAVENPORT SURVEY 1982

DISTRICT: McClellan Heights

Street: Fulton

Map#: 5

Street#: 2317

date: c. 1915 Classification: B

Site#: 82-10-X0-2540

Site#: 82-10-X0-2521

Owner: Delores A. O'Dell

2317 Fulton Avenue

Davenport IA 52803

Title Holder: Same

Photo Reference: 1752-24



date: c. 1000

Street#: 2321

Classification: B

Owner: Eugene P. Mannhardt and Wife

2321 Fulton Avenue Davenport IA 52803

Title Holder: Same

Photo Reference: 1752-25

B Site#: 82-10-X0-2323

Street#: 2323

date: c. 1900 Classification: B

Owner: Floyd H. Spencer and Wife

2323 Fulton Avenue Davenport IA 52803

Title Holder: Same

Photo Reference: 1752-26



Site#: 82-10-X0-2325

c.1915

Street#: 2325 Classification: B

Owner: Carter N. LeBeau and Wife

2325 Fulton Avenue

Davenport IA 52803

Title Holder: Same



DAVENPORT SURVEY 1982

DISTRICT: McClellan Heights

Street: Fulton

Map#: 5

date: c.1925

Classification: B

Site#: 82-10-X0-2411

Owner: Charles B. Preacher

2411 Fulton Avenue

Davenport IA 52803

Title Holder: Same

Street#: 2411

Photo Reference: 1752-28



date: c.1920

Street#: 2415

Classification: B

Site#: 82-10-X0-2415

Owner: Thomas B. And Catherine Alter

2415 Fulton Avenue Davenport IA 52803

Title Holder: Same

Photo Reference: 1752-29



Site#: 82-10-X0-2419

date: c.1925
Street#: 2419 Classification:

Owner: Richard A. Simmons and Wife 2419 Fulton Avenue

Davenport IA 52803

Title Holder: Same

Photo Reference: 1752-30,31



Site#: 82-10-X0-2423

date: 1922
Street#: 2423 Classification: B

Owner: Lindell A. Morris and Wife

2423 Fulton Avenue

Davenport IA 52803

Title Holder: Same



DAVENPORT SURVEY 1982

DISTRICT: McClellan Heights Street: Fulton

Map#: 5

date: c.1920

Classification: B

Site#: 82-10-X0-2427

Owner: Joseph F. Ponce

2427 Fulton Avenue

Davenport IA 52803

Title Holder: Same

Street#: 2427

Photo Reference: 1752-33

date: c.1920

Street#: 2431

Classification:

Site#: 82-10-X0-2431

Owner: James C. and Jeanne Stupulos

2431 Fulton Avenue Davenport IA 52803

Title Holder: Same

Photo Reference: 1752-34

date: c.1920

Street#: 2501

Classification:

Site#: 82-10-X0-2501

Owner: John P. Condon and Wife

4425 Aspen Hills C.

Bettendorf IA

Title Holder: Same

Photo Reference: 1750-26



date: 1922


Owner: Robert L. and Mary E. Evans

PO Box 174

Okoboji IA

Title Holder: Same

Street#: 2503



DAVENPORT

SURVEY 1982

DISTRICT: McClellan Heights

Street: Fulton

Map#: 5

Street#: 2505

Classification: A

Site#: 82-10-X0-2505

Site#: 82-10-X0-2507

Owner: Robert V. and Mary A. Oakes

2505 Fulton Avenue Davenport IA 52803

Title Holder: John F. Phoenix

1112 - 6th St.

Bettendorf, IA

Photo Reference: 1750-28

date: c.1915

Street#: 2507 Classification: B

Owner: Michael D. Hall and Wife

2507 Fulton Avenue Davenport IA 52803

Title Holder: Same

Photo Reference: 1750-29

date: 1950

Street#: 2525

Classification: C

Owner: Peter L. and Susan K. Josephson

2525 Fulton Avenue Davenport IA 52803

Title Holder: Same

Photo Reference: 1750-30

date: c.1915

Street#: 2531 Classification: B

Owner: Byron E. Hafner and Wife

2531 Fulton Avenue Davenport IA 52803

Title Holder: Same

Photo Reference: 1750-31



Site#: 82-10-X0-2525



Site#: 82-10-X0-2531



Davenport Department of Community Development Iowa Office of Historic Preservation

DAVENPORT

SURVEY 1982 (

Street: Fulton

date: c.1920

Street#: 2535

Classification: B

Site#: 82-10-X0-2535

Owner: James H. Walch and Wife

Dennett, Muessig & Associates, Ltd. DISTRICT: McClellan Heights

> 2535 Fulton Avenue Davenport IA 52803

Title Holder: Same

Photo Reference: 1750-32



date: c.1920

Street#: 2537

Classification: B

Site#: 82-10-X0-2537

Owner: Merlin E. and Dorothy A. Aller

2537 Fulton Avenue Davenport IA 52803

Title Holder: Same

Photo Reference: 1750-33



date: 1930

Street#: 2549

Classification: B

Site#: 82-10-X0-2549

Owner: Edna M. Gord

2549 Fulton Avenue Davenport IA 52803

Title Holder: Same



DAVENPORT SURVEY 1982

DISTRICT: McClellan Heights

Street: Glenwood

Map#: 5

date: c.1920

Street#: 31

Classification: B

Site#: 82-10-GW-31

Owner: Katherine L. Stafford

31 Glenwood Avenue

Davenport IA 52803

Title Holder: Same

Photo Reference: 1753-18

date: c.1925

Street#: 33

Street#: 37

Classification: B

Site#: 82-10-GW-33

Owner: Craig E. and Mary J. Lucas

33 Glenwood Avenue Davenport IA 52803

Title Holder: William J. Duffy and Wife

11814 Laneview Houston, TX

Photo Reference: 1753-19



Site#: 82-10-GW-37

Owner: Richard C. & Mary L. Baumgartner

33 Glenwood Avenue Davenport IA 52803

Title Holder: Same

Photo Reference: 1753-20,21,22

date: c.1930

Street#: 51

Classification: B

Classification: A

Site#: 82-10-GW-51

Owner: Shirley A. McGuiness

51 Glenwood Avenue

Davenport IA 52803

Title Holder: Same



ARCHITECTURAL SIGNIFICANCE (con't) which is extended on the north end as a pedimented porte-cochere.





SITE #82-10-EG-16 MAP NUMBER 5
HISTORIC DISTRICT McClellan Heights
NAME
ADDRESS 16 Edgehill Terrace

LEGAL DESCRIPTION McClellan Heights 1st Add., Blk. 3, Lot 31

ACREAGE <1 ZONE R3D UTM 15/705380 4600360

OWNER Raymond T. Walton & Wife TITLE H

16 Edgehill Terrace

Davenport IA 52803

DAVENPORT

SURVEY 1982



DESCRIPTION

ARCHITECTURAL STYLE DATE 1908
FORM 2 stories, cross-gambrel roof; porch subsumed under front

gambrel; bank construction, with garage on west side

MATERIALS brick first story; frame above, covered w/shingling and narrow

clapboarding;

FENESTRATION 1/1 d.h.s., many with muntins arranged in large diamond shape FEATURES pentroofs between floors on side elevations; also at break in the slope of each gambrel; below the latter, eaves completely enclosed in shingling on main elevation; oval window at attic level, front

ALTERATIONS porch enclosed with screens; house painted white and gray

SITE corner lot, elevated above street

ARCHITECTURAL SIGNIFICANCE This unusual cross-gambreled house is one of three nearly identical examples included in the Davenport architectural survey (see also 4W2222, and OL-16). The style of these houses is basically eclectic, combining roofs inspired perhaps by the Dutch Colonial Revival with use of materials and various textures common to the Craftsman style. Although this house no longer shows it, the original exterior treatment featured tan roman brick, with rockfaced dark-red brick at corners and porch piers, dark brown or tan clapboards, and green roof shingles. This combination recurs quite deliberately at each house, thus emphasizing the importance the architect placed on treatment of color and materials. At 16 Edgehill, the original form remains intact, but loss of the original color scheme lessens the interest of the house as a whole. One feature worthy of note is the adaptation of the plan to include a basement-level garage within the main block of the house, made possible by the steep fall of the lot on the west side.

HISTORICAL SIGNIFICANCE

SOURCES Davenport City Directories, 1906-7, 1908, 1909

ARCHITECTURAL EVALUATION

DESIGN good STATURE tissue

LEVEL OF SIGNIFICANCE local

CONTEXT excellent FABRIC excellent DISTRICT CLASSIFICATION A

HISTORICAL EVALUATION PRIMARY THEME LEVEL OF SIGNIFICANCE

SECONDARY THEME

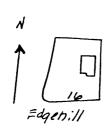
NATIONAL REGISTER ELIGIBLE yes

PHOTO ID 1753-13,14,17

Martha H. Bowers, Architectural Historian

Marlys Svendsen, Historian

FOR DIVISION OF HISTORIC PRESERVATION USE ONLY



DATE RECEIVED ____ 2 DATE OF STAFF EVALUATION _ A ARCHITECTURAL B HISTORICAL ELIGIBLE FOR NAMP 0 NOT ELIGIBLE FOR NRHP A STATE REVIEW COMM APP - DISAPP - TABLED - DATE _ APP [] DISAPP [] TABLED [] DATE _ B FEDERAL REVIEW DET OF ELIGIBILITY 4 D M P SOURCES D. B.C. COUNTY RESOURCES W SHIELD SURVEY E DAVENPORT A/H SURVEY -C SRANT _ Π. 5 SUBJECT TRACES 6 PHOTO

SITE #82-10-EG-16

Page 2

Davenport
Department of Community Development
Iowa Office of Historic Preservation

SURVEY 1982

DAVENPORT

Dennett, Muessig & Associates, Ltd.

SITE #82-10- RB-9 MAP NUMBER 5
HISTORIC DISTRICT McClellan Heights
WAME Harold Bechtel House
ADDRESS 9 Roberts

LEGAL DESCRIPTION Oak Ridge Lot 5 & Robert's Subd. Lot 9



ACREAGE ap.2 ZONE R3D UTM 15/705890 4600230

OWNER Charlotte Capen Foster TITLE H Mail: Mel Foster, Jr.

102 E. 3rd St.

Davenport IA 52801 Davenport IA 52801

DESCRIPTION

ARCHITECTURAL STYLE Chateauesque Revival DATE 1931 2-1/2 stories; linear plan; multiple steep hipped roofs; garage angled off north end; entrance on west side frame with facebrick; stone or concrete trim MATERIALS FENESTRATION irregular on west side; 4-bay symmetrical on east side main block; thick stone or concrete lintels and sills, with lintels splayed on east side wide, Gothic arch shelters main entrance; two circular towers w/conical roofs and slit windows on west side; square tower on east side with half-timber and diamond-light windows on enclosed viewing platform or cupola; three chimneys (two exterior) with spiral chimney pots ALTERATIONS approx. 2 acres, landscaped with ornamental foundation SITE shrubbery, several large shade trees; terrace across rear (east) side overlooks spacious open lawn; circular drive on west side

ARCHITECTURAL SIGNIFICANCE The Bechtel house might best be described as the "ultimate" in Period style architecture in Davenport, the result of a great deal of money employed to satisfy a rather fanciful imagination. In this sense, the house is primarily an architectural curiosity, particularly in light of the relatively conservative character of the city's architectural tradition as a whole. Apparently inspired by medieval Norman castles, the Bechtel house resembles a Disney recreation, complete with round towers, picturesque roofscape and looming Gothic-arched entrance, the double doors of which seem to suggest a portcullis. The house cannot be said to contribute materially to an understanding of Davenport's architectural history, but as a sheer flight of one man's fancy it deserves to be noted and enjoyed.

This house was built for Harold R. and Marie HISTORICAL DATA Bechtel in 1931. Bechtel was an officer in several Davenport business and financial concerns, including Vice-President of George M. Bechtel & Co.; Secretary of Bechtel Trust Co. and of Lee-Bechtel Realty Co. The Bechtel companies were major investors in Davenport's central business district during the 1920's, with the Mississippi Hotel/Orpheum Theater their largest undertaking.

HISTORICAL SIGNIFICANCE

j 1

> Davenport City Directories, 1930, 1931 SOURCES Who's Who in Davenport, 1929. Davenport: Robert M. Baldwin Corp., 1929.

ARCHITECTURAL EVALUATION DESIGN good STATURE incident

CONTEXT excellent FABRIC excellent DISTRICT CLASSIFICATION A

HISTORICAL EVALUATION PRIMARY THEME LEVEL OF SIGNIFICANCE

SECONDARY THEME

NATIONAL REGISTER ELIGIBLE yes

LEVEL OF SIGNIFICANCE local

PHOTO ID 1750-8A,9A,10A

Martha H. Bowers, Architectural Historian Marlys Svendsen, Historian

2 DATE OF STAFF EVALUATI	ON			
	A ARCH	TECTURAL	B HIS	TORICAL
ELIGIBLE FOR NRHP				
NOT ELIGIBLE FOR NEMP				
3 NRHP ACTION				
A STATE REVIEW COMM	APP 🗌	DISAPP []	TABLED 🔲	DATE
B FEDERAL REVIEW	APP []	DISAPP [TABLED 🗋	DATE
4 UMP SOURCES		□ DE1	OF ELIGIBI	LITY
D COUNTY PESOURCES		□ + e	c	
W SHIELD SURVEY		علامد 🔳	NPORT A/H	S.FRVE Y
☐ NRMP		□		
GRANT		7		
5 SUBJECT TRACES		6 PHO1	0	

9 Roberts

SITE #82-10- GW-37 MAP NUMBER 5
HISTORIC DISTRICT McClellan Heights
NAME James Bone House
ADDRESS 37 Glenwood Ave.

LEGAL DESCRIPTION McClellan Heights 1st Add., Blk 3, Lot 34

ACREAGE <1 ZONE R3D UTM 15/705380 4600430

OWNER Richard C. & Mary L. Baumgartner TITLE H

37 Glenwood Ave.

Davenport IA 52803



SURVEY 1982



DESCRIPTION

ARCHITECTURAL SIGNIFICANCE This is one of a handful of Spanish Colonial houses built in Davenport in the 1920's and early 1930's. An excellent example of the type, it presents smooth stuccoed walls, shallow gables with flush eaves, occasional use of the round arch, and a bit of ornamental metalwork, all characteristic features of the style. An air of informal comfort, enhanced by the front corner patio, is presented in the low, single-story profile and slightly irregular plan.

This house was built in 1926 for James Y. Bone and HISTORICAL DATA his wife, Anna. Bone was secretary-treasurer of Cement Products Co., and later was with the General Electric Co. in Davenport. Bone was an electrical engineer by training, who settled in Davenport in 1914.

HISTORICAL SIGNIFICANCE

Who's Who in Davenport, 1929. Davenport: Robert M. Baldwin Corp. SOURCES 1929 Davenport City Directories, 1925, 1926

ARCHITECTURAL EVALUATION DESIGN good LEVEL OF SIGNIFICANCE local

STATURE incident CONTEXT excellent FABRIC good DISTRICT CLASSIFICATION A

HISTORICAL EVALUATION PRIMARY THEME LEVEL OF SIGNIFICANCE

SECONDARY THEME

NATIONAL REGISTER ELIGIBLE yes

PHOTO ID 1753-20,21,22

Martha H. Bowers, Architectural Historian Marlys Svendsen, Historian

GLENWOOD	AVE.
N	

DATE RECEIVED				
DATE OF STAFF EVALUATI	ON			
	A ARCH	TECTURAL	8 HIS	TORICAL
ELIGIBLE FOR NRMP				
NOT ELIGIBLE FOR NEMP				
NRHP ACTION				
A STATE REVIEW COMM	APP	DISAPP [TABLED [DATE
B FEDERAL REVIEW	APP []	DISAPP []	TABLED [DATE
UMP SOURCES		□ DE1	OF ELIGIBI	LITY
COUNTY RESOURCES		□ • •	· c	
W SHIELD SURVEY		E SAVE	NPORT A/H	SURVEY
□ NRHP		C		
		C		
SUBJECT TRACES		6 PH01	0	

SITE #82-10-GW-37

Page 2

DAVENPORT
SURVEY 1982

SITE #82-10- RB-10 MAP NUMBER 5
HISTORIC DISTRICT McClellan Heights
NAME Edmond Cook House
ADDRESS 10 Roberts

LEGAL DESCRIPTION Robert's Subd. of Blk. 14 of McClellan Heights 3rd Add., Lot 8 & E37-1/2' of Lot 7

ACREAGE <1 ZONE R3D UTM 15/705850 4600340

OWNER Mary F.R. Hawkinson TITLE H

10 Roberts Ave.

Davenport IA 52803

DESCRIPTION

ARCHITECTURAL STYLE Colonial Revival

DATE 1925

FORM 2-1/2 stories; rectangular plan; saltbox side-gable main roof; symmetrical, three-part front facade; two-story extension on north side; pedimented dormers; brick exterior end chimney

MATERIALS frame with narrow clapboarding

FENESTRATION double hung sash; arranged in triples to either side of main entrance

FEATURES entrance features pediment with partial returns, and sidelights

ALTERATIONS

SITE partly wooded lot at end of street

ARCHITECTURAL SIGNIFICANCE This house is a very good example of the free-form adaptation of colonial revival styles that characterized much of Davenport's domestic design of the 1920's and 1930's. It is broadly modeled on the Georgian colonial, particularly as it was expressed in New England, with feature such as pedimented dormers, a symmetrical front, and focus on the pedimented doorway with its sidelights. The house also borrows the saltbox roof, from earlier New England prototypes. Its 20th century origins, however, are revealed in the grouping of windows in horizontal bands on either side of the entrance, and a somewhat informal substitution of two small windows for a single window above the main entrance.

HISTORICAL DATA

The first occupants of this house were Edmond M.

Cook and his wife Grace, in 1925. Cook was a partner in the legal firm of Cook
and Balluff, beginning in 1922. Grace Cook was a great-granddaughter of John Deere.

HISTORICAL SIGNIFICANCE

SOURCES Davenport City Directories, 1920, 1923, 1924, 1925, 1935.

Who's Who in Davenport, 1929. Davenport: Robert M. Baldwin Co., 1929.

ARCHITECTURAL EVALUATION

DESIGN good STATURE incident
LEVEL OF SIGNIFICANCE local

CONTEXT excellent FABRIC excellent
DISTRICT CLASSIFICATION A

HISTORICAL EVALUATION

PRIMARY THEME
LEVEL OF SIGNIFICANCE

SECONDARY THEME

NATIONAL REGISTER ELIGIBLE yes

PHOTO ID 1749-9A

Martha H. Bowers, Architectural Historian

Marlys Svendsen, Historian

FOR DIVISION OF HISTORIC PRESERVATION USE ONLY DATE RECEIVED ____ 2 DATE OF STAFF EVALUATION ____ A ARCHITECTURAL B HISTORICAL ELIGIBLE FOR NRHP NOT ELIGIBLE FOR NRHP 3 NRHP ACTION A STATE REVIEW COMM APP DISAPP TABLED DATE __ B FEDERAL REVIEW APP | DISAPP | TABLED | DATE ____ DET OF ELIGIBILITY 4 DHP SOURCES COUNTY RESOURCES DRBC _ TAVENPORT A/H SURVEY W SHIELD SURVEY O NRHP C ____ D SRANT ___ Π 5 SUBJECT TRACES 6 PHOTO Page 2 SITE #82-10-RB-10

DAVENPORT SURVEY 1982

SITE #82-10- MC-301 MAP NUMBER 5
HISTORIC DISTRICT McClellan Heights
NAME Dossa Evins House
ADDRESS 301 McClellan Boulevard

LEGAL DESCRIPTION McClellan Heights Last Add., Blk. 22, Lot 322

ACREAGE <1 ZONE R3D UTM 15/705440 4600700 OWNER Gerald L. Harmanson & Wife TITLE H 301 McClellan Blvd.

Davenport IA 52803

DESCRIPTION

ARCHITECTURAL STYLE Mediterranean/Spanish Colonial Revival DATE 1926

FORM 2 stories, bank construction, with front-gable main roof and flat-roofed extensions on east and north, also flat-roofed entrance pavilion on west side

MATERIALS frame construction, with stuccoed exterior, clay tile roof multilight metal casements

FEATURES front gable features recessed window arcade, the wall above extended and supported on spiral concrete columns; Corinthian-type capital motif of columns repeated in two capitals set in walls flanking arcade (with no column or pilaster below); main entrance accessible via steps with low wall whose rounded edges emulate adobe; adobe imitation carried through in "thickening" of entry vestibule walls; typical arch at main entry; wrought-iron balcony railing across south window arcade

ALTERATIONS clapboarded room added at north end (rear)

SITE high, narrow promontory between McClellan Boulevard and

Hillcrest; see below

ARCHITECTURAL SIGNIFICANCE. This house occupies a pivotal position in McClellan Heights, by virtue of its location close to the center of the district, and its visibility as one drives north into the district along McClellan Boulevard. The narrow, front-gable plan is excellently suited to the site, which is a steep, narrow promontory rising above the V-intersection of the boulevard and Hillcrest. Attention is immediately drawn to the house by the distinctive window arcade, with its spiral columns and wrought-iron railing. This Spanish Colonial Revival theme is nicely carried through in tiled roofs, plain stucco walls, and the softened, adobe-like curves of the main entrance arch and low wall along the front steps. Efficient use of the site is further demonstrated in the bank construction that puts the garage beneath the house on the east side.

HISTORICAL DATA

This house was built in 1926 for Dossa Dixon Evins and his wife, Billy. The Evins came from Missouri to the Davenport area in 1920. Dossa Evins had a varied career as an inventor, author, chiropractor, artist, musician, photoengraver, theater manager and radio engineer. He invented a machine called the "Neurocalometer" for Palmer College of Chiropractic.

HISTORICAL SIGNIFICANCE

SOURCES Davenport City Directories, 1915, 1920, 1925, 1926, 1927, 1930
Who's Who in Davenport, 1929. Davenport: Robert C. Baldwin
Publishing Co., 1929.

ARCHITECTURAL EVALUATION
DESIGN excellent STATURE focus
LEVEL OF SIGNIFICANCE local

CONTEXT excellent FABRIC excellent DISTRICT CLASSIFICATION A

HISTORICAL EVALUATION PRIMARY THEME LEVEL OF SIGNIFICANCE

SECONDARY THEME

NATIONAL REGISTER ELIGIBLE yes

PHOTO ID 1745-1A, 2A, 3A

Martha H. Bowers, Architectural Historian

Marlys Svendsen, Historian

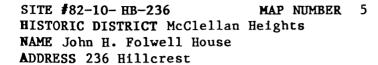
N S

FOR DIVISION OF HISTORIC PRESERVATION USE ONLY DATE RECEIVED ___ 2 DATE OF STAFF EVALUATION _ A ARCHITECTURAL B HISTORICAL ELIGIBLE FOR NRHP NOT ELIGIBLE FOR NRHP 3 NRHP ACTION A STATE REVIEW COMM APP DISAPP TABLED DATE _ B FEDERAL REVIEW APP | DISAPP | TABLED | DATE _ DET OF ELIGIBILITY 4 DHP SOURCES DPBC. COUNTY PESOURCES M DAVENPORT A/H SURVEY WISHIELD SURVEY O NRHP \Box GRANT _ ο. 5 SUBJECT TRACES 6 PH010

SITE #82-10-MC-301

Page 2

DAVENPORT SURVEY 1982





LEGAL DESCRIPTION McClellan Heights Last Add., Blk. 22, Lot 330

ACREAGE <1 ZONE R3D UTM 15/705420 4600840

OWNER James F. & Teresa O. Stelk TITLE H

236 Hillcrest

Davenport IA 52803

DESCRIPTION

ARCHITECTURAL STYLE Period Cottage DATE 1932 1-1/2 stories, L-plan, side-gable orientation with two asymmetrical, superimposed, gabled pavilions at front; bank construction to rear, with ground-level garage beneath main floor of rear ell yellow-green tapestry brick w/red mortar; "rustic" stone trim; MATERIALS asbestos shingles on roof FENESTRATION metal casement; also diamond lattice windows on polygonal south end of main block round-arched, stone-lined entry, with door deeply recessed; **FEATURES** stone detail at lower corners of main block; north end exterior chimney of rockfaced stone ALTERATIONS slightly raised lot falling to ravine in rear SITE

ARCHITECTURAL SIGNIFICANCE This house is an excellent example of the Period house modelled after the English Cotswold cottage form. Like nearly all examples of this style in Davenport, the house features polychrome tapestry facebrick and bits of "rustic" applied stonework, but here additional surface texture is provided by allowing red mortar to ooze from the joints, rather than being carefully tooled. The asymmetrical front gables and arched entrance are typical of the style, as is (although less commonly in Davenport) the extension of the front wall beyond the northeast corner. The south end of the main block is attractively finished off as a polygon, a feature found on only one other example of the style in the McClellan Heights district (56 Crestwood). Mention should also be made of the roof, where the shingling is curved around the roof edges to suggest thatch.

This house was built for John H. and Grace Folwell HISTORICAL DATA in 1932. Folwell was president and treasurer of the Folwell Crockery Company, a retail operation located in downtown Davenport.

HISTORICAL SIGNIFICANCE

Davenport City Directories, 1920, 1925, 1931, 1932, 1935

ARCHITECTURAL EVALUATION DESIGN excellent STATURE incident CONTEXT excellent FABRIC excellent LEVEL OF SIGNIFICANCE local


DISTRICT CLASSIFICATION A

HISTORICAL EVALUATION PRIMARY THEME LEVEL OF SIGNIFICANCE

SECONDARY THEME

NATIONAL REGISTER ELIGIBLE yes PHOTO ID 1745-9A

Martha H. Bowers, Architectural Historian Marlys Svendsen, Historian



SITE #82-10-HB-236

Page 2

DATE RECEIVED 2 DATE OF STAFF EVALUATE				
,	A ARCHITECTURAL B HISTORICAL			TORICAL
ELIGIBLE FOR NAMP,				
NOT ELIGIBLE FOR NRHP				
NRHP ACTION				
A STATE REVIEW COMM	APP	DISAPP []	TABLED [DATE
B FEDERAL REVIEW	APP []	DISAPP [TABLED 🗆	DATE
DHP SOURCES		□ D£1	OF ELIGIBI	LITY
COUNTY RESOURCES		∐ R B	c	
W SHIELD SURVEY		■ DAVE	NPORT A/H	SURVEY
□ NRHP		o		
GRANT		Π		
SUBJECT TRACES		6 PH01	0	

DAVENPORT
SURVEY 1982

SITE #82-10- XS-2625 MAP NUMBER 5
HISTORIC DISTRICT McClellan Heights
WAME Nathaniel French House
ADDRESS 2625 Wood Lane

LEGAL DESCRIPTION McClellan Heights 2nd Add.

ACREAGE ap. 3 ZONE R3D UTM 15/705600 4600150
OWNER James A. Leach, Jr. TITLE H
2625 Wood Lane
Davenport IA 52803

DESCRIPTION

ARCHITECTURAL STYLE Tudor Revival

FORM

2-1/2 stories, side gable main block with extension on west
end; porte-cochere and twin-gable pavilion, offset to east, on north
side; symmetrical three-part south facade with central projecting gabled
pavilion and projecting sunroom, with wide, shallow-arched windows in the end
bays

MATERIALS reinforced concrete and tile, faced with stucco and half-timber FENESTRATION 6/1 d.h.s. predominates, with concrete slab sills
FEATURES corners of main block slightly battered; decorative half-timber detail at gable ends; occasional use of decorative leaded glass; enclosed porch on south side features off-center arched entrance, with curved parapet ALTERATIONS west wing may have been added later; it blends well with the main block, but it has a lower roof line and its size significantly modifies the overall symmetry of the south facade

SITE expansive lot overlooking Mississippi River; two-story garage to north, with apartment above auto storage, repeats stylistic details of main house

ARCHITECTURAL SIGNIFICANCE The Nathaniel French house was designed by Temple and Burrows, one of Davenport's most prominent early 20th century architectural firms. It partakes of the Tudor revival style that appealed to wealthy Daveport residents in the 1910's and 1920's, while retaining, particularly on the river front, something of the symmetrical formality of the earlier Georgian Revival,. This front, presented to the public at large, contrasts with the relative informality of the north, entrance, front, the facade of which reflects utility rather than the confinement of a formal design theme. The large garage, which includes an apartment on the second floor, is an important feature of the property, as it is the first structure encountered by visitors to the main house. Appropriately, its stucco and half-timber provides an introduction to the stylistic theme of the house itself.

River Oaks was built for Nathaniel French at the HISTORICAL DATA end of his distinguished career as a lawyer, politician, judge and major local industrialist. In the late 1870's, French entered a law practice with John W. Thompson, and in 1882 French served a one year term as City Attorney. He was elected a circuit judge in 1883, but retired to become involved in his family's industrial interests some three years later. In 1888, French joined his brother, George W. French, and William Bettendorf in the organization of the Bettendorf Wheel Co. This firm, which later became French & Hecht, was a major metalworking company, manufacturing metal wheels for rail cars and agricultural machinery.

HISTORICAL SIGNIFICANCE

Oszuscik, Philippe, "A History of the Architecture and Urbanization SOURCES of Nineteenth Century Davenport, Iowa, Ph.D., Univ. of Iowa, 1979. Obituary, Nathaniel French, in Davenport Democrat, n.d. Willard, John, "Heights of Glory," Quad City Times, 20 January 1980

ARCHITECTURAL EVALUATION

STATURE focus DESIGN good LEVEL OF SIGNIFICANCE local

CONTEXT excellent FABRIC excellent DISTRICT CLASSIFICATION A

B HISTORICAL

 \Box

HISTORICAL EVALUATION PRIMARY THEME LEVEL OF SIGNIFICANCE


SECONDARY THEME

NATIONAL REGISTER ELIGIBLE yes

PHOTO ID 1748-23,24,25,29,30

Marlys Svendsen, Historian Martha H. Bowers, Architectural Historian FOR DIVISION OF HISTORIC PRESERVATION USE ONLY I DATE RECEIVED ___ 2 DATE OF STAFF EVALUATION A ARCHITECTURAL ELIGIBLE FOR NRHP NOT ELIGIBLE FOR NEHP 3 NRHP ACTION N A STATE REVIEW COMM APP DISAPP TABLED DATE ___ APP DISAPP TABLED DATE ___ B FEDERAL REVIEW DET OF ELIGIBILITY 4 DHP SOURCES COUNTY RESPURCES DR B C E SAVENPORT AZH SURVEY W SHIELD SURVEY ο. □ NRHP GRANT __ \Box 5 SUBJECT TRACES SITE #82-10-XS-2625 Page 2











Page 3 SITE #82-10-XS-2625

Davenport
Department of Community Development
Iowa Office of Historic Preservation

Dennett, Muessig & Associates, Ltd.

SITE #82-10- XS-2629 MAP NUMBER 5
HISTORIC DISTRICT McClellan Heights
WAME Grace (French) and Harry Evans House
ADDRESS 2629 Wood Lane

LEGAL DESCRIPTION McClellan Heights 2nd Add.

DAVENPORT

SURVEY 1982



ACREAGE ap.3 ZONE R3D UTM 15/705630 4600100
OWNER James A. Leach TITLE H
2629 Wood Lane
Davenport IA 52803

DESCRIPTION

ARCHITECTURAL STYLE Neo-Georgian Revival DATE 1914

FORM 2 stories, rectangular plan, hipped roof w/ridge parallel to main facades; one-story enclosed sunrooms west and east ends; five-part symmetrical south front with projecting hipped-roofed end pavilions, projecting entrance frontispiece; asymmetrical treatment of north facade, which features porte-cochere and main entrance

MATERIALS reinforced concrete on steel frame; stuccoed exterior
FENESTRATION south facade: 6/1 and 8/1, grouped in bands of two or three;
north facade: various sizes and shapes of d.h.s., placed functionally rather
than in formal design system; all w/concrete sills, no surrounds
FEATURES broad eaves with paired brackets; wide molding strip defines
frieze; porte-cochere features heavy square corner piers with fluted Doric
columns in antis and full entablature; theme is repeated on south front,
although central columns of frontispiece are not fluted; flat roofs of porches
and surrooms edged with wrought-iron railings; note tall brick chimneys
symmetrically placed on south slope of main roof
ALTERATIONS

SITE expansive, terraced lot overlooking River Drive and the Mississippi; circular driveway north side; lot landscaped with large shade and evergreen trees

ARCHITECTURAL SIGNIFICANCE This house is the work of Temple and Burrows, an important early 20th century architectural firm in Davenport. One of three very large residences overlooking the Mississippi from Wood Lane (all of which were designed by Temple & Burrows), the house displays the eclecticism typical of local domestic architecture in the period. The dominant stylistic theme is the neoclassical, seen in the formal five-part symmetry of the south front and use of columns, with appropriate entasis, in antis at both north and south entrances. A tendency to group windows, especially on the south front, and a horizontality emphasised by low roofs and broad eaves, suggests the influence of the Prairie style. The Craftsman/Prairie stress on simplicity in use of materials is also evident in the plain gray stucco walls and relative absense (CON'T)

HISTORICAL DATA

This house was built in 1914 for Grace French
Evans and her husband, Major Harry Evans. It was a gift from Grace's father,
Judge Nathaniel French, who commissioned a house to the west from the same
architectural firm, Temple and Burrows. Evans was a big-game hunter and served
as post commander of the Davenport American Legion. Grace was an artist.

HISTORICAL SIGNIFICANCE

SOURCES Oszuscik, Philippe, "A History of the Architecture and Urbanization of Nineteenth Century Davenport, Iowa," Ph.D., Univ. of Iowa, 1979.

HABSI form, from Iowa Office of Historic Preservation, Des Moines
Willard, John, "Heights of Glory," Quad City Times, 19 January 1980

ARCHITECTURAL EVALUATION

DESIGN excellent STATURE focus

LEVEL OF SIGNIFICANCE local

CONTEXT excellent FABRIC excellent
DISTRICT CLASSIFICATION A

HISTORICAL EVALUATION PRIMARY THEME LEVEL OF SIGNIFICANCE

SECONDARY THEME

NATIONAL REGISTER ELIGIBLE yes

PHOTO ID 1747-23A-26A, 1748-27,28

Martha H. Bowers, Architectural Historian

DATE RE

DATE OF

ELIGIBLE

NOT EL

NAMP

A STATE

B FEDER

UMP S

COUN

FOR DIVISION OF HISTORIC PRESERVATION USE ONLY DATE RECEIVED __ 2 DATE OF STAFF EVALUATION _ A ARCHITECTURAL B HISTORICAL ELIGIBLE FOR NRHP \Box NOT ELIGIBLE FOR NEHP A STATE REVIEW COMM APP DISAPP T TABLEC DATE _ APP [] DISAPP [] TABLED [] DATE __ B FEDERAL REVIEW DET OF ELIGIBILITY 4 DHP SOURCES [] • B c COUNTY RESOURCES TAVENPORT AZH SURVEY T WISHIELD SURVEY □ NRHP \Box \bot C SRANT _ Ω. 5 SUBJECT TRACES 6 PHOTO


Marlys Svendsen, Historian

SITE #82-10-XS-2629

ARCHITECTURAL SIGNIFICANCE (con't)

of applied ornament, exceptions being scattered instances of decorative leaded and beveled glass, and wrought-iron railings on porch roofs. The formality of the house's south front contrasts with the relative informality and functionalism of the north front -- a characteristic found on the other Wood

Lane houses.









DAVENPORT

SURVEY 1982

SITE #82-10- FS-5 MAP NUMBER 5
HISTORIC DISTRICT McClellan Heights
NAME John H. Hass House
ADDRESS 5 Forest

LEGAL DESCRIPTION Pt. E/2 Sec 30-78-4 com @ inters. River Rd. & E/L sd. Sec. 30 n 76D46'50" W 220 to beg. -N para with sd. Sec/L 152' -E para with N/L River Rd. 10'-N38'-W par with N/L

(CON'T)

ACREAGE ap.2 ZONE R3D UTM 15/705800 4600010 OWNER TITLE B

Agnes Palmer, D. C., I.A., M.A. HON. 5 Forest Road
Davenport, Iowa 52803

DESCRIPTION

ARCHITECTURAL STYLE Tudor

FORM

2 stories, T-plan, with side-gable main roof; entrances north and west; sunporch built off southeast corner

MATERIALS

brown-tan brick first story, stucco 2nd story, half-timbered

gable ends

FENESTRATION 8/1 d.h.s., occurring singly, in pairs, and (on first floor) in bands FEATURES ground floor corners are buttressed; west entrance porch features battered piers and depressed Tudor arch of concrete, below shallow gabled roof with intricately decorative vergeboards; shallow wood window bay south side; gable ends jettied slightly, especially on north side; at north entrance, roof is extended as porte-cochere

ALTERATIONS

SITE corner lot, with high hedge south and west; side-gable garage to northeast in same design theme

ARCHITECTURAL SIGNIFICANCE This house is an important "introductory" element in the McClellan Heights district, due to its location and style. Situated at the corner of River Drive and Forest, one of two major entrances to the district from the south, the dwelling, with matching garage, announces one of McClellan Heights' major architectural themes — the Tudor and subsequent Period style. Its impact is enhanced due to its contrast with the Colonial revival and modern ranch houses located along River Drive to the east and west. Sufficiently large to be noticed, even behind a rather tall, thick hedge, the house displays a somewhat generic Tudor theme in multiple half-timbered, jettied gables, above brick and cream stucco walls. A large garage with half-timbered roof dormers reinforces the stylistic theme.

John Hass and his wife Emma had this house built HISTORICAL DATA in 1914. Hass was the president of the Scott County Savings Bank and the Indian River Farms Co. Hass was also vice-president of Bell and Jones Co., a butter and egg distributorship, and treasurer of the Linograph Co. Forest Road was known as "Forest Grove Boulevard" at the time the house was built. The property later was acquired by D.D. Palmer, son of B.J. Palmer who was the founder of the Palmer College of Chiropractic in Davenport.

HISTORICAL SIGNIFICANCE

Davenport City Directories, 1912, 1914, 1915, 1920, 1925, 1935. SOURCES

ARCHITECTURAL EVALUATION DESIGN good STATURE focus LEVEL OF SIGNIFICANCE local

CONTEXT good FABRIC excellent DISTRICT CLASSIFICATION A

HISTORICAL EVALUATION PRIMARY THEME LEVEL OF SIGNIFICANCE

SECONDARY THEME

NATIONAL REGISTER ELIGIBLE yes

PHOTO ID 1760-13,14,15

Martha H. Bowers, Architectural Historian Marlys Svendsen, Historian

DATE RECEIVED				
2 DATE OF STAFF EVALUATE	ON			
	A ARCH	TECTURAL	B HIS	TORICAL
ELIGIBLE FOR NRHP			0	
NOT ELIGIBLE FOR NAMP			0	
3 NRHP ACTION				
A STATE REVIEW COMM	APP	DISAPP [TABLEC 🗆	DATE
B FEDERAL REVIEW	APP []	DISAPP []	TABLED 🗍	DATE
DMP SOURCES		ואס 🗅	OF ELIGIBI	LITY
COUNTY PESTURCES		U	٠	
W SHIELD SURVEY		■ 04vE	NPORT A/H	SURVEY
□ NRHP		o		
C SRANT		<u> </u>		
SUBJECT TRACES		6 ##01	10	

LEGAL DESCRIPTION (con't) of River Rd. to E/L of Forest-SEly alg. Ely/L of Forest to N/L of River





SITE #82-10- RO-129 MAP NUMBER 5
HISTORIC DISTRICT McClellan Heights
NAME Leon Hass House
ADDRESS 129 Ridgewood

LEGAL DESCRIPTION McClellan Heights 1st Add., Blk. 4, Pt. Lot 48

ACREAGE <1 ZONE R3D UTM 15/705460 4600500

OWNER Elizabeth C. Balzer TITLE H

129 Ridgewood Ave.

Davenport IA 52803

DAVENPORT SURVEY 1982



DATE 1928

DESCRIPTION

ARCHITECTURAL STYLE Spanish Colonial Revival
FORM 2 stories on walk-in basement

(bank construction), side-gable main block with 1 story gabled addition and flat-roofed garage north end, flat-roofed sunroom south end

MATERIALS stuccoed tile; clay tile roofs

FENESTRATION primarily multilight metal casements with transom panels, arranged symmetrically on east side of main block, irregularly elsewhere FEATURES polychrome clay roof tiles; openings with rounded edges to imitate adobe; arched main entrance with fanlight, sidelights, and elaborate wrought—iron grills; clay tile attic vents; prominent stepped exterior chimney, also stuccoed, to south of main entrance; scroll pediment over center window in east facade

ALTERATIONS

SITE wooded lot falling to east

ARCHITECTURAL SIGNIFICANCE The Leon Hass house is a distinguished example of the Spanish Colonial Revival style. It strongly resembles the Hebertson House in Montecito CA, designed by George Washington Smith in 1916, and like that house emphasizes massing and fenestration, rather than decorative detail, to express the design theme. The strong horizontality of the west elevation is offset only by the stepped, exterior chimney which is similar to those on the Johnson House at 11 Roberts. The east facade, however, exhibits a curious formal symmetry in which the Spanish themes are much less readily appreciated. In this, the Hass house resembles the Landauer house two doors to the south (RO-119), which features a simplified Spanish style on the west and an equally simplified classicism on the east.

This house was built for Leon Hass in 1928. Hass HISTORICAL DATA was an assistant cashier for Union Savings Bank and Trust Co. Hass' father was vice-president of the bank. The Hasses were of German descent.

HISTORICAL SIGNIFICANCE

SOURCES Davenport City Directories, 1927, 1928

ARCHITECTURAL EVALUATION DESIGN excellent STATURE incident LEVEL OF SIGNIFICANCE local

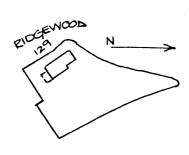
CONTEXT excellent FABRIC excellent DISTRICT CLASSIFICATION A

HISTORICAL EVALUATION PRIMARY THEME LEVEL OF SIGNIFICANCE

SECONDARY THEME

NATIONAL REGISTER ELIGIBLE yes PHOTO ID 1747-6,7,18

Martha H. Bowers, Architectural Historian Marlys Svendsen, Historian



Page 2 SITE #82-10-RO-129

FOR DIVISION OF HISTO	RIC P	RESERVAT	TON USE	ONLY
DATE RECEIVED				
2 DATE OF STAFF EVALUATION	ON			
	A ARCH	TECTURAL	B HIS	TORICAL
ELIGIBLE FOR NRHP				
NOT ELIGIBLE FOR NEMP				
3 NRHP ACTION				
A STATE REVIEW COMM	APP 🗆	DISAPP [TABLED 🗆	DATE
B FEDERAL REVIEW	APP 📋	DISAPP [TABLED []	DATE
4 D H P SOURCES		D DE 1	OF ELIGIBI	LITY
COUNTY PESTURCES		[] P 8	с	
WISHIELD SURVEY		E SAVE	NPORT A/H	SURVEY
□ NRHP		o		
GRANT		C		
5 SUBJECT TRACES		6 240	10	

DAVENPORT SURVEY 1982

SITE #82-10-MC-108 MAP NUMBER 5
HISTORIC DISTRICT McClellan Heights
NAME John Hayes House
ADDRESS 108 McClellan Boulevard

LEGAL DESCRIPTION McClellan Heights 1st Add., Blk. 2, Lot 29, exc. pt. to O.R. Cundy

ACREAGE <1 ZONE R3D UTM 15/705540 4600300 OWNER Charles R. Fair & Wife TITLE H 108 McClellan Blvd.

Davenport IA 52803

DESCRIPTION

ARCHITECTURAL STYLE Mediterranean Villa

FORM

1 story, basically square plan with short rear wing NW, low hipped roof, three-part symmetrical front with projecting central pavilion MATERIALS

frame construction, with tan brick veneer

FENESTRATION

casement and French door types; arcaded toward the east end of each side wall

FEATURES

front pavilion features arcade with spiral columns, which overlooks low terrace across front of house

ALTERATIONS

SITE

slightly raised, narrow lot, with slope to rear, permitting ground-level garage with access on north side (bank construction)

ARCHITECTURAL SIGNIFICANCE This house presents an unusual variation on the Mediterranean or Latin themes which were used, although to a very limited extent, in Davenport's domestic architecture during the 1920's. Perhaps the most formal of the examples included in this survey, this house suggests a small-scale villa, perhaps of Italian derivation. Its understated expression of the Mediterranean theme is presented chiefly through the side and front window arcades, the latter discreetly embellished with Churrigueresque spiral columns. A somewhat formal classicism is evident in the plan, which contains interior space within a regular, nearly square, shape, in contrast with the informal functionalism characteristic of most examples in this genre in the city.

John Hayes and his wife Jessemyne had this house HISTORICAL DATA built in 1926. Hayes was a dentist in the firm "Hayes Dentists" of Davenport.

HISTORICAL SIGNIFICANCE

Davenport City Directories, 1925, 1926, 1927 SOURCES City of Davenport Building Permit Records, 11-13-25

ARCHITECTURAL EVALUATION DESIGN good STATURE incident

LEVEL OF SIGNIFICANCE local

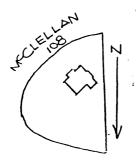
CONTEXT excellent FABRIC excellent DISTRICT CLASSIFICATION A

HISTORICAL EVALUATION PRIMARY THEME LEVEL OF SIGNIFICANCE

SECONDARY THEME

NATIONAL REGISTER ELIGIBLE yes PHOTO ID 1748-36

Martha H. Bowers, Architectural Historian Marlys Svendsen, Historian



SITE #82-10-MC-108

Page ·2

FOR DIVISION OF HISTO	DRIC P	RESERVATION USE ONLY
I DATE RECEIVED	····	
2 DATE OF STAFF EVALUATI	ON	
	A ARCHI	TECTURAL B HISTORICAL
ELIGIBLE FOR NRHP		
NOT ELIGIBLE FOR NRHP		0
3 NRHP ACTION A STATE REVIEW COMM	APP	DISAPP TABLED DATE
B FEDERAL REVIEW	APP []	DISAPP TABLED DATE
4 DHP SOURCES		DET OF ELIGIBILITY
COUNTY RESOURCES		DR & C
WISHIELD SURVEY		M DAVENPORT A/H SURVEY
□ NRHP		0
GRANT		D
5 SUBJECT TRACES		6 PHOTO
		-

SITE #82-10- NI-2740 MAP NUMBER 5
HISTORIC DISTRICT McClellan Heights
NAME Joseph Hecht House
ADDRESS 2740 Nichols Lane

LEGAL DESCRIPTION Greenwood Hills Add., Lot 2

ACREAGE 1-2 ZONE R3D UTM 15/705840 4600210

OWNER Kevin R. Halligan & Wife TITLE E

2740 Nichols Lane

Davenport IA 52803

DAVENPORT

SURVEY 1982



DESCRIPTION

ARCHITECTURAL STYLE

DATE c. 1921

FORM 2-1/2 stories; long rectangular plan; hipped main roof; roof dormers variously with hipped and gabled roofs; symmetrical five-part south elevation featuring half-timbered gables and two-level enclosed porch MATERIALS clay tile, with fireproof (concrete) basement; covered with roughcast gray stucco

FENESTRATION 6/1 d.h.s., occur in triples on south facade; also several French windows and some 6/6 d.h.s.

FEATURES north facade: porte-cochere topped with balustrade with molded quatrefoil design, entry flanked by sidelights; polygonal bay to left of entrance, rising through main roof eave, features decorative glass at upper levels (leaded, beveled); south facade: gables mark end pavilions; central two-level projecting porch pavilion, with piers rising to parapets; outer bays feature four-window group beneath side segmented arches; ALTERATIONS

SITE expansive lot elevated above Nichols Lane (which is a mid-20th century extension of this property's original driveway); ornamental stairway from Forest features concrete patio, benches, and Prairie-derived piers

ARCHITECTURAL SIGNIFICANCE This house is very likely the work of Temple & Burrows, the Davenport architectural firm responsible for at least two rather similar large residences nearby on Wood Lane. Like the Wood Lane houses, this house features a rather long rectangular plan spread atop the crest of a hill, a symmetrical south front with projecting central pavilion, a more informal north front with porte-cochere, and relative simplicity of exterior (gray stucco with a few instances of "half-timber" in gable ends). The wide arched windows of the end bays (south front) are similar to those of the Evans-Leach house, as is treatment of the south porch with piers extended above the porch roofline. Two features of particular interest are the large 3-car garage (51 Forest), built into a bank and containing an apartment; and the terraced series of concrete steps leading to the curved drive and north front. At about midpoint, the steps open into a piazza complete with curved concrete benches (CON'T)

HISTORICAL DATA

Joseph L. Hecht and his wife Alice were the first residents of this house, beginning around 1921. The property was known as "Spotiswood", after Alice's ancestor Sir Alexander Spotiswood. Joseph was vice-president of the regionally prominent metalworking firm of French & Hecht. The company manufactured wheels for road machinery and atricultural implements, and also pioneered the development of pneumatic tire rims. Joseph's involvement with the firm dated from 1909, when he became a partner with G.W. French and Nathaniel French. The company had formerly been known as the Bettendorf Wheel Co. In 1927, French and Hecht incorporated, and by 1937 employed more than 1000 workers. Alice Robertson Hecht was an active promoter of social programs, service as president of the Visiting Nurses Association and on the board of the St. Luke's Hospital Auxiliary.

HISTORICAL SIGNIFICANCE

SOURCES Davenport City Directories, 1921, 1928, 1929, 1915, 1914

"City's Economic Welfare Based on Iron and Steel Plants," Centennial and 50th Anniversary Edition, <u>Davenport Times</u>, July 11, 1936.

Who's Who in <u>Davenport</u>, 1929. Davenport: Robert M. Baldwin Corp., 1929.

ARCHITECTURAL EVALUATION

DESIGN good STATURE focus

LEVEL OF SIGNIFICANCE local

CONTEXT excellent FABRIC excellent DISTRICT CLASSIFICATION A

HISTORICAL EVALUATION PRIMARY THEME LEVEL OF SIGNIFICANCE

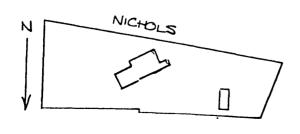
SECONDARY THEME

NATIONAL REGISTER ELIGIBLE yes

PHOTO ID 1749-2A,3A; 1750-4A,6A,7A

Martha H. Bowers, Architectural Historian

Marlys Svendsen, Historian



FOR DIVISION OF HISTORIC PRESERVATION USE ONLY DATE RECEIVED __ 2 DATE OF STAFF EVALUATION . A ARCHITECTURAL 8 HISTORICAL ELIGIBLE FOR NEHP 0 NOT FLIGIBLE FOR NEHP APP DISAPP TABLED DATE A STATE REVIEW COMM B FEDERAL REVIEW APP | DISAPP | TABLED | DATE 4 DHP SOURCES DET OF ELIGIBILITY DRBC D COUNTY RESOURCES WISHIELD SURVEY TO DEVENPORT A/H SURVEY □ NRHP C _ GRANT _ 5 SUBJECT TRACES 6 PHOTO

SITE #82-10-NI-2740

ARCHITECTURAL SIGNIFICANCE (con't)

and two freestanding piers with topheavy, stylized "capitals" rather suggestive of the geometric designs of the Prairie School.



DAVENPORT SURVEY 1982

SITE #82-10-FS-51 MAP NUMBER 5.
HISTORIC DISTRICT McClellan Heights
NAME Joseph Hecht House (Garage)
ADDRESS 51 Forest

LEGAL DESCRIPTION Greenwood Hills Add., Lot 1

THE

ACREAGE <1 ZONE R3D UTM 15/705780 4600190

OWNER Dora B. Friederichs TITLE H

4026 Jersey Ridge Road

Davenport IA 52803

DESCRIPTION

ARCHITECTURAL STYLE

DATE c. 1921

FORM 3 stories, rectangular plan, hipped roof with side, bracketted eaves

MATERIALS concrete and wood frame, covered with light stucco

FENESTRATION 6/1 d.h.s., symmetrically arranged on each main facade, in plain wooden surrounds

FEATURES three-car garage on second level (access from east side), the garage doors set in projecting frontispiece with applied cut-out ornament; balcony at second level on west side, supported on large brackets above French door framed in sidelights and transom; side entrance (south) to second level sheltered by flat roof on curved brackets;

ALTERATIONS

SITE lot falls to west; terraced garden to south, beside concrete stairway to NI-2740

ARCHITECTURAL SIGNIFICANCE This structure, although now in separate ownership, was originally the garage for 2740 Nichols Lane to the east. As such, it was an important feature of that property, being the first structure seen as one approached the main house from Forest Road, a situation similar to that obtaining at the French family compound on nearby Wood Lane. Like other early 20th century garages associated with large mansions in Davenport, this example includes sizeable living quarters, and a full basement attractively defined by wide French doors. Although highly functional, the structure is conscientiously designed, with main facades symmetrically composed, and applied wood decoration which ties is visually to the main house.

HISTORICAL SIGNIFICANCE

SOURCES

ARCHITECTURAL EVALUATION DESIGN good

LEVEL OF SIGNIFICANCE local

STATURE incident CONTEXT excellent FABRIC excellent DISTRICT CLASSIFICATION A

HISTORICAL EVALUATION PRIMARY THEME

LEVEL OF SIGNIFICANCE

SECONDARY THEME

NATIONAL REGISTER ELIGIBLE yes PHOTO ID 1749-2A, 1750-7A

Martha H. Bowers, Architectural Historian Marlys Svendsen, Historian

No	Mago

DATE OF STAFF EVALUATI	ON			
		TECTURAL		
ELIGIBLE FOR NRHP			0	
NOT ELIGIBLE FOR NRHP				
NRHP ACTION				
A STATE REVIEW COMM	APP 🗌	DISAPP []	TABLED []	DATE
B FEDERAL REVIEW	APP []	DISAPP [TABLED 🗆	DATE
DHP SOURCES		☐ DE1	OF ELIGIBI	LITY
COUNTY RESOURCES		□ R 8	· c	
WISHIELD SURVEY		M DAVE	NPORT A/H	SURVEY .
O NRHP		o		
C SRANT				
SUBJECT TRACES		6 PHO1	0	

SITE #82-10-FS-51 Page 2

DAVENPORT SURVEY 1982

SITE #82-10- EA-2506 MAP NUMBER 5
HISTORIC DISTRICT McClellan Heights
NAME John M. Helmick House
ADDRESS 2506 East Street

LEGAL DESCRIPTION McClellan Park Add., Block 9, Lot 19

ACREAGE <1 ZONE R-3D UTM 15/705210 4601000

OWNER John G. Hoesch III & Wf. TITLE H

2506 East St.

Davenport IA 52803



DESCRIPTION

ARCHITECTURAL STYLE Mediterranean

DATE 1923

FORM 2 stories no

2 stories, narrow rectangular plan, flat roof w/parapet,

"tower" extension SE corner, porch full width of front

MATERIALS tile construction; painted light yellow

FENESTRATION 1/1 d.h.s.

FEATURES masonry porch features wide round arches, "voussoirs" of glazed tile; porch is extension of side walls, rather than an attachment to the front facade; window "surrounds" articulated by slightly advanced headers in a modified Gibbs style; beltcourses created by advancing individual courses ALTERATIONS

SITE

narrow, shaded lot on steep curve

ARCHITECTURAL SIGNIFICANCE The Helmick house represents an interesting and unusual example of residential architecture from the 1930's in Davenport. It is not readily definable as a particular style, but combines some influences from the Spanish Colonial/Mission tradition (flat roof, round arches) with the abstract, volumetric character of the Art Deco and Moderne. None of these styles achieved much of a following in Davenport, where architecture has for the most part remained conservative and within prevailing popular trends. As a result, the Helmick house is not representative of the city's dominant architectural tradition, but merits recognition as one of the limited number of individually creative designs recorded during this survey.

HISTORICAL DATA

This house is believed to have been built in 1923, for John Helmick and his wife, Mary. Helmick may have been an attorney. In the mid-1930's, the house was occupied by George Fengel, an employee of French & Hecht. In 1939, John Helmick's widow is listed as living here once again.

HISTORICAL SIGNIFICANCE

1

SOURCES Davenport City Directories, 1922, 1923, 1924, 1932, 1936, 1939

ARCHITECTURAL EVALUATION

DESIGN excellent STATURE incident LEVEL OF SIGNIFICANCE local

CONTEXT excellent FABRIC excellent DISTRICT CLASSIFICATION A

HISTORICAL EVALUATION PRIMARY THEME LEVEL OF SIGNIFICANCE

SECONDARY THEME

NATIONAL REGISTER ELIGIBLE YES

PHOTO ID 1738-23

Martha H. Bowers, Architectural Historian

Marlys Svendsen, Historian

FOR DIVISION OF HISTORIC PRESERVATION USE ONLY

		ST.
	250(>
N	二	
	Ľ	
J		
•		

2 DATE OF STAFF EVALUATION _ A ARCHITECTURAL R HISTORICAL ELIGIBLE FOR NRHP NOT ELIGIBLE FOR NRHP 3 NRHP ACTION APP DISAPP TABLED DATE A STATE REVIEW COMM APP | DISAPP | TABLED | DATE _ 8 FEDERAL REVIEW DET OF ELIGIBILITY 4 DHP SOURCES D P B C COUNTY RESOURCES WISHIELD SURVEY M DAVENPORT A/H SURVEY - NRHP **-**C GRANT . S SUBJECT TRACES

SITE #82-10-EA-2506

Davenport Department of Community Development Iowa Office of Historic Preservation

Dennett, Muessig & Associates, Ltd.

MAP NUMBER 5 SITE #82-10- RB-11 HISTORIC DISTRICT McClellan Heights NAME G. Blair Johnson House ADDRESS 11 Roberts Ave.

LEGAL DESCRIPTION Oak Ridge, Pt. Lot 4 beg @ inters. of SEly/L Roberts Av. & NEly/L sd lot 4-SEly alg. NWly bdry of lot 4 on SEly/L of sd. ave. 73'-S38'48' E 148.8' to SEly/L Lot 4 -N

ZONE R3D UTM 15/705840 4600290 ACREAGE <1 OWNER Peter F. and Barbara R. Priester TITLE H 11 Roberts Ave. Davenport IA 52803

DAVENPORT

SURVEY 1982



(CON'T)

DESCRIPTION

ARCHITECTURAL STYLE Mediterranean/Spanish DATE 1928

2 stories; side-gable main block; entrance pavilion with hipped roof; hipped-roof ell to rear off northeast corner; large concrete-block garage built into rise south of house

frame construction, stuccoed exterior; clay tile roofs MATERIALS multilight metal casement predominates, often grouped in FENESTRATION horizontal bands; single-light casements occur on rear elevations as well main entrance deeply recessed, features curved upper corners; clay tile attic vents in gable ends; see also below **ALTERATIONS**

slightly raised lot with large shade trees and ornamental shrubbery; lot is on curve where Roberts Ave. meets Bechtel Lane

ARCHITECTURAL SIGNIFICANCE This house is an outstanding example of Mediterranean-style domestic architecture in Davenport. Plain, unarticulated white wall surfaces contrast with the color and texture of clay tile roofs. The variety of window shapes, the openings seemingly "punched" into the walls, is a notable feature. Perhaps the most interesting aspect of the house is the patio, which is located at the rear in the re-entrant angle on the northeast side. It is accessible not only physically via a recessed walk sheltered by an overhang of the upper story, but visually through large windows, including a large, round-arched window filled with plate glass. The atmosphere of enclosed privacy created here was traditional to the original prototypes for this revival style, as seen in numerous examples of enclosed courtyards. Mention should also be made of the chimney at the north end of the patio, which features a stepped corner and multiple stacks, the whole stuccoed to blend with the house walls.

HISTORICAL DATA

G. Blair Johnson and his wife Adelaide were the original occupants of this residence, beginning about 1928. Johnson was vice-president of the firm G.S. Johnson Co.

HISTORICAL SIGNIFICANCE

SOURCES Davenport City Directories, 1927, 1928, 1935, 1936

ARCHITECTURAL EVALUATION

DESIGN excellent STATURE incident

LEVEL OF SIGNIFICANCE local

CONTEXT excellent FABRIC excellent
DISTRICT CLASSIFICATION A

HISTORICAL EVALUATION PRIMARY THEME LEVEL OF SIGNIFICANCE

SECONDARY THEME

NATIONAL REGISTER ELIGIBLE yes

PHOTO ID 1749-6A,7A,10A

I DATE RECEIVED ____

2 DATE OF STAFF EVALUATION ____

NOT ELIGIBLE FOR NRHP

ELIGIBLE FOR NRMP

Martha H. Bowers, Architectural Historian

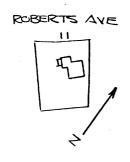
Marlys Svendsen, Historian

A ARCHITECTURAL

B HISTORICAL

 \Box

FOR DIVISION OF HISTORIC PRESERVATION USE ONLY



3 NRHP ACTION

A STATE REVIEW COMM APP | DISAPP | TABLED | DATE |

B FEDERAL REVIEW APP | DISAPP | TABLED | DATE |

4 DHP SOURCES | DET OF ELIGIBILITY |

COUNTY RESOURCES | R B C |

W SHIELD SURVEY | EAVENPERT A/H SURVEY |

NRHP | GRANT |

5 SUBJECT TRACES | 6 PHOTO

SITE #82-10-RB-11

LEGAL DESCRIPTION (con't) 46D2' 48" E alg. SEly/L of Sd lot, 60' to E cor of lot r-NWly on





DAVENPORT SURVEY 1982

SITE #82-10-MC-208 MAP NUMBER 5
HISTORIC DISTRICT McClellan Heights
NAME William L. Koch House
ADDRESS 208 McClellan Blvd.

LEGAL DESCRIPTION McClellan Heights 1st Add., Pt. of Lot 47, Blk. 4, Tract "D"

ACREAGE <1 ZONE R3D UTM 15/705520 4600460

OWNER Charles F. Geisewite & Wife TITLE H

208 McClellan Blvd.

Davenport IA 52803

DESCRIPTION

ARCHITECTURAL STYLE

DATE 1924

FORM 2 stories on full, raised basement; rectangular plan, no wings

or additions; symmetrical three-part main facade

MATERIALS stucco over wood frame, on concrete basement FENESTRATION 6/1 and 6/6 d.h.s., in narrow wood surrounds

FEATURES

ALTERATIONS false shutters added on east side

SITE heavily wooded lot, falling steeply to east

ARCHITECTURAL SIGNIFICANCE The Koch house is significant chiefly as a companion piece to the Landauer house, which is located just above it on Ridgewood (RO-119). The two houses were built at about the same time, and quite probably designed by the same architect, as evidenced in the similarity of form and materials, even to the small semicircular dormer on the north end of each roof. A curious feature of these houses is that the front of the Koch house resembles the rear facade of the Landauer house, while the front of the latter displays a distinctive "minimalist" expression of Spanish Colonial Revival. From the east, the Koch and Landauer houses present a stripped classicism perhaps of Georgian Colonial inspiration, as seen in their rectilinear, hipped-roofed forms and carefully symmetrical facades. Their stark white, sharp-edged geometrical forms, rising one above the other on a heavily wooded hillside, create an unusual visual experience that is worthy of appreciation.

HISTORICAL DATA This residence was built in 1923-4 for William L. Koch and his wife Marguerite. Koch was a real estate broker at the time. The house was built at a cost of \$6600, by contractor John F. Steffen, who also built the Landauer house at 119 Ridgewood.

HISTORICAL SIGNIFICANCE

SOURCES Davenport City Directories, 1923, 1924 City of Davenport Building Permits 5-29-23

ARCHITECTURAL EVALUATION

DESIGN good STATURE incident
LEVEL OF SIGNIFICANCE local

CONTEXT excellent FABRIC excellent DISTRICT CLASSIFICATION A

Marlys Svendsen, Historian
FOR DIVISION OF HISTORIC PRESERVATION USE ONLY

HISTORICAL EVALUATION PRIMARY THEME LEVEL OF SIGNIFICANCE

SECONDARY THEME

NATIONAL REGISTER ELIGIBLE

PHOTO ID 1747-15

Martha H. Bowers, Architectural Historian

I DATE RECEIVED ___ 2 DATE OF STAFF EVALUATION . A ARCHITECTURAL B HISTORICAL FLIGIBLE FOR NRHP NOT ELIGIBLE FOR NRHP 3 NRHP ACTION A STATE REVIEW COMM APP DISAPP TABLED DATE APP [] DISAPP [] TABLED [] DATE __ B FEDERAL REVIEW DET OF ELIGIBILITY 4 DHP SOURCES Оявс_ COUNTY RESOURCES SAVENPORT A/H SURVEY W SHIELD SURVEY O NRHP 0 _ D SRANT 5 SUBJECT TRACES 6 PH010

SITE #82-10-MC-208

Davenport
Department of Community Development
Iowa Office of Historic Preservation

Dennett, Muessig & Associates, Ltd.

SITE #82-10- RO-119 MAP NUMBER 5
HISTORIC DISTRICT McClellan Heights
NAME Norman Landauer House
ADDRESS 119 Ridgewood

LEGAL DESCRIPTION McClellan Heights 1st Add., Klein's Subd. Lot 47 Blk. 4, Tract "C"

ACREAGE <1 ZONE R3D UTM 15/705490 4600450

OWNER Marian F. Wetsell

119 Ridgewood Ave

Davenport IA 52803



SURVEY 1982



DESCRIPTION

ARCHITECTURAL STYLE Mediterranean

DATE 1923

FORM 3 stories (bank construction); rectangular plan; low, hipped roof w/narrow eaves; projecting entrance pavilion; 1 story sunroom to south

MATERIALS stucco over frame

FENESTRATION 6/1 d.h.s. predominates, occurring singly or in pairs
FEATURES entrance recessed within round arch; 2 story, slightly
projecting rectangular "oriel" on east side; semicircular roof dormer north side
ALTERATIONS

SITE lot falls steeply to east; wooded at rear; lawn and ornamental shrubbery at front

ARCHITECTURAL SIGNIFICANCE The main facade of this house presents an interestingly simplified, almost "minimalist" expression of the Spanish Colonial Revival style which, although of limited popularity in Davenport, produced a number of distinguished dwellings, most located in or near McClellan Heights. In this house, the style is stripped to its most basic features: plain, stuccoed walls, a large stuccoed chimney, and a single round arch at the main entrance. Its frontal symmetry, established by the central entrance pavilion, is offset by irregular, highly functional placement and grouping of windows. The volumetric character created by flat white wall surfaces and flush windows contrasts with the feeling of depth and enclosure suggested by the way the front door is recessed behind a rather small, round-arched opening. The structure's severe reduction of the Mediterrantan theme, to emphasize a geometric simplicity of sharply cut openings in plain walls, is suggestive of work by Irving Gill and a singular departure from the rather studied

(CON'T)

Norman Landauer and his wife Julia first occupied HISTORICAL DATA this residence in 1923-24. Landauer worked as a clerk for the firm Simon & Landauer, a clothing store in downtown Davenport. The house was built by contractor John F. Steffen, at a cost of \$5700.

HISTORICAL SIGNIFICANCE

Davenport City Directories, 1923, 1924. SOURCES City of Davenport Building Permit Files, 4-3-23

ARCHITECTURAL EVALUATION DESIGN excellent STATURE incident LEVEL OF SIGNIFICANCE local

FABRIC excellent CONTEXT excellent DISTRICT CLASSIFICATION A

HISTORICAL EVALUATION PRIMARY THEME LEVEL OF SIGNIFICANCE

SECONDARY THEME

NATIONAL REGISTER ELIGIBLE yes

PHOTO ID 1747-9,14,15

O NRHP GRANT

5 SUBJECT TRACES

Martha H. Bowers, Architectural Historian Marlys Svendsen, Historian

□.

6 PH010

	FOR DIVISION OF HISTORIC PRESERVATION USE ONLY
,	DATE RECEIVED
No loc	2 DATE OF STAFF EVALUATION
	A. ARCHITECTURAL B HISTORICAL
	ELIGIBLE FOR NAMP
	NOT ELIGIBLE FOR NRHP
	3 NRMP ACTION
	A STATE REVIEW COMM APP DISAPP TABLED DATE
•	B FEDERAL REVIEW APP [] DISAPP [] TABLED [] DATE
	4 D H P SOURCES DE 1 OF ELIGIBILITY
	COUNTY RESOURCES DR 8 C
•	□ W'SHIELD SURVEY ■ CHVENPORT A/H SURVEY
	O NRHP

SITE #82-10-RO-119

ARCHITECTURAL SIGNIFICANCE (con't)
picturesque character of much of McClellan Heights' architecture.

DAVENPORT

SITE #82-10- -5905 MAP NUMBER HISTORIC DISTRICT NAME Joseph S. McHarg House ADDRESS 5905 Chapel Hill Road


LEGAL DESCRIPTION Residential Building on Agricultural Land from Parcel #30719 04

See Continuation Sheet.

ACREAGE > 1 ZONE

UTM 696,060/4,595,450 Zone 15 OWNER Ora Monckmeier TITLE H

> PO Box 151,c/o Werlin Tipton IA 52772



DESCRIPTION

ARCHITECTURAL STYLE Vernacular Greek Revival DATE c. 1865-70 2 story side-gable I house with full-height rear ell and FORM

shed-roofed, enclosed entrance porch in southwest reentrant angle; five-bay, symmetrical main facade

frame and clapboard on limestone foundation MATERIALS

3/1 d.h.s. (not original); windows have narrow, molded cornices FENESTRATION

molded gable-end cornices with partial returns; superimposed FEATURES central doorways on main facade are framed with sidelights (the top light

arched) and topped with single-light transom

3-bay front porch and screened porch on east side are likely ALTERATIONS from the turn of the century; window sash replaced

slightly elevated above gravel road in rural area in the far

western part of Davenport

ARCHITECTURAL SIGNIFICANCE This outstanding example of mid-19th century rural architecture lies within the Davenport city limits only because the city has expanded to include it. It is one of the few examples of the I-house included in the city-wide survey, not surprisingly, since the I-house is predominantly a rural, rather than urban, form. Built during the local transition from Greek Revival to Italianate, the house includes features from both styles. The superimposed center doorways with their unusual sidelights and transom panels, are particularly fine borrowings from the Greek Revival. The influence of the Italianate is seen primarily in the noticeably taller front windows of the first floor. Although within city limits, the house retains a rural, agricultural setting.

Although little information has been found HISTORICAL DATA concerning this house, it may have been built by Joseph S. McHarg. Available evidence suggests that Joseph McHarg was the brother of Thomas J. McHarg, an immigrant from Ireland who came to the Davenport area in 1848. Thomas is cited as having farmed with his brother until 1855, when the two apparently procured separate farms. Joseph appears as owner of land encompassing the house in 1875. By 1882, the property was occupied by Richard Jenkins, who was one of several farmers in the area specializing in fruit-growing (probably apples). Between 1882 and 1894, the property was acquired by Heinrich Rohwer, son of a German immigrant who farmed in Allen's Grove Township. The property remained in the Rohwer family well into the 20th century.

HISTORICAL SIGNIFICANCE

SOURCES Illustrated Historical Atlas of the State of Iowa. Chicago: A.T. Andreas, 1875 Schmidt & Heubinger's Map of Scott County, Iowa. Davenport, 1882 Atlas of Scott County, Iowa. Davenport: M. Huebinger & Co., 1894 Atlas of Scott County, Iowa. Davenport: Iowa Publishing Co., 1905 Atlas of Scott County, Iowa. Davenport: Huebinger Publishing Co.. 1919 Downer, Harry E. History of Davenport and Scott County. Iowa. Chicago: S.J. Clarke, 1910

ARCHITECTURAL EVALUATION

DESIGN excellent STATURE incident CONTEXT good FABRIC excellent LEVEL OF SIGNIFICANCE local DISTRICT CLASSIFICATION

HISTORICAL EVALUATION

PRIMARY THEME LEVEL OF SIGNIFICANCE SECONDARY THEME

NATIONAL REGISTER ELIGIBLE yes

PHOTO ID 1764-1,2,3,4

Martha H. Bowers, Architectural Historian Marlys Svendsen, Historian

DATE RECEIVED		_		
2 DATE OF STAFF EVALUATI	ON			
	A ARCH	TECTURAL	B HIS	TORICAL
ELIGIBLE FOR NRHP				
NOT ELIGIBLE FOR NRHP				
3 NRHP ACTION				
A STATE REVIEW COMM	APP 🗆	DISAPP [TABLED [DATE
B FEDERAL REVIEW				
4 DHP SOURCES		□ 0€ 1	OF ELIGIBI	LITY
COUNTY RESOURCES		∐ P 8	с	
WISHIELD SURVEY		■ DAVE	NPORT A/H	SURVEY
□ NRHP		o		
GRANT		□		
SUBJECT TRACES		6 PHOT	0	

United States Department of the Interior National Park Service

National Register of Historic Places Inventory—Nomination Form

For NP	S usa c	เคี้โบ	384	01 . 5.36§≠
, 0,		"""		
receive	≀d .			
date er	ntered		2000	

Continuation sheet Geographical Data

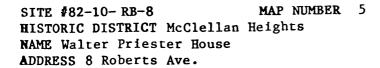
Item number 10

Page 2

Legal Description, Joseph McHarg House, 5905 Chapel Hill Road, Davenport, Davenport MRA Scott County, Iowa

Approximately 200' x 200' square property located on south side of Chapel Hill Road 2,300 feet east of Utah Avenue or 2,800 feet west of Rockingham Road, which is part of an agricultural parcel #30719-04. This is part of the south half of the north one half of Section 7, Township 77 North, Range 3 East of the 5th Prime Meridian.

SURVEY 1982



DAVENPORT

LEGAL DESCRIPTION Robert's Subd. of Blk. 14 of McClellan Heights 3rd Add., Lot 6

ACREAGE ap.1 ZONE R3D UTM 15/705820 4600420

OWNER Alice D. Staak TITLE H

8 Roberts Avenue

Davenport IA 52803

DESCRIPTION

ARCHITECTURAL STYLE Period Revival

DATE 1927

FORM 2 stories; L plan with large rear wing (or modified Z-plan); main roofs hipped (front wing) and gabled (central mass and rear wing); sitting porch added to east end of front wing; main entrance near reentrant angle in southeast corner

MATERIALS exterior clad in red-brown brick with wood and stone details; see below

FENESTRATION metal casements, in groups or singly; irregular, suggesting functional placement

FEATURES see below

ALTERATIONS none of significance

SITE very slightly raised, shaded lot

ARCHITECTURAL SIGNIFICANCE While much Period architecture of the 1920's and 1930's in Davenport presented a self-conscious sense of the picturesque, this did not have to be the case. This handsome house borrows liberally from Period motifs, but the overall effect is rather formal and understated. There is a nice contrast among materials and textures, achieved through use of a smooth brick, rockfaced stone, and dark-stained wood. The brick nogging — in both herringbone and rectilinear patterns — at several jettied gables is very well done and a notable departure from more common stucco and half timber. On the large west-side gable, no little attention was paid in recreating the character of a timber box frame, as seen in the introduction of large diagonal corner braces which enhance the feeling (however erroneous) of true structural expression. The stone buttresses that mark the outer corners of the arcaded porch, while probably not necessary, further contribute to the direct experience of structure and support. The overall effect is one of naturalness (CON'T)

HISTORICAL DATA Walter Priester and his wife Dorothy built this residence in 1927. Priester was a civil engineer and president-treasurer of the locally prominent Priester Construction Co. The firm was established by Priester in 1919. Priester was of German descent.

HISTORICAL SIGNIFICANCE

Davenport City Directories, 1927, 1928
Who's Who in Davenport, 1929. Davenport: Robert M. Baldwin Corp.,

City of Davenport Building Permits, 12-21-26

ARCHITECTURAL EVALUATION
DESIGN excellent STATURE incident

LEVEL OF SIGNIFICANCE local/state

CONTEXT excellent FABRIC excellent DISTRICT CLASSIFICATION A

HISTORICAL EVALUATION PRIMARY THEME LEVEL OF SIGNIFICANCE

SECONDARY THEME

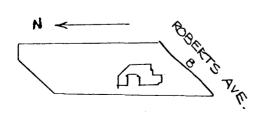
NATIONAL REGISTER ELIGIBLE yes

PHOTO ID 1749-8A,1759-30A

Martha H. Bowers, Architectural Historian

Marlys Svendsen, Historian

FOR DIVISION OF HISTORIC PRESERVATION USE ONLY



I DATE RECEIVED ____ 2 DATE OF STAFF EVALUATION _ A ARCHITECTURAL B HISTORICAL ELIGIBLE FOR NRHP NOT ELIGIBLE FOR NEHP 3 NRHP ACTION A STATE REVIEW COMM APP DISAPP TABLED DATE B FEDERAL REVIEW APP [] DISAPP [] TABLED [] DATE _ 4 DHP SOURCES DET OF ELIGIBILITY COUNTY RESOURCES DPBC_ D WISHIELD SURVEY ■ SAVENPORT A/H SURVEY O NRHP C SRANT ___ \Box 5 SUBJECT TRACES 6 PHOTO

SITE #82-10-RB-8

ARCHITECTURAL SIGNIFICANCE (con't)
-- a quality absent from most local manifestations of Period styles.



DAVENPORT SURVEY 1982

SITE #82-10- (Oak Knoll) MAP NUMBER 5 HISTORIC DISTRICT McClellan Heights NAME J.J.Reimers House

ADDRESS Oak Knoll, 5 McClellan Blvd.



LEGAL DESCRIPTION McClellan Heights 2nd Add.,

ACREAGE ap.3 ZONE R3D UTM 15/705550 4600190 TITLE H OWNER

M. H. Greenawalt 45 McClellan Blvd. Davenport IA 52803 Same

DESCRIPTION

ARCHITECTURAL STYLE Tudor Revival DATE 1912

2-1/2 stories, L-plan, hipped main roof with projecting pavilions at front (south) end bays; main entrance beneath porte-cochere inserted in re-entrant angle north side; terrace across front and around west

concrete and frame; tan facebrick with half-timbered gable ends MATERIALS and second story

FENESTRATION 1/1 d.h.s. predominates

symmetrical south front, with end pavilions featuring bowed window bays beneath jettied gables; between pavilions is a one-story sunroom with brick corner piers; one-story sunporches or sunrooms each end of main block with curved parapets; ends of main block as well finished with curved parapets; flat, wood frame oriel on north side overlooking porte-cochere; gable ends finished with prominent end girts and decorative "half-timber" panels ALTERATIONS

3-4 acre lot overlooking Mississippi River; house on crest of SITE rise from East River Drive; pool and pergola west of house; matching garage with apartment above (north of house) repeats stylistic elements of main house; lot landscaped with large shade trees, curving drive, and copse west of pool area.

The Reimers house is one of three very large ARCHITECTURAL SIGNIFICANCE dwellings located along Wood Lane in the extreme southern portion of the McClellan Heights district. The house is an outstanding local example of Tudor style architecture on a large scale, its exterior detailing resembling that of its immediate neighbor (2625 Wood Lane) and two slightly smaller examples of the style on Mississippi Avenue (MP-934,945). The Reimers house was designed by the local firm of Temple and Burrows, who were responsible for the two dwellings immediately to the east as well as the Mississippi Avenue residences. Like the other two Wood Lane houses, the Reimers house has a rectangular main block with roof ridge parallel to the long sides, a formally symmetrical river front and a more informal north (entrance) front. The plan of the house places the entrance, with its porte-cochere, within the re-entrant (CON'T)

Oak Knoll was built in 1912 for John J. Reimers. HISTORICAL DATA Reimers, a German native, began his Davenport career as a hardware clerk, eventually rising to a leading position in the city's lumber industry. He commissioned Oak Knoll after returning to Davenport from a successful business venture in Fort Worth, Texas.

HISTORICAL SIGNIFICANCE

Willard, John. "Heights of Glory," Quad City Times, January 20, 1980. SOURCES

ARCHITECTURAL EVALUATION DESIGN excellent STATURE focus LEVEL OF SIGNIFICANCE local

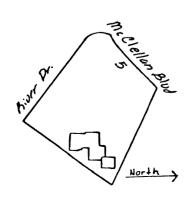
CONTEXT excellent FABRIC excellent DISTRICT CLASSIFICATION A

HISTORICAL EVALUATION PRIMARY THEME LEVEL OF SIGNIFICANCE

SECONDARY THEME

WATIONAL REGISTER ELIGIBLE yes PHOTO ID 1747-28;, 1748-19,20,21,22,31

Martha H. Bowers, Architectural Historian Marlys Svendsen, Historian



SITE #82-10-(Oak Knoll Page 2

FOR DIVISION OF HISTORIC	PRESERVATION USE ONLY
DATE RECEIVED	
2 DATE OF STAFF EVALUATION	
A A	ACHITECTURAL B HISTORICAL
ELIGIBLE FOR NRHP	
NOT ELIGIBLE FOR NAMP	D C
3 NRHP ACTION	
A STATE REVIEW COMM APP	DISAPP TABLED DATE
B FEDERAL REVIEW APP	DISAPP TABLED DATE
4 D = P SOURCES	DET OF ELIGIBILITY
COUNTY RESOURCES	D • • c
SHIELD SURVEY	SAVENFORT AIN SURVEY
	C
C SMAN?	
S SUBJECT TRACES	6010

ARCHITECTURAL SIGNIFICANCE (con't)

angle formed by the rear ell, set at a 45-degree angle from each wall. Enclosed porches on each end of the main block and centered in the south front maximize the views of the Mississippi River obtainable from the elevated site. Contributing to the significance of the property are a two-story gabled garage, with living quarters above the vehicle storage area, which repeats decorative features of the main house; and a pool and columned pergola to the west of the

house, hidden from the road by a copse of trees.











DAVENPORT **SURVEY 1982**

SITE #82-10- MC-25 MAP NUMBER 5 HISTORIC DISTRICT McClellan Heights NAME Seth J. Temple House ADDRESS 25 McClellan Blvd.



LEGAL DESCRIPTION McClellan Heights 3rd Add., Blk. 11, Lot 152

ACREAGE ap.1 ZONE R3D UTM 15/705480 4600220 OWNER Beverly A. Sinning 25 McClellan Blvd. Davenport IA 52803

McClellan Boulevard and Wood Lane

DESCRIPTION

ARCHITECTURAL STYLE Craftsman 2-1/2 stories, rectangular plan; gable roof with large gabled dormer on west side, above projecting polygonal window bay with its own sharply gabled roof tile and roughcast stucco MATERIALS 6/1 and 8/1 d.h.s., no surrounds; grouped in horizontal bands FENESTRATION on south sunroom and southwest corner of main block shed-roofed entrance porch features round arches; flat, projecting window bay (Craftsman-type) west of entrance; triangular-headed window (consisting of three sash windows) in west dormer 2 story, gable-roofed frame structure built to west, appears to be connected to main house near the latter's entrance porch

situated on crest of low rise on a curve at the intersection of

ARCHITECTURAL SIGNIFICANCE This house is primarily significant as the residence of Seth J. Temple, one of Davenport's major early 20th century architects. In light of the notable buildings designed by his firm (a partnership with Parke T. Burrows), Temple's own house, built in 1908, is surprisingly modest. It adheres to no particular style, although the simple form suggests some of the Craftsman designs that appeared at this period in the publications of Gustav Stickley.

This was the residence of Seth Temple, locally HISTORICAL DATA prominent architect who practiced in Davenport from 1904 into the 1940's. Temple built this house in 1907, while a partner in the firm of Temple, Burrows and McLane. Temple was graduated from Columbia University, and studied at the American Academy in Rome and Paris' Ecole des Beaux Arts. He taught at the University of Illinois before settling in Davenport. In 1910, McLane left the firm, and in 1925 Temple was practicing on his own. In addition to his interests in architecture. Temple was a student and proponent of innovative city planning and zoning during the 1920's.

HISTORICAL SIGNIFICANCE

See architectural statement

SOURCES Davenport City Directories, 1906-7, 1908 Oszuscik, Philippe. History of the Architecture and Urbanization of Nineteenth Century Davenport, Iowa. Ph.D., Univ. of Iowa, 1979.

ARCHITECTURAL EVALUATION

DESIGN good STATURE tissue LEVEL OF SIGNIFICANCE

CONTEXT excellent FABRIC good DISTRICT CLASSIFICATION A

HISTORICAL EVALUATION PRIMARY THEME architecture LEVEL OF SIGNIFICANCE local

SECONDARY THEME Davenport architects

NATIONAL REGISTER ELIGIBLE yes

PHOTO ID 1747-31

Martha H. Bowers, Architectural Historian

Marlys Svendsen, Historian

A ARCHITECTURAL

B HISTORICAL

APP DISAPP TABLED DATE __ APP [] DISAPP [] TABLED [] DATE __ DET OF ELIGIBILITY

FOR DIVISION OF HISTORIC PRESERVATION USE ONLY

	I DATE RECEIVED
31 . 1	2 DATE OF STAFF EVALUATION
Ilan olva.	A AR
reclellan 31vd.	ELIGIBLE FOR NAMP
	NOT ELIGIBLE FOR NRHP
V [4]	3 NRHP ACTION
く デート	A STATE REVIEW COMM APP
"	B FEDERAL REVIEW APP
	4 DHP SOURCES
7	COUNTY RESOURCES
	D wieners commen

[] R B C # DAVENPORT A/H SURVEY WISHIELD SURVEY O NRHP GRANT _ \Box 5 SUBJECT TRACES 6 PHOTO

SITE #82-10-MC-25

DAVENPORT
SURVEY 1982

SITE #82-10-EG-31 MAP NUMBER 5
HISTORIC DISTRICT McClellan Heights
NAME Alexander Victor House
ADDRESS 31 Edgehill Terrace

LEGAL DESCRIPTION McClellan Heights 1st Add., Blk. 2, W 1/2 Lot 17 & E 1/2 Lot 18, exc Sly 10'

ACREAGE <1 ZONE R3D UTM 15/705460 4600330

OWNER Betty Kocher TITLE H

31 Edgehill Terrace

Davenport IA 52803

DESCRIPTION

ARCHITECTURAL STYLE Craftsman Bungalow **DATE 1910** 1-1/2 stories on full basement (bank construction); broad front-gable roof; symmetrical three-part facade; gabled dormers each side MATERIALS shingled frame on concrete and stucco ground story FENESTRATION sash in plain wood surrounds; grouped in threes on either side of main entrance; also assorted small casements with vertical lights main floor "jettied" over basement, with small brackets; curved FEATURES corner buttresses; main entry flanked by tall sidelights, beneath shed roof on large brackets none of significance ALTERATIONS small lot, with steep drop to rear; wooded SITE

ARCHITECTURAL SIGNIFICANCE This house is a locally significant example of the Craftsman style. It is distinguished from many other versions of this style in Davenport by the large front gable roof, which is unusually broad and low-profiled, thereby emphasizing the horizontality established by the arrangement of openings in the main facade. Other important features include the rows of small brackets along each side, which appear to support the very slightly jettled main floor; and also the curious concave buttressing at the rear corners. As with numerous houses in McClellan Heights, this dwelling efficiently exploits a sloping site to include a full basement and garage, open to the rear, below the main floor. See also EG-29.

HISTORICAL DATA

This house was the residence of Alexander F.

Victor, inventor of the Victor Animatograph and general manager of the company of the same name. The animatograph was a movie projector designed to accommodate 16mm film. The smaller size was better suited to educational uses and safer than the cinema films of the day. The animatograph was a highly successful devide which forever altered the film standards of the non-cinema movie industry.

HISTORICAL SIGNIFICANCE

SOURCES Davenport City Directories, 1909, 1910
Svendsen, Marlys and Martha H. Bowers. Davenport: Where the Mississippi Runs West. City of Davenport, 1982.

ARCHITECTURAL EVALUATION

DESIGN good STATURE incident
LEVEL OF SIGNIFICANCE local

CONTEXT excellent FABRIC good
DISTRICT CLASSIFICATION A

HISTORICAL EVALUATION PRIMARY THEME LEVEL OF SIGNIFICANCE

SECONDARY THEME

NATIONAL REGISTER ELIGIBLE yes

PHOTO ID 1754-23A, 26A; 1760-16

Martha H. Bowers, Architectural Historian . Marlys Svendsen, Historian

DATE RECEIVED		RESERVAT		
2 DATE OF STAFF EVALUAT	ON			
	A ARCH	TECTURAL	8 HIS	TORICAL
ELIGIBLE FOR NRHP			0	
NOT ELIGIBLE FOR NEHP				
3 NRHP ACTION				
A STATE REVIEW COMM	APP.	DISAPP [TABLED 🗀	DATE
B FEDERAL REVIEW	APP []	DISAPP []	TABLED 🗍	DATE
4 DHP SOURCES		ו אם 🖸	OF ELIGIBI	LITY
COUNTY RESOURCES	□ R B C			
WISHIELD SURVEY	DAVENPORT AZH SURVEY			
□ NRHP		o		
GRANT		Π		
SUBJECT TRACES		6 PHOT	o	

Rollins

DAVENPORT SURVEY 1982

SITE #82-10-EG-29 MAP NUMBER 5
HISTORIC DISTRICT McClellan Heights
NAME John Van Buren House
ADDRESS 29 Edgehill Terrace

LEGAL DESCRIPTION McClellan Heights 1st Add., Blk 2, W 1/2 Lot 18 exc. S. 10'

ACREAGE <1 ZONE R3D UTM 15/705440 4600330

OWNER Margaret T. Bawden TITLE H

29 Edgehill Terrace

Davenport IA 52803

DESCRIPTION

ARCHITECTURAL STYLE Craftsman Bungalow

DATE 1910

FORM

1 story, with side-gable roof, nearly square plan, on

full-height basement accessible from the rear

MATERIALS

frame on concrete and stucco basement

FENESTRATION

various sizes of double hung sash, in plain surrounds

FEATURES

full-length veranda, roof supported on short paired posts;

latticework porch railings

ALTERATIONS

none of significance

SITE

small lot, with steep drop to rear

ARCHITECTURAL SIGNIFICANCE This is one of two locally-unusual examples of the Craftsman style located on Edgehill Terrace (see also 31 Edgehill). Its form, dominated by an extremely broad, low-pitched gable roof, resembles some of the more "rustic" styles developed by Gustav Stickley for summer houses and "country cottages" in the first two decades of this century. This air of rusticity presents a noticeable contrast to the relatively formal character of most architecture in McClellan Heights.

HISTORICAL DATA

This house was built in 1910 for John and Jean Van Buren. Van Buren was a traveling salesman. The next two owners, H.D. Payne and H.H. Schmidt, respectively, were also traveling salesmen.

HISTORICAL SIGNIFICANCE

1

SOURCES Davenport City Directories, 1906-7, 1908, 1909, 1910, 1916, 1920.

ARCHITECTURAL EVALUATION

DESIGN good STATURE incident

LEVEL OF SIGNIFICANCE local

STATURE incident CONTEXT excellent FABRIC good

OF local DISTRICT CLASSIFICATION A

HISTORICAL EVALUATION PRIMARY THEME LEVEL OF SIGNIFICANCE

SECONDARY THEME

NATIONAL REGISTER ELIGIBLE yes

PHOTO ID 1754-24A, 1760-17

Martha H. Bowers, Architectural Historian

Marlys Svendsen, Historian

FOR DIVISION OF HISTORIC PRESERVATION USE ONLY DATE RECEIVED 2 DATE OF STAFF EVALUATION .. A ARCHITECTURAL B HISTORICAL ELIGIBLE FOR NRHP NOT ELIGIBLE FOR NEMP 3 NRHP ACTION A STATE REVIEW COMM APP DISAPP TABLED DATE B FEDERAL REVIEW APP [] DISAPP [] TABLED [] DATE ____ DET OF ELIGIBILITY D COUNTY RESOURCES D.P.B.C. W SHIELD SURVEY TO DAVENPORT A/H SURVEY □ NRHP ο _ GRANT . \Box . 5 SUBJECT TRACES 6 PHOTO

Edgehill Terr

SITE #82-10-EG-29

DAVENPORT SURVEY 1982

SITE #82-10- XS-2737 MAP NUMBER 5
HISTORIC DISTRICT McClellan Heights
HAME Karl Vollmer House
ADDRESS 2737 Wood Lane

LEGAL DESCRIPTION Pt. SE/4 Sec 30-78-4 com
Intersec S/L Wood Lane & Sec/L bet Sec 29&30-Wly
101' to Beg. Wly on S/L Wood Ln. 115.81'-S to
alley-S76D46' 50" E 117.27'-N130.4' to Beg.
ACREAGE <1 ZONE R3D UTM 15/705840 4600050
OWNER John A. Turner & Wife TITLE H
2737 Wood Lane
Davenport IA 52803



DESCRIPTION

ARCHITECTURAL STYLE Mediterranean/Spanish Colonial

FORM 2 stories (bank construction), rectangular main block with garage extension east side, projecting gabled pavilions north and south flank main entrance

MATERIALS frame(?) construction, with stuccoed exterior, roofs covered with polychrome clay tile wrapped around roof edges

FENESTRATION metal casement; two in north facade and one in south facade with round arches

round-arched off-center entrance; clay tile attic vents in gable end; chimneys with clay tile pots; south (river) elevation features large gabled pavilion with arched window set within a larger round arch recessed into the wall and flanked by engaged spiral columns; south entrance reached by short flight of steps ending in semicircular landing, the door elevated above a small stone-walled terrace at the southwest corner of the house; garage doors set beneath a jettied upper story, and within wide round arches with engaged spiral columns (east side of house)

ALTERATIONS

SITE small lot, slopes steeply down to south; front (north) entrance is well below street level; hidden by tall hedge

ARCHITECTURAL SIGNIFICANCE This house, hidden behind a thick hedge and below street level, is an easily-overlooked, but very good, example of the Spanish Colonial Revival style in Davenport. Utilizing bank construction, the house takes advantage of its site to include a garage within the plan at ground level. Stuccoed walls and clay tile roofs contrast with the natural ruggedness of stone retaining walls at the sides and rear. Other major stylistic elements include casement windows, round-arched doorways, wrought-iron railings, and Churrigueresque engaged columns, most curiously used to frame the garage doors. The character of enclosure and privacy often found in this style is expressed here in the patio or terrace at the rear, and in the small patio in front of the main entrance, sheltered from the street by the high hedge and the flanking projecting pavilions.

HISTORICAL DATA Karl K. Vollmer had this house built in 1929, but lived here with his wife Jane for only a few years. Vollmer was vice-president of Motor Service, Inc., and secretary-treasurer of the investment firm Mid-West Tax Co. John Hummer, an engineer with United Light and Power Engineering and Construction Co., bought this house in the mid-1930's.

HISTORICAL SIGNIFICANCE

SOURCES Davenport City Directories, 1920, 1925, 1927, 1928, 1929, 1930, 1935

ARCHITECTURAL EVALUATION

DESIGN excellent STATURE tissue

LEVEL OF SIGNIFICANCE local

CONTEXT excellent FABRIC excellent DISTRICT CLASSIFICATION A

HISTORICAL EVALUATION PRIMARY THEME LEVEL OF SIGNIFICANCE

SECONDARY THEME

NATIONAL REGISTER ELIGIBLE yes

PHOTO ID 1760-6,7,8

Martha H. Bowers, Architectural Historian

Marlys Svendsen, Historian FOR DIVISION OF HISTORIC PRESERVATION USE ONLY DATE RECEIVED __ 2 DATE OF STAFF EVALUATION A ARCHITECTURAL B HISTORICAL ELIGIBLE FOR NAMP NOT ELIGIBLE FOR NAMP 3 NRHP ACTION APP DISAPP TABLED DATE A STATE REVIEW COMM 8 FEDERAL REVIEW APP | DISAPP | TABLED | DATE | DET OF ELIGIBILITY 4 DHP SOURCES [] P B C COUNTY RESOURCES WISHIELD SURVEY M DAVENPORT A/H SURVEY ☐ NRHP C SRANT 5 SUBJECT TRACES 6 PHOTO

SITE #82-10-XS-2737

DAVENPORT SURVEY 1982

SITE #82-10- HB-49 MAP NUMBER 5
HISTORIC DISTRICT McClellan Heights
NAME Karl Vollmer House
ADDRESS 49 Hillcrest

LEGAL DESCRIPTION McClellan Heights 1st Add., Blk. 1, Lots 11, 12, 13 & Lot 14 exc. the W 10' of N 182.7' thereof & the S 100' M/L of Lot 15

ACREAGE ap.2 ZONE R3D UTM 15/705280 4600450

OWNER Dudley B. Priester TITLE H

49 Hillcrest Ave.

Davenport IA 52803

DESCRIPTION

ARCHITECTURAL STYLE Prairie DATE 1913

FORM 2 stories, long rectangular plan, shallow hipped roof; 1 story sunroom on west end; 2 story wing on east end

MATERIALS clay tile construction, covered with roughcast gray stucco;

MATERIALS clay tile construction, covered with roughcast gray stucco; dark red wood trim

FENESTRATION considerably varied: narrow casements, some beneath square leaded-glass transoms; 6/1 d.h.s; occur individually, in various sizes, or grouped in bands

FEATURES north entrance with sidelights, set within Maheresque pavilion with battered walls; south facade features three-part symmetry, entry pavilion with jettied upper story, door in arched frame, flanked by tall, wide sidelights and panels featuring Greek fret and rosette patterns; symmetrically placed interior chimneys, with green glazed terracotta tiles and three chimney pots each; concrete beltcoursing on north side incorporates lintels of first floor windows; ornamental terracotta plaque toward northeast corner on north side, features harp and floral motif ALTERATIONS

SITE commanding location on a hilltop, with street curving around three sides; includes V-plan multicar garage of bank construction with living quarters behind and below auto storage area

ARCHITECTURAL SIGNIFICANCE This house is one of Davenport's best examples of the Prairie style. Strong horizontal lines are created by the low roof, spreading eaves, rectilinear plan and grouping of windows in long bands. Materials—wood, stucco, terracotta and concrete—are used simply, with decorative elements confined to leaded—glass windows, chimney or nament, and the large panels that flank the south entrance. A Maheresque curved roof adds interest to the distinctive north entrance. The garage, which also contains a studio or apartment, is also an important feature. Both its bank construction and shallow V—shape plan speak to adaptation to the natural topography of the site. It is integrated stylistically with the house through its flat roof, stuccoed walls, and fenestration. This house resembles the group of three (CON'T)

This house was built in 1913 for Karl Vollmer and HISTORICAL DATA his wife, Paula Koehler Vollmer. Vollmer, a second-generation German-American, was a physician. He began his Davenport practice in 1893. A Democrat in poltics, Vollmer served on the local draft board during the First World War.

HISTORICAL SIGNIFICANCE

Davenport City Directories, 1912, 1913, 1914 SOURCES Who's Who in Davenport, 1929. Davenport: Robert Baldwin Corp., 1929

ARCHITECTURAL EVALUATION DESIGN excellent STATURE focus LEVEL OF SIGNIFICANCE local

FABRIC excellent CONTEXT excellent DISTRICT CLASSIFICATION A

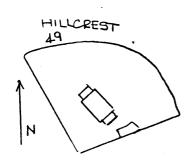
HISTORICAL EVALUATION PRIMARY THEME LEVEL OF SIGNIFICANCE

SECONDARY THEME

NATIONAL REGISTER ELIGIBLE yes

PHOTO ID 1751-2,3,4,5,6

Martha H. Bowers, Architectural Historian Marlys Svendsen, Historian




SITE #82-10-HB-49

2 DATE OF STAFF EVALUATI	A ARCHITECTURAL			
ELIGIBLE FOR NEMP		TECTONAL		TORICAL
NOT ELIGIBLE FOR NEMP	_		n	
NO! ELIGIBLE FOR NAMP	U		U	
NRHP ACTION				
A STATE REVIEW COMM	APP	DISAPP []	TABLED 🗌	DATE
B FEDERAL REVIEW	APP 🗆	DISAPP 🗆	TABLED 🗆	DATE
U H P SOURCES		□ DE 1	OF ELIGIBI	LITY
COUNTY RESOURCES	DR & C			
W SHIELD SURVEY	A DAVENPORT A/H SURVEY			
□ NRHP				
GRANT				
		· · · · · ·		***
SUBJECT TRACES		6 PHO1	0	

ARCHITECTURAL SIGNIFICANCE (con't)

on Wood Lane and the similar house on Nichols Lane in overall massing and in its "double front" configuration, in which the south front is formal and articulated with careful attention to symmetry, while the north entrance front is rather more casual, its openings arranged and shaped more with regard to function than to formal arrangement. Although lacking a porte-cochere (which is featured on the other four houses), this property's prominent featuring of the garage is in keeping with the others.







SURVEY 1982

DAVENPORT

SITE #82-10- HB-229 MAP NUMBER 5
HISTORIC DISTRICT McClellan Heights
NAME C.J. Werner Clasen House
ADDRESS 229 Hillcrest

LEGAL DESCRIPTION McClellan Heights Last Add., Blk. 21, Lot 317

ACREAGE <1 ZONE R3D UTM 15/705470 4600840

OWNER Frank H. Miller & Wife TITLE H

229 Hillcrest Ave.

Davenport IA 52803

DESCRIPTION

ARCHITECTURAL STYLE Mediterranean

FORM

1-1/2 stories, nearly square plan, broad front-gable roof
extended on south side to cover patio; symmetrical three-part front
MATERIALS

"haydite block" with textured stucco; brick chimney; asbestos
shingles; clay tile coping on parapet of entrance porch
FENESTRATION

d.h.s., various sizes; grouped in threes flanking main entrance
FEATURES

entrance porch with wide round arch and slightly battered
corners; wrought-iron decorative elements applied to wall surfaces; parabolic
arches (screened) featured on covered patio at southwest corner
ALTERATIONS
SITE

ARCHITECTURAL SIGNIFICANCE This is a rather fanciful example of Mediterranean-style architecture in Davenport, in which typical features of the style have been used with a "storybook" effect. Flat, wrought-iron ornament enlivens an otherwise typically austere, stuccoed facade, and arches play prominet roles against the simple triangle of the flush-eaved gable roof. The patio, a common feature of the style, is attractively semi-enclosed within wide, parabolic arches. The overall atmosphere is one of casual charm, in contrast to the more formal character of most examples of this genre in McClellan Heights.

HISTORICAL DATA

This house was built for C.J. Werner Clasen,
Assistant Sales Manager for the Bettendorf Company, in 1930. Contractor for
the house was J.A. Walton. The Bettendorf Co., located in the city of the same
name, was a manufacturer of steel gondola cars, underframes, bolsters, trucks,
and other railway specialties.

HISTORICAL SIGNIFICANCE

SOURCES Davenport City Directories, 1930, 1931
Davenport City Building Permits, 12-16-29

ARCHITECTURAL EVALUATION

DESIGN good STATURE incident
LEVEL OF SIGNIFICANCE local

CONTEXT excellent FABRIC excellent DISTRICT CLASSIFICATION A

HISTORICAL EVALUATION PRIMARY THEME LEVEL OF SIGNIFICANCE

SECONDARY THEME

NATIONAL REGISTER ELIGIBLE yes

PHOTO ID 1746-9

Martha H. Bowers, Architectural Historian

NILLCREST 236

Marlys Svendsen, Historian

FOR DIVISION OF HISTORIC PRESERVATION USE ONLY DATE RECEIVED ____ 2 DATE OF STAFF EVALUATION __ A ARCHITECTURAL B HISTORICAL ELIGIBLE FOR NRHP NOT ELIGIBLE FOR NRHP \Box A STATE REVIEW COMM APP DISAPP TABLED DATE B FEDERAL REVIEW APP | DISAPP | TABLED | DATE ___ 4 DHP SOURCES DET OF ELIGIBILITY COUNTY RESOURCES DRBC _ W SHIELD SURVEY DAVENPORT A/H SURVEY ☐ NRHP \Box 5 SUBJECT TRACES 6 PHOTO

SITE #82-10-HB-229

DAVENPORT
SURVEY 1982

SITE #82-10- XO-2505 MAP NUMBER 5
HISTORIC DISTRICT McClellan Heights
NAME John Zimmerman House
ADDRESS 2505 Fulton Ave.

LEGAL DESCRIPTION McClellan Heights 1st Add., Blk. 5, Lot 62 & W 1/2 Lot 63

ACREAGE <1 ZONE R3D UTM 15/705215 4600580

OWNER

Ray Neyemaster 2505 Fulton Ave. Daverport, IA 52803 TITLE H John F. Phoenix 1112 6th St. Bettendorf, Iowa

DESCRIPTION

ARCHITECTURAL STYLE Craftsman

DATE 1912

FORM 2 stories; front-jerkinhead gable main roof, with similar gable to south; short central chimney; jerkinhead dormers; wide, plain vergeboards with large triangular brackets

MATERIALS

gray stucco-covered frame construction; brown wood trim

FENESTRATION

primarily 6/1 d.h.s.

FEATURES

entries subsumed beneath main roof, at each front corner;

porches have timber posts and corner braces

ALTERATIONS

SITE

ARCHITECTURAL SIGNIFICANCE This house presents an interesting variation on common Craftsman themes. A large jerkinhead gable dominates the composition, subsuming a corner porch and entrance beneath its spread, in the compact fashion most commonly seen in the side-gable Craftsman bungalow. The front is nearly symmetrical, with a horizontal band of windows the principal feature. Materials are used without elaboration: gray stucco, timber posts, and simple, triangular brackets.

HISTORICAL DATA

This house was built for John E. and Alma
Zimmerman in 1916. Zimmerman was the plant superintendent for Zimmerman Steel
Co., which was located in Bettendorf and which manufactured cast steel
equipment. The firm was begun in Lone Tree, Iowa, by John's father, William
C.F. Zimmerman, and was moved to Davenport in 1915.

HISTORICAL SIGNIFICANCE

SOURCES Davenport City Directories, 1915, 1916
Who's Who in Davenport 1929. Davenport: Robert M. Baldwin Corp., 1929.

ARCHITECTURAL EVALUATION

DESIGN good STATURE incident

LEVEL OF SIGNIFICANCE local

CONTEXT excellent FABRIC excellent
DISTRICT CLASSIFICATION A

HISTORICAL EVALUATION PRIMARY THEME LEVEL OF SIGNIFICANCE

SECONDARY THEME

NATIONAL REGISTER ELIGIBLE yes

PHOTO ID 1750-28

Martha H. Bowers, Architectural Historian

Marlys Svendsen, Historian

FOR DIVISION OF HISTORIC PRESERVATION USE ONLY



DATE RECEIVED ____ 2 DATE OF STAFF EVALUATION ... A ARCHITECTURAL B HISTORICAL ELIGIBLE FOR NRHP NOT ELIGIBLE FOR NRHP \Box 3 NRHP ACTION A STATE REVIEW COMM APP | DISAPP | TABLED | DATE __ APP [] DISAPP [] TABLED [] DATE __ B FEDERAL REVIEW DET OF ELIGIBILITY 4 DHP SOURCES COUNTY RESOURCES URBC_ WISHIELD SURVEY B DAVENPORT A/H SURVEY O NRHP 0_ C SRANT __ 5 SUBJECT TRACES 6 PHOTO

SITE #82-10-X0-2505