




Oregon Historical Society Collection






Columbia River Highway
Multnomah, Hood River & Wasco Counties
Dignitaries at Shepperd's Dell Bridge during dedication, June 7, 1916 (HMP 27.4)
Oregon Historical Society Collection



Columbia River Highway
Multnomah, Hood River & Wasco Counties


At Bishop's Cap, east of Shepperd's Dell (S.C. Lancaster in dark hat), June 7, 1916 (HMP 27.5) Oregon Historical Society Collection



Multnomah, Hood River & Wasco Counties
Workers paving highway west of West Multnomah Falls Viaduct, ca. 1915 (HMP 31.7)
Oregon Historical Society Collection



Photograph #6
Columbia River Highway
Multnomah, Hood River & Wasco Counties
Multnomah Lodge and Falls, ca.1948 (HMP 32.1)
Sawyer Postcards, Oregon Historical Society Collection







Photograph #8 Columbia River Highway


Multnomah, Hood River & Wasco Counties


Masonry retaining and guard walls at Shellrock Mountain, ca. 1916 (Approx. HMP 56)


Oregon Historical Society Collection
































ROOSTER POCK STATE PAR




Multnomah Falls, one of the highest waterfalls in the United States, tumbles down in two cascades in Oregon's Columbia River Gorge. A visitors' center with a coffee shop is located near the foot of the hiking trail which leads to the top of the falls. Multnomah Falls is one of 11 waterfall spectacles found within an 11-mile stretch of the Gorge between Portland and Bonneville Dam.


Multnomah County. Oregon Department of Transportation Photo 8064




AINSWORTH STATE PARK




JOHN B. YEON STATE PARK



BONNEYILLE DAM - COLUMBIA RIVER




VISTA HOUSE AT CROWN POINT STATE PARK



In a steep, rock-sided glen, Oneonta Gorge is bordered by moss-covered cliffs near Oregon's Columbia River U.S. Highway 30 (scenic route). Waterfalls, fed by snowfields of the high Cascade Mountains, are numerous in the Columbia Gorge area, with as many as 11 within one 11-mile section of this famed highway.

Multnomah County Oregon Department of Transportation Photo 5944



Current-day explorers enjoy the trees, shrubs and flowers first described in the journals of the Lewis and Clark Expedition during a stroll on the Lewis and Clark Nature Trail east of Portland. The quarter-mile trail in Lewis and Clark State Park, with its special plantings, was developed in observance of the 175th anniversary of the Expedition. Lewis and Clark State Park is on the banks of the Sandy River just east of Troutdale off Interstate Highway 84.


Multnomah County Oregon Department of Transportation Photo 8911-30A



Visitors to Lewis and Clark State Park read about the Lewis and Clark Expedition's exploration of the Sandy River which flows alongside the park east of Portland. The famed explorers stopped at the river's mouth, noting the "emense quantities of sand," and hiked more than a mile upstream. A quarter-mile nature trail featuring plants described in the Expedition's. journals is one of the offerings of the park which is just east of Troutdale off Interstate Highway 84.

Multnomah County

Oregon Department of Transportation Photo 8909-3A



Beautiful Latourel Falls drops over a sheer cliff and tumbles 294 feet into Oregon's Columbia River Gorge. It is but one of a series of 11 falls within an 11-mile stretch of the Gorge between Oregon's largest city, Portland, and the Bonneville Dam. The falls is approximately 25 miles west of Portland on Interstate Highway 84.


Multnomah County. Oregon Department of Transportation Photo 8055V



Mt. Hood from Larch Mtn.


5939

Mt. Hood, highest of Oregon's Cascade mountains, stands 11,245 feet and forms a background for many pictures taken from such places as this scene at the summit of Larch Mountain. The Larch Mountain road begins near Crown Point on the scenic route of the Columbia River highway (U.S. 30). A large parking area, hiking trails, picnic facilities, scenic viewpoints, and plenty of cool clear air are among the attractions of this area. Oregon State Highway Department Photo 5939.



Uniquely designed spillway gates cause the waters of the Columbia River to churn constantly at the base of the structure. The dramatic scene is in easy view of sightseers on the beautifully landscaped grounds of the U.S. Army Corps of Engineers' visitor facilities on Bradford Island. Bonneville Dam is 40 miles east of Portland in the scenic Columbia River Gorge.

MULTNOMAH COUNTY Oregon Department of Transportation photo 8435



Wah-KEEna Falls

7865

Oregon's Wah-Keena Falls derived it's name from a Yakima Indian word meaning "most beautiful." The falls is only one of 11 waterfalls seen along an eleven mile portion of the Columbia River Scenic Highway in the Columbia Gorge east of Portland. A small parking area and a U.S. Forest Service

picnic ground are located near the base of the falls.

Multnomah County.

Oregon Department of Transportation Photo 7865



BENSON STATE PACK