### United States Department of the Interior

National Park Service

# National Register of Historic Places Inventory—Nomination Form

See instructions in How to Complete National Register Forms Type all entries—complete applicable sections

# 1. Name

historic	Stark	Union Chur	ch			1.	
and/or common	Stark	Church					
2. Loca	ation						
street & number	Stark	Village	NH 110	<u>)                                    </u>	N <u>/A</u>	_ not for publica	tion
city, town	Stark	N <u>/A</u>	_ vicinity of				
state N	ew Hampshire	code 33	county	Coos	•	code 0	07
3. Clas	sification						
Category district X building(s) structure site object	Ownership public X private both Public Acquisitio <u>N/A</u> in process <u>N/A</u> being consider	ur wo n <b>Acces</b> ye	cupied loccupied ork in progress s <b>ible</b> es: restricted es: unrestricted	Present Use agriculture commercial educational entertainmer government industrial military	nt	museum park private res religious scientific transportat other:	
4. Own	er of Pro	perty					
name	Pew Owners	' Associati	on of Stark I	Jnion Church		۱	
street & number	Stark Vills	age		~:			
city, town	Stark		L vicinity of	st	ate Ne	ew Hampshire	03582
5. Loca	ation of L	egal De	escriptio	<b>n</b>		,,, , _, ,, ,, ,, ,, , _, ,, ,, ,, , _, ,, ,, , _, ,, ,, , _, ,, ,, , _, ,, ,, , _, ,, ,, , _, ,, ,, , _, ,, ,, , _, ,, , _, ,, , _, ,, , _, ,, ,, , _, ,, ,, , _, ,, ,, , _, ,, ,, , _, ,, ,, , _, ,, , _, ,, , ,, , , ,	

courthouse, registry of deeds, etc. Coos County Registry Of Deeds, Coos County Court House

For NPS use only

received	NOV	<b>7</b> 1983
-		

date entered

street & number	148 Main St	reet
city, town	Lancaster	state New Hampshire
6. Repre	esentation in E	xisting Surveys and the second
title	None	has this property been determined eligible? yes $\X$ no
date	N/A	federal state county local
depository for surv	ey records	
city, town		state

# 7. Description

Condition excellent good	deteriorated ruins	Check one unaltered	Check one _X_ original site moved date _	N/A	
good fair	unexposed				

#### Describe the present and original (if known) physical appearance

Built in 1853, the Stark Union Church is a one story clapboarded building resting on split granite slabs. Situated near the Ammonoosuc River, it is oriented so that its long elevation nearly borders Route 110. The main body of the structure measures 36' wide and 46' deep with an apse projecting about nine additional feet. On the gable (south) end, a central double hung window with 12 over 12 lights and louvered shutters is flanked by two doorways. Both windows and doorways feature low pitch pediment-shaped lintels. The side elevations are three bays wide, each bay contains a window identical to that of the front facade. Panelled pilaster cornerboards articulate the corners of the building and reflect the Greek Revival style as do the simple lintels. Above the entrance is a two stage square tower housing a belfry with arched openings and pilaster strips. Inspired by the Gothic Revival, crenellation runs between the pointed pinnacles which mark the corners of both stages. Behind the tower is a partial chimney.

The interior of the church is plastered and displays brass lamps. The forty eight pews were originally painted red and filled the church leaving no room to cross from one aisle to the other. Pew owners entered the building either through the right or left door depending on the location of their pew. The pews have since been rearranged with two moved to the entrance hall, two placed at right angles at the back and four placed similarly in front. Alterations over the years include the addition of the apse to house the choir and a reed organ. A fire in 1902 burned a corner of the church. The damage was repaired. A wooden platform which at one time rested in front of the entrance has been removed.

As constructed in 1853 the Union Church was, and is, nondenominational, housing the Sunday services of numerous faiths which previously met in homes or schools. With a population of about 400 in 1853 no single denomination in Stark could support the construction of a church of its own. Solomon Cole, Andrew Cole and Benjamin Thompson served as members of the building committee. To raise funds for the church, which was erected at the cost of \$1,050. pews were numbered and appraised. The pews and church became property of the buyers, their heirs and assigns. The original list of owners, which survives, bear the names of many old settlers of Stark. The continuity of the pews owership has been maintained since 1853 and is administered today by the Pew Owners' Assocciation, formed in the 1950's to maintain the building for future generations as a part of their heritage. Today, this is the only church in the town of Stark and houses services, graduations, weddings and funerals.

# 8. Significance

Period prehistoric 1400–1499 1500–1599 1600–1699 1700–1799 X 1800–1899 1900–	Areas of Significance_C archeology-prehistoric archeology-historic agriculture X architecture art commerce communications	heck and justify below
Specific dates	1853	Builder/Architect Unknown

#### Statement of Significance (in one paragraph)

The Stark Union Church is a fine example of a rural interpretation of the architectural styles which existed in the 1850's. Reflecting the evolution from the Greek Revival to romantic styles such as the Gothic Revival, the the church was probably a product of a local designer and builder. Embellishment is limited to the church exterior; the simple, utilitarian interior was designed to house the demands and tastes of the various denominations which would use the building. The church has undergone few alterations and remains today an excellent index to the taste and skills of a rural New Hampshire town. (With the adjacent covered bridge the Stark Union Church is one of the most photographed spots in New England.)

۰. ،

· · · ·

# 9. Major Bibliographical References

	Coos County, New Hampshire.		
Stark Bicer	es 562-580 Itennial Committ. <u>History of</u> Inting Co., Inc., 1974. Pag	<u>Stark New Hamp</u> es 151-156	shire. New Hampshire:
• _	raphical Data		
Acreage of nominate Quadrangle name UTM References	d property <u>One acre more or le</u> Percy, New Hampshir	e SS S	Quadrangle scale 1:62500
A 1 9 3 0 8 8 Zone Easting	3 7 5 4 9 4 1 2 5 0 Northing	B Zone East	ing working
C L L L E L L L G L L L		D	
The nomination of the town <u>The nomination</u> List all states and	counties for properties overlapp	s Tax Map E - L noted on the at tire parcel ass ing state or county	tached sketch map. ociated with Stark Union Church boundaries
state NA		county	code
11. Form	Prepared By	county	code
name/title	Mrs. Pearl T. Emery, Trust	ee	5
organization	Pew Owners Association	date	July 13, 1983
street & number	Lost Nation Road	telepho	ne 1-603-636-1539
city or town	Groveton,		New Hampshire 03582
12. State	Historic Preserv	vation Off	icer Certification
The evaluated signifi	cance of this property within the state	is:	

As the designated State Historic Preservation Officer for the National Historic/Preservation Act of 1966 (Public Law 89-

 $\underline{\mathbf{X}}$  local

665), I hereby nominate this property for inclusion in the National Register and certify that it has been evaluated according to the criteria and procedures set forth by the National Park Service.

Commissioner, Dept. of Resources & Economic Development title NH State Historic Preservation Officer date

state

For NPS use only

national

State Historic Preservation Officer signature

I hereby certify that this property is included in the National Register Entered in the Mulorunggen Hational Register Attest: Chief of Registration

OCT 2 8 1983

OMB	No. 1024-0018
Exp.	10-31-84

... . .

For NPS use only

received

date entered

.

.

21

NPS Form 10-900-a (3-82)	
United States Department of the Interior National Park Service	

# National Register of Historic Places Inventory—Nomination Form

Continuation sheet	Item number	Page

July 13, 1983

I hereby certify that the Stark Union Church has not

changed in appearance since the photographs were taken..

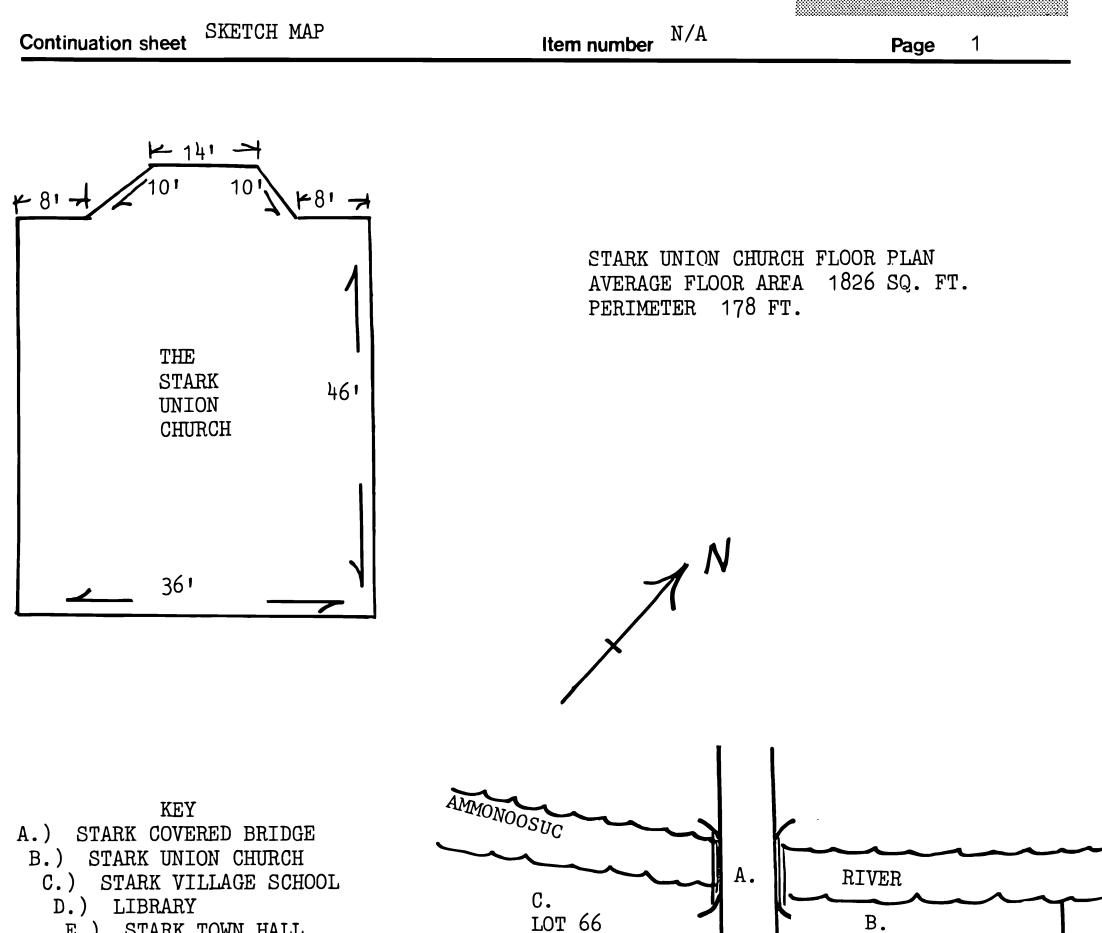
Rearl J. Chierey



.

### **United States Department of the Interior National Park Service**

## **National Register of Historic Places Inventory—Nomination Form**



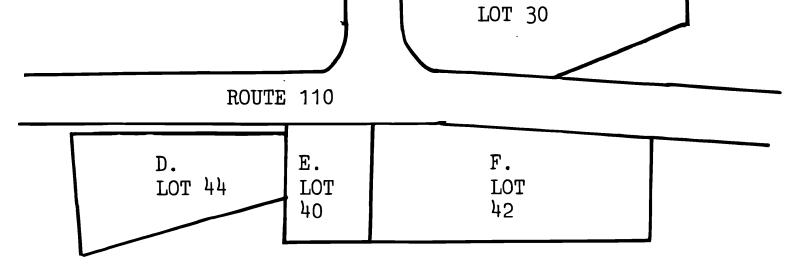
E.) STARK TOWN HALL

For NPS use only

R0200 34(0)

date entered

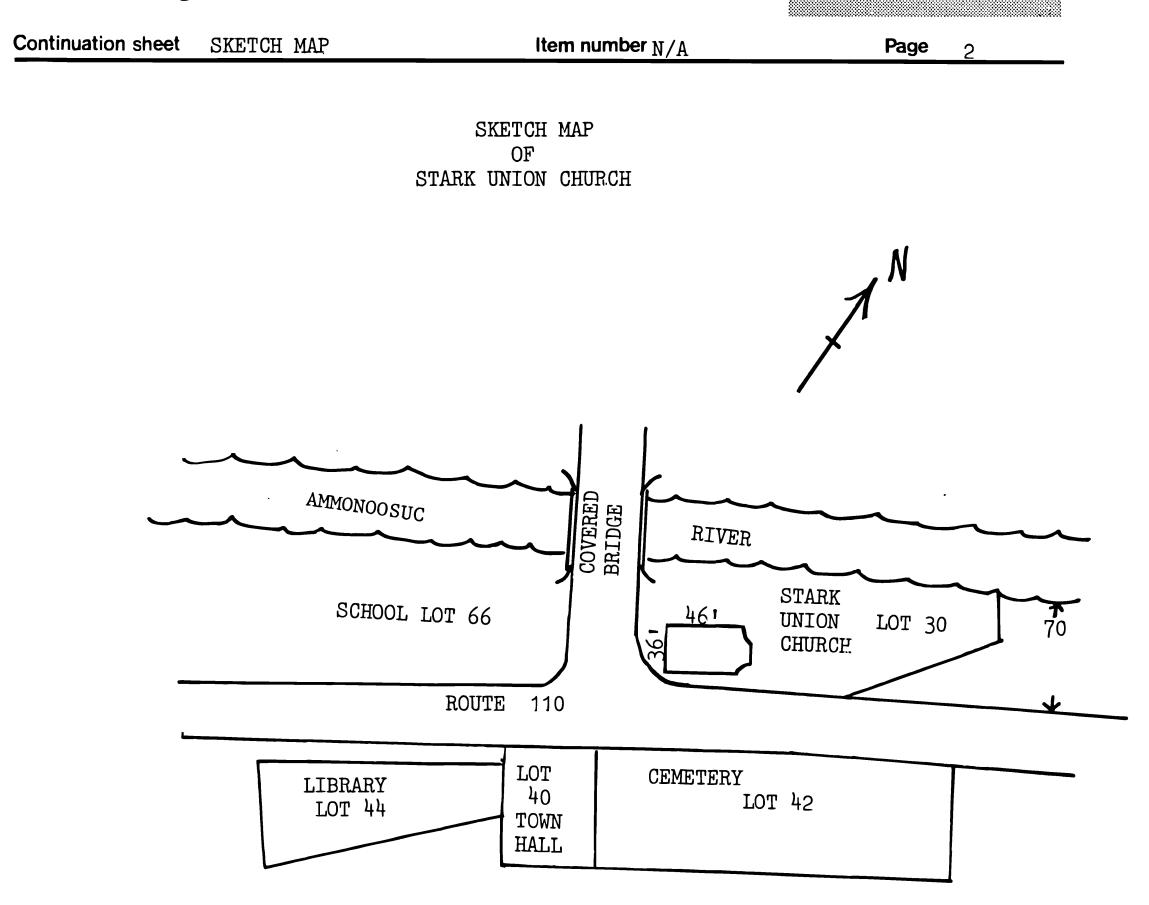




Β.

**United States Department of the Interior** National Park Service

## National Register of Historic Places Inventory—Nomination Form



,

OMB No. 1024-0018 Exp. 10-31-84

For NPS use only

TORO VOI

date entered

#### SCALE: 1 INCH = 100 FEET