

Photo #1 South view of Federal style vernacular dwelling.



Photo 2 West view of Greek Revival house on Elm Street.



Photo 3

South view of streetscape of the north side of the West Main St. commercial block.



Photo # 4 Southeast view of Masonic Building.



Photo #5 Southwest view of Old Breckinridge Savings Bank.



Photo 6

North view of streetscape of the south side of the West Main St. commercial block.



Photo #7 North view of No. 214 West Main St.




Photo #8 North view of No. 220 West Main St.



Photo 9

Southwest view of Breckinridge Bank of Cloverport.



Photo 10

Northwest view of streetscape of the south side of West Main St. residential area.



## Photo 11

Northeast view of streetscape of the south side of West Main St. residential area.



## Photo 12

Northwest view of streetscape of the south side of West Main St. residential area.



Photo 13 Northeast view of Pate House



Photo #14 Northwest view of No. 414 West Main St.



Photo #15 North view of No. 402 West Main St.



Photo 16 Southwest view of streetscape of north side of East Main St.



Photo 17

Southwest view of streetscape north side of East Main St.

of



Photo 18

Southeast view of streetscape of north side of East Main St.



Photo 19

Northwest view of streetscape of south side of East Main St.



Photo #20 East view of Clover Creek Suspension Bridge.



HISTORIC RESOURCES OF CLOVERPORT Breckinridge County, Kentucky William Gus Johnson February, 1983

Photo #21 Southwest view of Raitt House



Photo #22 North view of No. 210 East Main St.




Photo #23 Southwest view of Cloverport Presbyterian Church.



Photo #24 Southeast view of Cloverport Presbyterian Church.




Photo 25 Northwest view of streetscape of south side of Huston St.



Photo 26 Southwest view of streetscape of north side of Huston St.



Photo 27 Southwest view of "River Architecture" dwelling on north side of Huston St.



Photo #28 Detail of first floor porch, south view.



## Photo #29

Northwest view of Greek Revival House on south side of Huston St.



Photo #30 Northwest view of T-plan House on south side of Huston St.



Photo #31 Northeast view of sandstone dwelling at the west end of Huston St.



Photo #32 Southwest view of I-house listed in Guiness Book of Records.



Photo #33 Detail of chimney, west view.



Photo #44 Detail of double window placement with Peacock fanlight found on the ell.



Photo 35 Streetscape of west side of Maple St., northeast view



\_

Photo 36 Streetscape of east side of Maple St,, northwest view



Photo 37 Streetscape of west side of Maple St., southe-st view



Photo 38 Streetscape of west side of Locust St., southeast view



Photo #39 West view of Methodist Personage



Photo # 40 Detail of gingerbread trim.