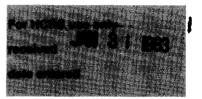
United States Department of the Interior Heritage Conservation and Recreation Service

National Register of Historic Places Inventory—Nomination Form



VA not for publication

code 037

No. 2

congressional district

Creek

See instructions in *How to Complete National Register Forms* Type all entries—complete applicable sections

1. Name

historic Wheeler No. 1 Oil Well

and/or common

state

2. Location

street & number M OK 99

code 40

3. Classification

0klahoma

Category	Ownership	Status	Present Use	
district		<u>_x</u> occupied	agriculture	museum
building(s)	_x_ private	unoccupied	commercial	park
structure	both	work in progress	educational	private residence
_ <u>x_</u> site	Public Acquisition	Accessible	entertainment	religious
object	<u>_N</u> in process	yes: restricted	government	scientific
	NA being considered	_X_ yes: unrestricted	_x_industrial	transportation
		no	military	other: 🖉

county

4. Owner of Property

name Genera	al American Oil	Company (own both surface	and mineral r	ights)
street & number	North of city			
city, town Drur	nright	_x_ vicinity of	state	Oklahoma
5. Locat	tion of Leg	gal Description		
courthouse, registr	ry of deeds, etc.	Office of County Clerk		
street & number	Creek County	Courthouse	·	
city, town	Sapulpa		state	Oklahoma
6. Repre	esentation	n in Existing Sur	veys	

title Cushing Historic Oil Field Survey has this property been determined elegible? ____ yes X no

date 1980

depository for survey records Oklahoma Historical Society - State Historic Preservation Office

city, town Oklahoma City

state Oklahoma

____ federal __x_state ____ county ____ local

7. Description

ļ

Condition		Check one
_x excellent	deteriorated	_x_ unaltered
good	ruins	altered
fair	unexposed	

Check one _____ original site ____ moved date

Describe the present and original (if known) physical appearance

Wheeler No. 1 was originally drilled to a depth of 2,319 to 2,347 feet. The well was sunk on the west slope of the Drumright Dome (syncline). The west slope of the syncline is gentle as compared to the northern, eastern, and southern slopes being about 75 feet to the mile. Original production for Wheeler No. 1 well came from the sand layer which became known as the Wheeler zone because most of the petroleum during the first two years of production in the Cushing field came from that 75' layer.

The original engine for the pumper on Wheeler No. 1 was a two-cylinder gas powered model. The engine drove a pulley which was connected to a shaft in the gear box which in turn rotated a second shaft which forced the pumper arms to move, or simply an indirect drive process. The pumper arms drove the rods into the well. The oil was then brought to the surface by putting a suction, done by the pumping action, on the vacuum formed in the well. The electric engine now used on the well functions in the same manner except that electrical impulse is used to drive the shaft instead of internal combustion.

Wheeler No. 1 presently pumps about four hours a day and produces one barrel in that time period. It produces from three different zones--Wheeler, the original layer, Layton, and Bartlesville. The Layton layer is approximately 1,700 feet below the surface, the Wheeler is about 2,300 feet deep, and the Bartlesville layer is 2,700 feet down.

Today, a secondary recovery method is used at Wheeler No. 1 well. The process is known as "cracking the well" where some substance such as sulpheric acid or sand is used to break down the mineral deposits that have developed which ruin the porosity of the sand through which the oil flows. Wheeler No. 1 has been sand-fractured. The sand is forced under high pressure to "crack" the mineral buildup.

Wheeler No. 1 is currently connected to a separating unit (one-half mile east) by a 2" pipeline. The separating unit separates the oil from the water and then the oil is piped to storage tanks where Kerr-McGee purchases the oil from General American Company which presently owns Wheeler No. 1 well.

Wheeler No. 1 well is located on a winding dirt road approximately 1,060 feet west-southwest of North Smather Street, Drumright, Oklahoma. It is situated in a clearing approximately 100' x 100' surrounded by trees and brush.

8. Significance

	Areas of SignificanceC archeology-prehistoric archeology-historic agriculture architecture art commerce communications		Iandscape architectur Iaw Iiterature Iiterature Iiterature Iiterature Iiterature Iiterature Iiterature Iiterature Iiterature IIII IIIII IIIII IIIIII IIIIII IIIIII IIII	e reiigion science scuipture social/ humanitarian theater transportation other (specify)
Specific dates	1912 - present	Builder/Architect C	harles B. Shaffer	

Statement of Significance (in one paragraph)

Wheeler No. 1 oil well is significant because it was the first well drilled in the Cushing oil field of Oklahoma. Because of the total output of the Cushing field, Oklahoma led the nation in total production of crude oil from 1915 through 1917. In 1915, the Cushing field produced more than two-thirds of the high grade refinable crude oil then being produced in all of North and South America.

In 1911, Charles B. Shaffer, a Chicago Financier, sent Thomas B. Slick, a young associate, to Oklahoma to acquire oil leases in the old Creek Indian Nation. After three unsuccessful drilling attempts, Slick drilled a fourth well on the Frank Wheeler farm, one mile north of present-day Drumright. After much secrecy, Slick and his drilling crew made public their well log which indicated Wheeler No. 1 was producing 400 barrels daily of high grade crude oil, a statistic which classified the well as a "gusher" in oil field vocabulary. Wheeler No. 1 continued to yield crude oil in a natural flow, without undue gas pressure, which had to be channeled to open earth storage pits because there were no pipelines or storage tank facilities.

The discovery of the new well stimulated lease buyers and oil speculators from throughout the United States to rush to the Wheeler farm site and the Cushing oil field was opened.

9. Major Bibliographical References

Lloyd, 1	Heathan W "	cal References	
	Meather M. "Oblata		
	iversity, 1976.	Cushing Field," M.A. thesis, Oklahoma Sta	
<u>iuisa</u> wo	prid, March 24, 28, 29, Med)	April 2 2	te
(continu	led)		
<u>10. Geo</u>	graphical Data		
Acreage of pominet	Jacob Bala		
Quadrancia nominate	ed property Less than one Oilton or	acre	
Quadrangle name UMT References	Ullton, OK.		
•		Quadrangle scale 7	.5"
A 11.16 1 12/11/6/5			
Zone Easting	18 10 3 19 8 16 3 16 10 Northing	B	
c ,		Zone Easting Northing	
E			
$G \mid I \mid I \mid I \mid I$			1
Verbai boundame			
Beginning at	scription and justification		
Bypass and	point approximately 53	0' south of the center of Oklahoma Highway of the center of North Smather Street, Drum 00' to the edge of timber, then proceed as	
<u>Oklahoma</u> , procee	ed east control west of	of the center of News	No
List all states and co	Ounties for approximately 1	00' to the edge of timber Street, Drum	righ
state	or properties overl	of south of the center of Oklahoma Highway of the center of North Smather Street, Drum <u>00' to the edge of timber, then proceed no</u> apping state or county boundaries	rth
N/A	code	County County	
state		code	
11. Form	Prepared By	County	
Organization Cuchi		e Professor of Geography	
organization Cushing	Historic Oil Field Sur	e Professor of Geography	
	historic Oil Field Sur	e Professor of Geography vey date 7/1980	
street & number Okla	Historic Oil Field Sur	vey date 7/1980	
street & number Okla	homa State University	vey date 7/1980 telephone 405-624-6248	
street & number Okla	homa State University	vey date 7/1980 telephone 405-624-6248	
street & number Okla city or town St 12. State H	tillwater	vey date 7/1980 telephone 405-624-6248 state Oklahoma	
street & number Okla city or town St 12. State H	tillwater	vey date 7/1980 telephone 405-624-6248 state Oklahoma	
street & number Ok1a city or town Si 12. State H The evaluated significance	tillwater of this property within the state	vey date 7/1980 telephone 405-624-6248 state Oklahoma	'n
street & number Ok1a city or town Si 12. State H The evaluated significance X nationa	tillwater of this property within the state state state state	vey date 7/1980 telephone 405-624-6248 state Oklahoma Vation Officer Certificatio e is:	
street & number Ok1a city or town Si 12. State H The evaluated significance X nationa As the designated State His 665) bootse	tillwater istoric Presevation Official Sur tillwater istoric Presevation Official Sur state	vey date 7/1980 telephone 405-624-6248 state Oklahoma Vation Officer Certificatio e is: local	
street & number Ok1a city or town Si 12. State H The evaluated significance X nationa As the designated State His 665) bootse	tillwater istoric Presevation Official Sur tillwater istoric Presevation Official Sur state	vey date 7/1980 telephone 405-624-6248 state Oklahoma Vation Officer Certificatio e is: local	
street & number Ok1a city or town Si 12. State H The evaluated significance X nationa As the designated State His 665), I hereby nominate this according to the criteria and	tillwater istoric Oil Field Sur tillwater istoric Presev of this property within the state state storic Preservation Officer for th property for inclusion in the N procedures set forth by the H	vey date 7/1980 telephone 405-624-6248 state Oklahoma Vation Officer Certificatio e is: local	
street & number Ok1a city or town Si 12. State H The evaluated significance X nationa As the designated State His 665) L baselone	tillwater istoric Oil Field Sur tillwater istoric Presev of this property within the state state storic Preservation Officer for th property for inclusion in the N procedures set forth by the H	vey date 7/1980 telephone 405-624-6248 state 0klahoma Vation Officer Certification e is: local ne National Historic Preservation Act of 1966 (Public Law 80 ational Register and certify that it has been evaluated eritage Conservation and Recreation Service.	
street & number Ok1a city or town Si 12. State H The evaluated significance X nationa As the designated State His 665), I hereby nominate this according to the criteria and	tillwater istoric Oil Field Sur tillwater istoric Presev of this property within the state state storic Preservation Officer for th property for inclusion in the N procedures set forth by the H	vey date 7/1980 telephone 405-624-6248 state 0klahoma Vation Officer Certification e is: local ne National Historic Preservation Act of 1966 (Public Law 80 ational Register and certify that it has been evaluated eritage Conservation and Recreation Service.	
street & number 0k1a city or town Si 12. State H The evaluated significance X nationa As the designated State His 665), I hereby nominate this according to the criteria and State Historic Preservation (tillwater istoric Oil Field Sur tillwater istoric Presev of this property within the state state storic Preservation Officer for th property for inclusion in the N procedures set forth by the H	vey date 7/1980 telephone 405-624-6248 state Oklahoma Vation Officer Certificatio e is: local	
street & number 0k1a city or town Si 12. State H The evaluated significance X nationa As the designated State His 665), I hereby nominate this according to the criteria and State Historic Preservation (tillwater istoric Oil Field Sur tillwater istoric Presev of this property within the state state storic Preservation Officer for th property for inclusion in the N procedures set forth by the H	vey date 7/1980 telephone 405-624-6248 state 0klahoma Vation Officer Certification e is: local ne National Historic Preservation Act of 1966 (Public Law 80 ational Register and certify that it has been evaluated eritage Conservation and Recreation Service.	
street & number 0k1a city or town Si 12. State H The evaluated significance X nationa As the designated State His 665), I hereby nominate this according to the criteria and State Historic Preservation (tillwater istoric Oil Field Sur tillwater istoric Presev of this property within the state state storic Preservation Officer for th property for inclusion in the N procedures set forth by the H	vey date 7/1980 telephone 405-624-6248 state Oklahoma vation Officer Certification e is: local ne National Historic Preservation Act of 1966 (Public Law 86 eritage Conservation and Recreation Service. Mathematical Register and certify that it has been evaluated eritage Conservation and Recreation Service. Mathematical Register and certify that it has been evaluated eritage Conservation and Recreation Service.	
street & number 0k1a city or town Si 12. State H The evaluated significance X nationa As the designated State His 665), I hereby nominate this according to the criteria and State Historic Preservation (tillwater istoric Oil Field Sur tillwater istoric Presev of this property within the state state storic Preservation Officer for th property for inclusion in the N procedures set forth by the H	vey date 7/1980 telephone 405-624-6248 state Oklahoma vation Officer Certification e is: local ne National Historic Preservation Act of 1966 (Public Law 86 eritage Conservation and Recreation Service. Mathematical Register and certify that it has been evaluated eritage Conservation and Recreation Service. Mathematical Register and certify that it has been evaluated eritage Conservation and Recreation Service.	
street & number 0k1a city or town Si 12. State H The evaluated significance X nationa As the designated State His 665), I hereby nominate this according to the criteria and State Historic Preservation (tillwater istoric Oil Field Sur tillwater istoric Presev of this property within the state state storic Preservation Officer for th property for inclusion in the N procedures set forth by the H	vey date 7/1980 telephone 405-624-6248 state Oklahoma vation Officer Certification e is: local ne National Historic Preservation Act of 1966 (Public Law 86 eritage Conservation and Recreation Service. Mathematical Register and certify that it has been evaluated eritage Conservation and Recreation Service. Mathematical Register and certify that it has been evaluated eritage Conservation and Recreation Service.	
street & number 0k1a city or town Si 12. State H The evaluated significance X nationa As the designated State His 665), I hereby nominate this according to the criteria and State Historic Preservation (tillwater istoric Oil Field Sur tillwater istoric Presev of this property within the state state storic Preservation Officer for th property for inclusion in the N procedures set forth by the H	vey date 7/1980 telephone 405-624-6248 state Oklahoma vation Officer Certification e is: local ne National Historic Preservation Act of 1966 (Public Law 86 eritage Conservation and Recreation Service. Mathematical Register and certify that it has been evaluated eritage Conservation and Recreation Service. Mathematical Register and certify that it has been evaluated eritage Conservation and Recreation Service.	
street & number 0k1a city or town Si 12. State H The evaluated significance X nationa As the designated State His 665), I hereby nominate this according to the criteria and State Historic Preservation (tillwater istoric Oil Field Sur tillwater istoric Presev of this property within the state state storic Preservation Officer for th property for inclusion in the N procedures set forth by the H	vey date 7/1980 telephone 405-624-6248 state Oklahoma vation Officer Certification e is: local ne National Historic Preservation Act of 1966 (Public Law 86 eritage Conservation and Recreation Service. Mathematical Register and certify that it has been evaluated eritage Conservation and Recreation Service. Mathematical Register and certify that it has been evaluated eritage Conservation and Recreation Service.	
street & number 0k1a city or town Si 12. State H The evaluated significance X nationa As the designated State His 665), I hereby nominate this according to the criteria and State Historic Preservation (tillwater istoric Oil Field Sur tillwater istoric Presev of this property within the state state storic Preservation Officer for th property for inclusion in the N procedures set forth by the H	vey date 7/1980 telephone 405-624-6248 state Oklahoma vation Officer Certification e is: local ne National Historic Preservation Act of 1966 (Public Law 86 eritage Conservation and Recreation Service. Mathematical Register and certify that it has been evaluated eritage Conservation and Recreation Service. Mathematical Register and certify that it has been evaluated eritage Conservation and Recreation Service.	
street & number 0k1a city or town Si 12. State H The evaluated significance X nationa As the designated State His 665), I hereby nominate this according to the criteria and State Historic Preservation (tillwater istoric Oil Field Sur tillwater istoric Presev of this property within the state state storic Preservation Officer for th property for inclusion in the N procedures set forth by the H	vey date 7/1980 telephone 405-624-6248 state Oklahoma vation Officer Certification e is: local ne National Historic Preservation Act of 1966 (Public Law 86 eritage Conservation and Recreation Service. Mathematical Register and certify that it has been evaluated eritage Conservation and Recreation Service. Mathematical Register and certify that it has been evaluated eritage Conservation and Recreation Service.	

UNITED STATES DEPARTMENT OF THE INTERIOR NATIONAL PARK SERVICE

NATIONAL REGISTER OF HISTORIC PLACES INVENTORY -- NOMINATION FORM



CONTINUATION SHEET Major Biblio- ITEM NUMBER 9 PAGE 2 graphical References

Interview with Tom Spradlin, Oilton, Oklahoma, Jan., 1980.

Forbes, Charles, G., "The Origin and Early Development of the Oil Industry in Oklahoma, Ph.D. Dissertation, University of Oklahoma, 1939. NPS Form 10-900-a (7-81)


United States Department of the Interior National Park Service

National Register of Historic Places Inventory—Nomination Form

Continuation sheet Wheeler No. 1 Well Item number 10

Additional map documentation source is:

Phillips Petroleum Company Map Bartlesville, Oklahoma Map Date is October 8, 1931 Oilton District of Cushing Oil Field




•

918

UNITED STATES DEPARTMENT OF THE INTERIOR NATIONAL PARK SERVICE

NATIONAL REGISTER OF HISTORIC PLACES INVENTORY -- NOMINATION FORM



CONTINUATION SHEET

ITEM NUMBER 10 PAGE 2

Verbal Description continued:

approximately 100' to the northwest corner of the nominated property. Turn west and proceed approximately 100', then south approximately 100' to point of origin.