United States Department of the Interior National Park Service


National Register of Historic Places Inventory—Nomination Form

nuation sheet	Item number	Page
	Multiple Resource Area Thematic Group	
Name Beauregard T	LCu own Historic District (Bou	N-HAy Warelouise Indary Increase)
State Louisiana		
Nomination/Type of Review		Date/Signature
1. Boundary Increase	Entered TL the ARE National Register	seper Allous Byen 4/14
	Maticall Register At	:test
2.	Ke	eeper
	At	:test
3.	Ke	eeper
	At	ttest
4.	Ke	eeper
	At	ttest
5.	Ke	eeper
•	At	ttest
6.	Ke	eeper
	At	:test
7.	Ke	eeper
	At	ttest
8.	Ke	eeper
	At	:test
9.	Ke	eeper
	At	:test
10.	Ke	eeper
	At	

CMB NO. 1024-0013

<u>EXP. 12/31/84</u>

National Register of Historic Places Inventory—Nomination Form



OMB No. 1024-0018

Exp. 10-31-84

Continuation sheet Item r

Item number N/A

Page N/A

ADDENDUM TO BEAUREGARD TOWN HISTORIC DISTRICT -- LEVY HAY WAREHOUSE

Description

The Levy Hay Warehouse (c.1920) is a two story common bond brick building with an adjacent garage. It is located behind the Mississippi River levee in an old Baton Rouge warehouse area known as Catfish Town. The building has been altered very little.

The front of the Levy Hay Warehouse features large wooden brackets which at one time supported a canope over the loading dock. All the fenestration openings are surmounted by concrete lintels. The flat roof features a slight molded brick cornice strip. There is no parapet.

The interior features heavy posts and beams with exposed joists. The original elevator survives complete with the original machinery.

The only other noteworthy change the building has undergone since construction is the replacement of some of the plate glass windows.

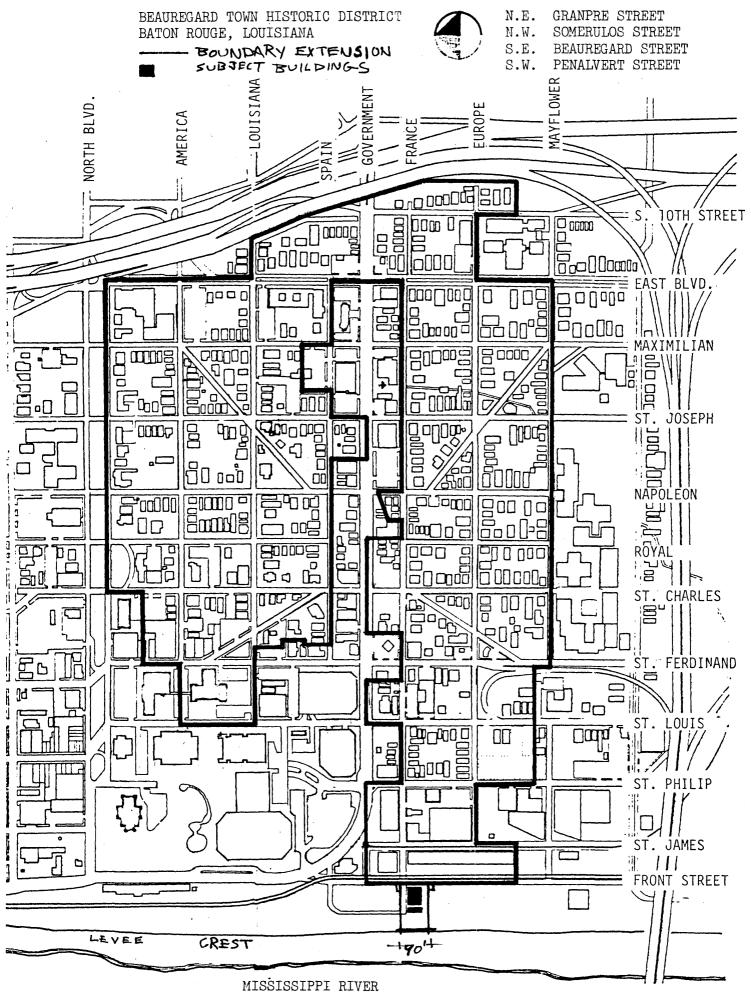
Significance

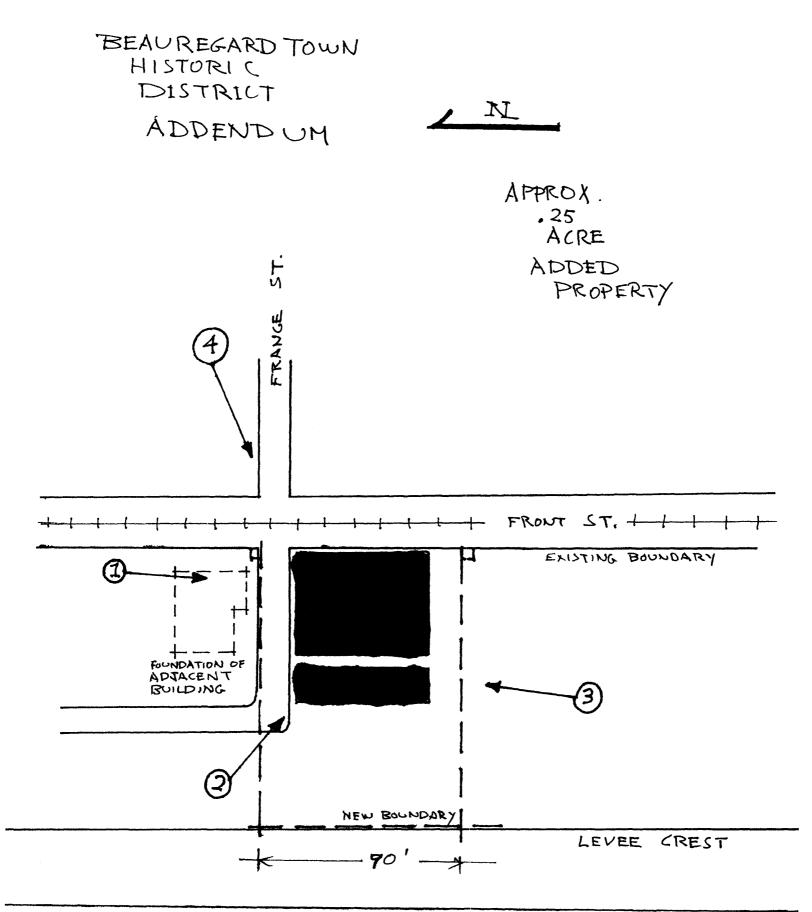
The Catfish Town warehouse area is an integral part of the Beauregard Town Historic District. The lumber, cotton, and other agricultural products which were shipped via the warehouses generated much of the prosperity which caused the rebuilding of the major (residential) portion of the district.

Catfish Town is listed on the National Register as part of the Beauregard Town Historic District. However, when the district boundaries were finalized, the Levy Hay Warehouse was excluded because it was not thought to be fifty years old. Subsequent research revealed that a two story brick warehouse building of similar size and configuration to the Levy Hay Warehouse appears on the 1923 Sanborn insurance map. The architectural evidence suggests that the present building is the same one which appears on this map. Therefore, it stands as one of Catfish Town's historic warehouses and should be viewed as a contributing element to the Beauregard Town Historic District. The side garage does not appear on the 1923 Sanborn map but does appear on the 1946 map. Architectural evidence suggests that it was built soon after 1923 and hence is considered a contributing element.

Bibliography

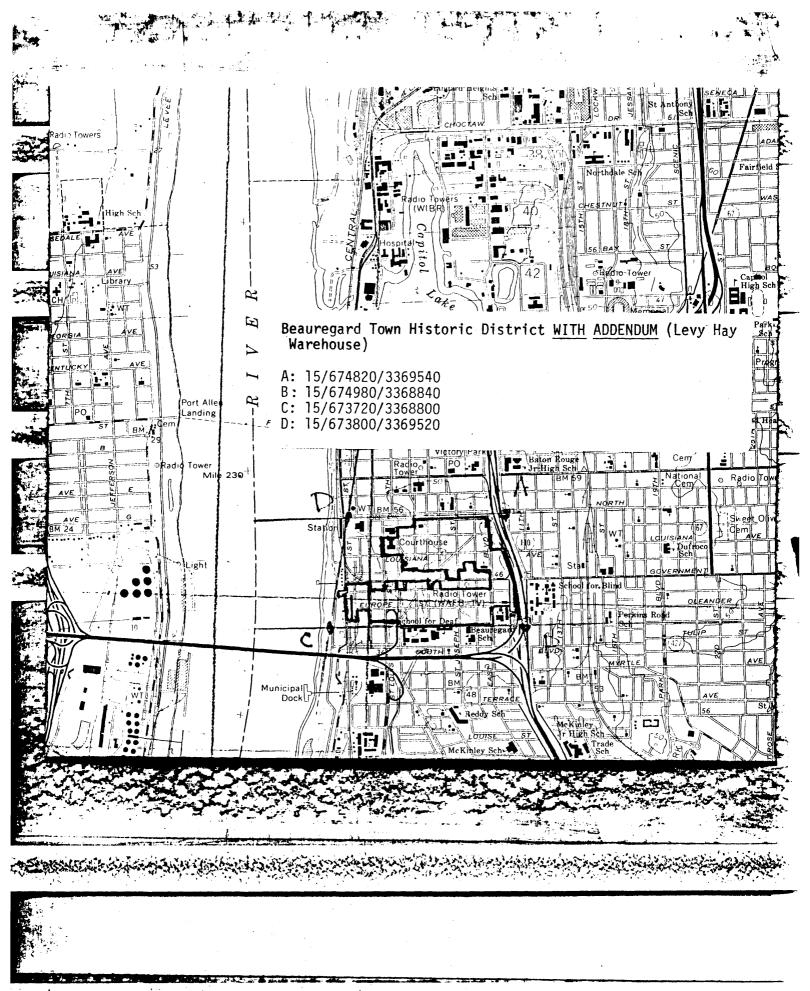
Sanborn Insurance Maps, Baton Rouge, 1916, 1923, 1946.





MISSISSIPPI RIVER

ſ



n sector and the sector is a sector with the sector and the sector sector sectors and the sector of the sector and the sector sector sector sectors and the sector sector sectors and the sector sectors and the sector sector sectors and the sector sector sectors and the sector sector sectors and the sector sectors and the sector sectors and the sector sector sectors and the sector sectors and the sector sectors and the sector sectors and the sector sector sectors and the sector sector sectors and the sector sectors and