RECEIVED 41

United States Department of the Interior National Park Service

JUL 2 1 1995

National Register of Historic Places Registration Form JUN | 4 1995

This form is for use in nominating or requesting determinations for individual properties and districts. See instructions in How to Complete the National Register of Historic Places Registration Form (National Register Bulletin 16A). Complete exactly appropriate box or by entering the information requested. If an item does not apply to the property being documented enter "NA" for "not applicable." For functions, architectural classification, materials, and areas of significance, enter only categories and subcategories from the instructions. Place additional entries and narrative items on continuation sheets (NPS Form 10-900a). Use a typewriter, word processor, or computer, to complete all items.

1. Name of Pro	operty		BECEIVED 2280
historic name	Terhune House		
other names/site	e number		1 0 1005
2. Location			WAT. REGISTER OF HISTORIC PLACES NATIONAL PARK SERVICE
street & number	470 Paramus Ro	oad	NA not for publication
city or town	Paramus,		□ vicinity
		de NJ county Bergen	code003 zip code1639
3. State/Federa	ıl Agency Certification	n	
Signature of a Assista State of Fede	statewide Docally. (Continuation of certifying official/Title ant Commissioner oral agency and bureau	Al Register criteria. I recommend that thin See continuation sheet for additional whether for SHPD Gayatta Date for Natural & Historic I does not meet the National Register continuation.	comments.)
Signature of c	certifying official/Title	Date	
State or Fede	ral agency and bureau		
National Park	Service Certification	1	
hereby certify that entered in the	the property is: ne National Register. continuation sheet. eligible for the	Signature of the h	Keeper Date of Action 28/96
☐ See	continuation sheet.		
LJ determined r National R	not eligible for the Register.		
removed from	m the National		
Register.	in:)		

National Register of Historic Places Continuation Sheet

Section number	Page	_ Terhune	House,	Paramus,	NJ	(Bergen County)
As the designated authority request for determination Historic Places and meets t meets does not mee nationally statewide	n of eligibility meets the do he procedural and professi t the National Register crit	ocumentation standards fi ional requirements set fo teria. I recommend that the	or registerin rth in 36 Cf his property	ng properties in FR Part 60. In i be considered	the N my opi	ational Register of nion, the property
Signature of certifying official		1/2/% Date	· 			
Assistant Commiss State of Federal agency and		1 & Historic Re	sources	s/DSHPO		

Terhune	House	
Name of Proper	rty	

Bergen, New Jersey County and State

5. Classification				
Ownership of Property (Check as many boxes as apply)	Category of Property (Check only one box)		sources within Prope	
🖄 private	🖾 building(s)	Contributing	Noncontributing	
public-local	☐ district	1	0	buildings
☐ public-State☐ public-Federal	☐ site ☐ structure			•
public Foundation	□ object			
		-		
		1	0	•
Name of related multiple pr (Enter "N/A" if property is not part of	roperty listing of a multiple property listing.)	Number of co	ntributing resources Register	previously listed
Early Stone Houses of	Bergen County		0	
6. Function or Use				
Historic Functions (Enter categories from instructions)		Current Function (Enter categories from		
DOMESTIC/single fam	nily	DOMESTIC/si	ingle family	
			······································	*
			· · · · · · · · · · · · · · · · · · ·	<u>.</u>
		<u>* </u>		
7. Description				
Architectural Classification (Enter categories from instructions)		Materials (Enter categories from	instructions)	
COLONIAL/Dutch Coloni	lal	foundationrubb		
		red-brow	m sandstone (bro	wnstone)
		walls		
		roof composit	ion shingles	
•		1001		*****
		otner		

Narrative Description (Describe the historic and current condition of the property on one or more continuation sheets.)

Please refer to continuation sheet

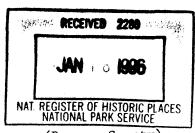
8. Statement of Significance	
Applicable National Register Criteria (Mark "x" in one or more boxes for the criteria qualifying the property	Areas of Significance (Enter categories from instructions)
for National Register listing.)	Architecture
□ A Property is associated with events that have made a significant contribution to the broad patterns of our history.	Exploration/Settlement
☐ B Property is associated with the lives of persons significant in our past.	
C Property embodies the distinctive characteristics of a type, period, or method of construction or represents the work of a master, or possesses high artistic values, or represents a significant and distinguishable entity whose components lack individual distinction.	Period of Significance 18th - early 19th C.
☐ D Property has yielded, or is likely to yield, information important in prehistory or history.	
Criteria Considerations N/A (Mark "x" in all the boxes that apply.)	Significant Dates N/A
Property is:	
☐ A owned by a religious institution or used for religious purposes.	Cignificant Dayson
☐ B removed from its original location.	Significant Person (Complete if Criterion B is marked above) N/A
☐ C a birthplace or grave.	
□ D a cemetery.	Cultural Affiliation N/A
☐ E a reconstructed building, object, or structure.	
☐ F a commemorative property.	
☐ G less than 50 years of age or achieved significance within the past 50 years.	Architect/Builder Unknown
Narrative Statement of Significance (Explain the significance of the property on one or more continuation sheet	is.)
9. Major Bibliographical References	
Bibilography (Cite the books, articles, and other sources used in preparing this form on	one or more continuation sheets.)
Previous documentation on file (NPS):	Primary location of additional data:
 □ preliminary determination of individual listing (36 CFR 67) has been requested □ previously listed in the National Register □ previously determined eligible by the National Register □ designated a National Historic Landmark □ recorded by Historic American Buildings Survey 	 ☑ State Historic Preservation Office ☐ Other State agency ☐ Federal agency ☑ Local government ☐ University ☐ Other Name of repository: Borgon County Office of Cultural & Historical
recorded by Historic American Engineering Record #	Bergen County Office of Cultural & Historica Affairs

Name of Property	County and State
10. Geographical Data	
Acreage of PropertyLess than 1 acre	
UTM References (Place additional UTM references on a continuation sheet.) Hacken	sack, NJ Quad
1 18 576 280 45 34 220 Northing	Zone Easting Northing 4
Verbal Boundary Description Block 4005, Lot 14-P (Describe the boundaries of the property on a continuation sheet.)	aramus Tax Map
Boundary Justification (Explain why the boundaries were selected on a continuation sheet.)	
11. Form Prepared By	
name/titleAlbin H. Rothe, RA, NCARB, PP	
organizationThe Rothe Partnership, P.C.	date date
street & number 65 No. Franklin Tpke.	telephone (201) 327-1580
city or townRamsey	stateNJ zip code07446
Additional Documentation	
Submit the following items with the completed form:	· ·
Continuation Sheets	
Maps	•
A USGS map (7.5 or 15 minute series) indicating the	property's location.
A Sketch map for historic districts and properties ha	ving large acreage or numerous resources.
Photographs	
Representative black and white photographs of the	property.
Additional items (Check with the SHPO or FPO for any additional items)	
Property Owner (Complete this item at the request of SHPO or FPO.)	
name Mr. and Mrs. Robert Oppenheimer	
street & number 470 Paramus Road	telephone <u>(201)444-3692</u>
city or townParamus	stateNJ zip code

Paperwork Reduction Act Statement: This information is being collected for applications to the National Register of Historic Places to nominate properties for listing or determine eligibility for listing, to list properties, and to amend existing listings. Response to this request is required to obtain a benefit in accordance with the National Historic Preservation Act, as amended (16 U.S.C. 470 et seq.).

Estimated Burden Statement: Public reporting burden for this form is estimated to average 18.1 hours per response including time for reviewing instructions, gathering and maintaining data, and completing and reviewing the form. Direct comments regarding this burden estimate or any aspect of this form to the Chief, Administrative Services Division, National Park Service, P.O. Box 37127, Washington, DC 20013-7127; and the Office of Management and Budget, Paperwork Reductions Projects (1024-0018), Washington, DC 20503.

National Register of Historic Places Continuation Sheet



Section number	7	Page1	Terhune House,	Paramus, NJ	(Bergen County)

DESCRIPTION:

The Terhune House is one of the early stone houses included in the survey entitled "Early Stone Houses of Bergen County", conducted in 1978-1979, and which was nominated to the National Register along with 219 other early stone houses, of which 204 were listed as a multiple resource/thematic group. Due to the then owner's objection, together with questions raised by the NR personnel, the Terhune House was listed in the New Jersey Register of Historic Places, but not in the National Register of Historic Places.

The general description, development and evolution of the early stone house building type is included in the original survey, to which reference is made. The Terhune House is a Form/Plan Type H", of the typical form/plan types represented in this survey group.

The description of the Terhune House is contained on the "Individual Structure Survey Form" as part of the original survey. A copy of that form is attached. To answer the questions that were raised, the house was resurveyed in December of 1993. The following is a description as of that date:

The recent survey of the Terhune House was conducted so as to consider, in more detail, the criteria required to be met for listing in the National Register, from the original nonination application. It states,

"for a building to be eligible it must retain, to a considerable degree, its pre-1840 appearance including two of the following:

- a) exposed stone exterior walls
- b) roof shape
- c) plan type
- d) fenestration pattern

-or-

the building must retain one of the items above (a,b,c or d) and have architectural or historical importance associated with its post-1840 appearance.

The following was found, as relative to each of the above criteria:

a) EXPOSED EXTERIOR STONE WALLS:

The original stone walls are intact, although the east wall is now an interior wall, covered both sides with plaster or wallboard. Most likely, the opening into the dining room was originally a window, with the masonry opening lowered to the floor to create a passage way. The china closet probably fills a masonry opening for an original window.

National Register of Historic Place's **Continuation Sheet**

JUN 1 4 1995

RECEIVED 413

Section number _____7 Page ____2

Terhune HOUSEAGENCEMESSONECES DIVISION (Bergen County)ATIONAL PARK SERVICE

DESCRIPTION (continued):

The opening to the kitchen appears to be early, from the type of wood paneling surrounding the opening. (See photo #6) The kitchen wing itself is of interest since it contains what appears to be an early fireplace, with an arched opening, now closed, for a bake oven at the rear wall of the fireplace. A fireplace with a bake oven of this type could pre-date the stone house, and could have been part of an earlier house, and possibly reconstructed and expanded as part of the Victorian changes.

The original survey form floor plan sketch shows a wall removed in the kitchen, suggesting that a smaller kitchen structure was enlarged with an addition to the east. We could find no physical evidence of this.

Confirming your impression stated in your letter, the stone walls are substantially intact, meeting criteria a) of the National Register nomination.

b) ROOF SHAPE:

The original roof shape, most likely a gambrel form, similar to the drawing enclosed which shows the typical roof for a Type H Form/Plan, taken from the original survey, was removed and replaced with a "Victorian" mansard roof, typical for the late 19th century.

Therefore, the roof is not original, and criteria b) is not met.

c) PLAN TYPE:

Although some changes have been made as part of the Victorian changes, the original "H" plan is still physically discernible.

The original stairway was replaced and relocated to its present location, apparently as part of the Victorian changes, as occurred with many of the stone houses. However, the original stair well opening and framing is still visible in the first floor from the basement.

A dropped beam was installed to provide support for the second floor, replacing the original east-west dividing wall. The westerly support of this beam is a column located to the interior of the center bay window opening. (See photo # 12)

The original east-west dividing wall, although removed as noted above, can be located from the floor framing, seen from the cellar.

National Register of Historic Places Continuation Sheet

Section number	7	Page	3	Terhune	House,	Paramus,	NJ	(Bergen County)	

DESCRIPTION (continued):

Most of the original north-south dividing wall is still intact, although a portion towards the south end was apparently removed. When the Victorian stairway was installed, the orientation of the hallway was reversed. It appears that the southerly entry door was the front, since the stone on the south wall in more finely dressed than that on the north wall. This is also consistent with the preference for orientation of the fronts of the stone houses to the south.

An original fireplace in the living room was removed, but the arched shape stone foundation for same is visable in the cellar. (See photo #9) This is the only evidence of an original fireplace in the house, except for the kitchen fireplace. A Victorian style fireplace was installed on the north wall of the living room, and a modern fireplace was installed on the south wall. At least three different era fireplaces are located in this house, representing somewhat of an evolutionary pattern.

It is our opinion that the Plan Type, although altered, is still clearly visable in the structure and, therefore, is retained to a "considerable degree", to use the language of the nomination.

d) FENESTRATION PATTERN:

The exterior door openings in the stone walls are original, with the probable reversing of front to back, as noted earlier.

The original windows in the center bays of the north and south stone walls have been removed, to allow for the installation of fireplaces in both locations. The stone patch on the south wall is somewhat more visable (See photo #5), since the stone in the patch is slightly different; however, both patches are similar.

The original double hung (similar to all windows in the stone walls) window in the center bay of the west wall has been changed to a pair of casement windows, retaining the original width of the opening, but with a greater height created by lowering the masonry opening to about the floor level. (See photo #2 and #12)

Changes to the masonry openings in the east wall, as noted, are not clearly visable, and may have been irregular, due to the probability that the stone house was built adjacent to an earlier house or wing, based upon the early fireplace in the kitchen.

It should also be noted that all of the window frames appear to be early, probably original: however, the sash are Victorian replacements.

National Register of Historic Places Continuation Sheet

Section number	7	Page	4	Terhune	House,	Paramus,	NJ	(Bergen	County)
Section number		raye.							

DESCRIPTION (continued):

Although the fenestration pattern has been changed, most of the original openings are intact, and the two that were removed are still identifiable from the stone patches.

Therefore, it is our opinion that the fenestration pattern is retained, not to original appearance, but to a considerable degree.

In response to the questions from the National Register Office, we could find no evidence of the ceilings having been raised. From the height of the ceilings, and the close distance from the top of the window openings, there would be insufficient space to have had a lower ceiling. The window and door openings do not appear to have been raised, since no change in the stone pattern, particularly the lintels above the openings, can be seen.

National Register of Historic Places Continuation Sheet

Section number	8	Page	1	Terhune	House,	Paramus,	NJ	(Bergen	County)	

SIGNIFICANCE:

Although having been altered through the years, the Terhune House meets the criteria for inclusion in the "Early Stone Houses of Bergen County", as noted under the DESCRIPTION section of this form.

The Terhune House retains a sufficient amount of its original fabric and is still recognizible as one of the early stone houses, more particularly as a Form/Plan Type "H", one of the typical types of this group.

The significance of the "Early Stone Houses of Bergen County" is noted in the original survey and NR Nomination, to which reference is made.

The Terhune House is significant for its architecture, for its association with the exploration and settlement of the Bergen County area, and for its remaining historic fabric. As such, the Terhune House contributes to, and should be considered as an important member of the group of early American houses which comprise the "The Early Stone Houses of Bergen County"

National Register of Historic Places Continuation Sheet

Section number	Page	Terhune House,	Paramus,	NJ	(Bergen County)
----------------	------	----------------	----------	----	-----------------

PHOTOGRAPHS:

- #1. Exterior from northwest
- #2. Exterior from west
- #3. Exterior from southwest
- #4. Exterior from southeast
- #5. Southerly stone wall-Detail of patch in stonework where window removed
- #6. Doorway from hallway to kitchen
- #7. Kitchen fireplace, Note patched opening for bakeoven in rear wall.
- #8. Same as #7.
- #9. Foundation for original fireplace, from cellar
- #10. Stairway
- #11. Victorian fireplace in living room
- #12. Interior of living room showing fenestration, dropped beam, etc.
- #13. Typical window from interior
- #14. Interior of enclosed porch
- #15. Interior of dining room

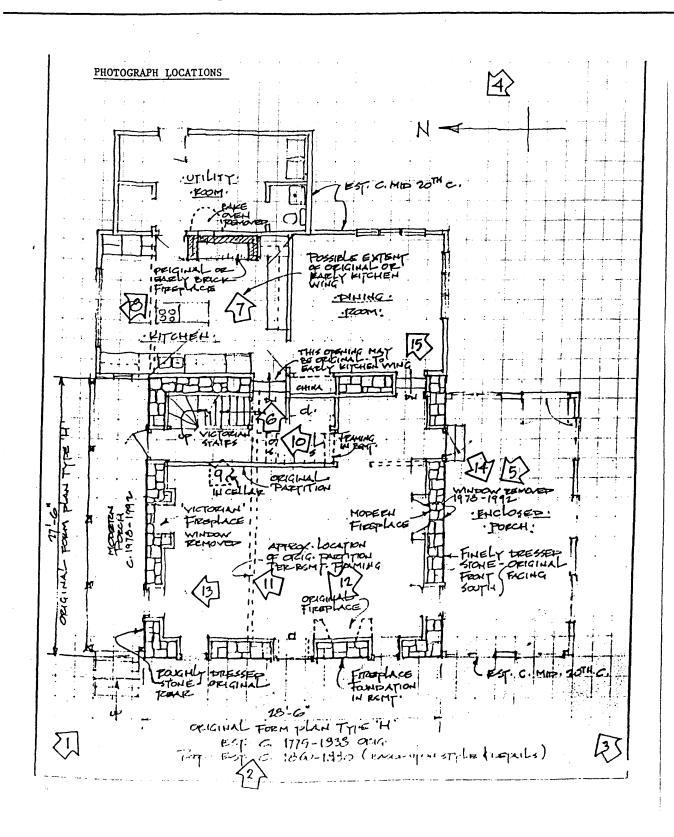
All photos taken December, 1993 by Albin H. Rothe

National Register of Historic Places Continuation Sheet

(Bergen County) Page _ Terhune House, Paramus, NJ Section number _____ UTILITY EST. C. MID 20TH C POSSIBLE EXTENT OF OFIGHAL OF HARLY EITCHEN WING PRIGINAL OR FREDLACE DHING TOOM! KITCHEH CHINA TOTAGINALI STAIRS original PARTITION 1978-1992 YICTORIAN' ENCLOSED MODERN FREDLACE FIREPLACE · PORCH · WINDOW Appeax. Location of orcig. Faightion Perbomt. Framing FINELY TRESSED STONE - ORIGINAL FRONT (FACING OCCINA OPIGINA - EST, C. MID. 2014.C. POXIHLY DRESSED FIREFLACE FOUNDATION TOMAR IN REMT 18-6" ORIGINAL FORM PLAN TYPE 'H EST. C. 1775-1338 ORIGI Rap - EST C. 1860-1880 (BASET UPON STYLE FREPAILS)

National Register of Historic Places Continuation Sheet

Section i	number	Page	
-----------	--------	------	--



National Register of Historic Places Continuation Sheet

Section number	Page	Terhune House,	Paramus,	NJ	(Bergen County)
					- Carrier and Carr

EXTRACTS FROM ORIGINAL "EARLY STONE HOUSES OF BERGEN COUNTY" SURVEY AND MULTIPLE RESOURCE NR NOMINATION:

Individual Structure Survey Form: Terhune Houes 470 Paramus Road Paramus, NJ (Block 4005, Lot 15) 3 pages

Survey Building Type H typical plan: Axonometric Projection - Figure 47 Floor Plan - Figure 48 Conjectural Chronological Evolution - Figure 57 Form/Plan Type "H" - typical plan - Page 107

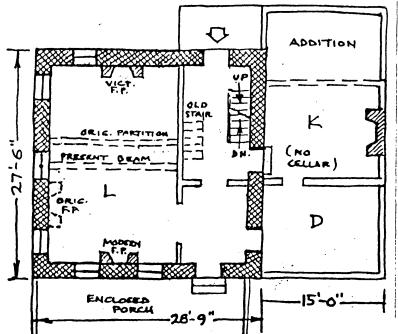
121	INDIVIDUAL STRUCTURE SURVEY FORM	111	JUSE SURVET				
GENERAL	COMMON NAME: LOCATION: 470 Paramus Road (Block 4005, Lot 15) MUNICIPALITY: Paramus OWNERSHIP: Public Private OWNER/ADDRESS: R.E. Norring (same)	REFERENCE	MAP REFERENCES: Erskine (1778-80) Hopkins-Corey (1861) C.Z. Terhune Walker's Atlas (1876) Mrs.Jno.A. Bromley (1912)L.E.Matthews /Bidwell Other RECOGNITION: National Register BCHS Marker HABS Bailey Other				
JENT	HOUSE ORIENTATION: S 30° W IMPORTANT RELATED STRUCTURES:	USE	ORIGINAL: Residence PRESENT: Residence				
ENVIRONMENT	SURROUNDING ENVIRONMENT: Residential Commercial Agricultural Open Space Other COMMENTS:	THREATS	THREATS TO STRUCTURE: Roads Development Zoning Deterioration Other No Threat COMMENTS:				
CONDITION	CONDITION: Excellent Good This house has an enclosed porch, frame addition and late mansard roof, which some—STATUS: what disguises its early appearance. Victorianization has changed the fireplace Inoccupied Ino						
РНОТО			USGS QUAD: Hackensack Midland Sch Orchard Hills Guil Course				

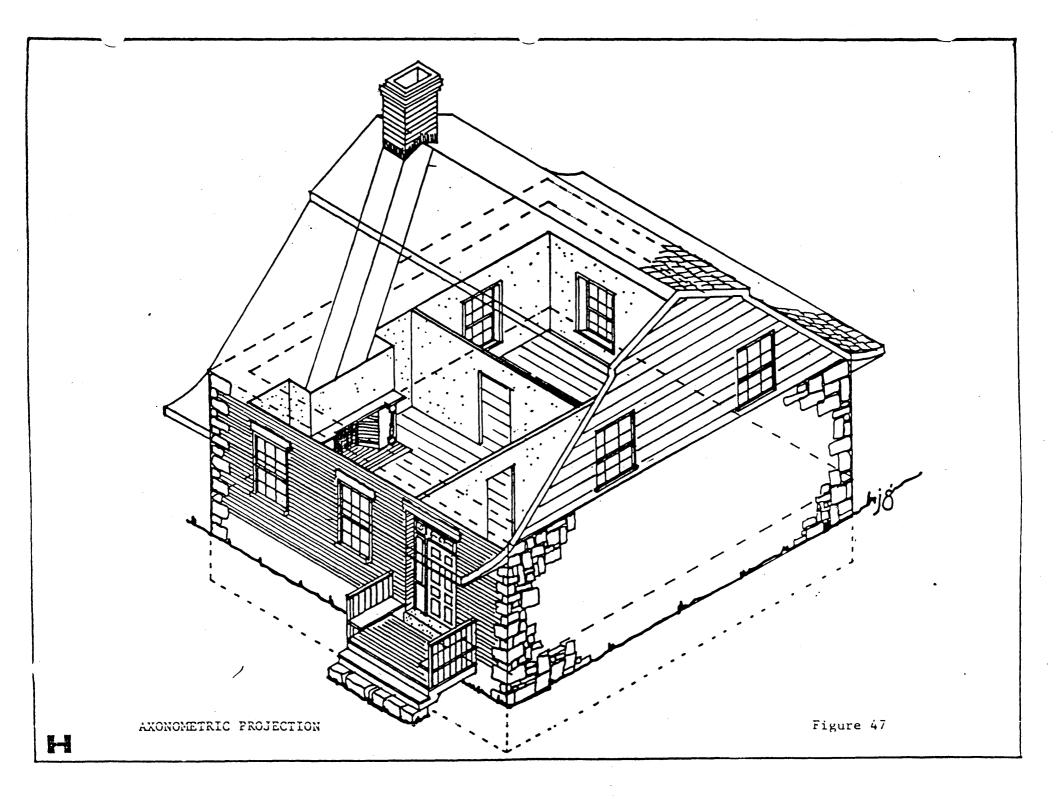
500	CONSTRUCTION DATE/SOURCE: Probably early 19th century/Architectural evidence	NUMBER OF STORIES: 1-1/2 CELLAR: Yes No
DESCRIP!	BUILDER: FORM/PLAN TYPE: "H" 3 bay, side hall, 2 rooms deep (28'9" x 27'6")	CHIMNEY FOUNDATION: ☐ Stone Arch ☐ Brick Arch, Stone Foundation ☐ Other FLOOR JOISTS: 6½" x 9", 30-34" between
	FRAMING SYSTEM: Intermediate Summer Beam Intermediate Bearing Wall Clear Span Other	FIRST FLOOR CEILING HEIGHT: 8'5" FIRST FLOOR WALL THICKNESS: 22" GARRET FLOOR JOISTS:
	EXTERIOR WALL FABRIC: Evenly cut and tooled on facade and west side, random and rubble on rear	GARRET: Unfinished Space Finished Space
	FENESTRATION: 2/2, trapezoidal lintels on front	ROOF: Gable Gambrel Curb Other
	ENTRANCE LOCATION/TYPE: Easternmost bay (away from road), plain	EAVE TREATMENT: Sweeping Overhang Supported Overhang No Overhang

This house, while having been altered through the years, still retains a sufficient amount of its original fabric that it should be recognized and retained. We are therefore including it for its architectural significance, for its association with the exploration and settlement of the Bergen County area, and for its remaining historic fabric. As such, it is included in the Thematic Nomination to the National Register of Historic Places for the Early Stone Houses of Bergen County, New Jersey.

Boxed Gutter

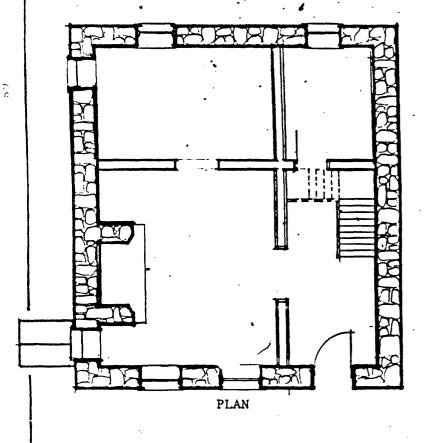
□ Other





- * One side plus hall of Form Plan Type "F"
- * Commonly built against, or with another wing

- * One side plus hall of Form Plan Type "J"
- * Commonly built against or with another wing



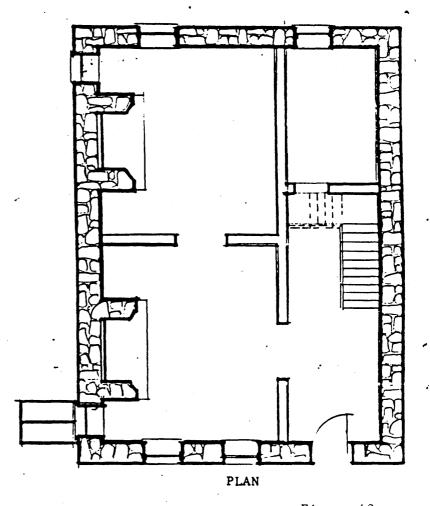


Figure 48

CONJECTURAL CHRONOLOGICAL EVOLUTION - BERGEN COUNTY STONE HOUSES

G

C

Figure 57

1781-3

to

1828

1809

to

