]	MINNESOTA HISTORIC PROPER	TIES INVENT	ORY FORM	FEB 1 7 1982	
•	e Historic District		COUNTY:	Pope Glenwood VIC,	
CURRENT NAME:			CITY/TW	P.: Ghippewa Falls Township	
LEGAL DESC.: See continuation sheet			ADDRESS	• off State Highway 104	
94.25					
CLASSIFICATION:	CONDITION:	SIGNIFICA		THEME/S:	
Building	Excellent	Local X		Primary Settlement	
Structure	Good <u>X</u>	State		Secondary_Industry	
Object	Fair	National_		Others	
District <u>X</u>	Deteriorated				
OPEN TO THE PUBLIC:	Yes X No X Restricted	·····		PRESENT USE:	
VISIBLE FROM THE ROAD:	Yes <u>X</u> No			Various	
OCCUPIED:	Yes <u>X</u> No				
DATE CONSTRUCTED: Various ORIGINAL			USE: Various		
ORIGINAL OWNER: Various ARCHITECT,			C/BUILDER	: Various	
OWNER'S NAME AND ADDRESS: Multiple		-	ACREAGE: Less than one acre		
(see continuation sheet)		=)	Approx. 42 acres X UTM REFERENCE:		
LOCAL CONTACT/CRG.: Terrace Mill Foundation			A. 15-318680-5042400		
Terrace, MN 56383			B. 15-319080-5042380		
	ennis Gimmestad			19060-5041880	
DATE: Se	eptember 1980		D. 15-3	18670-5041900	

DESCRIPTION:

The Terrace Historic District includes most of the unincorporated hamlet of Terrace, located in Chippewa Falls Township in south central Pope County. The buildings of the district are situated on three sides of a mill pond on the Chippewa River, and comprise three somewhat distinct areas at the south, west-center, and north.

The southern area, above the mill pond on the level of the prairie land to the south, includes a grouping of mostly residential buildings along First Street, which runs on a east-west axis. This street is in close proximity to the mlll pond but is visually isolated by the wooden land between the buildings on the north side of the street and the pond. The pivotal structures, dating from the 1870s and 1880s, in this section represent the homes of the three founders of the community (#S-1 built by George Wheeler, #S-2 built by John Wheeler and later purchased by William Moses), an early residence/hotel (#S-8), and two homes described in an early chronicle of the community as the homes "in which different people, the transient population, so to speak, lived from time to time" (#S-9, #S-12).

The western end of First Street intersects County Road 21, which descends at a cut in the hill to the central section of the community. This central area is on land sloping up from the western edge of the pond, and comprises which might be termed "downtown". The mill, store, and house in this area are arranged around the county road, which crosses the river just below the mill pond dam, and an open area to the west of the road. This community core area originally included two stores; the present one (#C-6) was moved a short distance from the southern area of town to replace the original Wheeler store when that structure burned about 1940. The 1903 milling operation (#C-2) is on the same site as the original 1870 mill; the miller's house was built by the last miller, who operated the facility from 1920 to 1949.

On the north of the river, the road divides and ascends the hillside in two forks. The fork which bends to the right, known as North Street, parallels the mill pond before turning north out of the community. The church (#N-1) and the school/town hall (#N-2) are situated on an elevated site on the north side of this street. Between the street and the pond are three houses of recent construction, partially hidden from view by the wooded hillside.

Although each section of the district includes several non-contributing buildings, many of these are partially screened (as in the north area), or temporary (the mobile homes). The layout, retention of most significant buildings, and lack of major intrusions all contribute to the integrity of the community as a whole.



Pope County Chippewa Falls Township

Descriptions of the individual structures follow.

South Area

S-1. <u>George Wheeler House</u> (1873 and later additions). Two stories, frame with clapboard siding, gable roof, pedimented window frames with double hung sash, screened front porch with columns. The original portion of this house appears to be the front area, with several additions, all believed to have been added by George Wheeler, to the rear.

S-2. John Wheeler-William Moses House (c. 1873). Two stories, gable roof, frame whith clapboard siding, pedimented window frames on second story, rear section possibly an early addition.

S-3. Anton Hauge House (1960). One story frame rambler. NON-CONTRIBUTING.

S-4. Garage (n.d.). Frame, gable roof. NON-CONTRIBUTING.

S-5. Edwin Eskeldson House (n.d., moved from Brooten c. 1935). One and one half stories, frame with clapboard siding, gable roof with herkin at front, simple sawn wood ornamentation at roofline, full front porch. NON-CONTRIBUTING.

S-6. <u>Concrete Block Building</u> (1968). One story, concrete block walls, gable roof. NON-CONTRIBUTING.

S-7. <u>Skarpness Ford Garage</u> (c. 1920). One and two stories, frame with clapboard siding, west section with nearly flat roof, east section with gable roof, irregular fenestration with double hung rectangular windows. The building has been modified. NON-CONTRIBUTING.

S-8. <u>Coburn Hotel</u> (c. late 1870s, western section added). One and one half stories, frame with clapboard siding, complex gable roof, two over two double hung windows, rectangular window bay on south facade.

S-9. <u>House</u> (c. 1870s, western section added). One and one half stories, frame with clapboard siding, L-shaped, gable roof.

S-10.<u>Concrete Block Garage</u> (1942). One story, gable roof with stepped gable parapet on front gable. NON-CONTRIBUTING.

S-11.Mobile Home. NON-CONTRIBUTING.

S-12.Foulds-Skinner House (c. 1880 with later additions). One and one half stories, trame construction with composition siding, intersecting gable roof, double hung two over two windows. The original portion is believed to be the first floor of the western section; the east section added at an early date by the builder, Jim Foulds, and the second story of the west section added, also at an early date, by the second owner, Dr. J.F. Skinner.

S-13.Mobile Home. NON-CONTRIBUTING.

(see continuation sheet)

Pope County Chippewa Falls Township

Central Area

(for additional discussion of some structures in this area see the Terrace Flour Mill Historic District Nomination of 8 May 1979)

C-1. <u>Miller's House/Takken, Peter, House</u> (1930). One and one half stories; gable roof; bungalow styling detail with uncoursed stone rubble, exposed rafter ends and exposed timbering in gable.

C-2. <u>Terrace Flour Mill</u> (1903). Three story rectangular structure with south extension; timber frame construction with lap and cedar shake siding; gable roof; awning roof at first story level on east facade; original equipment including penstock turbine, drive shaft and belt system, and some spouting, four over four double hung windows. The steel pipe headrace runs southwest from the mill pond to the mill, and the tailrace continues in the same direction to join the river below.

C-3. <u>Steel Beam Highway Bridge</u> (1915, rem. 1940). Simple steel beam construction with asphalt roadway and simple pipe railing.

C-4. <u>Mill Dam</u> (c. 1882). Local fieldstone, maximum height of 22 feet and a crest width of 27 feet. The dam replaced the original c. 1870 mill dam.

C-5. <u>Stone Arch Bridge</u> (1903). Thirty foot span, 18 feet wide, keystone with inscriptions "1903", and "JMD". Appears to have been constructed by Jonas M. Danelz, who re-established milling operations in 1903. Replaced by steel beam bridge in 1915.

C-6. <u>Skinner Drug Store</u> (Terrace General Store) (c.1882). Two stories, frame construction with clapboard siding, false front facing the open central area of town, lean-to additions on north and south, storefront somewhat altered on first level. (Built by Dr. J.F. Skinner on lot 1, block 4, this store was moved to the present location about 1940, after the Wheeler Store, which had been erected on the site in 1871 by John Wheeler, had burned.)

C-7. <u>House</u> (c. 1940). One story, frame with composition siding, low-pitched gable roof. NON-CONTRIBUTING.

C-8. House (c. 1950). One story, frame with asbestos siding, gable roof. NON-CONTRIBUTING.

North Area

N-1. <u>Chippewa Falls Lutheran Church</u> (1886, 1924, 1949). Frame with composition siding, gable roof, regularly spaced gothic tripartate windows on east and west facades, gothic arched transom over central entrance, large arched window at top center and smaller arched windows at sides of south facade, tower with crenelated parapet at southeast corner, gable addition at rear. The original portion of the building was constructed in 1886; in 1924 the south 20 feet were added, the steeple modified, and the basement added; and in 1949 the one story classroom addition was made to the north (rear).

N-2. <u>School/Chippewa Falls Town Hall</u> (1906). One story, frame with clapboard siding, Tshape, gable returns, scalloped cut shingles in upper portion of gables, open bell tower with pyramid roof and flagpole, one over one rectangular windows, central entrance door with two light transom.

N-3. Bratten House (1962). One story frame rambler. NON-CONTRIBUTING.

N-4. <u>Bratten Cottage</u> (n.d.). One story frame cottage of recent construction. NON-CONTRIBUTING.

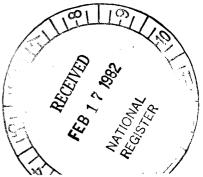
N-5. Peterson House (1947). One story frame residence. NON-CONTRIBUTING.

SIGNIFICANCE:

The Terrace Historic District is significant as a well-preserved example of the small rural communities which developed around local milling operations in many parts of Minnesota during the last half of the nineteenth century. Often, these communities were among the first to be established in newly settled areas; later, competition from townsites platted on the rail lines and the abandonment of small mill operations caused many to disappear completely. Indeed, the initial mill operation at Terrace, established c. 1870, was moved to the trackside town of Brooten about 1895. But operations were resumed in 1903, and the community has survived with good integrity in the almost exclusively rural southern half of Pope County. The physical layout of the community on the sloping land around the mill pond is a marked contrast to the usual track-focused grids of the vast majority of small western Minnesota communities. The town was established by George Wheeler, John Wheeler, and William Moses, who came to the area from eastern Canada, via Owatonna, to establish a frontier milling operation. (The original name of Chippewa Falls was soon changed to Terrace because of confusion with Chippewa Falls, Wisconsin.) The buildings of the hamlet represent the full range of industrial (#CO2), commercial (#S-8, #C-6), educational (#N-2), social (#N-1, #N-2, #C-6), religious (#N-1), and residential (#S-1, #S-2, #S-8, #S-9, #S-12, #C-1) structures for a small community. The significance of the mill building, miller's house, and bridge and dam was recognized in 1969, when this group of buildings was placed on the National Register. This nomination expands that group to include the other community buildings, recognizing the significance of the hamlet as a whole. Inland ("railroadless") milling communities, centered around a mill building rather than a grain elevator, which have survived with a high degree of integrity are rare throughout the state. Their growth and survival is especially unique in western Minnesota, where railroad development closely followed initial settlement and development.

LEGAL DESCRIPTION:

Commencing at the NE corner of Section 33; thence west 71.5 rods along section line to a point; thence south 24.37 rods to a point; thence west approx. 8 rods to the west boundary of townsite; thence south along townsite boundary to the westerly extension of the north line of lot 13, block 3; thence easterly along the north line of lots 13, 12, and 7, block 3 and across highway to the NW corner of lot 5, block 4; thence southerly along the east edge of lots 5 and 6, block 4: thence easterly along the south lot line of lot 6, block 4 to the SW corner of lot 6; thence northerly along the easterly line of lot 6, block 4 to a point on the extension of the southerly line of lot 2, block 4; thence easterly along the line of the south lot line of lot 2, block 4, to the east edge of townsite; thence northerly along east edge of townsite to POB.

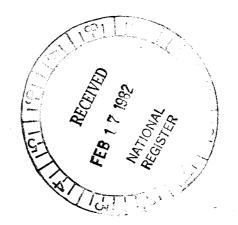


BIBLIOGRAPHY:

- Armstrong, Hart R., ed. <u>"A Hundred Years of Greatness:" Pope County Minnesota Centennial</u> <u>Memorial Book, 1866-1966</u>. (Glenwood?): Pope County Historical Society, 1966. p. 21.
- Frame, Robert. <u>National Register of Historic Places Inventory Nomination Form: Terrace</u> [Flour] Mill Historic District, 1979.

Hughes, Daisy E. Builders of Pope County. (Glenwood?): Privately published, 1930. p. 18.

- <u>Illustrated Album of Biography of Pope and Stevens County, Minnesota</u>. Chicago: Alden, Ogle of Company, 1888.
- Johnson, Alma. Telephone interviews. Chippewa Falls Township, September 1980.
- Moses, Barr. Chippeway Falls. (Springfield, Ohio?): Unpublished manuscript, 1933.
- Pope County Recorders Office. Chippewa Falls Plat. Filed 3-25-1872.
- Takken, Art. Personal interview. Chippewa Falls Township. August 5, 1980.



Terrace Historic District - OWNERSHIP LIST

Pope County Chippewa Falls Township

(numbers refer to building numbers used in the nomination text.)

Block 1

S-1 Wheeler, George, House Lots 1, 2, E¹₂ 3

S-2

Wheeler, John-Moses, Wm., House Lot 4, W 69' of 3

Block 2

S-3

Hauge, Anton, House
Lot 1 except part comm
SW cor lot 1, thence N
40'; E 25'; S 40', &
W to beginning

S-4

Garage
Comm SW cor lot l; thence
N 40'; E 25'; S 40'; &
W to beginning

S-5

Eskeldson, Edwin, House Lot 2

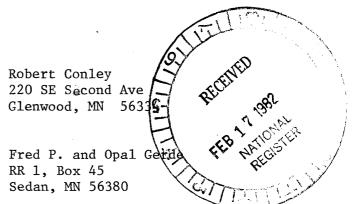
(Vacant lot) Lot 3

S-6 Concrete Block Building Lots 4, 5, 6, E_2^1 of 7, 8, 9

S-7 Skarpness Ford Garage W¹₂ lots 7, 8, 9

Block 3

Vacant lots Lots 1-6



Elizabeth Hauge RR 1, Box T15 Sedan, MN 56380

Lloyd and Josie Kittelson (M.O.H. Peterson) RR 1, Box T16 Sedan, MN 56380

Cora Peterson RR 1, Box T16 Sedan, MN 56380

Carl J. Branvold RR 2 Bottineau, So. Dakota 58310

cc: Timothy & Bruce Boraas Sedan, MN 56380

> Norman & Marlene Skarpness 4619 Evans Street Columbus, Georgia 31907

Manley Aasen c/o Glenn & Gladys Freese Sedan, MN 56380

Carl & Sandra Engeles RR 1, Box T18 Sedan, MN 56380

Terrace Historic District - ownership list - page 2

Pope County Chippewa Falls Township

Block 4

S-11 Mobile Home Lots 1 & E 15' of 2 ex. N 67'

S-10

Concrete Block Garage N 67' of both lot 1 & of E 15' of lot 2

S-9

House Lots 10 & 2 except E 15' lot 2

S-8

Coburn Hotel Lots 3-7

Block 5

S-13 Mobile Home

Lots 1, 2, 3

S-12

Foulds-Skinner House Lot 4

Outlot 1

C-1

Takken, Peter, House Pt. bounded on N & W by Chippewa River, to the W. edge of townsite; thence S to Skarpness Road des in Book 2 of Deeds pg. 419; thence east along N side of said road to county road as laid out; thence N along west side of said county road to POB (Book 12, page 620)

C-2

Terrace Flour Mill
All of O.L. 1 except that des in
book 12, page 620; book 58, page 605;
book 89, page 128; and book 66,
page 211

Walter & Doris Alford RR 1, Box Tll Sedan, MN 56380

Stanley & Marion Bratten 2656 Dakota Ave. St. Louis Park, MN 55416


Clara Peterson RR 1, Box T10 Sedan, MN 56380

Arthur E. Dickson RR 1, Box T9 Sedan, MN 56380

Ricky & Barbara Brower Sedan, MN 56380

Andrew & Alice Olson RR 1, Box T12 Sedan, MN 56380

Robert Greenfield 620 Pine Lawn Ave. Copiague, New York 11726



Terrace Historic District - ownership list - page 3

Pope County Chippewa Falls Township

C-8 House Comm. NE cor Lot 1, B1 3; thence N 6 rods; W 8 rods; S 6 rods; E 8 rds to POB (Book 58, page 605)

(Vacant lot)

Comm. 6 rds N of NE cor of Lot 1, B1. 3; thence N 8 rds; W 6 rds; S 8 rds; E 6 rds to POB except 20' x 40' in SW corner (Book 12, page 620)

(Vacant lot)

Comm at point 6 rds N. of NE corner of Lot 1, Bl 3; thence N 20'; W 45'; S 20'; & E 45' to POB

Outlet 2

All of Outlot 2

Outlot 3

Pt. of O.L. 3, comm. NE cor Lot 1, Bl. 2; N to pond; W along S shore to pt. directly N of NW cor Lot 1; S to cor; E to POB

Outlot 4

Pt. of O.L. 4, comm. at a pt. 168' E of N.W. cor Lot 4, Bl. 1; thence E to NE cor Lot 1, Bl. 1; thence north to S shore of pond thence southwest to a pt. directly N of POB; thence S to POB

Pt. of O.L. 4, comm NW cor Lot 4, Bl. 1; thence E 168', N to pond; W along S shore to pt. directly N of NW cor lot 4; S to POB

Outlot 5

N-1

C.F. Lutheran Church Comm. at NE cor post of SEc. 33; running W 30 rds on N line of Sec. 33 to NE cor stake of school house lot; thence S along E line of school lot 18 rds; thence E 1 N 14 rds; N 7 rds; E 3^o N 16¹/₂ rds; N 5 rds to POB Robert Davidson RR 1 Sedan, MN 56380

Wesley & Alice Flanders Rt. 2 Glenwood, MN 56334

Ken Peterson Mid State Telephone Co. Box 115 Kerkhoven, MN 56252

Carl J. Branvold RR 2 Bottineau, North Dakota 58318

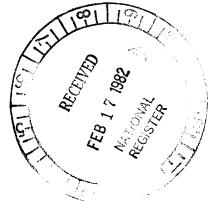
cc: Timothy & Bruce Boraas Sedan, MN 56380

> Anton & Elizabeth Hauge RR 1, Box T15 Sedan, MN 56380

Robert Conley 220 SE Second Ave. Glenwood, MN 56334

Fred and Opal Gerde RR 1, Box 45 Sedan, MN 56380

Chippewa Falls Lutheran Church Sedan, MN 56380



Terrace Historic District - ownership list - page 4

N-2 School/C.F. Town Hall Part of NE¹/₄, comm at a pt. on the N line of Sec. 33 which pt. is 30 rds W from the NE cor of said section; thence S 18 rds; thence W along N Street 8 8/9 rds; thence N to N line of said section, thence 8 8/9 rds to POB

Outlot 6

All that part of townsite N of C.A. Road 48 (North St.) & W of Sch. Dist. 27 prop. ex. property deeded in bk 56, page 498 and Book 16, page 158

Outlot 7

N-3 Bratten House W 150 ft.

N-4

Bratten Cottage Pt. between N & S parallel lines being 150 ft. E of W line & 450 ft W of E line

N-5

Peterson House E 450 ft.

Outlot 8

Pt. lying east of T.H. 104 and S of North Street

Pt. lying N. of Chippewa River and West of TH 104

Chippewa Falls Township Sedan, MN 56380

Raymond Lanning 9024 13th Ave. So. Minneapolis, MN 55420

cc: Paul Gerde Sedan, Minnesota 55420

> Gilman & Selma Bratten Sedan, MN 56380

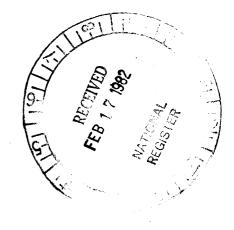
Stanley & Marian Bratten 2656 Dakota Avenue Minneapolis, MN 55416

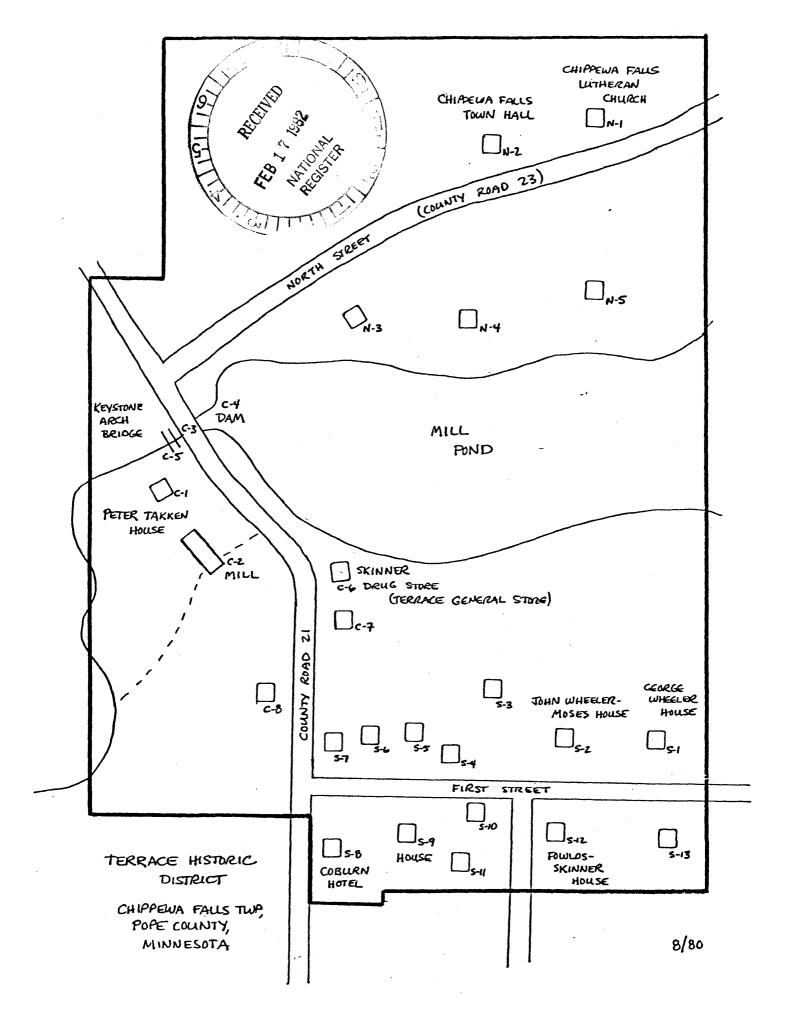
Donna V. Sandquist Berthold, North Dakota 58718

Gilman and Selma Bratten Sedan, MN 56380

Arthur Takken 10725 Magnolia Riverside, California 92505

cc: Terrace Mill Foundation % Bruce Boraas Sedan, Minnesota 56380





United States Department of the Interior National Park Service

National Register of Historic Places Continuation Sheet

Section number _____ Page ____

ADDITIONAL INFORMATION

Velou 7 Keeper

United States Department of the Interior National Park Service

National Register of Historic Places Continuation Sheet

Section number _____ Page _____

Note: These changes apply to Terrace Historic District in Pope County, Minnesota.

REFERENCE NUMBER: 82002999

STATE: MINNESOTA

COUNTY: Pope

RESOURCE NAME (HISTORIC):

CITY:

VICINITY OF: Sedan

ADDRESS: off Mn. Hwy. 104

CERTIFICATION DATE:

REMOVED DATE:

COMMENTS:

m. archabal

Nina M. Archabal State Historic Preservation Officer

JUN 1 7 1988 Date