
OMB NO. 2001-0018 EXP. 12/01/04

**United States Department of the Interior**National Park Service

# National Register of Historic Places Inventory—Nomination Form

See instructions in *How to Complete National Register Forms*Type ail entries—complete applicable sections



1. Nam	ecomplete applic				
historic	Orofino Hist	oric Distri	.ct		
and/or common	N/A				
2. Loca	ation		2nd.		6th 573
street & number				ewey, Main, Johnson N,	
city, town	Orofino	N <u>/</u>	A vicinity of	congressional districts	
state	Idaho	code 016	county	Clearwater	<b>code</b> 035
3. Clas	sification	1	•		
Category  X district building(s) structure site object	Ownership public both Public Acquisition N/A in process N/A being conside	_X_ u w on Acce: y	ccupied noccupied rork in progress ssible es: restricted es: unrestricted	Present Use agricultureX commercial educational entertainment government industrial military	museum parkX private residence religious scientific transportation other:
4. Own	er of Pro	perty			
name	Multiple own	ers. See c	ontinuation s	sheet.	
street & number	N/A	***************************************			
city, town	N/A	N	∕∆vicinity of	state	N/A
5. Loca	ation of L	egal D	escription	on	
courthouse, regi	stry of deeds, etc.	Clearwat	er County Cou	rthouse	
street & number		Michigan	Avenue		
city, town		Orofino		state	Idaho 83544
6. Rep	resentati	on in E	xisting	Surveys	
titie Idaho Hi	storic Sites In	ventory	has this pro	perty been determined eli	gible? yesX no
date 1972				federal _X state	e county loca
depository for su	irvey records Ida	ho State H	istorical Soc	iety	
city, town	Вс	oise		state	Idaho

#### 7. Description

Condition
\_\_\_\_ excellent
\_\_\_\_ good

X\_ fair

\_\_\_ deteriorated \_\_\_ ruins

\_ unexposed

Check one
X unaltered
X altered

Check one

X original site
X moved d

date Site 35 moved in 1926

#### Describe the present and original (if known) physical appearance

The Orofino Historic District comprises a roughly four-block area in the core of the original Orofino townsite. The district's thirty-four buildings and building complexes and one group of lime kilns (site 27) are sited on a steep hillside known locally as either Canada Hill or Swede Hill. Along Lower Dewey, Johnson Avenue, and Main Street there are residential and commercial streetscapes that still reflect the period 1895 through 1932. The steep side streets operate merely as connectors among these three terraces.

The district buildings range in style from modest vernacular one-story frame buildings through modest renditions of the Queen Anne, colonial revival, and bungalow modes. The few commercial buildings are, like the houses, simplified forms that borrow their motifs and massing from the turn-of-the-century commercial styles. A variety of materials are present: frame and clapboard, concrete block, and brick. Most of the houses are frame and one to two stories in height. They are set relatively closely together and front the street with a narrow setback, both conditions a result of the steep hillside setting.

The district is surrounded by vacant land covered with thickets of shrubbery to the east, by much more recent construction to the south, by railroad tracks and development to the west, and by the Orofino River and more recent commercial development to the north.

#### INVENTORY:

1. 255 Lower Dewey Built ca. 1910 Contributory

One-story frame house with shiplap siding and Queen Anne door and window with colored panes.

2. 411 Lower Dewey Built ca. 1914 Contributory

One-story concrete block house with hipped roof and inset, columned front porch.

3. 411 Lower Dewey

Compatible

One-story frame house with composition shingle siding.

4. 415 Lower Dewey

Contributory

One-and-one-half-story frame house with gable front, outset front porch, and foundation of local stone.

#### 8. Significance

Period prehistoric 1400–1499 1500–1599 1600–1699 X 1800–1899 X 1900–	Areas of Significance—C  archeology-prehistoric agricultureX architecture art commerce communications	<b>5</b> . <b>5</b>	Iandscape architectur Iaw Iiterature Immilitary Immilit	re religion science sculpture social/ humanitarian theater transportation other (specify)
Specific dates	1895–1932	Builder/Architect U	nknown	

#### Statement of Significance (in one paragraph)

The Orofino Historic District represents /town's commercial and residential architecture and plan as it developed during the years 1895 (when Clifford P. Fuller took up the land comprising the district) through 1932, by which time the district had achieved its present character. The district preserves, intact, examples of the range of architectural styles and materials used in Orofino's formative years. Not only is the area architecturally significant, but it also has historical association with the early development of the town. Fuller--whose house is site 21-homesteaded the Orofino acreage soon after the Nez Perce Indian Reservation was opened for homesteading in 1895. He organized the development company--Clearwater Improvement Company--that platted the town. The district is the core of that By 1898 Orofino had a post office and a terminal on the Northern Pacific Railroad. In 1911 it became county seat of newly created Clearwater County. Its development over those years and through the 1920s, represented in the many district buildings built then, was bolstered by the growth of the lumber industry in northern Idaho, a major component of Orofino's economy.

### 9. Major Bibliographical References

N/A

10.	Geograp	hical Da	ta				
Acreage of Quadrang	of nominated proper gle name <u>Orofino</u> prences	ty <u>approximatel</u> West	y five	acres	Quadra	ngle scale 7.	5 minute
A 1 1 Zone	Easting	5 1 4 17 1 16 15 Northing	1	B 1 1 Zone	5 5 17 6 12 16 Easting	Northing	81015
$ \begin{array}{c c} C & 1 & 1 \\ E &   &   \\ G &   &   \end{array} $	5 5 7 5 2 7	5 1 4 6 7 7 7	9	D	5 5 7 3 8 0	5 <sub>1</sub> 1 4 <sub>1</sub> 7  	1 <sub>1</sub> 2 <sub>1</sub> 0
Verbai b	oundary descript	ion and justificat	lon				
See	continuation sh	neet.					
List all s	states and countie	es for properties	overlap	ping state or co	unty boundari	es	
state	N/A	code	N/A	county N/A	-	code	N/A
state	N/A	code	N/A	county N/A		code	N/A
name/title	Form Pre	epared B		linating Arch	itectural Hi	storian	
organizati	ion Idaho State	Historical So	ociety	da	nte 20 Septem	Mer 1962	
street & n	umber 610 Nort	h Julia Davis	Drive	te	lephone (208	334-3356	
city or tov	vn Boise			st	ate Idal	no 83702-76	95
12.	State His	storic Pr	esei	rvation (	Officer	Certific	ation
The evalua	ated significance of	this property within	n the stat	te is: _ local			
665), I her	signated State Histo eby nominate this p to the criteria and p	roperty for inclusio	n in the l	National Register : National Park Ser	and certify that i	t has been evail	
State Histo	oric Preservation Of	ficer signature		//k	rule We		
title Sta	ate Historic Pr	eservation Off	ficer		date	20 Septer	mber 1982
11hai /	s use only raby cartify that this LL-L & r of the National Re	gent !			<u>dete</u>	10/-	20 ks

# National Register of Historic Places Inventory—Nomination Form

Orofino Historic District

OWNER OF PROPERTY:

Continuation sheet Item number



Page <sup>1</sup>

Site Number	Site Name	Owner's Name and Address
1.	255 Lower Dewey (contributory)	Bethel Clanin Box 505 Lapwai, ID 83540
2 & 3.	411 Lower Dewey (2 houses) (contributory and compatible)	Everett Madson 522 Telsol Lewiston, ID 83501

4. 415 Lower Dewey (contributory)	Richard Willoughby Estate c/o Idaho First National Bank 333 Michigan Avenue, Orofino, ID 83544
-----------------------------------	--

5.	Orofino Trading Company	Clinton H. Eller
	410 Johnson Avenue	c/o John Flerchinger
	(contributory)	1674 Avenue B #45
		Yuma, AZ 95364

6.	414 Johnson Avenue	Tom Kiiskila
	(compatible)	416 Johnson Avenue
		Orofino, ID 83544

7.	Jake Bullock House	E. W. Kehl
	446 Johnson Avenue	12325 Grand Avenue
	(contributory)	Orofino, ID 83544

8.	502 Johnson Avenue (compatible)	Robert Teel Estate c/o Jerome Entenmann Box 204 Orofino, ID 83544

9.	508 Johnson Avenue (compatible)	Robert Teel Estate c/o Jerome Entenmann Box 204 Orofino, ID 83544
		Ororino, 1D 83544

10.	Herman Lamphier House 514 Johnson Avenue	Shan R. Britton 356 Shilow Court	
	(contributory)	Lewiston, ID	83501

11.	Lumberman's Hotel	Kenneth Simon
	413 Johnson Avenue	c/o P. Pippenger
	(contributory)	2390 Michigan Avenue
		Orofino ID 83544

# National Register of Historic Places Inventory—Nomination Form

Orofino Historic District Continuation sheet

Item number 4



Page 2

OWNER OF PROPERTY:		
Site Number	Site Name	Owner's Name and Address
12.	431 Johnson Avenue (contributory)	Tom Kiiskila and R. J. Una 416 Johnson Avenue Orofino, ID 83544
13.	413 Johnson Avenue (intrusion)	Kenneth Simon c/o P. Pippenger 2390 Michigan Avenue Orofino, ID 83544
14.	149 Third Street (intrusion)	Kenneth Simon c/o P. Pippenger 2390 Michigan Avenue Orofino, ID 83544
15.	Jolly Bullock House 537 Johnson Avenue (contributory)	Ted Harroun 904 Dewey Avenue Orofino, ID 83544
16.	Episcopal/Methodist Church 545 Johnson Avenue (contributory)	Karl Laws, et al c/o Richard Oldham 545 Johnson Orofino, ID 83544
17.	Orofino City Hall 605 Johnson Avenue (contributory)	Penelope Oldham Condon Box 1954 Orofino, ID 83544
18.	Warden House 619 Johnson Avenue (contributory)	J. V. Senefsky Orofino, ID 83544
19.	621 Johnson Avenue (contributory)	Jerald Dickinson Box 1418 Orofino, ID 83544
20.	Anderson House 633 Johnson Avenue (contributory)	John Bowles et al 12475 Grand Addition Orofino, ID 83544
21.	Fuller House 645 Johnson Avenue (contributory)	Edna Howard General Delivery Orofino, ID 83544

#### **National Register of Historic Places Inventory—Nomination Form**

Orofino Historic District

Continuation sheet Item number 4 Page



OWNER OF PROPERTY:		
Site Number	Site Name	Owner's Name and Address
22•	Gilispie House 703 Johnson Avenue (contributory)	Charles Crookes 703 Johnson Avenue Orofino, ID 83544
23.	Cummings House 717 Johnson Avenue (contributory)	Richard Clarno c/o Harry Jensen 717 Johnson Avenue Orofino, ID 83544
24.	Frensdorf House 729 Johnson Avenue (contributory)	Robert Brinkley 729 Johnson Avenue Orofino, ID 83544
25.	Gilispie House 753 Johnson Avenue (contributory)	Frank Stanton 2056 Michigan Avenue Orofino, ID 83544
26.	528 Main Street (contributory)	Dean Mangum Harmony Heights Orofino, ID 83544
		and
		Alva Cooper Route #4 Orofino, ID 83544
27.	Lime Kilns rear of 530 Main Street (contributory)	Russell B. Duff 12780 Hartford Avenue Orofino, ID 83544
28.	Langfield House 530 Main Street (compatible)	Alice M. Langfield 530 Main Street Orofino, ID 83544
29.	600 Main Street (intrusion)	Russell B. Duff 12780 Hartford Avenue Orofino, ID 83544
30.	Bonner House 608 Main Street (contributory)	Russell B. Duff 12780 Hartford Avenue Orofino, ID 83544
31.	Danders House 612 Main Street (compatible)	Russell B. Duff 12780 Hartford Avenue Orofino, ID 83544

### **National Register of Historic Places Inventory—Nomination Form**

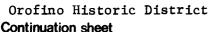
Orofino Historic District

Continuation sheet Item number 4 Page 4



OWNER OF PROPERTY:		
Site Number	Site Name	Owner's Name and Address
32.	Elk Horn Hotel 622 Main Street (compatible)	Martin Wittman c/o George Simmons Box 392 Orofino, ID 83544
33.	628 Main Street (contributory)	Carl G. Speck 638 Main Street Orofino, ID 83544
34.	Pratt House 638 Main Street (compatible)	Carl G. Speck 638 Main Street Orofino, ID 83544
35.	Taylor House 648 Main Street (contributory)	Carl G. Speck 638 Main Street Orofino, ID 83544

# National Register of Historic Places Inventory—Nomination Form



Item number 7



Page 1

5. Orofino Trading Company 410 Johnson Avenue Built 1907 Contributory

One-story brick building with a corbelled brick cornice. Outset brick rows divide the facade into three bays. Above a double row of mezzanine lights the facade is detailed with outset diamond shapes and a panel of inset courses. The configurations of the left bay and part of the central bay are intact; the right bay has been remodeled as an automobile repair shop. The original curved parapet wall has been lost.

6. 414 Johnson Avenue
Built ca. 1918; additions 1920 and ca. 1940

Compatible

Two-story frame building with alterations in siding and fenestration.

7. Jake Bullock House 446 Johnson Avenue Contributory

One-story frame house with hipped roof and two-door facade.

8. 502 Johnson Avenue Built ca. 1940

Compatible

9. 508 Johnson Avenue Built ca. 1940 Compatible

One-story frame house with a gable front.

10. Herman Lamphier House 514 Johnson Avenue Built ca. 1914; addition ca. 1950 Contributory

One-story pressed concrete block house with a complex hipped roof and inset front porch. Lamphier was a local blacksmith.

#### **National Register of Historic Places Inventory—Nomination Form**





Orofino Historic District Continuation sheet

Item number

Page 2

11. Lumbermen's Hotel 413 Johnson Avenue Built 1907 Contributory

Three-story frame hotel with a modillioned cornice and outset one-story porch with a wooden balustrade along the roof edge. The building is re-sided, but its single-light double-hung sash windows are intact. The property includes two single-story concrete block motel units on the alley, both of which are intrusive.

12. 431 Johnson Avenue Built 1908 Contributory

Two-story brick building with a two-bay facade. The second story preserves a corbelled brick cornice and segmental arches above two sets of double-hung sash windows. There are two additions: a covered stairway on the right side and a one-story concrete block section on the left.

13. 413 Johnson Avenue

Intrusion

Three trailers used as motel units by Lumbermen's Hotel.

14. 149 Third Street

Intrusion

Eight trailers used as motel units by Lumbermen's Hotel.

15. Jolly Bullock House 537 Johnson Avenue Built 1902 Contributory

One-story frame house with shiplap siding, a hipped roof, and Queen Anne style windows.

16. Episcopal/Methodist Church 545 Johnson Avenue Built 1898; alterations 1911

Contributory

Two-story frame house with composition siding, a gable roof, front shed dormer. The roofline was altered in 1911 when the church steeple was removed.

Continuation sheet

#### **United States Department of the Interior Heritage Conservation and Recreation Service**

#### **National Register of Historic Places Inventory—Nomination Form**

Orofino Historic District

item number

7



17. Orofino City Hall 605 Johnson Avenue Built 1899; alterations 1911 Contributory

One-and-one-half-story frame house with a gable roof, shed dormer, and corner entrance. The side porch and dormer were 1911 additions.

18. Warden House 619 Johnson Avenue Built 1899

Contributory

Two-story frame house with a gable front and outset wraparound porch. Two-bay front with double-hung sash windows.

19. 621 Johnson Avenue Built ca. 1900

Contributory

One-and-one-half-story frame house. An exterior wooden stairway leads to an exposed basement story in the rear.

20. Anderson House 633 Johnson Avenue Built 1902

Contributory

One-and-one-half-story frame house with gabled dormers, clapboard siding, and an outset front porch supported on turned posts. Anderson was a local builder.

21. Fuller House 645 Johnson Avenue Built 1898

Contributory

One-story frame house with narrow shiplap siding and a stone foundation. gabled, outset front porch is supported on battered columns. In the rear, the house is two stories where the steep hillside falls away. Fuller was the developer of Orofino.

# National Register of Historic Places Inventory—Nomination Form

Orofino Historic District

Continuation sheet Item number



Page 4

22. Gilispie House 703 Johnson Avenue Built 1923 Contributory

7

One-story bungalow style house built of frame and clapboard. The gable roof has figure-four brackets under enclosed eaves. Exposed rafters support an outset side porch and an outset, gabled front porch with battered columns.

23. Cummings House
717 Johnson Avenue
Built 1923

Contributory

One-story frame bungalow style house on a brick foundation. The house extends to two stories in the rear on the hillside. The gable-front facade has figure-four brackets, a gabled outset front porch, and exposed rafters.

24. Frensdorf House 729 Johnson Avenue Built 1918 Contributory

One-story frame house with a hipped roof.

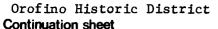
25. Gilispie House 753 Johnson Avenue Built 1914 Contributory

Two-and-one-half-story frame house with shiplap siding and bungalow style details: firgure-four brackets, exposed eaves, and a shallow gable roof. A one-and one-half-story gabled section faces streetward over a recessed front porch.

26. 528 Main Street Built ca. 1914 Contributory

One-and-one-half-story frame house with a two-bay lateral facade. Original siding is covered with insulbrick siding. The house has a sleeping loft and a rear ell. The property includes a concrete tram foundation in the rear yard.

## National Register of Historic Places Inventory—Nomination Form



Item number 7



Page 5

27. Lime kilns rear of 530 Main Street

Contributory

Lime kilns constructed of granite and other native stone, about thirty-five feet tall with round-arched openings. These kilns may be those designed by Byron Eldrid of Boston and constructed in Orofino in 1904.

28. Langfield House 530 Main Street Built ca. 1940 Compatible

One-story house with aluminum siding and enclosed, gabled outset front porch with an arched entry.

29. 600 Main Street

Intrusion

Aluminum trailer.

30. Bonner House 608 Main Street Built 1925 Contributory

31. Danders House 612 Main Street Built 1949 Compatible

Gable-roofed house.

32. Elk Horn Hotel 622 Main Street Built 1908 Compatible

Two-story frame building with clapboard siding that has been covered with vertical board.

33. 628 Main Street Built 1905 Contributory

One-story frame house with shiplap siding and a hipped roof. An outset porch is supported on battered columns.

#### **National Register of Historic Places Inventory—Nomination Form**

Orofino Historic District

Continuation sheet Item number



Page 6

34. Pratt House 638 Main Street Built 1913 Compatible

Originally a one-room house, this building has been added to in 1954 and earlier, and it has been resided with compositon shingles.

35. Taylor House Contributory 648 Main Street
Built 1914; moved to present locating in 1926

One-and-one-half-story frame house with a three-bay facade, an outset front porch, and Queen Anne style windows. The building is re-sided with composition clapboards.

## National Register of Historic Places Inventory—Nomination Form

Orofino Historic District

Continuation sheet Item number



Page 1

VERBAL BOUNDARY DESCRIPTION:

The nomination includes the inventoried sites in the Orofino townsite, block 12 (lots 1 through 15 and 17 through 24), block 13 (lots 1 through 12 and the northly 15 feet of vacated Sixth Street adjacent to lot 1), block 11 (lots 1 through 12 and 19 through 24), block 6 (the southerly 35 feet of lot 7, lots 6 and 5, the northerly 28 feet of lot 4, lots 12 through 16, and the southerly half of lot 17), block 5 (lots 7 through 9), and block 10 (lots 1 through 6 and 10 through 12).

10

