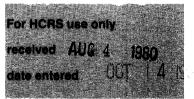
United States Department of the Interior Heritage Conservation and Recreation Service

National Register of Historic Places Inventory—Nomination Form



See instructions in *How to Complete National Register Forms* Type all entries—complete applicable sections

1. Name

historic Fran	cis Marion Jolley/Ho	use		
and/or common	Jolley House			
2. Loca	ation of u	l.S. 89		
street & number	202 East 200 South	(Block 39 Lot 3)	not for publication
city, town Man	ti	vicinity of	congressional district 0	L
state Utah	code	049 count	y Sanpete	code 039
3. Clas	sification			
Category district X building(s) structure site object	Ownership public _X_ private both Public Acquisition in process being considered	Status X occupied unoccupied work in progress Accessible X yes: restricted yes: unrestricted no	entertainment	museum park X private residence religious scientific transportation other:
name Dan H	. Brown			
street & number	202 East 200 Sout	h		
city, town Ma	nti	vicinity of	state	UT 84642
5. Loca	ation of Lega	I Descript	ion	
courthouse, regi	stry of deeds, etc. Sang	ete County Court	house	
street & number	160 N. Main St.			
city, town ^M	lanti		state	UT
6. Repi	resentation	n Existing	Surveys	
title _{Sanpete}	Vernacular Survey	has this	property been determined ele	gible?yesno
date _{Spring}	; 1979		federal state	e county local
depository for su	urvey records Utah Sta	te Historical So	ciety	
Sa city, town	lt Lake City		state	UT 84101

7. Description

Condition		Check one	Cheok one
vexcellent	deteriorated	_⊻ unaltered	original site
good fair	ruins unexposed	altered	moved date
Ian	ullexposed		

Describe the present and original (if known) physical appearance

The Francis Marion Jolley house is a 1 1/2 story brick "double-pen" folk/vernacular house type. The house is about 34' wide and 18' deep and consists basically of two square rooms on the ground floor and two rooms above. The staircase originally was located along the back wall of the south front room and was of the closet or "boxed" type and was entered from the north front room. A large fireplace is located on the north and curiously no flue can be found on the south although there is a chimney on the ridge.

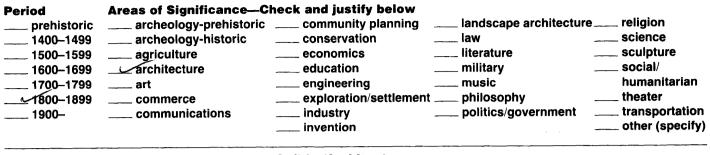
The Jolley house is built of fired brick and laid in a common-bond pattern. The walls are three bricks thick, the outer layer of fired red brick and the two inn er layers of adobe. The facade is symmetrical with four openings in a "window-door-window-window" piercing pattern. There are four wall dormer windows on the second level placed directly over the lower openings. The brick extends up to the peak of each dormer gable. Lintels and sills appear to be stone but actually are formed of a cement-type mixture. "Natural" cements were in use in America prior to the introduction of Portland cement from England in 1871.¹ Natural cements were found first in the United States in upstate New York in 1820 and utilized extensively in building the Erie Canal. Cement manufacturers were in operation in many locations in the Eastern states through the 1850s and possibly some such material eventually found its way to Utah. Certainly this feature of the Jolley house remains an architectural puzzle.

On the east rear of the house is a small adobe room which is one story high and now extends behind the house as a "T" extention. Probably this adobe section pre-dates the brick portion. The large brick wall on the east is actually built around the adobe, indicating that the brick part was grafted onto an already existing structure.

The house remains in excellent original condition on the exterior. The interior has been recently remodeled and a back porch enclosed as a kitchen and living area.

¹ Harley J. McKee, Introduction to Early American Masonry (New York: Columbia University, 1973) pp;. 68-69.

8. Significance



Specific dates

Builder/Architect

Statement of Significance (in one paragraph)

C.1875

The Francis Marion Jolley house is significant as an example of domestic vernacular architecture in the Sanpete Valley during the mid-nineteenth century. The house is unaltered and representative of the "double-pen" folk/vernacular building type which was utilized extensively in the Sanpete Valley in one, one and a half, or two story variants.¹ The double-pen plan was one of several basic house plans available to local carpenter builders and provides understanding of architectural possibilities of this early period in Manti's community development.

Settled in 1849 by members of the Church of Jesus Christ of Latter-day Saints, by the 1870s Manti had survived two Indian wars, grasshopper plagues, and drought and was emerging as the prosperous capital of the Sanpete LDS colony.² Built in the early 1870s, the Francis Jolley house indicates the growing affluence in the area. Built along older traditional patterns, the Jolly house nonetheless is a fine articulation of the principles of balance and phrasing which characterize the Utah vernacular style.

Francis Marion Jolly was born in 1823 in Cheshire, Glidedsutton, England.³ The Jolley's emigrated to Salt Lake City shortly after joining the Mormon Church and arrived in Manti in 1853. Apparently Jolley moved around the valley somewhat before finally settling in Manti. In 1865, he married Chelnecha Jolley in Moroni. His principle occupations were farming and wool growing, however he also ran a carpenter's shop. He died in 1891.

Francis Jolley bought this property in 1873 from John Grier for \$150.00, a price which probably included both the land and a small adobe house Grier had set up earlier. The brick house was built soon after the purchase date. Bricks for the house were a problem no doubt. A Manti brickyard was not established until the 1880s and then most Manti examples of early brick homes are of a yellow color - produced from clay with a high lime content.⁴ The Jolley house is an anomaly for Manti because of its red colored brick, a brick color associated with ferric-oxide and usually found in the communities on the west side of the valley. The brick for the Jolley house could have been freighted in from the brickyards at Wales or Fountain Green, though there is not conclusive evidence at this time. In one facade brick, a "FMJ" is inscribed into the surface.

¹ See Leon S. Pitman, "Nineteenth Century Folkhousing in the Mormon Culture Region," diss. Louisiana State Univ, 1973, pp. 146-150.
² W.H. Lever, <u>History of Sanpete and Emery Counties</u> (Ogden: W.H. Lever, 1898), pp. 76-94.

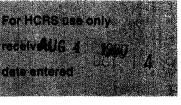
	9.	Major	Biblio	graphica	References
--	----	-------	--------	----------	-------------------

10. Geograpi	hical Data	UTM NOT	VERIFIED		· · ·
Acreage of nominated propert Quadrangle name <u>Manti,</u> UMT References		- ACREAGE NO	Quadrangle	scale1:24000	
A 112 4 4 5 4 6 9 Zone Easting	4 3 4 5 8 9 0 Northing	B L L L Zone E	asting N	orthing	
		□ F H			
Verbal boundary descriptio Begin NW cor Lot 3 Blo	-	3 rods, S 6.5 R	d, W 13 Rd, N (5.5 Rd to begin	ning
List all states and counties	s for properties overla	pping state or cou	nty boundaries		
tate	code	county		code	
tate	code	county		code	
······································	chitectural Histor Historical Societ		April 1980		
treet & number 307 West	200 South	telej	ohone 533-60	17	
ity or town Salt Lake C	lity	state	UT 84101		
12. State His	toric Prese	rvation O	fficer Ce	rtificatio	n
he evaluated significance of t	his property within the st	ate is:			
national		local			
	IC Preservation Officer to	National Register an	d certify that it has I	peen evaluated)
as the designated State Histori 65), I hereby nominate this pro ccording to the criteria and pr	ocedures set forth by the	Heritage Conservation			
as the designated State Histori 65), I hereby nominate this pro ccording to the criteria and pr	ocedures set forth by the	Heritage Conservation	mit	1 1	····
tle Melvin T. Smith,	ocedures set forth by the	mits	cer date 7	1/22/80	
As the designated State Histori 65), I hereby nominate this pro ccording to the criteria and pr state Historic Preservation Offi	icer signature	vinition Offi	cer date 7	7/22/80	

GPO 938 835

United States Department of the Interior Heritage Conservation and Recreation Service

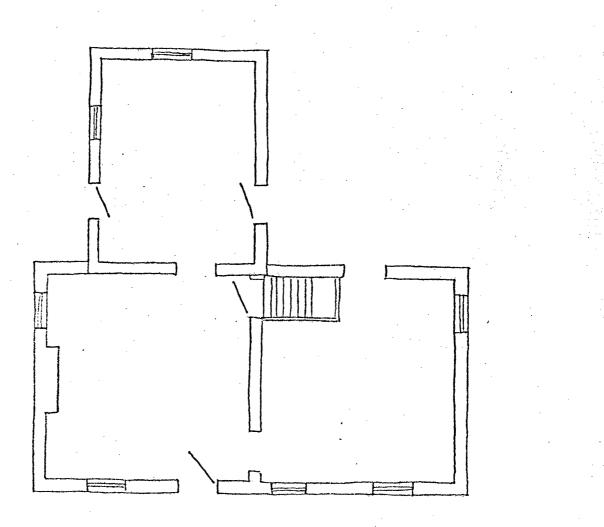
National Register of Historic Places Inventory—Nomination Form



Continuation sheet	Item number	8	Page 2
⁵ Lever, pp. 138. ⁴ Centennial Committee, 1949), p.81.	Song of A Century (Manti:	Centennial	Committee,

⁵ Harley J. McKee, Introduction to Early American Masonry (New York: Columbia University) pp.41.

FRANCIS M. JOLLEY HOUSE. MANTI



ANA

BRICK DOUBLE-PEN HOUSE . C. 1875

AUG 4 1380