Form No. 10-300 (Rev. 10-74)

UNITED STATES DEPARTMENT OF THE INTERIOR NATIONAL PARK SERVICE

NATIONAL REGISTER OF HISTORIC PLACES INVENTORY -- NOMINATION FORM

FOR			

RECEIVED JAN 2 9 1980

ΔPR

.

APR 2 1 1980

DATE ENTERED

D

SEE INSTRUCTIONS IN HOW TO COMPLETE NATIONAL REGISTER FORMS TYPE ALL ENTRIES -- COMPLETE APPLICABLE SECTIONS

1 NAME

HISTORIC	Jefferson	County	Courthouse	Annex
----------	-----------	--------	------------	-------

AND/OR COMMON Jefferson County Courthouse Annex

2 LOCATION

STREET & NUMBER

	517 Court Place			NOT FOR PUBLICATION	
CITY, TOWN			4	CONGRESSIONAL DIST	RICT
	Louisville	VICINITY OF			
STATE	Kentucky	62f	Jefferson	COUNTY 111	CODE

3 CLASSIFICATION

CATEGORY	OWNERSHIP	STATUS	PRESE	NTUSE
DISTRICT	XX PUBLIC	OCCUPIED	AGRICULTURE	MUSEUM
_XBUILDING(S)	PRIVATE	UNOCCUPIED	COMMERCIAL	PARK
STRUCTURE	вотн	X_WORK IN PROGRESS	EDUCATIONAL	PRIVATE RESIDENCE
SITE	PUBLIC ACQUISITION	ACCESSIBLE	ENTERTAINMENT	RELIGIOUS
OBJECT	IN PROCESS	XXYES: RESTRICTED	XGOVERNMENT	SCIENTIFIC
	BEING CONSIDERED	YES: UNRESTRICTED	INDUSTRIAL	TRANSPORTATION
		NO	MILITARY	OTHER:

4 OWNER OF PROPERTY

NAME	Jefferson County	v Fiscal Court	,	
STREET & NUMB	^{ER} 517 West Jeffers	on Street	· · · · · · · · · · · · · · · · · · ·	
CITY, TOWN	Louisville	VICINITY OF	state Kentucky	

5 LOCATION OF LEGAL DESCRIPTION

COURTHOUSE, REGISTRY OF DEEDS, ETC. Jefferson County Courthouse

STREET & NUMBER 517 West Jefferson Street

CITY, TOWN

Louisville

Kentucky

483 5 1

ucky

STATE

6 REPRESENTATION IN EXISTING SURVEYS

TITLE

Kentucky Survey of Historic Sites

DATE 1978 ___FEDERAL XSTATE __COUNTY __LOCAL

DEPOSITORY FOR SURVEY RECORDS	Kentucky Heritag	ge Commission		
CITY, TOWN	Frankfort	Kentucky	STATE	

7 DESCRIPTION

CON	DITION	CHECK ONE	, СНЕСК С	NE
	DETERIORATED	UNALTERED		SITE
¥-GOOD	RUINS	AALTERED	MOVED	DATE
FAIR	UNEXPOSED			

DESCRIBE THE PRESENT AND ORIGINAL (IF KNOWN) PHYSICAL APPEARANCE

The Jefferson County Courthouse Annex is located directly behind the Jefferson County Courthouse (National Register) in the heart of Louisville's government district.

The annex is a four-story structure of steel construction with brick veneer. The Annex is separated from the Greek Revival Jefferson County Courthouse by a narrow street. A bridge was built over this area and connects the two buildings. It was completed at the time of the construction of the Annex and connects the buildings at the second through the fourth floors. The bridge uses many of the same architectural motifs as the Annex but it has a stucco exterior. The bridge also partially obscures the south facade of the Annex.

The first floor facade of the Annex consists of brick in a rusticated pattern. The facade is pierced by eight rectangular openings, one a door, which are accented by rusticated brick arches.

The second floor has rectangular windows surmounted by stone pediments. The windows are articulated vertically by brick pilasters with simple stone plinths and capitals. A wide stone band separates the second and third stories.

The third floor windows have classical stone surrounds with the same system of fenestration and pilaster design as the second floor.

The fourth story has rectangular windows set in brick arches. The arches are accented by a thin extrados in stone. The arches have stone keystones. The arches spring from brick pilasters and pilasters also divide the windows. The pilasters have Ionic stone capitals. The pilasters and keystones support a simple entablature. Above the entablature is a cornice of modillions and dentils. The pediments of the roof also carry the modillion and dentil motifs into the raking cornice.

8 SIGNIFICANCE

PERIOD	AF	REAS OF SIGNIFICANCE CH	IECK AND JUSTIFY BELOW	
PREHISTORIC	ARCHEOLOGY-PREHISTORIC	COMMUNITY PLANNING	LANDSCAPE ARCHITECTURE	RELIGION
1400-1499	ARCHEOLOGY-HISTORIC	CONSERVATION	LAW	SCIENCE
1500-1599	AGRICULTURE	ECONOMICS	LITERATURE	SCULPTURE
1600-1699		EDUCATION	MILITARY	SOCIAL/HUMANITARIAN
1700-1799	ART	ENGINEERING	MUSIC	THEATER
1800-1899	COMMERCE	EXPLORATION/SETTLEMENT	PHILOSOPHY	TRANSPORTATION
_ X ¥900-	COMMUNICATIONS	LINDUSTRY NVENTION	POLITICS/GOVERNMENT	OTHER (SPECIFY)
SPECIFIC DAT	ES 1900-1901	BUILDER/ARC	HITECT Kenneth McDon	ald, Sr.

STATEMENT OF SIGNIFICANCE

The Jefferson County Courthouse Annex is significant as an important part of the Jefferson County government complex. The structure, in the Neo-Georgian style, is the work of the prominent Louisville architect, Kenneth McDonald.

After the 1891 constitutional revision of the Cicuit Court system, Fiscal Court decided to erect an annex immediately accessible to the courthouse to accomodate the new system. The annex originally contained a courtroom on the first and fourth floors and offices. The building served the county's court system until 1977 when it moved to the new Hall of Justice.

Kenneth McDonald, architect of the building, was a partner in the prominent regional firm of the McDonald Brothers(1874-1896). The McDonald Brothers firm was one of the most prolific designers of public buildings in the South after the Civil War. After the firm's dissolution, Kenneth McDonald practiced alone until 1901. His major works during the period include the Gaulbert Building and the Kentucky Title Company Building (both destroyed), the Rossmore Apartments (National Register), and the Walnut Street Baptist Church (National Register, Old Louisville).

The Annex is a transition from the Richardsonian structures designed by the McDonald Brothers in the late 1880's and early 90's to the classical influences of the American Renaissance. The classical styles were used extensively by McDonald in his later partnership with William J. Dodd (see National Register form for the Western Branch Library, December 6,1975).

The Jefferson County Courthouse Annex is an excellent example of the Neo-Georgian style and is an important work of a prominent Louisville architect. The structure is stylistically a handsome complement to the Greek Revival, Jefferson County Courthouse.

9 MAJOR BIBLIOGRAPHICAL REFERENCES

"Building Activity." The (Louisville) Courier-Journal. 23 December 1900.

Fiscal Court Minute Book (1) 1886-1900, Jefferson County Fiscal Court.

Hedgepeth, Marty. Unpublished thesis material on Kenneth MacDonald. (continued)

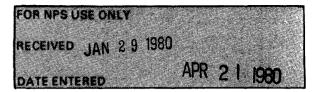
10 GEOGRAPHICAL DATA

ACREAGE NOT VERIFIED

ACREAGE OF NOMINATED PROPERTY less than one acre UTM REFERENCES A 1.6 6 0.8 5.4.0 ZONE EASTING ZONE C D VERBAL BOUNDARY DESCRIPTION City of Louisville Block14 E Lot 2 LIST ALL STATES AND COUNTIES FOR PROPERTIES OVERLAPPING STATE OR COUNTY BOUNDARIES STATE CODE CODE COUNTY CODE COUNTY CODE STATE **T**FORM PREPARED BY NAME / TITLE Marty Poynter Hedgepeth Research Director DATE ORGANIZATION Historic Landmarks and Preservation Districts Commission July STREET & NUMBER TELEPHONE 727 West Main Street 502-587-3501 CITY OR TOWN STATE Louisville Kentucky **2**STATE HISTORIC PRESERVATION OFFICER CERTIFICATION THE EVALUATED SIGNIFICANCE OF THIS PROPERTY WITHIN THE STATE IS: NATIONAL ____ STATE_ LOCAL As the designated State Historic Preservation Officer for the National Historic Preservation Act of 1966 (Public Law 89-665), 1 hereby nominate this property for inclusion in the National Begister and certify that it has been avaluated according to the criteria and procedures set forth by the National Park Service. STATE HISTORIC PRESERVATION OFFICER SIGNATURE DATE TITLE FOR NPS USE ONLY I HEREBY CERTITY THAT THIS PROPERTY IS INCLUDED IN THE NATIONAL REGISTER DATE OLOCY AND HISTORIC P (Comparison a fille) o DATE ristin O connell OF THE NATIONAL REGISTER

UNITED STATES DEPARTMENT OF THE INTERIOR NATIONAL PARK SERVICE

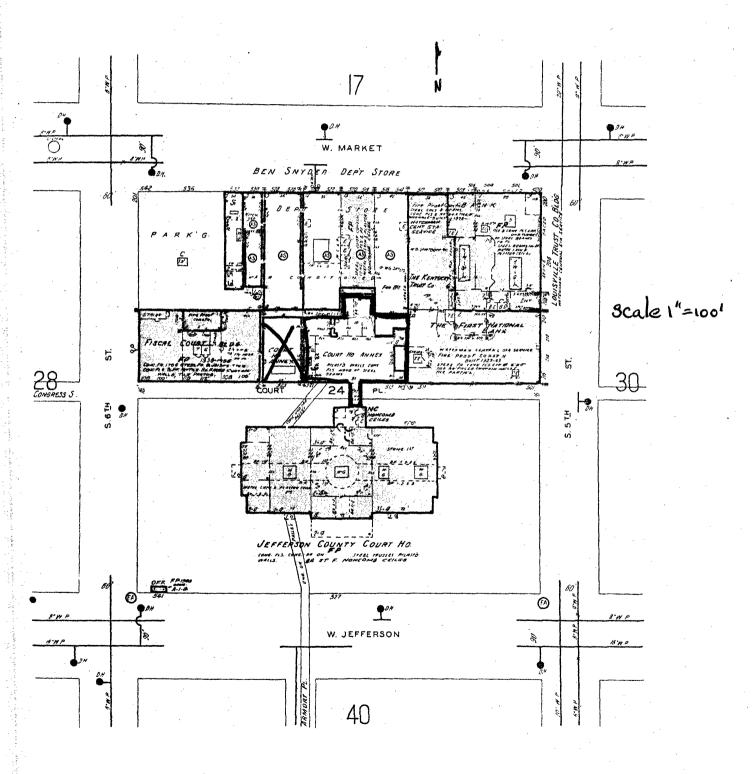
NATIONAL REGISTER OF HISTORIC PLACES INVENTORY -- NOMINATION FORM



Jefferson	County Courthou	use		•
CONTINUATION SHEET	ITEN	9 M NUMBER	PAGE	2

Jefferson County Archives and Records, "A Concept for the Jefferson County's Downtown Government Center." Unpublished manuscript, no date.

Western Branch Library, National Register of Historic Places Form, entered December 6, 1975.



SCALE OF FEET COPYRIGHT SANBORN MAP COMPANY, INC

Jefferson County Courthouse Annex 517 Court Place Louisville, Jefferson, Ky. Sanborn Map Co.(1972)

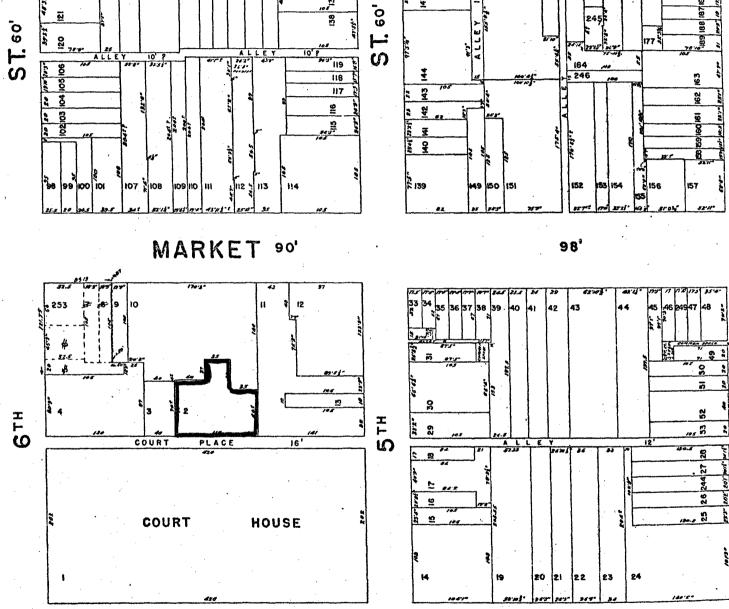
Philadelphia, Pennsylvania

Map 2. Sanborn Map

APR

2 1 1989 JAN 2 9 1980

JEFFERSON



MAIN

29/130

lest

49.36

(36)

22.2

 DRAWN TH

2416 246

17.4

26:55

 £ 122

ş

Jefferson County Courthouse Annex 517 Court Place Louisville, Jefferson, Kentucky Jefferson County Real Estate Atlas

Map 3. JAN 2 9 1980