Form No. 10-300 REV. (9/77)	Notify: Senators:	Ted Stevens/Mike	Gravel Congress	sman: Don Youn
	S DEPARTMENT OF THE IN	TERIOR FORN	PS USE ONIAY 2 8 1979	
N.	ATIONAL PARK SERVICE PHO	1677248		'
NATIONAL REG	SISTER OF HISTORI	C PLACES RECEI	ved O(т 16 1979
INVENTOR	Y NOMINATION	FORM DATE	ENTERED	
SEE	INSTRUCTIONS IN HOW T			3
1 NAME	TITE ALL ENTRIES 1	CONFLETE AFFLICABL	LE SECTIONS	
HISTORIC				
	hatanika Gold Camp (Al			
AND/OR COMMON	Chatanika Gold Dreds Refining and Mining	ging Camp of the Un Company	ited States Smelti	ng,
2 LOCATIO	N ARTG			
STREET & NUMBER	ile 27 3/4 Steese Highw			
CITY, TOWN	Tie 2/ J/4 Bleese High	/ay	NOT FOR PUBLICATION CONGRESSIONAL DISTR	IICT
Ŧ	eirban ks	VICINITY OF ANTIQUES	Alaska, A	
STATE	laska	CODE Fairl	COUNTY Danks Division	090
3 CLASSIFI			**************************************	
CATEGORY	OWNERSHIP	STATUS	PRES	ENT USE
DISTRICT	PUBLIC	XOCCUPIED	AGRICULTURE	MUSEUM
_XBUILDING(S) STRUCTURE	X PRIVATE	UNOCCUPIED	X_COMMERCIAL	PARK
SITE	BOTH PUBLIC ACQUISITION	WORK IN PROGRESS ACCESSIBLE	EDUCATIONAL ENTERTAINMENT	X_PRIVATE RESIDENC
OBJECT	_IN PROCESS	XYES: RESTRICTED	GOVERNMENT	RELIGIOUS
	BEING CONSIDERED	YES: UNRESTRICTED	INDUSTRIAL	_TRANSPORTATION
		NO	MILITARY	OTHER:
4 OWNER C	F PROPERTY	÷.	Programme Contract of the	· .
NAME Mr. an	d Mrs. Robert Galeoto	Algeria Joseph C.	owith, the exercise of the	
STREET & NUMBER S.R. B	ox 20671		ŧ	
сіту, тоwn Fairbai	nks X	VICINITY OF	STATE Alaska 99	701
5 LOCATIO	N OF LEGAL DESCR			
COURTHOUSE,			2072	
REGISTRY OF DEED STREET & NUMBER			907) 452-1541	
CITY, TOWN	522 Fifth Aven	.ue	STATE F	
F	airbanks		Alaska 9	701
6 REPRESE	NTATION IN EXIST	ING SURVEYS		
τίτιε Α.	laska Heritage Resource	s Survey (AHRS)	(907) 274-4676	
DATE 30	0 June 1974	FEDERAL X	STATECOUNTYLOCAL	
DEPOSITORY FOR SURVEY RECORDS	Office of History & A	rchaeology, Alaska		
CITY TOWN	619 Warehouse Drivenchorage	, Nuite 210	STATE	
A			Alaska 99	501



EXCELLENT

 $\frac{X}{GOOD}$

__FAIR

CONDITION

__DETERIORATED
__RUINS
__UNEXPOSED

CHECK ONE

Xunaltered

CHECK ONE

XORIGINAL SITE

MOVED DATE

DESCRIBE THE PRESENT AND ORIGINAL (IF KNOWN) PHYSICAL APPEARANCE

Thirteen buildings are on the 49.061 acre Chatanika Gold Camp site. The buildings are set on a hill just off Mile 27.75 of the Steese Highway and above Cleary Creek. Five of the twelve structures standing are sided with corrugated galvanized steel and were built by the Fairbanks Exploration Company in 1925. The remainder, frame structures, were built at undetermined times, but thought to have been constructed prior to the establishment of the Fairbanks Exploration Company camp.

The largest buildings at the camp are the 36-man bunkhouse/mess hall, and the 52-man bunkhouse. Each is two stories high, rectangular, and covered with corrugated galvanized steel. The 36-man bunkhouse/mess hall measures 36 by 72 feet. The mess hall is now a restaurant and bar. The eight-foot long wood-burning cook stove is still in the kitchen, and the original tables, benches and chairs are used. The 52-man bunkhouse measures 31 by 60 feet with an adjoining wing on the northwest side that measures 26 by 16 feet. Other camp buildings of corrugated steel include the blacksmith shop, boiler house, and garage. The former blacksmith shop is now adapted for use as an arts and crafts store. Three storage sheds, two cabins, and the mining office are all one-room wood frame buildings, believed to be older than the metal structures.

Around the site old mining equipment, tools and other objects of historic interest can be found. Behind the site, to the north, are remnants of the Davidson Ditch that was also constructed by the Fairbanks Exploration Company. (The ditch is pending entry on the National Register of Historic Places.)

The galvanized steel structures are in good condition. The conditions of the wood structures vary. Of them, the mining office is in the best shape.

A site plan further describing the structure is attached.

PERIOD AREAS OF SIGNIFICANCE CHECK AND JUSTIFY BEL				
PREHISTORIC	ARCHEOLOGY-PREHISTORIC	COMMUNITY PLANNING	LANDSCAPE ARCHITECTURE	RELIGION
1400-1499ARCHEOLOGY-HISTORIC		CONSERVATION	LAW	SCIENCE
1500-1599AGRICULTURE		ECONOMICS	LITERATURE	SCULPTURE
1600-1699ARCHITECTURE		EDUCATION	MILITARY	SOCIAL/HUMANITARIAN
1700-1799ART		ENGINEERING	MUSIC	THEATER
1800-1899COMMERCE		EXPLORATION/SETTLEMENT	PHILOSOPHY	TRANSPORTATION
X_{1900} COMMUNICATIONS		X_INDUSTRY	POLITICS/GOVERNMENT	OTHER (SPECIFY)
		INVENTION		
SPECIFIC DATES 1925-1959 BUILDER/ARCHITECT Fairbanks Exploration Company				

STATEMENT OF SIGNIFICANCE

Chatanika Gold Camp was the base camp of the largest gold dredging operation in the Fairbanks mining region. The five remaining corrugated galvanized steel buildings were constructed in 1925 by the Fairbanks Exploration Company, later the U.S. Smelting, Refining, and Mining Company, that was one of the largest gold dredging operations in Alaska during the 1930's. The other standing buildings at the site are frame structures that, although used by the company, are believed to have been built before 1925. The twelve remaining buildings at the camp are owned by Mr. & Mrs. Robert Galeoto who have renovated two buildings and are interested in repairing and using the others. At present, they operate a restaurant and bar in the old mess hall and rent out rooms in the 36-man bunkhouse/mess hall building. The former blacksmith shop is an arts and crafts store. Alaska Gold Company, formerly the U.S. Smelting, Refining and Mining Company, holds the subsurface rights.

HISTORIC BACKGROUND

Placer gold was discovered in the interior of Alaska by Felix Pedro in 1902. Other discoveries in that region followed. Prior to 1923, however, the placer gold deposits in the Fairbanks Mining District were only tapped by sluicing and drift mining. To extract the gold in large paying quantities more sophisticated machinery was needed. The cost to ship and maintain dredging machinery was prohibitive. A reliable water supply and cheap source of power also had to be found. Construction of the Alaska Railroad, 1915-1923, connected the interior with a year-round ice-free port, and facilitated mining in the Nenana coal fields. These two developments cleared the way for dredging operations to begin in the Fairbanks region.

During the early 1920's one company, the Fairbanks Exploration Company (FEC) acquired the Hammond Consolidated Gold Fields that included holdings on Cleary, Fairbanks, Goldstream and Ester Creeks around the town of Fairbanks. More tracts were acquired by the FEC in 1926, and a year later the company became the largest holder of mining claims in the Fairbanks District. In 1925 the FEC tested these creeks, built Chatanika Gold Camp between the mining boom towns of Chatanika and Cleary, and began work on the 72-mile long Davidson Ditch, an engineering feat that was constructed between 1924 and 1928 to insure a water supply for the mining operations. The Chatanika camp was the base for company operations in the rich placer region. Five structures built by the company in 1925 still stand.

9 MAJOR BIBLIOGRAPHICAL REFERENCES

(See Attached Sheet)

10 GEOGRAPHICA	40 061 aan	es UIM NU I	
acreage of nominated pr quadrangle name <u>Lí</u>	UPERIT		DRANGLE SCALE 1:63,360
UTM REFERENCES		,	
A 0.6 4 7.7 7.2 ZONE EASTING	21.5 7.2 2.0 9.5 0 NORTHING	B 0, 6 4 7, 7	71010 712 210 81715
c 0,6 4 7,7 9,7		DOL6 41717	81715 712 210 51215
E[0,6] [4] 7, 7 4, 0	0,0 7,2 2,0 7,7,5	F 0,6 47,7	41215 712 210 91010
G[0,6] [4] 7, 7 3, 0	0,0 7,2 2,0 9,7,5	H 016 4717	41010 712 211 11215
VERBAL BOUNDARY DE	SCRIPTION	,	- '
the claim known	included in U.S. Mine n a No. 12 Below, 3rd	Tier.	
LIST ALL STATES A	AND COUNTIES FOR PROPERTI	ES OVERLAPPING STATE	OR COUNTY BOUNDARIES
STATE	CODE.	COUNTY	CODE
STATE	CODE	COUNTY	CODE
organization Alaska Div	ufman, Alaska Conserv		DATE 16 July 1978
STREET & NUMBER			TELEPHONE
	a Creek ACAC, Box 739	58 Radi	o Fairbanks, 452-1166
city or town Fairbanks			state Bonanza Creek 7554 Alaska 99701
12 STATE HISTOR			
,	VALUATED SIGNIFICANCE OF T STATI		LOCAL
NATIONAL	SIAII	<u></u>	LOCAL
hereby nominate this property	y for inclusion in the National R th by the National Park Service.	egister and certify that it h	n Act of 1966 (Public Law 89-665), I has been evaluated according to the
STATE HISTORIC PRESERVATIO	N OFFICER SIGNATURE WILL	en Sharah	la
TITLE SHPO	•		DATE 3/19/79
FOR NPS USE ONLY I HEREBY CERTIFY THAT T	HIS PROPERTY SINCLUDED	N THE NATIONAL REGIST	TER
Julia Cal	al Shull		DATE/0-/6-79
ATTEST: W. Com	ONAD REGISTER		DATE AT \$16 1979
A CHIEF OF REGISTRATIO	NC		~~····

Form No. 10-300a (Hev. 10-74)

UNITED STATES DEPARTMENT OF THE INTERIOR NATIONAL PARK SERVICE

NATIONAL REGISTER OF HISTORIC PLACES INVENTORY -- NOMINATION FORM

RECEIVED MAR 2 8 1979
OCT | 6 1979

Chatanika Gold Camp (AHRS NO. LIV-023)

CONTINUATION SHEET

ITEM NUMBER

PAGE 1 of

The three years prior to 1928 were spent preparing tracts for dredging. First surface vegetation was removed, then the overburden thawed and deposed of, and finally the frost in the gravel was removed. During 1928 the company built three dredges, two on Goldstream Creek and one near the Chatanika camp, the ditch was completed, and dredging began. By 1931 the FEC was the largest dredging operation in Alaska.

The company continued to expand. More tracts were acquired in 1933 on English Creek (a tributary of Goldstream Creek) and at Ester. In 1934 the company reorganized as the U.S. Smelting, Refining and Mining Company. The FEC became the Fairbanks Exploring Department of the company. Dredging operations expanded to the Ester region west of Fairbanks in 1936.

The U.S. Geological Survey report on mining in Alaska in 1937 noted that U.S. Smelting, Refining and Mining was the only large company dredging in the Fairbanks district. That same year the company acquired claims on Pedro Creek and purchased the Tanana Valley Gold Dredging Company that had operated on the Fish Creek drainages. By 1940 U.S. Smelting, Refining and Mining Company was operating eight dredges in the Fairbanks district.

Operations continued during World War II, and in 1946 the company was listed among the largest dredging operations in the United States. Rising labor and maintenance costs combined with the fixed price of gold at \$35/ounce led to greatly reduced operations after the war. Finally in the late 1950's the mining operation shut down. The Chatanika camp had continued to be the company's base for operations north of Fairbanks. When the company discontinued dredging the camp was closed. Over the years no new buildings were added and little modification of the original structures was done.

Today the U.S. Smelting, Refining and Mining Company is known as the Alaska Gold Company. It continues to hold titles to the subsurface rights. The 49.061 acre campsite was purchased in 1976 by Mr. and Mrs. Robert Galeoto. To date, they have renovated two of the structures at the site.

UNITED STATES DEPARTMENT OF THE INTERIOR NATIONAL PARK SERVICE

NATIONAL REGISTER OF HISTORIC PLACES INVENTORY -- NOMINATION FORM

FOR NPS USE ONLY

RECEIVED MAR 2 8 1979

OCT | 6 1979

Chatanika Gold Camp

(AHRS NO. LIV-023)

CONTINUATION SHEET

ITEM NUMBER 9 PAGE 1 of 1

Bain, H. Foster

ALASKA'S MINERALS AS A BASIS FOR INDUSTRY. Information Circular 7379, U.S. Geological Survey. Carbon copy in the Anchorage office, Alaska.

Bauman, Margaret

They're Mining for Diners at Old Chatanuka Camp. ALASKA INDUSTRY (August), 34ff.

Cook, Nancy

1976 Cleary. THE ALASKA JOURNAL V1:2 (Winter), 106-112.

Kaufman, John S.

1978 Fox Historic Inventory Project Report, Bonanza Creek Youth Conservation Corps Camp. Copy in Alaska Division of Parks files, Anchorage.

Moffit, F.H., et. alii

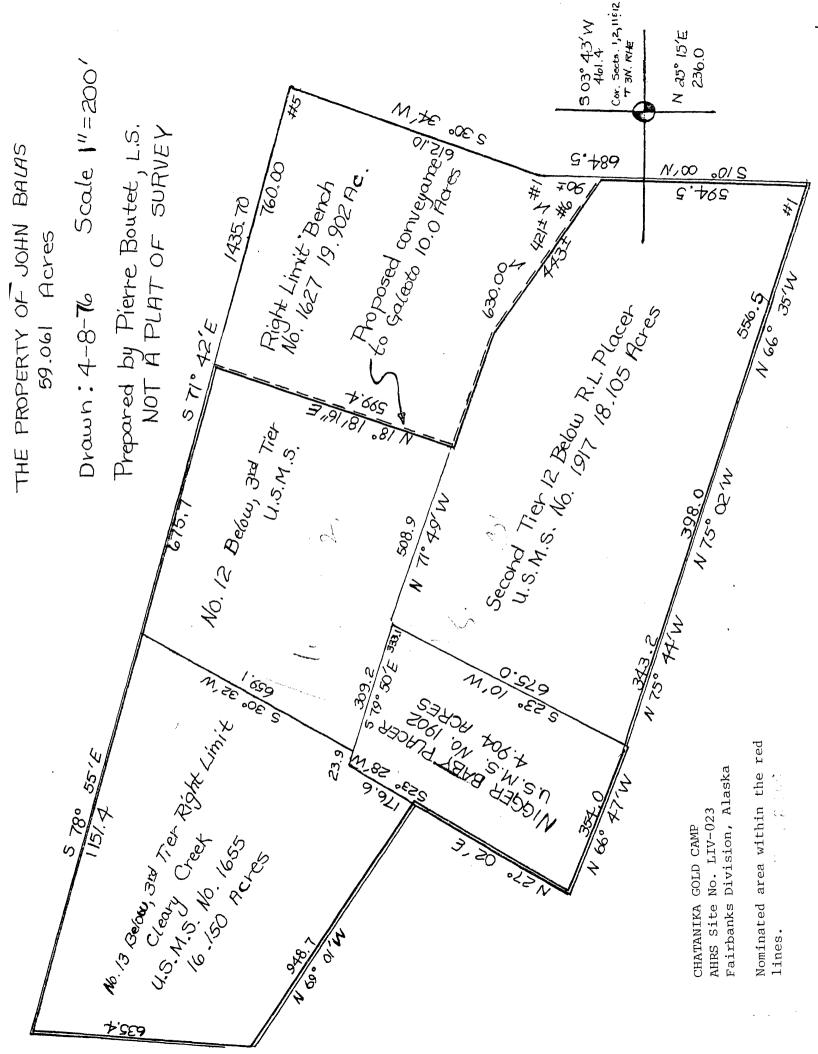
MINERAL RESOURCES OF ALASKA IN 1925. U.S. Geological Survey Bulletin 792. Government Printing Office, Washington, D.C.

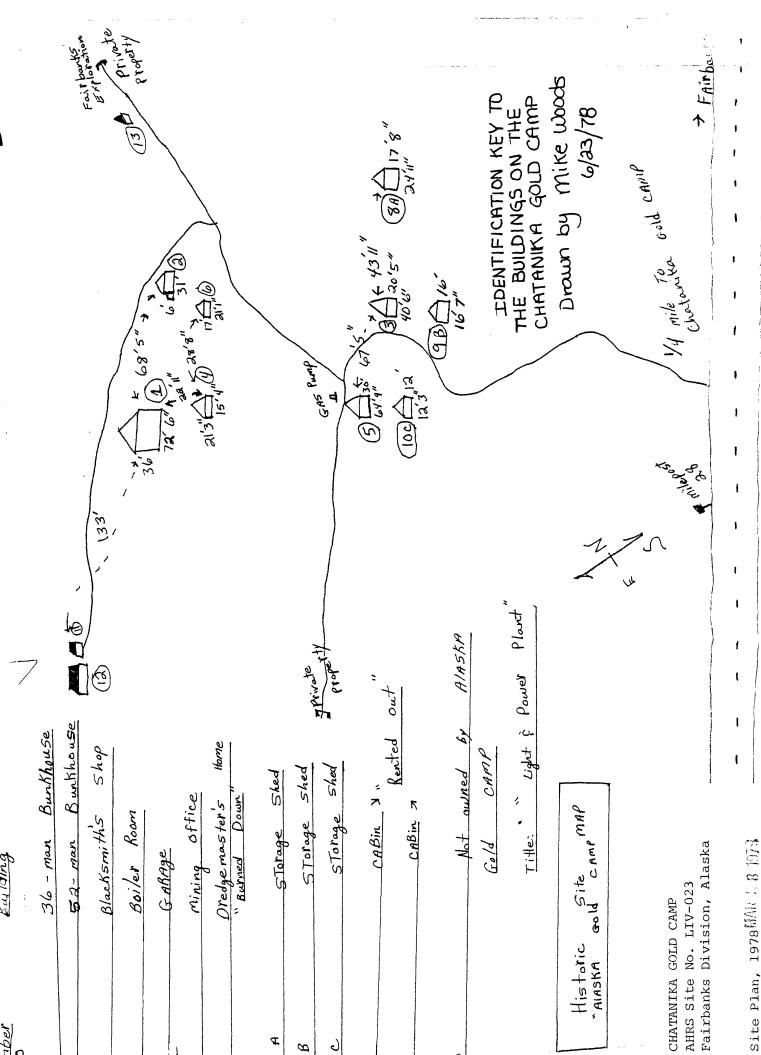
Smith, Philip S., et. alii

MINERAL RESOURCES OF ALASKA IN 1928. U.S. Geological Survey Bulletin 813. Government Printing Office, Washington, D.C.

Smith, Philip S. and J.B. Mertie

MINERAL RESOURCES OF ALASKA IN 1937. U.S. Geological Survey Bulletin 910. Government Printing Office, Washington, D.C.

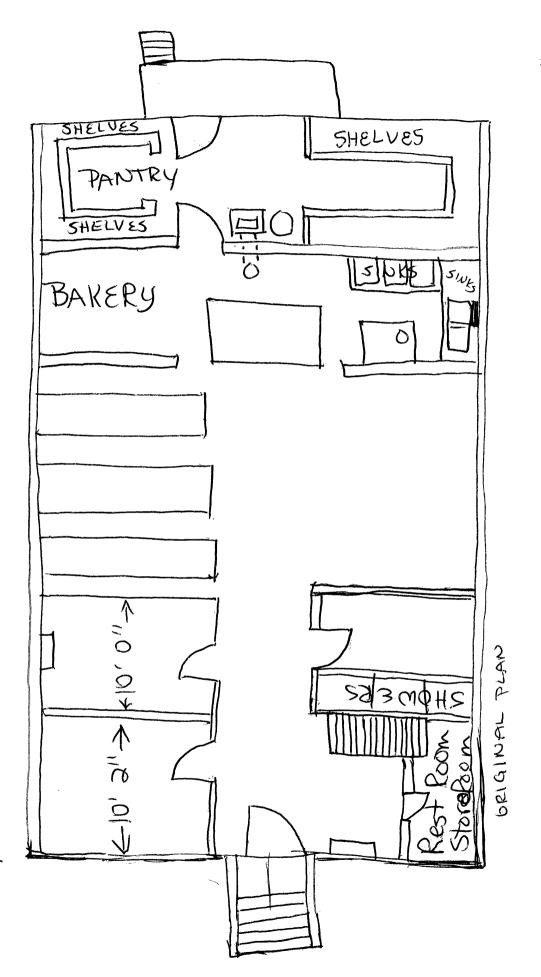




STEESE

Highway

JE .



Alook & Journaghion PLANE FOR YS MAN WESS and BUNKHOWS E FOR CHATANIKA DATE 12-24-41 SCALE 14"=1'-0"

