UNITED STATES DEPARTMENT OF THE INTERIOR NATIONAL PARK SERVICE

NATIONAL REGISTER OF HISTORIC PLACES INVENTORY -- NOMINATION FORM

FOR NPS USE ONLY

RECEIVED & SEP 1879

OCT 2 6 1979

DATE ENTERED

SEE II	TYPE ALL ENTRIES			
1 NAME				
HISTORIC MOUNT	ř			
	Pleasant Commercial H	Historic District		
AND/OR COMMON				And the second s
	. 1, 6 06	~ 1 1 mg 11	7.	
2 LOCATION	le, 5. 89 e	and UT 11	Q	
STREET & NUMBER			(see map)	
2 B1	ocks of W. Main St.,	1 Block of S. Sta		
city, town Mour	nt Pleasant	. VICINITY OF	congressional distri 01	ICT
STATE		CODE	COUNTY	CODE
Utah		049	Sanpete	039
3 CLASSIFIC	ATION			•
CATEGORY	OWNERSHIP	STATUS	PRESI	ENT USE
_XDISTRICT	PUBLIC	XOCCUPIED	AGRICULTURE	MUSEUM
BUILDING(S)	PRIVATE	UNOCCUPIED	X_COMMERCIAL	PARK
STRUCTURE	<u>X</u> вотн	WORK IN PROGRESS	EDUCATIONAL	PRIVATE RESIDENCE
SITE	PUBLIC ACQUISITION	ACCESSIBLE	ENTERTAINMENT	RELIGIOUS
OBJECT	IN PROCESS	XYES: RESTRICTED	X_GOVERNMENT	SCIENTIFIC
	BEING CONSIDERED	YES: UNRESTRICTED	INDUSTRIAL	TRANSPORTATION
		NO	MILITARY	OTHER:
	ciple Ownership			
STREET & NUMBER				
CITY, TOWN	and the second s	The second secon	STATE	
		VICINITY OF		
5 LOCATION	OF LEGAL DESCR	RIPTION		
COURTHOUSE,				
REGISTRY OF DEEDS,	TC. Sanpete County Re	ecorder's Office		
STREET & NUMBER	Sanpete County Co	ourthouse		
CITY, TOWN	Manti		state Utah 8	4642
6 REPRESEN	TATION IN EXIST	ING SURVEYS		
TÎTLE				
	Historic Sites Surve	э у		
DATE June	± 1978	FEDERAL	XSTATECOUNTYLOCAL	
DEPOSITORY FOR				
	Jtah State Historical	a .		
		bociety	state Utah	
	Salt Lake City		Utan	



CONDITION

CHECK ONE

CHECK ONE

EXCELLENT XGOOD

__DETERIORATED __RUINS

XUNALTERED XALTERED

XORIGINAL SITE

__UNEXPOSED __FAIR

___MOVED

DESCRIBE THE PRESENT AND ORIGINAL (IF KNOWN) PHYSICAL APPEARANCE

ARCHITECTURAL DESCRIPTION:

The Mt. Pleasant Historic Commercial District comprises 44 commercial buildings, 32 of which are considered architecturally or historically significant. The buildings date from 1875 through the late 1930s, but only a few have undergone major alterations. The district is located in the center of Mt. Pleasant, a rural community with a population of 1,300 (compared with a population high of 3,200 in 1910) and consists of both sides of a two block length of West Main Street and the west side of one-and-a-half blocks of South State Street. The L-shaped district encompasses the entirety of the town's historic commercial business district. Residential neighborhoods surround the district. To the east is the old L.D.S. church block and to the south one block is the campus of Wasatch Academy, a National Register Historic District. The district is situated on slightly terraced terrain along the foot of the western slope of the Wasatch Mountains. Because of its location in a flood plain, the business district has been ravaged by three major floods.

Laid out roughly according to Mormon leader Brigham Young's adaptation of Joseph Smith's "Plan for the City of Zion" (intended for Independence. Missouri, in 1833), Mt. Pleasant has a strictly gridded street system which is oriented to the cardinal points of the compass. Main Street is the town's major east-west axis while State Street is the primary north-south axis and is also the old state road, Utah's main thoroughfare for more than 120 years. The intersection of Main and State has historically been the heart of town and is the center and pivot point of the historic district.

The commercial buildings in the district all face either Main or State Street. They generally exist in clusters, each containing several stores which are either connected at the sides by party walls or abut, side-to-side, against adjoining buildings. Due to this contiguous row arrangement, the fronts of the stores form flush, relatively unbroken planes which are relieved by the various styles, materials and heights of the storefronts. Some of the buildings are freestanding but these generally maintain the facade line established along the sidewalk by the clusters of connected stores.

Several types, styles and periods of architecture are represented in the district. The oldest building, Liberal Hall (#29), built in 1857, is the only significant gabled structure and displays subtle Greek Revival influences. Many brick vernacular stores exist but do not show much variation in design despite having been erected over a thirty-year period. Among the more picturesque buildings are those with storefronts reflecting Victorian decorative vocabularies. The Sanpete County Co-op (#01), built in 1888, is the most competently designed and best preserved of the early Victorian-influenced type. The stores on the north side of Main between State and 100 West were built immediately after the fire of 1898. In this group strong Richardsonian Romanesque elements are apparent, particularly in the North Sanpete Bank (1899, #18) and Wasatch Block (1899, #15) which feature round-arched window bays and rusticated stone and brick work. Other notable

NATIONAL REGISTER OF HISTORIC PLACES INVENTORY -- NOMINATION FORM

FOR HCRS USE ONLY
RECEIVED 6 SEP 1979

OCT 2 6 1979

DATE ENTERED

CONTINUATION SHEET

ITEM NUMBER 7

PAGE 2

Victorian facades include the Palace Pharmacy (1899, #20) and Ericksen's Meat and Grocery (1892, #31). Several other storefronts are less active in terms of their design but nevertheless partake of the picturesque movement with corbeled cornices, segmentally arched bays, brackets, dentils and pinnacles. Typical of this more restrained group are the Lundberg Block (1888, #21), Telephone Building (1899), Passtime Billiard Parlor (1899, #22) and Lamont Building (1899, #05). There are a few metal-clad storefronts in the district, the most impressive of which is the classically-oriented Jacob's Mortuary (c. 1910, #45). Two buildings, the Fairview Bank and the City Hall (#32 and #27), were built in the late 1930s, and reflect the more austere forms and colors of the International Style. Many buildings are plain or simply nondescript as to style, yet relate in scale, proportions, materials, color and overall quality to the more decorative buildings and are thus important as contributory structures.

The diversity of building designs and quality evident in the 32 significant structures suggests the presence of a variety of designers and craftsmen. While many facades are unique, others appear to have a close familial relationship to other buildings in the district. For example, the 0. M. Aldrich and Sons store (#02) and the Mt. Pleasant Commercial and Savings Bank (#04) were likely designed by the same person and built at the same time. The same designer probably also did buildings #5, 11, 15, 18 and 20 as they also feature closely related decorative elements. Due to the paucity of good records, the architects, designers and builders of specific buildings are not presently known. Mt. Pleasant's major designers and builders are discussed in the Statement of Significance.

As the district's structures were built during different periods and by a variety of hands, there is considerable diversity in materials and craftsmanship among the buildings. The earliest buildings have superstructures of adobe. Although the majority of the later structures appear to have load-bearing walls of brick, many, including the impressive Wasatch Block, are adobe structures with veneers of brick or stone. For the most part, the buildings are in good condition throughout the district. Those retained following the 1898 fire were eventually rebuilt in the contemporary styles of their times.

Of considerable visual interest are the many polychromes color schemes and the decorative masonry work evident in many of the post-fire facades. Stone and bricks of various types and colors were imported to accomplish the picturesque purposes of the unknown designer.

Of the 44 buildings located in the historic district, 12 are considered non-conforming intrusions. These are mostly older buildings which have lost their historic characters through remodeling, or newer buildings which are

FHR-8-300A (11/78)

UNITED STATES DEPARTMENT OF THE INTERIOR HERITAGE CONSERVATION AND RECREATION SERVICE

NATIONAL REGISTER OF HISTORIC PLACES INVENTORY -- NOMINATION FORM

FOR HCRS USE ONLY

RECEIVED 6 SEP 1979

OCT 2 6 1979

DATE ENTERED

CONTINUATION SHEET

ITEM NUMBER 7

PAGE 3

incompatible in design and feeling to the significant older structures. It should be noted, however, that nearly all of the intrusions conform in scale, proportion and often materials but are non-conforming as to color, decoration and design quality. The Dairy Freeze (1951, #24) and First Security Bank (1972, #07) are considered the least compatible.

Mt. Pleasant's relative poverty over the past several decades has indirectly protected many of the significant buildings from severe alteration or demolition. Many buildings are remarkably intact and some have experienced no alteration, excepting maintenance, since initial construction. A minor economic surge has recently resulted in the demolition of some of the best structures in the district (#35 and #36). At the same time, greater awareness as to the potential of historic building reuse has also resulted in some restoration activity. The storefronts of Jacob's Mortuary and Ericksen's Meat and Grocery have recently undergone sensitive renovations.

PERIOD	AF	REAS OF SIGNIFICANCE CH	ECK AND JUSTIFY BELOW	
PREHISTORIC	ARCHEOLOGY-PREHISTORIC	COMMUNITY PLANNING	LANDSCAPE ARCHITECTURE	RELIGION
1400-1499	ARCHEOLOGY-HISTORIC	CONSERVATION	LAW	SCIENCE
1500-1599	AGRICULTURE	ECONOMICS	LITERATURE	SCULPTURE
1600-1699	XARCHITECTURE	EDUCATION	MILITARY	_SOCIAL/HUMANITARIAN
1700-1799	ART	ENGINEERING	MUSIC	THEATER
<u>X</u> 1800-1899	Xcommerce	EXPLORATION/SETTLEMENT	PHILOSOPHY	TRANSPORTATION
<u>X</u> 1900-	COMMUNICATIONS	INDUSTRY	POLITICS/GOVERNMENT	_OTHER (SPECIFY)
	Control Control Control	INVENTION	100 PC Color par	<i>;</i> *
SPECIFIC DAT	ES 1875-present	BUILDER/ARCH	HITECT Several	

1875-present

BUILDER/ARCHITECT Several

STATEMENT OF SIGNIFICANCE

Lagran i Galli SDCI - . . The Mount Pleasant Historic Commercial District is important because its well preserved, architecturally significant commercial buildings are a fascinating documentary record of the commercial vigor of rural Utah in the decades from 1890 to 1910.

HISTORY

Mt. Pleasant, Utah, located 100 miles south of Salt Lake City, was initially settled in early 1852 by veteran Mormon pioneers from Manti, established in 1849 as the first Mormon settlement in the expansive San Pitch Valley of central Utah. Led by Madison D. Hambleton who erected a sawmill and built several wood cabins, the settlement of Hambleton was abandoned in 1853 due to attacks from local Indians. The Indians burned the first fort but in 1859 the old townsite was resettled by Mormon converts who had emigrated from Denmark and colonized Fort Ephraim, Utah. Upon arrival at the site of the charred ruins of Hambleton, the colonists surveyed the city, laid out city blocks and farming land and commenced construction of an adobe and stone fort. Gradually, as Indian hostilities decreased, settlers began erecting log and adobe homes outside the fort on property which they had obtained by drawing lots.

The Black Hawk War of the mid-1860s brought new threats to the settlers of Hambleton, by then renamed Pleasant Creek and later called Mt. Pleasant. As a result, in 1866 a new fort was built directly north of the old one. A third fort, which was to have completely enclosed the surveyed town, was started but never completed as hostilities between white settlers and Indians were ended by treaty in 1872. The treaty was signed at the home of Bishop William S. Seeley, one of the original settles of Mt. Pleasant.

The Seeley Home (still extant) and the west walls of the two earliest forts were built along State Street, the major north-south axis through Mt. Pleasant. The primary east-west axis was Main Street which ran along the south wall of the first fort. Although all commercial enterprises were contained within the forts for many years, stores were gradually built outside of the forts along State and Main Streets. The earliest businesses not affiliated with the the Mormon Church's cooperative system were privately operated out of houses. The first commercial stores were built during the quiet years between the various Indian wars.

Mt. Pleasant's first bona fide commercial structure was a small log building on Main Street which housed a co-op store. Built in 1867, it was followed by the rival Gentile Co-op which, in 1871, was also built on Main Street. The Post Office, built in 1872, the Liberal Hall, erected in 1875 (the oldest structure in the district) and the Rolph Dry Goods Store, built in

MAIOR BIBLIOGRAPHICAL REFERENCES Tax card photographs, Sanpete County Courthouse, Manti. 2. Sanborn maps for Mt. Pleasant, 1892, 1898, 1908, 1925. William Mulder, "Scandinavian Saga," in Helen Papanikolas, ed., The Peoples of Utah 3. (Salt Lake City, 1976). 4. These Our Fathers, A Centennial History of Sanpete County, 1849-1947 (Springville, Utah, 1947). William H. Lever, History of Sannete and Emery Counties (Ooden 10GEOGRAPHICAL DATA ACREAGE OF NOMINATED PROPERTY 12 square acres QUADRANGLE NAME Mt. Pleasant QUADRANGLE SCALE 1:24000 UTM REFERENCES 4 6, 0 9, 4, 0 413 717 41310 A 1 1 2 | 14 6 0 0 6 7 0 4, 3, 7, 7, 4, 4, 0 ZONE FASTING NORTHING 61 01 41 0 4 61 0 81 51 0 413 VERBAL BOUNDARY DESCRIPTION BEG SW cor property #1 (Sanpete Co-op); N 13 rods to NW cor property #1; E to NE cor lot 4 Block 29; S along W curb of State Street to SE cor property #45 (Jacobs' Mortuary); W to W boundary property #42; N to SW cor property (Ericksen's Meat); W to SW cor property #26; N to Beg. LIST ALL STATES AND COUNTIES FOR PROPERTIES OVERLAPPING STATE OR COUNTY BOUNDARIES STATE CODE COUNTY CODE CODE COUNTY CODE STATE FORM PREPARED BY NAME / TITLE Allen Roberts, Preservation Consultant DATE ORGANIZATION Historic Utah May 1978 STREET & NUMBER TELEPHONE 244 West 300 North 801-355-5926 CITY OR TOWN STATE Salt Lake City Utah 12 STATE HISTORIC PRESERVATION OFFICER CERTIFICATION THE EVALUATED SIGNIFICANCE OF THIS PROPERTY WITHIN THE STATE IS: NATIONAL ____ STATE X LOCAL_ As the designated State Historic Preservation Officer for the National Historic Preservation Act of 1966 (Public Law 89-665), I hereby nominate this property for inclusion in the National Register and certify that it has been evaluated according to the criteria and procedures set forth by the National Park Service. STATE HISTORIC PRESERVATION OFFICER SIGNATURE TITLE August 29, 1979 Melvin T. Smith, State Historic Preservation Officer FOR NPS USE ONLY I HEREBY CERTIFY THAT THIS PROPERTY IS INCLUDED IN THE NATIONAL REGISTER DATE KEEPER OF THE NATIONAL REGISTER ATTEST: enterof registration

NATIONAL REGISTER OF HISTORIC PLACES INVENTORY -- NOMINATION FORM

FOR HCRS USE ONLY
RECEIVED 6 SEP 1979
DATE ENTERED OCT 2 6 1979

CONTINUATION SHEET

ITEM NUMBER 8

PAGE 2

1879, were the next buildings to appear on Main Street. With the addition of the Peel House (a hotel), Rosenlof's Carpentry Shop, the Sanpete County Co-op, and the Lundberg Block in the 1880s and several other new stores after the arrival of the railroad in 1890, Main Street assumed the appearance of a thriving commercial street. This image was enhanced as the railroad built its depot and storehouses on West Main, making the street the major route to town from Moroni where a rail line had existed since 1884.

State Street, because of its role as the State Highway, experienced development which paralleled that of Main Street. Although limited as a business street because of the church block and forts occupying the east side of the street, the Telegraph and Photograph Office was built on State just south of Main in 1866, Zion's Cooperative Mercantile Institution (Z.C.M.I.) was built on State in 1869 and in following years several other business buildings and hotels were built up along this important traffic route.

Mt. Pleasant's economic base originally depended on its grain industry. Like other towns in the county, Mt. Pleasant grew from exporting its agricultural products to other areas in the "Mormon Corridor." After the coming of the transcontinental railroad to Utah in 1869, the demand for local products, including grain, furniture and other Mt. Pleasant goods decreased in the territorial marketplace as cheaper products could be obtained from other parts of the United States. The introduction in the 1880s of high quality sheep, particularly Merino and Rambouillet breeds, was a major factor in maintaining Sanpete County's economic position after the decline of its agricultural economy. Something of a community-based operation at first, the wool growing industry eventually came under the control of a few families. Much of Mt. Pleasant's commercial district was built up by a relatively small group of businessmen who had become wealthy through their investments in livestock.

Other industries also contributed to the growth of Mt. Pleasant's commercial district. Capitalizing on virgin timber forests in the nearby Wasatch Mountains, local men built several sawmills and did a good business exporting lumber, lath, shingles, mouldings and other finished wood products. Furniture manufacturing developed under the leadership of Frederick C. Jensen and became a small but important local craft industry. In early years, flour mills, creameries, general stores and similar businesses flourished in the territorial economy. Brick manufacturing was a regional export and had a special impact on the appearance of Mt. Pleasant's own buildings. As businessmen became wealthy, many invested in mining enterprises which brought moderate additional prosperity to some sectors of the community. During the period from the late 1880s through 1914 Mt. Pleasant's commercial district

NATIONAL REGISTER OF HISTORIC PLACES INVENTORY -- NOMINATION FORM

FOR HCRS USE ONLY
RECEIVED 6 SEP 1979

OCT 2 6 1979

3

DATE ENTERED

CONTINUATION SHEET

ITEM NUMBER 8 PAGE

took on an appearance of strength and economic well-being.

Mt. Pleasant decreased in population after 1920, a common experience throughout rural America. Tariff protection enabled two sectors of the local economy, wool and sugar, to remain healthy throughout the decade. But mechanization, a weakened market for other farm products, and the attractions of city life depleted the small towns of Sanpete County of many young people. Little change has occured in the district since the Great Depression of the 1930s. It reflects, in its present appearance, much of the historic character and feeling of its more prosperous years. The buildings erected in Mt. Pleasant's commercial district at the time of its greatest prosperity were designed and erected by local men who functioned as architect-builders. The principal figures responsible for the town's buildings were Albert Christiansen, Morten and Lars Rasmussen, the firm of Hastings and Brown, Martin and Nils Rosenlof, Rudolph Strom, Lars Gunderson and George Brand. None of these men had any formal architectural training.

Of this group of builders only George Brand could be described as an architect, but he regarded himself as a carpenter and building contractor. After coming to town in about 1892 to supervise construction of the Administration Building at Wasatch Academy, Brand thereafter designed and built many houses and commercial buildings in Mt. Pleasant. Born in Cincinatti, Ohio, in 1864, Brand resided in Mt. Pleasant until his death in 1938. He was considered "widely known, having constructed every public building in Mt. Pleasant since he came here."

Several of the stores in the historic district appear to have been designed by architects, and Richard C. Watkins, an architect from Provo who designed Mt. Pleasant's high school, was probably responsible for several. It is known that James Hansen, an architect who lived in Sanpete County, designed the railroad depot and the North Ward Church. He may also have been responsible for some of the town's commercial architecture. In any event, the varied designs of Mt. Pleasant's storefronts are ample evidence that many different minds and hands were involved in the growth of the business district. Many of the commercial structures in Mt. Pleasant are individually significant because of their integrity and excellence of design and workmanship. Several styles, ranging from vernacular to late Victorian, are present and utilize a wide range of materials, colors and decorative The significant buildings are marred by a few major intrusions, but the district generally has good restoration potential. As important as the individually significant structures are the fine clusters of buildings which maintain the historic streetscape.

NATIONAL REGISTER OF HISTORIC PLACES INVENTORY -- NOMINATION FORM

FOR HCRS USE ONLY
RECEIVED
DATE ENTERED

CONTINUATION SHEET

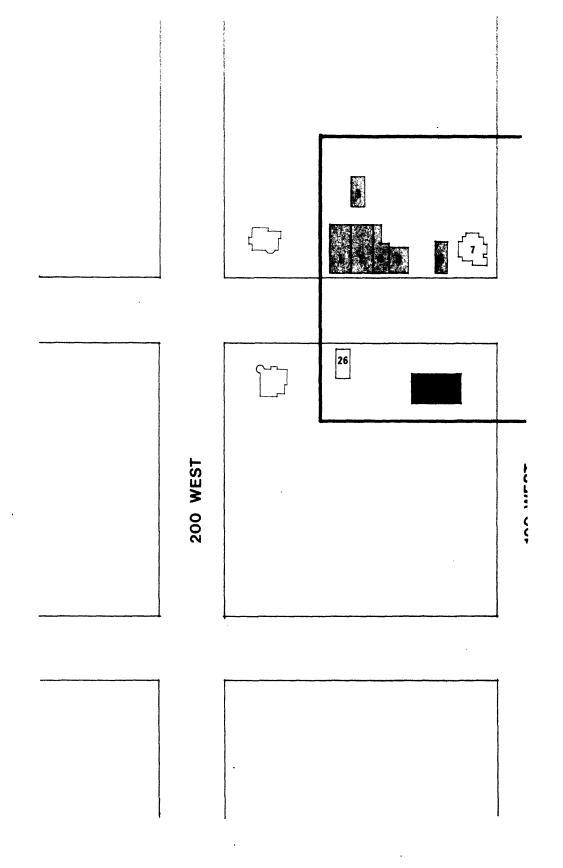
ITEM NUMBER

PAGE

Statement of Significance

The Mt. Pleasant Historic Commercial Distict is significant as one of the two or three best preserved small town main The buildings exhibit, on a modest scale, the streets in Utah. main currents in commercial architecture during the decades Detailing is primarily Richardsonian, from 1890 to 1910. Eastlake or Commercial style. Although a depressed economy in the county since the twenties is largely responsible for the present unaltered condition of the buildings along Main and State Streets, energy developments in Emery County to the east have resulted in a modest but noticeable growth in the town's Interest in preserving and maintaining the turn-of-the-century architecture is reflected in a recently-passed zoning ordinance with a section on historic preservation, making Mt. Pleasant one of only three cities in Utah in 1978 to have passed a landmark ordinance (the other two are Salt Lake City and Park City).

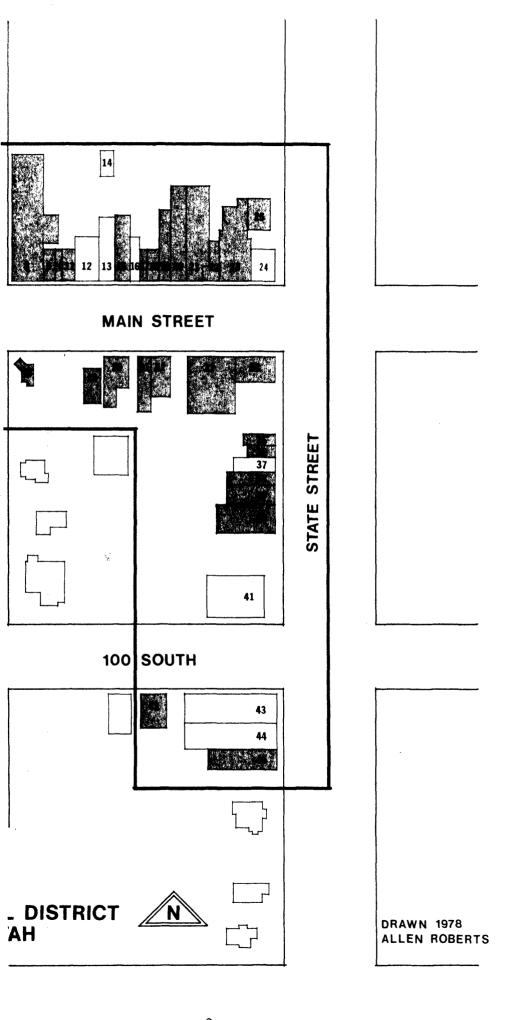
As the center of the very prosperous sheep industry in central Utah, Mt. Pleasant became the center for both agricultural business as well as the general retail business of the area. The growth of Mt. Pleasant's business district resulted in an unusual T-configuration rather than the simple commercial strip of buildings along the highway through town that characterizes other towns in the valley. Mt. Pleasant had long benefited from its role as an intersection on the north-south axis of the valley, and because it was connected by road with the early railheads in Wales (from 1881) and Moroni (from 1884). Business and agriculture in Mt. Pleasant markedly increased in volume and importance with the completion of their own rail link in 1890, and the immediate result was the rapid growth of the town's Main Street.



Contributory:
Non-Contributory:
District Boundary: —

MOUNT PLEASANT HISTORIC COMMERC MOUNT PLEASANT,

Page 1 of 2



Page 2 of 2

Researcher: Allen D. Roberts

Date: May

May 1978

Site No. SP 16-01

Utah State Historical Society Historic Preservation Research Office

Structure/Site Information Form

1	Street Address: 160 Wes	t Main			Plat	BI.	. 20 LC	ot ₃₋₁₄
ATIC	Name of Structure: Sanp)		—————————————————————————————————————	R.	S.	2-1,
TIFIC	Present Owner: Bradsha	w Auto Parts			UTM	1:	·	
DOCUMENTATION T STATUS AGE/CONDITION/USE N IDENTIFICATION T	Owner Address: 160 Wes				Tax	#:		
	Original Owner: Sanpete	County Co-op	Constructio	n Date: 188	8 Demol	ition	Date:	
	Original Use: store							
ŠČ.	Present Use:				Осс	upan	ts:	
AGE/CONDITION	☐ Single-Family ☐ Multi-Family ☐ Public ☑ Commercial	□ Park □ Industrial □ Agricultural	□ Vacant □ Religious □ Other		Brad	shaw	Auto	Parts
	Building Condition: Excellent Good Deteriorated	□ Site □ Ruins	Integrity: ☑ Unaltered ☐ Minor Alteratio ☐ Major Alteratio					
STATUS.	Preliminary Evaluation: ☑ Significant ☐ Contributory ☐ Not Contributory ☐ Intrusion			Final Register National Landma National Register State Register	rk 🗆 District	ource		
_	Photography: Date of Slides: 5/77 Views: Front Ø Side □ Rear □	」Other □	Date of F Views: F	Photographs: 8/ ront ⊠Side □ Rea				
ГАТІО	Research Sources:							
DOCUMENTA	☐ Abstract of Title ☐ Plat Records ☐ Plat Map ☐ Tax Card & Photo ☐ Building Permit ☐ Sewer Permit ☐ Sanborn Maps	☐ City Directories ☐ Biographical Encyc ☐ Obituary Index ☑ County & City Histo ☐ Personal Interviews ☐ Newspapers ☐ Utah State Historica	ories	□ LDS Church A □ LDS Genealog □ U of U Library □ BYU Library □ USU LIbrary □ SLC Library □ Other	gical Society			

Sanpete County Records.

Hilda Madson Longsdorf, <u>Mount Pleasant</u>, 1859-1939. (Salt Lake City: Mount Pleasant Pioneer Historical Association, 1939), p. 203.

W.H. Lever, <u>History of Sanpete and Emery Counties</u>, <u>Utah</u>. (Ogden, Utah: W.H. Lever, 1898). p. 209.

Building Materials: brick Building Type/Style: Victorian Commercial

Description of physical appearance & significant architectural features:

(Include additions, alterations, ancillary structures, and landscaping if applicable)

Two story three bay brick commercial building, with recessed entrance on the first floor and double window on the second floor of the center bay. Wide brick pilasters framing the facade are balanced by second story pilasters which divide the three The building is divided horizontally by an intermediate and two second story cornices, with the upper cornice making a semi-circular pediment in the center bay. Fine cut stone work emphasizes the decorative brick work of the window arches and pilasters.

The building has an elevator, a steam heater, and a second floor stage (the upper floor may have been a social hall.) The first floor of the facade has been painted dark blue and white; otherwise the building is completely intact. An early twentieth century painted sign covers the first floor of the west facade.



Statement of Historical Significance:

- ☐ Aboriginal Americans
- □ Agriculture
- □ Architecture
- □ The Arts
- □ Commerce

- □ Communication
- □ Conservation
- □ Education
- ☐ Exploration/Settlement
- □ Industry

- ☐ Military
- ☐ Mining
- □ Minority Groups
- □ Political
- □ Recreation

- □ Religion
- □ Science
- ☐ Socio-Humanitarian
- □ Transportation

The Sanpete County Co-op building documents the efforts of Sanpete businessmen to establish Mormon cooperative enterprise. The building is also significant for its intact Victorian commercial architecture and as the west end of a contiguous streetscape of four buildings.

Cooperation among the early Mormon colonists was almost a mandatory virtue. Every settler understood that interdependence was vital to individual survival. Mormon immigrants learned the principles and benefits of cooperation and unity long before entering Sanpete (Sanpitch) Valley. Organized into groups of tens, fifties, and hundreds, for convenient division of the work load in colonizing trains, this method of organization was continued in building of forts, guarding stock, digging irrigation ditches, erecting meetinghouses and mills, clearing roads, etc. It was a natural extension of this cooperative system that led to the creation of Mt. Pleasant's first co-op store in 1867, one year before the city was incorporated. Starting with a capital stock of \$700 and housed in a small log hut, this institution flourished for years under the direction of the town's most prominent men: W.S. Seeley, A. Madsen, Bishop Crhistion N. Lund . In February 1869, the Mt. Pleasant ZCMI was organized as a cooperative organization patterned after the ZCMI formed in Salt Lake City in October, 1868. The Mt. Pleasant ZCMI apparently took the original co-op business, operating in the same log building but changing the name and perhaps the format. The log building, later known as Anderson's Blacksmith Shop, was located on the east side of State Street at about Third South. Here Arthon H. Lund served as clerk. A few years later the company erected a larger log building on the southwest corner of the intersection of State and Main. Amoss Aldrich wrote, "This was quite a creditable building at that time, being built of logs chinked with mud.

room on the inside was plastered with mud. Outside, above the door, which faced east, was painted the sign "Z.C.M.I." Underneath this was painted the "All Seeing Eye" and beneath that, "Holiness to the Lord."

Considered the first real store in Mt. Pleasant, the ZCMI was later known as the Mormon Polygamist store and had clerks who spoke both English and Danish so all the patrons could be served. W.S. Seeley was chosen as superintendent. In addition to the ZCMI store, a cooperative stock herd, tannery, cabinet shop and shoe store were established by 1871.

In 1879 a large two-story brick building was erected to replace the outgrown log store. The second story was used as a theatre and dance hall.

Earlier, however, in 1872, Carl G. Bjelke, John Waldemar, Magnus Rosenberg and others built an adobe store between Second and Third West on the north side of Main Street. This building was considered much superior to the ZCMI log building built earlier. In 1873, Neils S. Neilsen, and brother Andrew and Hans (clerk) joined with them to form what became known as the Sanpete County Co-op. It was first known as the Lower or Swedish store and later was called the "Gentile" store, perhaps because it competed directly with the ZCMI. In 1888 the major shareholders, principally the Neilsen brothers with August and S.C. Wall and Carl G. Bjelke, built the present two-story brick building. It may have been physically built by John Waldemar, credited with starting the Sanpete County Co-op and the Neilsens, all of whom were either brickmakers or carpenters.

The stately building was constructed adjacent to the east side of the earlier adobe store which then became used for hardware sales.

The Sanpete County Co-op prospered rapidly One it abondoned its original co-operative organization and became a regular joint stock corporation. By 1898 it was considered one of the most prominent financial institutions in the valley. One account called it "a mercantile establishment of large dimensions, having probably the greatest volume of business of any similar firm in the county." The store had six clerks and a substantial capital stock in 1898. Buseinss continued to flourish until 1929 when the depression hit and the institution closed its doors. The Sanpete County Co-op (whose graphics are still clearly visible on the west side of the building) was sold to the Intermountain Association of Credit Men in 1929. The building was sold again in 1931 to Neils A. Neilsen who, in partnership with A.M. Aldrich and Sons, operated a general merchandising store until 1957. Bradshaw Auto Parts Co. has operated a retail business in the ninety year old co-op store since 1958.

Site No. SP 16-02

Researcher: Allen D. Roberts

Date: May 1978

Utah State Historical Society Historic Preservation Research Office

Structure/Site Information Form

1	Street Address: 152 Wes	t Main			Plat	BI. :	28 Lot 3–4
CATIC	Name of Structure: 0.M.		ns Store		T.	R.	S.
IDENTIFICATION	Present Owner: Marion	A. Wiseman			UTM	:	
IDEN	Owner Address: _{Mt. Ple}				Tax #	‡ :	
2	Original Owner: Sanpete		Constructi	on Date: ₁₉₀₁	Demoli	tion [Date:
	Original Use: store						
ž	Present Use:				Occi	upants	3:
AGE/CONDITION/USE	☐ Single-Family ☐ Multi-Family ☐ Public ❤️Commercial	□ Park □ Industrial □ Agricultural	□ Vacant □ Religiou □ Other	us	Brink	cerhof	f's Cloth
AGE/C	Building Condition: Excellent Good Deteriorated	□ Site □ Ruins	Integrity: □ Unaltered □ Minor Altera □ Major Altera				
3	Preliminary Evaluation:			Final Register			
STATUS.	☐ Significant ☐ Contributory ☐ Not Contributory ☐ Intrusion			□ National Landmarl□ National Register□ State Register		urce	
4	Photography: Date of Slides: 5/79 Views: Front 🗗 Side 🗆 Rear	□ Other □		of Photographs: 8/9/ : Front ≞ Side □ Rear			
FATIO	Research Sources:						
DOCUMENTATION	☐ Abstract of Title ☐ Plat Records ☐ Plat Map ☐ Tax Card & Photo ☐ Building Permit ☐ Sewer Permit ☐ Sanborn Maps	City Directories Biographical Encyc Cobituary Index County & City Histor Personal Interviews Newspapers Utah State Historica	ories S	□ LDS Church Ar □ LDS Genealogi □ U of U Library □ BYU Library □ USU LIbrary □ SLC Library □ Other			
	Ribliographical Potoron						<u>-</u>

BIDIIOGRAPHICAL HETERENCES (books, articles, records, interviews, old photographs and maps, etc.):

Sanpete County Records.

Hilda Madsen Longsdorf, Mount Pleasant, 1859-1939. (Salt Lake City: Mt. Pleasant Pioneer Historical Association, 1939).

Building Materials:

brick

Building Type/Style: Victorian Commercial

Description of physical appearance & significant architectural features:

(Include additions, alterations, ancillary structures, and landscaping if applicable)

Though less elaborate than some other Main Street facades, this building has one of the nearly intact interiors on the street. A U-shaped balcony or mezzanine emphasizes the spacious interior, which has a pressed metal ceiling and some original woodwork. The three bay facade with recessed double-door entry is decorated with brick paneling and corbelling on the parapet wall.

Metal sheeting over the transom windows and a metal canopy are the only changes.



Statement of Historical Significance:

- ☐ Aboriginal Americans
- □ Agriculture
- ☐ Architecture
- □ The Arts
- □ Commerce

- $\hfill\Box$ Communication
- □ Conservation
- □ Education
- ☐ Exploration/Settlement
- □ Industry

- ☐ Military
- ☐ Mining
- ☐ Minority Groups
- □ Political
- ☐ Recreation

- □ Religion
- □ Science
- ☐ Socio-Humanitarian
- □ Transportation

The store is significant as a nearly intact brick Victorian commercial building, still functioning as a general mercantile business. Built in 1901 for the Sanpete County Co-op, this building replaced an earlier one and a half story cooperative store. In ca. 1929 D.M. Aldrich and Sons purchased the building and established a general merchandise business there. The building was sold in 1978 and "Brinkerhoff's", a clothing store, was established.

Site No. SP 16-03

Researcher: Allen D. Roberts

Date: May 1978

Utah State Historical Society Historic Preservation Research Office

Structure/Site Information Form

1 Z	Street Address: 152 West	Main (rear)			Plat	BI.	Lot
ATIC					T.	R.	S.
TIFIC					UTM	:	
IDENTIFICATION	Original Owner: Original Use: Present Use: Single-Family				Tax #	<i>‡</i> :	
2			Construction	on Date:	Demoli	tion D	ate:
	Driginal Use:						
AGE/CONDITION/USE	Single-Family Multi-Family Dublic	□ Park □ Industrial □ Agricultural	□ Vacant □ Religious □ Other		Occı	upants	5 :
AGE/0	☐ Excellent ☐ Good		Integrity: Unaltered Minor Alterat Major Alterat				
STATUS.	☐ Significant ☑ Contributory ☐ Not Contributory			Final Register National Landmark National Register State Register		urce	
4	Date of Slides:	Other □		f Photographs: Front □ Side □ Rear	□ Other □		
DOCUMENTATION	Research Sources: Abstract of Title Plat Records Plat Map Tax Card & Photo Building Permit Sewer Permit Sanborn Maps	 □ City Directories □ Biographical Encyclopedias □ Obituary Index □ County & City Histories □ Personal Interviews □ Newspapers □ Utah State Historical Society Library 		☐ LDS Church Ar☐ LDS Genealogi☐ U of U Library☐ BYU Library☐ USU LIbrary☐ USU LIbrary☐ SLC Library☐ Other	cal Society		

Building Materials:

wood frame

Building Type/Style: Vernacular

Description of physical appearance & significant architectural features:

(Include additions, alterations, ancillary structures, and landscaping if applicable)

Gable roofed, wood frame granary with stone foundation.

Statement of Historical Significance:

- ☐ Aboriginal Americans
- □ Agriculture
- □ Architecture
- □ The Arts
- □ Commerce

- □ Communication
- ☐ Conservation
- □ Education
- □ Exploration/Settlement
- □ Industry

- ☐ Military
- □ Mining
- ☐ Minority Groups
- □ Political
- □ Recreation

- ☐ Religion
- ☐ Science
- ☐ Socio-Humanitarian
- ☐ Transportation

This granary contributes to the Main Street Historic District as one of the very few remaining outbuildings.

Located directly behind the store built by Sanpete County Co-op, this granary was likely built before the store and serviced an 1872 built co-op store which was razed in The adobe co-op store functioned as a hardware store for the Sanpete County Co-op Store which was built along side it in 1888. In 1901 the adobe co-op was razed, but the granary was retained, probably to service the newer 1888 co-op. Records do not show a date of construction for the frame granary, but it appears to have been built some time between 1872 and 1888.

RECEIVED

6 SEP 1979

NATIONAL REGISTER

Site No. SP 16-04

Researcher: Allen D. Roberts

Sanpete County Records.

Date: May 1978

Utah State Historical Society Historic Preservation Research Office

Structure/Site Information Form

1	Street Address: 146 We	est Main			Plat	RI	28 Lot 4-5
ATIC	Name of Structure: Mt.		al and Sawin	ac Rank	T.	R.	S.
TIFIC	Present Owner: John M		ar and bavin	gs bank	UTM		
IDENTIFICATION	Owner Address: 370 No		asant, Utah		Tax #	<i>‡</i> :	
2	Original Owner: Mt. P1	easant Commercial	Construction	on Date: 1901	Demoli	tion [Date:
	Original Use: bank	a	nd Savings B	ank			
AGE/CONDITION/USE	Present Use: Single-Family Multi-Family Public Commercial	□ Park □ Industrial □ Agricultural	□ Vacant □ Religious □ Other	□ Religious Law			S: fices
AGE/C	Building Condition: Excellent Good Deteriorated	□ Site □ Ruins	Integrity: Unaltered Minor Alterat Major Alterat				
STATUS.	Preliminary Evaluation Significant Contributory Intrusion	1:		Final Register National Landmark National Register State Register		urce	
4	Photography: Date of Slides: 5/77 Views: Front Side □ Rear	⊂□ Other □	Date of Views: I	Photographs: 8/9 Front □ Side 垃 Rear	/79 □ Other □		
DOCUMENTATION	Research Sources: Abstract of Title Plat Records Plat Map Tax Card & Photo Building Permit Sewer Permit Sanborn Maps	pedias es Society Library	□ LDS Church Ar □ LDS Genealogi □ U of U Library □ BYU Library □ USU Library □ SLC Library □ Other				
	Bibliographical Refere	NCES (books, articles, reco	rds, interviews, old	ohotographs and maps	s, etc.):		

Hilda Madsen Longsdorf, <u>Mount Pleasant: 1859-1939</u>. (Salt Lake City, Utah: Mt. Pleasant Pioneer Historical Association, 1939), p.

Building Materials:

brick

Building Type/Style: Victorian commercial

Description of physical appearance & significant architectural features:

(Include additions, alterations, ancillary structures, and landscaping if applicable)

No exterior changes have been made to this fine brick bank building. The recessed entry is marked by a rusticated stone arch in the belt course dividing the first floor fenestration from the brick wall above. Brick dentils and corbelling mark the parapet wall which is topped in the center by a stone plaque with the inscription "19 BANK 01." The interior includes an "iron-clad" ceiling and a vault.

Statement of Historical Significance:

- ☐ Aboriginal Americans
- ☐ Agriculture
- ☐ Architecture
- ☐ The Arts
- □ Commerce

- □ Communication
- □ Conservation
- ☐ Education

□ Industry

- ☐ Exploration/Settlement
- ☐ Military □ Mining
- □ Minority Groups
- □ Political ☐ Recreation
- ☐ Socio-Humanitarian

□ Religion

□ Science

☐ Transportation

The Mount Pleasant Commercial and Savings Bank is a completely intact brick commercial building. It is significant also as one of four storefronts in an intact streetscape.

It was built in 1901 as the Mount Pleasant Commercial and Savings Bank. bank was incorporated in 1890 and operated out of a Federal-style frame building on the northwest corner of Main and State from 1898 to 1901. Dr. P.L. Holman bought the building in 1932 after the bank closed and established his office there but died in November of the same year. Dr. G.B. Madsen purchased the building in 1932 and took over Dr. Holman's practice there. Madsen purchased the Lamont building next door in 1939 and operated a "hospital" there. The building now houses the firm of a local attorney.

RECEIVED 6 SEP 1979 NATIONAL

REGISTER

Site No. SP 16-05

Researcher: Allen D. Roberts

Date: May 1978

Utah State Historical Society Historic Preservation Research Office

Structure/Site Information Form

IDENTIFICATION	Street Address: 140 Wes	t Main			Plat	BI.	28 Lot 4-6	
CATI	Name of Structure: Law	ont Building			T.	R.	S.	
TE(Present Owner: Allen E				UTM	:		
IDEN	Owner Address: 270 Eas	t 100 North		Tax #:				
2	Original Owner: Emma F.	Lamont	Construction	n Date: 1912	Demoli	tion l	Date:	
	Original Use: "Millin	ery and Ladies R	eady-to-Wear S	hop"				
N N	Present Use:				Occi	ıpant	:S:	
AGE/CONDITION/USE	☐ Single-Family ☐ Multi-Family ☐ Public ☑ Commercial	□ Park □ Industrial □ Agricultural	□ Vacant □ Religious □ Other			's Te Appli	levision ance	
AGE/0	Building Condition: Excellent Good Deteriorated	□ Site □ Ruins	Integrity: Unaltered Minor Alteratio Major Alteratio					
3	Preliminary Evaluation:			inal Register				
STATUS.	☐ Significant ☐ Contributory ☐ Not Contributory ☐ Intrusion		t	□ National Landmark □ National Register □ State Register	☐ District☐ Multi-Resort☐ Thematic	urce		
4	Photography: Date of Slides: 5/78 Views: Front Side Rear	□ Other □	Date of P Views: Fr	hotographs: 8/7 ont □ Side □ Rear	9 □ Other □			
ATIC	Research Sources:							
DOCUMENTATION	□ Abstract of Title Plat Records Plat Map Tax Card & Photo Building Permit Sewer Permit Sanborn Maps	City Directories Biographical Encyclopedias Cobituary Index County & City Histories Personal Interviews Newspapers Utah State Historical Society Library		□ LDS Church Archives □ LDS Genealogical Society □ U of U Library □ BYU Library □ USU LIbrary □ SLC Library □ SLC Library □ Other				
	Sanborn Maps Bibliographical Referen				. etc.):			

Sanpete County Records.

Hilda Madsen Longsdorf, Mount Pleasant, 1859-1939. (Salt Lake City, Utah: Mt. Pleasant Pioneer Historical Association, 1939), pp. 197, 204.

Building Materials: brick

Building Type/Style: Victorian commercial

Description of physical appearance & significant architectural features:

(Include additions, alterations, ancillary structures, and landscaping if applicable)

The largest building of a group of four, the Lamont Building is divided into two bays by plain brick pilasters, with a large elliptically arched second floor window in each bay. The recessed central entrance on the first floor is not symmetrical with the windows above, but is offset to allow for a door to the second floor at the east end of the facade. Unusual brick corbelling frames the parapet wall.

A metal canopy and wood paneling over the transom -indows on both floors are the only facade changes.

Statement of Historical Significance:

- ☐ Aboriginal Americans
- □ Agriculture
- ☐ Architecture
- ☐ The Arts
- □ Commerce

- ☐ Communication
- $\quad \square \ \, \text{Conservation}$
- ☐ Education
- Education (Carti
- ☐ Exploration/Settlement
- □ Industry
- ☐ Military
- ☐ Mining
- □ Minority Groups
- □ Political
- ☐ Recreation

- ☐ Religion
- ☐ Science
- ☐ Socio-Humanitarian
- ☐ Transportation

The building is significant as an excellent brick Victorian commercial building and as part of an unbroken streetscape of four intact facades.

Built in 1912, this store was historically known as the Lamont Building after Emma F. Lamont who operated a "Millinery and Ladies Ready-to-Wear Shop" there. The building also housed Squire's Jewelry and Flowers.

In 1939 Dr. G.B. Madsen purchased the building and installed hospital equipment. The current owner, Alan Beck, mayor of Mt. Pleasant, purchased the building in 1977 and operates an appliance store there.



STORY (

Utah State Historical Society Historic Preservation Research Office

Structure/Site Information Form

1 %	Street Address: 122 Wes	t Main Street			Plat	Bl.	₂₈ Lot _{4–9}		
IDENTIFICATION	Name of Structure: Mt.		and Tailors		T.	R.	S.		
Ē	Present Owner: Gerald	R. Justesen			UTM	:			
IDEN	Owner Address:Mt. Ple	asant, Utah		Tax #:					
2	Original Owner:		Construction Date: ca. 1935 Demolition Date:						
	Original Use: cleaner	s							
AGE/CONDITION/USE	Present Use: Single-Family Multi-Family Public Commercial	□ Park □ Industrial □ Agricultural	□ Vacant □ Religious □ Other		Occi	upants	s:		
AGE/	Building Condition: Excellent Good Deteriorated	□ Site □ Ruins	Integrity: Unaltered Minor Alterati Major Alterati						
STATUS C	Preliminary Evaluation: Significant Contributory Intrusion			Final Register National Landmark National Register State Register		urce			
4	Photography: Date of Slides: 5/78 Views: Front Side □ Rear 0	□ Other □	Date of Views: F	Photographs: 8/79 Front & Side 🗆 Rear	□ Other □				
DOCUMENTATION	Research Sources: Abstract of Title		es	□ LDS Church Ard □ LDS Genealogid □ U of U Library □ BYU Library □ USU LIbrary □ SLC Library □ Other					
	Bibliographical Referen	Ces (books, articles, reco	rds, interviews, old p	hotographs and maps	s, etc.):				

Sanpete County Records.

Building Materials: brick Building Type/Style: Commercial

Description of physical appearance & significant architectural features:

(Include additions, alterations, ancillary structures, and landscaping if applicable)

The Mt. Pleasant Cleaners is divided into assymetrical bays with little detailing except for two small pinnacles. The cornices are capped with concrete.

Statement of Historical Significance:

- ☐ Aboriginal Americans
- □ Agriculture
- □ Architecture
- ☐ The Arts
- □ Commerce

- ☐ Communication
- □ Conservation
- ☐ Education
- ☐ Exploration/Settlement
- □ Industry
- ☐ Military
- □ Mining
- ☐ Minority Groups
- ☐ Political
- ☐ Recreation

- ☐ Religion
- □ Science
- ☐ Socio-Humanitarian
- □ Transportation

The scale and use of brick in this small brick commercial structure contributes to the architectural character of Main Street.

The assessor's records date this structure from 1947. It appears, however, to be the same building that was located here earlier (according to Sanborn maps) which was also a dry-cleaner.

Originally the building was occupied by "Mt. Pleasant Cleaners and Tailors" and then "Ever-Ready Dry Cleaners and Tailors." As of 1978 the building was occupied by the "American Cleaners."

RECEIVED SEP 1979 NATIONAL REGISTER

Site No. SP 16-07

Researcher: Allen D. Roberts

Date:

Utah State Historical Society Historic Preservation Research Office

Structure/Site Information Form

1	Obsert Address 106 m				DI-1	D.	
ĕ	Street Address: 106 West	Main Street			Plat	BI.	Lot
CA.	Name of Structure: Firs	st Security Bank			T.	R.	S.
HIF	Present Owner: First Se	curity Bank Corp	oration		UTM	1:	
IDENTIFICATION	Owner Address: Salt Lak	e City, Utah			Tax i	#:	
2	Original Owner:		Construction	on Date: 1972	Demol	ition D	ate:
	Original Use:						
AGE/CONDITION	Present Use: Single-Family Multi-Family Public Commercial	□ Park □ Industrial □ Agricultural	□ Vacant □ Religiou □ Other	s	Оссі	upants	:
	Building Condition: Excellent Good Deteriorated	□ Site □ Ruins	Integrity: Unaltered Minor Alterat Major Alterat				
STATUS C	Preliminary Evaluation: Significant Contributory Not Contributory Intrusion			Final Register S National Landmark National Register State Register		ource	
4	Photography: Date of Slides: Views: Front □ Side □ Rear □	Other □		f Photographs: Front □ Side □ Rear □	〕Other □		
DOCUMENTATION	Research Sources: Abstract of Title Plat Records Plat Map Tax Card & Photo Building Permit Sewer Permit Sanborn Maps	☐ City Directories ☐ Biographical Encyclo ☐ Obituary Index ☐ County & City Historic ☐ Personal Interviews ☐ Newspapers ☐ Utah State Historical \$	pedias es	☐ LDS Church Arch ☐ LDS Genealogica ☐ U of U Library ☐ BYU Library ☐ USU LIbrary ☐ SLC Library ☐ Other	nives		

Bibliographical References (books, articles, records, interviews, old photographs and maps, etc.):

Building Materials:

Building Type/Style:

Description of physical appearance & significant architectural features:

(Include additions, alterations, ancillary structures, and landscaping if applicable)

See attached photograph.

Statement of Historical Significance:

☐ Aboriginal Americans

□ Agriculture

□ Architecture

☐ The Arts

□ Commerce

☐ Communication

□ Conservation

☐ Education

☐ Exploration/Settlement

☐ Industry

□ Military ☐ Mining

☐ Minority Groups

□ Political

□ Recreation

□ Religion

☐ Science

☐ Socio-Humanitarian

☐ Transportation

Built in 1972 for the First Security Bank of Mt. Pleasant, the current owners, this building is not of the historic period.



Utah State Historical Society Historic Preservation Research Office

Structure/Site Information Form

	Street Address: 86 Wes	st Main			Plat	Bl26	Lot 3-6		
CAT	Name of Structi Ste	pped-gable Cafe-	Restaurant		T.	R.	S.		
Ē	Present Owner: Nellie	e Kaddas			UTM	l:			
2	Owner Address: 800 s	South State, Prov	o, Utah 8460	1	Tax #	<i>‡</i> :			
2	Original Owner:			on Date: ca. 189	8 Demoli	tion Da	ate:		
	Original Use: restau	ırant							
SO/N	Present Use:				Occi	upants:			
CONDITION	☐ Single-Family☐ Multi-Family☐ Public☐ Commercial	□ Park □ Industrial □ Agricultural	□ Vacant □ Religiou ☑ Other	us	Lamp1	ighter.	Pizza		
AGE/0	Building Condition: Excellent Good Deteriorated	□ Site □ Ruins	Integrity: □ Unaltered ✓ Minor Altera □ Major Altera						
3	Preliminary Evaluation	ı:		Final Register S	Status:				
STATUS	☐ Significant☐ Contributory☐ Not Contributory☐ Intrusion			□ National Landmark □ National Register □ State Register	☐ District☐ Multi-Reso☐ Thematic	urce			
4	Photography:								
_	Date of Slides: Views: Front □ Side □ Rea	r 🗆 Other 🗅		e of Photographs: vs: Front □ Side □ Rear □ Other □					
ATIC	Research Sources:								
DOCUMENTATION	 □ Abstract of Title □ Plat Records □ Plat Map □ Tax Card & Photo □ Building Permit □ Sewer Permit □ Sanborn Maps 	 □ City Directories □ Biographical Ency □ Obituary Index □ County & City His □ Personal Interview □ Newspapers □ Utah State Histori 	tories vs	□ LDS Church Arc □ LDS Genealogic □ U of U Library □ BYU Library □ USU Library □ SLC Library □ Other					

Sanpete County Records.

Building Materials:

brick

Building Type/Style: Victorian commercial

Description of physical appearance & significant architectural features:

(Include additions, alterations, ancillary structures, and landscaping if applicable)

The facade of this small brick building is a stepped gable with brick arching in the gable. The first floor fenestration has been altered.

Statement of Historical Significance:

- ☐ Aboriginal Americans
- □ Agriculture
- □ Architecture
- □ The Arts
- □ Commerce

- □ Communication
- □ Conservation
- □ Education
- □ Exploration/Settlement
- □ Industry

- ☐ Military
- ☐ Mining
- ☐ Minority Groups
- □ Political
- □ Recreation

- □ Religion
- ☐ Science
- ☐ Socio-Humanitarian
- ☐ Transportation

As a modest example of Victorian commercial architecture, this building contributes to the architectural character of Main Street. It is unusual because of the stepped gable facade.

Built about 1898 as a cafe-restaurant (name unknown). It later housed "Overman Mattress and Furniture" and is presently occupied by "Lamplighter Pizza."



Site No. ____SP 16-10

Researcher: Allen D. Roberts

Date: May 1978

Utah State Historical Society Historic Preservation Research Office

Structure/Site Information Form

1 NO	Street Address:	84 West Main			Plat	Blag	Lot ₃₋₆
CATI	Name of Structu			110 at 160 at 16	T.	R.	S.
DOCUMENTATION P STATUS 2 AGE/CONDITION/USE 7 IDENTIFICATION OF CONDITION/USE 7 IDENTIFICATION OF CONDITION OF CON	Present Owner:				UTM	<u>-</u>	
	Owner Address	: 800 South State Street,	Provo, Utah	84601	Tax	* :	7
	Original Owner:		Construction	on Date: ca. 18	398 Demol	tion Da	ate:
	Original Use:	Confectionery					
AGE/CONDITION/US	Present Use: Single-Family Multi-Family Public Commercial	Insurance office □ Park □ Industrial □ Agricultural	□ Vacant □ Religious □ Other	3	Оссі	upants:	
AGE/(Building Condit Excellent Good Deteriorated	tion: □ Site □ Ruins	Integrity: Unaltered Minor Alterat Major Alterat				
STATUS.	Preliminary Eva Significant Contributory Not Contributory Intrusion	lluation:		Final Register National Landmar National Register State Register	k □ District	urce	
_	Photography: Date of Slides: Views: Front Sid	de □ Rear □ Other □		Photographs: Front □ Side □ Rear	Other 🗆		
_	Research Sources: Abstract of Title		es	□ LDS Church Al □ LDS Genealog □ U of U Library □ BYU Library □ USU LIbrary □ SLC Library □ Other			
							

Bibliographical References (books, articles, records, interviews, old photographs and maps, etc.):

Sanpete County Records.

Building Materials: brick

Building Type/Style: Victorian commercial

Description of physical appearance & significant architectural features:

(Include additions, alterations, ancillary structures, and landscaping if applicable)

A very narrow brick building, this structure has an ornate pressed metal pediment and lintel over the entry and a corbelled cornice. The transom appears to have been altered.

6

Statement of Historical Significance:

- ☐ Aboriginal Americans
- □ Agriculture
- $\quad \square \ \, \text{Architecture}$
- □ The Arts
- □ Commerce

- $\ \square \ \ Communication$
- □ Conservation
- □ Education
- ☐ Exploration/Settlement
- □ Industry
- ☐ Military
- □ Mining
- ☐ Minority Groups
- □ Political
- □ Recreation

- □ Religion
- □ Science
- ☐ Socio-Humanitarian
- ☐ Transportation

This building is one of the smallest commercial establishments in the historic district, with an unusual metal cornice.

Built about 1898 as a confectionery, an old sign read, "We sell Coalville 'Sweet Cream' Ice Cream." The building later became a food store and is now an insurance office.



Site No. SP 16-11

Researcher: Allen D. Roberts

Date: May 1978

Utah State Historical Society Historic Preservation Research Office

Structure/Site Information Form

IDENTIFICATION	Street Address: 76	West Main			Plat	Bl. ₂₉ L	ot 3_8
CATI	Name of Structure:				T.	R. S	
Ĕ	Present Owner: Ne1	lie Kaddas			UTM	:	
IDE	Owner Address: 180	O State Street, Provo	, Utah 84601		Tax #	‡ :	
2	Original Owner:		Construction Da	ate: ca. 189	98 Demoli	tion Date	e:
	Original Use: com	mercial					
AGE/CONDITION/USE	Present Use: Single-Family Multi-Family Public Commercial	□ Park □ Industrial □ Agricultural	□ Vacant □ Religious □ Other		Оссі	upants:	
AGE/(Building Condition: Excellent Good Deteriorated	□ Site □ Ruins	Integrity: Unaltered Minor Alterations Major Alterations				
3	Preliminary Evaluat	ion:	Fina	al Register S	Status:		
STATUS C	☑ Significant ☐ Contributory ☐ Not Contributory ☐ Intrusion		□ Na	ational Landmark ational Register ate Register	☐ District ☐ Multi-Reso ☐ Thematic	urce	
4 z	Photography: Date of Slides: 1/78 Views: Front D Side D F	11/78 Rear □ Other □	Date of Photo Views: Front	graphs: 11/78 ✓ Side □ Rear [□ Other □		
ATIC	Research Sources:						
DOCUMENTATION	 □ Abstract of Title □ Plat Records □ Plat Map □ Tax Card & Photo □ Building Permit □ Sewer Permit □ Sanborn Maps 	 □ City Directories □ Biographical Encycle □ Obituary Index □ County & City Histori □ Personal Interviews □ Newspapers □ Utah State Historical 	ppedias control cont	LDS Church Arc LDS Genealogic U of U Library BYU Library USU LIbrary SLC Library Other			

Bibliographical References (books, articles, records, interviews, old photographs and maps, etc.):

Sanpete County Records.

Building Materials: brick Building Type/Style: Victorian commercial

Description of physical appearance & significant architectural features:

(Include additions, alterations, ancillary structures, and landscaping if applicable)

One story brick commercial building with a stone foundation. The ornate parapet is decorated with rusticated and polychrome brick corbelling and dentilling. The inscription plaque in the center of the parapet is now blank.

The fenestration is largely intact; one doorway in the splayed entry has been reduced and the transoms have been painted.

Statement of Historical Significance:

- □ Aboriginal Americans
- □ Agriculture
- □ Architecture
- ☐ The Arts
- □ Commerce

- □ Communication
- □ Conservation
- ☐ Education
- ☐ Exploration/Settlement

- □ Industry

- ☐ Military
- □ Mining
- ☐ Minority Groups
- □ Political
- □ Recreation

- □ Religion
- ☐ Science
- ☐ Socio-Humanitarian
- ☐ Transportation

This building is significant as one of the more elaborate examples of Victorian commercial architecture on Main Street.

Built about 1898 on the west edge of the area burned out by the fire of 1898, the building housed the "Meat and Produce Co." and later, "electrical printing" firm and the Mt. Pleasant Pyramid newspaper. The "Beauty Spot" salon now occupies the building.



Site No. SP 16-08

Researcher:

Allen D. Roberts

Date:

Utah State Historical Society Historic Preservation Research Office

Structure/Site Information Form

IDENTIFICATION -	Street Address: 90-96 West Main Street				Plat	Bl. 29 Lot 3	<u>-6</u>
FIC/		Seely-Hinckley Buildi	ng		Т.	R. S.	
Ē	Present Owner: Nell:	ie Kaddas	-		UTM	<u> </u>	
JOE		O South State Street,	Provo, Utah	84601	Tax	#:	
2	Original Owner: See1	y-Hinckley Inv. Co.	Construction D	ate: 1917	Demoli	ition Date:	
AGE/CONDITION/USE	Original Use: commo	ercial					
	Present Use: Single-Family Multi-Family Public Commercial	□ Park □ Industrial □ Agricultural	□ Vacant □ Religious □ Other		Оссі	upants:	
AGE/	Building Condition: Excellent Good Deteriorated	□ Site □ Ruins	Integrity: Unaltered Minor Alterations Major Alterations				
3	Preliminary Evaluation: Final Regis		al Register	Status:			
STATUS C	☐ Significant☑ Contributory☐ Not Contributory☐ Intrusion			lational Landmark lational Register tate Register	□ District□ Multi-Reso□ Thematic	urce	
4	Photography: Date of Slides: Views: Front □ Side □ Re	ear □ Other □	Date of Phot Views: Front	ographs: □ Side □ Rear	□ Other □		
ATIC	Research Sources:						
DOCUMENTATION	□ Abstract of Title ✓ Plat Records ✓ Plat Map ✓ Tax Card & Photo □ Building Permit □ Sewer Permit ✓ Sanborn Maps	☐ City Directories ☐ Biographical Encyclope ☐ Obituary Index ☐ County & City Histories ☐ Personal Interviews ☐ Newspapers ☐ Utah State Historical So	edias C C S C	LDS Church Ar LDS Genealogi U of U Library BYU Library USU LIbrary SLC Library			

Bibliographical References (books, articles, records, interviews, old photographs and maps, etc.):

Sanpete County Records.

Hilda Madsen Longsdorf, Mount Pleasant, 1859-1939. (Salt Lake City, Utah: Mt. Pleasant Pioneer Historical Association, 1939), pp. 199, 201, 205.

Building Materials:

Building Type/Style: Commercial

Description of physical appearance & significant architectural features:

(Include additions, alterations, ancillary structures, and landscaping if applicable)

An early modern building, with subtle suggestions of art Deco. Four bays wide along the front, with decorative brick work in flat patterns, originally had splayed entries. One bay with entry and transom is intact, the others have been filled in with plywood or concrete block.

Statement of Historical Significance:

- ☐ Aboriginal Americans
- □ Agriculture
- □ Architecture
- ☐ The Arts
- □ Commerce

- □ Communication
- □ Conservation
- ☐ Education
- ☐ Exploration/Settlement
- □ Industry

- ☐ Military
- ☐ Mining
- □ Minority Groups
- □ Political
- □ Recreation

- □ Religion
- □ Science
- ☐ Socio-Humanitarian
- ☐ Transportation

Contributes in scale and materials to the historic district; representative of early twentieth century commercial construction.

Built in 1919 as the Seely-Hinckley Bulding, it occupies what was historically known as the "old Peel corner." The building originally was occupied by stores, a garage with a capacity to hold 88 cars, and at the rear, a fire station. Later it was converted to a multi-use building and housed Squire Jewelry and Floral, Forsey Ice Cream, post office and a barber shop in the front stores, Valley Buiders Lumber in the central part of the building, and six residential apartments in the north section. Presently the building houses the "Triangle Lounge" and the "Pyramid", the local newspaper.



Researcher: Allen D. Roberts

Date: May 1978

Site No. SP 16-12

Utah State Historical Society Historic Preservation Research Office

Structure/Site Information Form

IDENTIFICATION -	Street Address: 70? 7	4 West Main			Plat	BI.	29 Lot 3-9	
	Name of Structure: Equitable Block/Progress Building					R.	S.	
	Present Owner: Neil J. Jorgenson					UTM:		
IDE	Owner Address: 359 North State, Mt. Pleasant, Utah					Tax #:		
AGE/CONDITION/USE &	Original Owner: Equit	Construction Date:1892		Demolition Date:				
	Original Use: comme	rcial						
	Present Use: Single-Family Multi-Family Public Commercial	□ Park □ Industrial □ Agricultural	□ Vacant □ Religious □ Other		Occi	upant	s:	
	Building Condition: Excellent Good Deteriorated	☐ Site ☐ Ruins	Integrity: Unaltered Minor Alterations Major Alterations					
STATUS.	Preliminary Evaluation ☐ Significant ☐ Contributory ☑ Not Contributory ☐ Intrusion		nal Register National Landmark National Register State Register		urce			
DOCUMENTATION P	Photography: Date of Slides: Views: Front Side Rea	ır □ Other □	Date of Pho Views: Fro	otographs: nt □ Side □ Rear	□ Other □			
	Research Sources:							
	☐ Abstract of Title ☐ Plat Records ☐ Plat Map ☐ Tax Card & Photo ☐ Building Permit ☐ Sewer Permit ☐ Sanborn Maps	☐ City Directories ☐ Biographical Encyc ☐ Obituary Index ☐ County & City Histo ☐ Personal Interviews ☐ Newspapers ☐ Utah State Historica	ories S	□ LDS Church Ard □ LDS Genealogid □ U of U Library □ BYU Library □ USU LIbrary □ SLC Library □ Other				

Sanpete County Records.

Hilda Madsen Longsdorf, Mount Pleasant, 1859-1939. (Salt Lake City, Utah: Mt. Pleasant Pioneer Historical Association, 1939). p. 173.

Building Materials: brick, adobe Building Type/Style: Commercial

Description of physical appearance & significant architectural features:

(Include additions, alterations, ancillary structures, and landscaping if applicable)

Built in 1892 and rebuilt in 1951, this building shows not exterior evidence of its original appearance.

Statement of Historical Significance:

☐ Aboriginal Americans

□ Agriculture

☐ Architecture

☐ The Arts

□ Commerce

□ Communication

□ Conservation

□ Education

□ Industry

□ Exploration/Settlement

■ Military □ Mining

☐ Minority Groups

□ Political ☐ Recreation □ Religion ☐ Science

☐ Socio-Humanitarian ☐ Transportation

Built in 1898 as the "Equitable Block" and housed the "Equitable Co-op Store," John Hasler, vice-president, the Equitable Block was built by Andrew Madsen and C.W. Anderson. The co-op store was on the first floor and Madsen and Anderson operated a theatre and dance hall on the second floor. Plays were put on here and "home dramatics, etc. as well as the C.C.A. Christensen panoramas." The scenery for the hall was painted by C.C.A. Christensen.

In the fire of 1898, the building and its goods suffered damage estimated to have been worth \$5,000. After the fire, the building was known as the "Progress Building" and housed the "Progress Mercantile Co.," James Larsen, president, F.C. Jensen, vicepresident. Amasa and Orange M. Aldrich occupied the building before building their own store in 1901. In 1933 the "Barnett and Larsen Drug Store" was established in the building.

Due to structural weakening caused by fire damage, the former two story building of brick and stone was reduced to one story and was remodeled to its present appearance in 1951. The "Manti-LaSal Forest Ranger" offices and a clothing store have occupied the building since reconstruction.



Site No. SP 16-13

Researcher: Allen D. Roberts

Date: May 1978

Utah State Historical Society Historic Preservation Research Office

Structure/Site Information Form

1	Street Address: 74 We.	st Main			Plat	Bl29	Lot3-10		
CATIC	Name of Structure: Cor				T.	R.	S.		
TE	Present Owner: James	Neil Jorgensen		UTM:					
IDENTIFICATION	Owner Address: 359		Tax #:						
2	Original Owner:		Construction	on Date: ca. 18	₉₈ Demol	ition Da	ate:		
	Original Use: comme	rcial							
AGE/CONDITION/USE	Present Use: Single-Family Multi-Family Public Commercial	□ Park □ Industrial □ Agricultural	□ Vacant □ Religiou □ Other	S	Occi	upants			
-	Building Condition: Excellent Good Deteriorated	□ Site □ Ruins	Integrity: Unaltered Minor Alterat Major Alterat						
STATUS C	Preliminary Evaluation Significant Contributory Not Contributory Intrusion	า:		Final Register S National Landmark National Register State Register		urce			
4	Photography: Date of Slides: Views: Front Side Rea	ır □ Other □		Photographs: Front □ Side □ Rear	□ Other □				
DOCUMENTATION	Research Sources: Abstract of Title Plat Records Plat Map Tax Card & Photo Building Permit Sewer Permit Sanborn Maps	☐ City Directories ☐ Biographical Encyc ☐ Obituary Index ☐ County & City Histo ☐ Personal Interviews ☐ Newspapers ☐ Utah State Historica	ories	□ LDS Church Ard □ LDS Genealogid □ U of U Library □ BYU Library □ USU LIbrary □ SLC Library □ Other					

Bibliographical References (books, articles, records, interviews, old photographs and maps, etc.):

Building Materials: brick Building Type/Style: Commercial

Description of physical appearance & significant architectural features:

(Include additions, alterations, ancillary structures, and landscaping if applicable)

Following a fire in 1971, the facade was rebuilt in a plain contemporary style.

Statement of Historical Significance:

- ☐ Aboriginal Americans
- □ Agriculture
- □ Architecture
- □ The Arts
- □ Commerce

- □ Communication
- □ Conservation
- □ Education

- □ Industry
- □ Exploration/Settlement
- □ Mining □ Minority Groups
 - □ Political ☐ Recreation

□ Military

- ☐ Religion
- □ Science
- ☐ Socio-Humanitarian
- ☐ Transportation

Reportedly built in 1894, this building does not appear on Sanborn maps until after 1898. As the fire of 1898 ravaged this area, it is estimated that the present building (actually erected as two separate stores, but connected by a common facade in 1971) was built during or after 1898.

The building historically housed Safeway Stores on its east side and a barber shop on the west side. The "Country Squire," a clothing store, has occupied the building since 1971.



Site No. SP 16-14

Researcher: Allen D. Roberts

Date: May 1978

Utah State Historical Society Historic Preservation Research Office

Structure/Site Information Form

IDENTIFICATION	Street Address: 74 West	Main (rear)			Plat	Bl. ₂₉ Lot ₃	
CAT	Name of Structure:				T.	R. S.	
Ē	Present Owner:				UTM	1:	
IDEN	Owner Address:				Tax #	# :	
2	Original Owner:		Constructi	ion Date:	Demoli	tion Date:	
	Original Use: warehou	se					
AGE/CONDITION/US	Present Use: Single-Family Multi-Family Public Commercial	□ Park □ Industrial □ Agricultural	□ Vacant □ Religion □ Other	Religious			
AGE/	Building Condition: Excellent Good Deteriorated	□ Site □ Ruins	Integrity: ☐ Unaltered ☐ Minor Altera ☐ Major Altera	-			
STATUS.	Preliminary Evaluation: Significant Contributory Not Contributory Intrusion			Final Register National Landmark National Register State Register		urce	
4	Photography: Date of Slides: Views: Front □ Side □ Rear □	Other □		of Photographs: : Front □ Side □ Rear	□ Other □		
DOCUMENTATION	Research Sources: Abstract of Title Plat Records Plat Map Tax Card & Photo Building Permit Sewer Permit Sanborn Maps	☐ City Directories ☐ Biographical Encyclo ☐ Obituary Index ☐ County & City Histori ☐ Personal Interviews ☐ Newspapers ☐ Utah State Historical	es	□ LDS Church Ar □ LDS Genealogi □ U of U Library □ BYU Library □ USU LIbrary □ SLC Library □ Other	• · · · · ·		

Bibliographical References (books, articles, records, interviews, old photographs and maps, etc.):

Building Materials:

metal

Building Type/Style: Warehouse

Description of physical appearance & significant architectural features:

(Include additions, alterations, ancillary structures, and landscaping if applicable)

Statement of Historical Significance:

- □ Aboriginal Americans
- □ Agriculture
- □ Architecture
- ☐ The Arts
- □ Commerce

- □ Communication
- □ Conservation
- □ Education
- □ Exploration/Settlement
- □ Industry

- ☐ Military
- □ Mining
- □ Minority Groups
- □ Political
- □ Recreation

- ☐ Religion
- □ Science
- ☐ Socio-Humanitarian
- ☐ Transportation

This metal-sheathed warehouse is located directly behind the Wasatch Block and was probably built in the last thirty years by either J.C. Penney Co. or the Big V Department Store, both recent occupants of the Wasatch Block



Site No. _____SP 16-15

Researcher: Allen D. Roberts

Date: May 1978

Utah State Historical Society Historic Preservation Research Office

Structure/Site Information Form

7 2 0	Street Address: 56 We	est Main			Plat	Bl. ₂	9 Lot 3–11
САТІ	Name of Structure: Wa	satch Block			Т.	R.	S.
Ţ	Present Owner: Nada	Lund			UTM	:	
IDENTIFICATION	Owner Address:				Tax #	ŧ:	
2	Original Owner: Abram	Johnson/ Erastus		n Date:1892,1	_{L898} Demoli	tion D	ate:
	Original Use: comme	rcial	Kofford				
AGE/CONDITION/USE	Present Use: Single-Family Multi-Family Public Commercial	□ Park □ Industrial □ Agricultural	□ Vacant □ Religious □ Other			ıpants ''V'' Di	: Iscount
	Building Condition: Excellent Good Deteriorated	□ Site □ Ruins	Integrity: Unaltered Minor Alteration Major Alteration				
STATUS.	Preliminary Evaluatio Significant Contributory Not Contributory Intrusion	n:		Final Register National Landmar National Register State Register		urce	
4	Photography: Date of Slides: Views: Front Side Rea	ar □ Other □		Photographs: ront □ Side □ Rear	□ Other □		
DOCUMENTATION	Research Sources: Abstract of Title Plat Records Plat Map Tax Card & Photo Building Permit Sewer Permit Sanborn Maps City Directories Directories Solid Directories County & City Directories Directories Directories Directories County & City Directories Dire		□ U of U Library stories □ BYU Library ws □ USU Library □ SLC Library				
	Sanborn Maps	1 Otali State i listori	our coolety Elerary	_ 0			

Sanpete County Records.

Hilda Madsen Longsdorf, <u>Mount Pleasant</u>, 1859-1939. (Salt Lake City, Utah: Mt. Pleasant Pioneer Historical Association, 1939) p. 169.

Building Materials: brick, adobe Building Type/Style:

Victorian commercial

Description of physical appearance & significant architectural features:

(Include additions, alterations, ancillary structures, and landscaping if applicable)

The Wasatch Block is a two story brick commercial building. The elaborate corbelled and paneled brick parapet includes a metal plaque in the center with the name "Wasatch Block" in stampled metal. Beneath the plaque a large eliptically arched window opening is divided into three parts by Eastlake mullion trim. The two side bays each have a pair of round arched windows. The second floor windows and frames are nearly all intact. The first floor windows have been replaced with aluminum sash and the transom area is covered with a large metal and plastic sign.

Statement of Historical Significance:

- ☐ Aboriginal Americans
- □ Agriculture
- ☐ Architecture
- ☐ The Arts
- □ Commerce

- □ Communication
- □ Conservation
- ☐ Education

□ Industry

- □ Exploration/Settlement

- ☐ Minority Groups
 - □ Political □ Recreation

□ Military

□ Mining

- ☐ Socio-Humanitarian
- ☐ Transportation

□ Religion

□ Science

This building is significant as one of the more elaborate examples of Victorian commercial architecture on Main Street.

In 1891, the Wasatch Mercantile Co. was organized by Abram Johnson and Erastus Kofford, who later built the Wasatch Block.

Although one source places the date of construction of this building at 1892, it is likely that the building was substantially or entirely rebuilt during or after 1898. Its adobe walls, and the presence of a similarly sized two-story building on pre-fire 1898 Sanborn map suggest that the 1892 building exists but was rebuilt and refaced in the architectural style given commercial buildings in the district after the fire.

The building was known as the "Wasatch Block" as indicated by an extant inscription plaque. It housed a general store, then the "Star Theatre," and more recently, "J.C. Penny and Company." (1926) Presently, the "Big V Department Store" occupies the building_

RECEIVED 6 SEP 1979 NATIONAL REGISTER

Researcher: Allen D. Roberts

Date:

May 1978

Site No. SP 16-16

Utah State Historical Society Historic Preservation Research Office

Structure/Site Information Form

1	Stroot Address: 12					Plat	ום	Lot	
ATIO	Street Address: 43 West Name of Structure: Big V		/Can CD 16	1.5\		T.	R.	₂₉ Lot ₄₋₁ S.	
IDENTIFICATION	Present Owner: Nada Lur		s (see or ro)—T3)		UTM		<u> </u>	
DEN	Owner Address:	·			Tax #:				
2	Original Owner:		Construction	on Date:	ca. 18	398 Demol	ition l	Date:	
	Original Use:								
AGE/CONDITION/USE	Present Use: Single-Family Multi-Family Public Commercial	□ Park □ Industrial □ Agricultural	□ Vacant □ Religiou □ Other	s		Occ	upant	:s:	
AGE/0	Building Condition: Excellent Good Deteriorated	□ Site □ Ruins	Integrity: □ Unaltered □ Minor Alterat ☑ Major Alterat						
3 STATUS	Preliminary Evaluation: Significant Contributory Not Contributory Intrusion			Final Re National National State Re	Landmark Register	Status: District Multi-Reso Thematic	urce	-	
4	Photography: Date of Slides: Views: Front □ Side □ Rear □	Other □		f Photograph Front □ Side		□ Other □			
DOCUMENTATION	Research Sources: Abstract of Title Plat Records Plat Map Tax Card & Photo Building Permit Sewer Permit Sanborn Maps	☐ City Directories ☐ Biographical Encyclop ☐ Obituary Index ☐ County & City Historie ☐ Personal Interviews ☐ Newspapers ☐ Utah State Historical S	es	□ LDS	LIbrary Library				

Bibliographical References (books, articles, records, interviews, old photographs and maps, etc.):

	-
1	
į	J
	꿆

Building Materials:

Building Type/Style:

Description of physical appearance & significant architectural features:

(Include additions, alterations, ancillary structures, and landscaping if applicable)

Covered by the metal front of the Big V Department Store.

Statement of Historical Significance:

- ☐ Aboriginal Americans
- □ Agriculture
- ☐ Architecture
- ☐ The Arts
- ☐ Commerce

- □ Communication
- ☐ Conservation
- □ Education
- ☐ Exploration/Settlement
- □ Industry

- □ Military
- □ Mining
- ☐ Minority Groups
- □ Political
- ☐ Recreation

- □ Religion
- ☐ Science
- ☐ Socio-Humanitarian
- ☐ Transportation

The original facade may be underneath the present metal sheathing.



searcher: Allen D. Roberts

Researcher: All Date: May 1978

Site No. SP 16-17

Utah State Historical Society Historic Preservation Research Office

Structure/Site Information Form

1 20	Street Address:				Plat	BI. 3	29 Lot 4-1	
ATIC	Name of Structure: Shoe	Shop			Т.	R.	S.	
TEIC	Present Owner: Alten R.		······································		UTM	:		
IDENTIFICATION	Owner Address: 55 South		Pleasant, Uta	ah	Tax #	<i>‡</i> :		
2	Original Owner:		Construction	on Date:ca.1939	Demoli	tion D	ate:	
	Original Use: commerci	Lal						
N N	Present Use:				Оссі	upants	ants:	
AGE/CONDITION/USE	☐ Single-Family ☐ Multi-Family ☐ Public ☐ Commercial	☐ Park ☐ Industrial ☐ Agricultural	□ Vacant □ Religiou □ Other	s	Zabriski	e Shoe	e Repair	
AGE/	Building Condition: Excellent Good Deteriorated	□ Site □ Ruins	Integrity: □ Unaltered □ Minor Alterat ☑ Major Alterat					
STATUS.	Preliminary Evaluation: Significant Contributory Not Contributory Intrusion			Final Register		urce		
4	Photography: Date of Slides: Views: Front □ Side □ Rear □	Other □		f Photographs: Front □ Side □ Rear	□ Other □			
TATIO	Research Sources:	W 011 B1 11 11		5 L DO OL		· · · · · · · · · · · · · · · · · · ·	· · · · · · · · · · · · · · · · · · ·	
DOCUMENTATION	□ Abstract of Title ✓ Plat Records ✓ Plat Map ✓ Tax Card & Photo □ Building Permit □ Sewer Permit ✓ Sanborn Maps	☐ City Directories ☐ Biographical Ency ☐ Obituary Index ☐ County & City Hist ☐ Personal Interview ☐ Newspapers ☐ Utah State Historic	cories es	☐ LDS Church Ard ☐ LDS Genealogid ☐ U of U Library ☐ BYU Library ☐ USU LIbrary ☐ USU LIbrary ☐ SLC Library ☐ Other				
	Bibliographical Reference	CES (books, articles, re	ecords, interviews, old	photographs and maps	, etc.):			

Sanpete County Records.

Building Materials:

Building Type/Style:

Description of physical appearance & significant architectural features:

(Include additions, alterations, ancillary structures, and landscaping if applicable)

This narrow one story building has a metal facade above the recessed entry bay. The facade is in need of maintenance.

Statement of Historical Significance:

- ☐ Aboriginal Americans
- □ Agriculture
- ☐ Architecture
- ☐ The Arts
- ☐ Commerce

- □ Communication
- □ Conservation
- □ Education
- □ Exploration/Settlement
- □ Industry

- ☐ Military
- ☐ Mining
- ☐ Minority Groups
- ☐ Political
- □ Recreation

- ☐ Religion
- ☐ Science
- ☐ Socio-Humanitarian
- ☐ Transportation

The small scale, and the metal and wood materials of this building contribute to the architectural character of Main Street

Building records list the date of construction of this building as 1939. trim and the use of stamped metal might indicate an earler construction date. building was erected in what was originally an alley. It was used as a cafe and is now occupied by the Gail Zabriskie Shoe Shop.



Researcher: Date:

Site No. SP 16-18

Utah State Historical Society Historic Preservation Research Office

Structure/Site Information Form

IDENTIFICATION —	Street Address: 48 W	est Main Street				Plat	Bl. ₂	₉ Lot	4-1:
CATI	Name of Structure: N	orth Sanpete Bank				T.	R.	S.	
Ē	Dragget Owner	n R. Brotherson				UTM	l:		
IDEN	Owner Address:	outh 300 West, Mt.	Pleasant. Ut	ah		Tax	‡ :		
2		h Sanpete Bank	Construction		1899	Demol	ition D	ate:	
	Original Use: bank								
AGE/CONDITION/USE	Present Use: Single-Family Multi-Family Public Commercial	□ Park □ Industrial □ Agricultural	□ Vacant □ Religious □ Other			Occ	upants	3 :	
AGE/(Building Condition: Excellent Good Deteriorated	□ Site □ Ruins	Integrity: Unaltered Minor Alteration Major Alteration						
3 STATUS	Preliminary Evaluation Significant Contributory Not Contributory Intrusion	ղ:		Final Reg National La National Re State Regis	ındmark egister		urce		
4	Photography: Date of Slides: Views: Front Side Rea	r □ Other □		Photographs: ront □ Side (□ Rear □	□ Other □			
DOCUMENTATION	Research Sources: Abstract of Title Plat Records Plat Map Tax Card & Photo Building Permit Sewer Permit Sanborn Maps	☑ City Directories ☑ Biographical Encycle ☑ Obituary Index ☑ County & City Histor ☑ Personal Interviews ☑ Newspapers ☑ Utah State Historical	ies	□ LDS Ch □ LDS Ge □ U of U L □ BYU Lit □ USU LIt □ SLC Lib □ Other	nealogica ibrary orary orary				

Sanpete County Records.

Hilda Madsen Longsdorf, <u>Mount Pleasant</u>, 1859-1939. (Salt Lake City, Utah: Mt. Pleasant Pioneer Historical Association, 1939), p. 183.

Building Materials: brick, stone

Building Type/Style: Romanesque commercial

Description of physical appearance & significant architectural features:

(Include additions, alterations, ancillary structures, and landscaping if applicable)

The entire masonry portion of the facade is of rusticated stone. volutes decorate the cornice, with a center plaque of large block leters "BANK". three round arched windows on the second floor, and the use of two colors of stone provide variation from the usual brick facades on the street.

Statement of Historical Significance:

- ☐ Aboriginal Americans
- □ Agriculture
- □ Architecture
- ☐ The Arts
- □ Commerce

- □ Communication
- ☐ Conservation
- □ Education
- ☐ Exploration/Settlement

- □ Industry
- □ Military
- □ Mining
- ☐ Minority Groups
- □ Political □ Recreation
- □ Religion □ Science
- ☐ Socio-Humanitarian
- ☐ Transportation

The North Sanpete Bank is the only Romanesque commercial style building on Main Street.

Building records indicate this structure was erected in 1899. It was originally the North Sanpete Bank, which was incorporated in 1906. Local histories record that the new building for this bank was erected in 1906, therefore we have two conflicting dates of construction for this building.

In any event, the North Sanpete Bank was occupied in this building with W.C. Candland as its president until 1933 when the Fairview Bank occupied the bank. The building now houses a cafe.



Site	Nic	SP	16-	-19	
Sile	INC)			

Utah State Historical Society Historic Preservation Research Office

Structure/Site Information Form

IDENTIFICATION	Street Address:	40 West Main Street			Plat	BI. ₂	₉ Lot ₄₋
CAT	Name of Structure	:			T.	R.	S.
Ë	Present Owner:	J. Vernon Staker			UTM	l:	
IDEN	Owner Address:	382 West Main, Mt. Pleas	sant, Utah		Tax #	‡ :	
2	Original Owner:	M.G. Rolph (?)	Construction	on Date: _{ca. 189}	₉ Demoli	tion D	ate:
	Original Use:	grocery store					
AGE/CONDITION/USE	Present Use:				Occi	upants	:
5	☐ Single-Family ☐ Multi-Family	□ Park □ Industrial	□ Vacant □ Religiou	•	Spor	tsman	Cafe
Ž	□ Public	☐ Agricultural	☐ Other	5			
õ	■ Commercial						
(GE/	Building Condition		Integrity:				
•	□ Excellent □ Good	☐ Site □ Ruins	☐ Unaltered☐ Minor Alterat	ione			
	☐ Deteriorated	u nullis	☐ Major Alterat				
3	Preliminary Evalu	lation:		Final Register S	Status:		
STATUS C	☐ Significant			☐ National Landmark			
ATL	☐ Contributory ☐ Not Contributory			□ National Register□ State Register	☐ Multi-Reso☐ Thematic	urce	
ST	□ Intrusion						
4	Photography:			_			
_	Date of Slides:5/78 Views: Front & Side		Date of Photographs: 8/79				
DOCUMENTATION			views:	Front 🗆 Side 🗆 Rear 🗈	J Other LI		
ΤΑΤ	Research Sources			50.01			
EN	 □ Abstract of Title ✓ Plat Records 		edias	□ LDS Church Arc□ LDS Genealogic			
5	Plat Map	✓ Obituary Index	Cuias	□ U of U Library	ar occiety		
ဥ	Tax Card & Photo	☑ County & City Histories	3	☐ BYU Library			
ă	Building Permit			□ USU LIbrary			
	□ Sewer Permit	✓ Newspapers		□ SLC Library			
	🗹 Sanborn Maps		ociety Library	□ Other			

Bibliographical References (books, articles, records, interviews, old photographs and maps, etc.):

Sanpete County Records.

Building Materials:

Building Type/Style: Victorian commercial

Description of physical appearance & significant architectural features:

(Include additions, alterations, ancillary structures, and landscaping if applicable)

A two story brick building, this structure is distinguished by its fine brick detailing. The four two/two sash windows are grouped under three corbelled, Italianate brick arches, with windows paired in the center arch. Both the brick panels beneath the stone sills and the brick arches above are done in a checkerboard pattern. The parapet above the windows is outlined by a band of brick corbelling and spaced above that a band of vertically coursed brick.

Statement of Historical Significance:

□ Aboriginal Americans

□ Agriculture

□ Architecture

□ The Arts

□ Commerce

□ Communication

□ Conservation

□ Education

□ Exploration/Settlement

□ Industry

□ Military □ Mining

□ Recreation

☐ Minority Groups

□ Political

□ Science

☐ Socio-Humanitarian

☐ Transportation

□ Religion

The brick detailing of this building contributes to the Victorian commercial character of Main Street.

This building was probably erected in 1899, although two other sources give the date of construction as 1901 or 1905. The style of the building conforms with that in the rest of the district during the prefire construction period. was occupied by a dentist on the second floor and had a grocery store on the first floor. By about 1918 it had become the telephone building. The building is occupied (1979) by the Sportsman Cafe.



Researcher: Date:

Utah State Historical Society Historic Preservation Research Office

Structure/Site Information Form

IDENTIFICATION —	Street Address:	36 West Main		Plat Bl. 29 Lot 4-16
FICATIO	Name of Structure	Palace Pharmacy / Harry L. Hansen	Bonanza Discount	T. R. S.
ENTI	Present Owner:	narry L. Hansen		UTM:
	Owner Address:	645 East Main, Mt.		Tax #:
2	_	Palace Pharmacy	Construction Date: 189	9 Demolition Date:
	Original Use:	harmacy		
AGE/CONDITION/USE	Present Use: Single-Family Multi-Family Public Commercial	□ Park □ Industrial □ Agricultural	□ Vacant □ Religious □ Other	Occupants:
AGE/0	Building Conditio Excellent Good Deteriorated	n: □ Site □ Ruins	Integrity: Unaltered Minor Alterations Major Alterations	
STATUS	Preliminary Evalu Significant Contributory Not Contributory Intrusion	ation:	Final Regist National Land National Register	mark □ District ster □ Multi-Resource
4	Photography: 1 Date of Slides: Views: Front Side	May 1978 □ Rear □ Other □	A: Date of Photographs: Views: Front ' 2 Side □ F	ugust 1979 Rear 🗆 Other 🗆
DOCUMENTATION	Research Sources: Abstract of Title Plat Records Plat Map Tax Card & Photo Building Permit Sewer Permit Sanborn Maps Bibliographical Re	□ City Directories □ Biographical Encycle □ Obituary Index □ County & City Hist □ Personal Interview □ Newspapers □ Utah State Historic	. □ U of U Libra ories □ BYU Librar s □ USU LIbrar □ SLC Librar	alogical Society ary y ry y

Hilda Madsen Longsdorf, <u>Mount Pleasant</u>, 1859-1939 (Salt Lake City, Utah: Mt. Pleasant Pioneer Historical Association, 1939), p. 327.

Building Materials:

stone

Building Type/Style: Victorian Commercial

Description of physical appearance & significant architectural features:

(Include additions, alterations, ancillary structures, and landscaping if applicable)

The facade of the Palace Pharmacy is divided into two bays by large stone pilasters, with simple, circular patterning on the capitals. The paned windows are framed by very heavy, rusticated stone arches. The parapet wall is divided by a dentilled cornice with a band of rusticated stone above and a large, carved plaque.

Statement of Historical Significance:

- □ Aboriginal Americans
- ☐ Agriculture
- ☐ Architecture
- ☐ The Arts
- □ Commerce

- $\ \square \ \ Communication$
- □ Conservation
- ☐ Education
- ☐ Exploration/Settlement
- □ Industry

- □ Military
- ☐ Mining
- ☐ Minority Groups☐ Political☐ Recreation
- ☐ Science
 - □ Socio-Humanitarian

□ Religion

☐ Transportation

The Palace Pharmacy, with its uncommon classically inspired detailing, contributes to the architectural character of Main Street.

This building was constructed in 1899 by A. H. Maiben and was originally known as the Palace Pharmacy. Both the name of the building and the date of construction show on a plaque located in the cornice. The many occupants of the building following the drug company were a dentist, an attorney, a hardware store, and a barber shop. It presently (1979) is occupied by the Bonanza Discount Store.



Researcher: Date:

Utah State Historical Society Historic Preservation Research Office

Structure/Site Information Form

NO O	Street Address:	30 West Main				Plat	BI.29	Lot 4-17
CAT	Name of Structure	e: Lundberg Block				T.	R.	S.
Ē	Present Owner:	Andrew F. Johansen				UTM	:	
IDENTIFICATION	Owner Address:	439 South 200 West				Tax #	‡ :	
2	Original Owner:	August Lundberg	Constructi	on Date:	1888	Demoli	tion Da	ate:
	Original Use:							
AGE/CONDITION/USE	Present Use: sto Single-Family Multi-Family	re □ Park □ Industrial	□ Vacant □ Religiou	JS			upants:	s Grocery
ONOC	□ Public □ Commercial	☐ Agricultural	□ Other			narr	Dean	s Grocer
	Building Condition Excellent Good Deteriorated	O n: □ Site □ Ruins	Integrity: Unaltered Minor Altera Major Altera					
3	Preliminary Evalu	uation:		Final Re	egister S	Status:		
STATUS	☐ Significant ☐ Contributory ☐ Not Contributory ☐ Intrusion			□ Nationa □ Nationa □ State Re		☐ District☐ Multi-Reso☐ Thematic	urce	
4	Photography: Date of Slides: 5 Views: Front Side	/78 □ Rear □ Other □		of Photograph : Front □ Sid		/79 □ Other □		
ATIC	Research Sources);						
DOCUMENTATION	 □ Abstract of Title □ Plat Records □ Plat Map □ Tax Card & Photo □ Building Permit □ Sewer Permit □ Sanborn Maps 	☐ City Directories☐ Biographical Ency☐ Obituary Index☐ County & City His☐ Personal Interview☐ Newspapers☐ Utah State Histori	tories vs	□ LDS	Library Library			

Sanpete County Records.

Hilda Madsen Longsdorf, <u>Mount Pleasant, 1859-1939</u>. (Salt Lake City, Utah: Mt. Pleasant Pioneer Historical Association, 1939), p. 166.

Building Materials:

Building Type/Style:

Description of physical appearance & significant architectural features:

(Include additions, alterations, ancillary structures, and landscaping if applicable)

The Lundberg Block, though only one story, has a very high brick parapet wall which makes its facade nearly as high as the two story buildings in this group. A recessed panel in the parapet includes a band of brick corbelling at the top of the panel. Four very large brackets project from the cornice.

Statement of Historical Significance:

☐ Aboriginal Americans
☐ Agriculture

☐ Architecture
☐ The Arts

☐ Commerce

☐ Communication

□ Conservation

□ Education

□ Exploration/Settlement

□ Industry

□ Military

☐ Mining

☐ Minority Groups
☐ Political

□ Recreation

□ Science □ Socio-H

☐ Socio-Humanitarian☐ Transportation

□ Religion

The Lundberg Block, a single story structure in an intact row of two story buildings in scale because of a high parapet wall and materials, and contributes to the historic architecture of Main Street.

This structure was built in 1888 by August Lundberg. The original name of the building was the Lundberg Block. This name was located in the fancy top of the cornice. This pediment has now been removed. The building was occupied by the Consolidated Wagon and Machine Company and later the John Deere Company. It originally had a large bay which admitted loaded wagons. It was much like a garage door. On the side of the building it said "John Deere Quality Fram Equipment." The building has been occupied by Johansens Grocery for about the last forty years.



Researcher: Allen D. Roberts
Date: May 1978 Date:

Site No. _SP-16-22

Utah State Historical Society Historic Preservation Research Office

Structure/Site Information Form

NO O	Street Address: 24 We	est Main			Plat	BI.	29Lot	4-18
CAT	Name of Stru Passtime	Billiards /L	undberg's Dentis	st Office	T.	R.	S.	
Ħ	Present Owner: Mt. P.				s UTM	:		
IDENTIFICATION	Owner Address: 24	West Main			Tax #	# :		
2	Original Owner: Augus	st Lundberg	Construction	n Date: ca: 189	9 Demoli	tion [Date:	
	Original Use:							
ž	Present Use:				Occi	ıpant	s:	
AGE/CONDITION/USE	☐ Single-Family ☐ Multi-Family ☐ Public ☑ Commercial	☐ Park ☐ Industrial ☐ Agricultural	□ Vacant □ Religious □ Other		Utah and (e Liqu llows	or
	Building Condition: Excellent Good Deteriorated	□ Site □ Ruins	Integrity: □ Unaltered ☑ Minor Alteratio □ Major Alteratio	· · · ·				
STATUS C	Preliminary Evaluation Significant Contributory Not Contributory Intrusion	:	I I			urce		
4	Photography: Date of Slides: Views: Front □ Side □ Rear	□ Other □		hotographs: ont □ Side □ Rear □	Other □			
ATIC	Research Sources:							
DOCUMENTATION	☐ Abstract of Title ☐ Plat Records ☐ Plat Map ☐ Tax Card & Photo ☐ Building Permit ☐ Sewer Permit ☐ Sanborn Maps	City Directories County & City His	tories /s	☐ LDS Church Archi ☐ LDS Genealogical ☐ U of U Library ☐ BYU Library ☐ USU LIbrary ☐ SLC Library ☐ Other				

Sanpete County Records

Building Materials: brick

Building Type/Style:

Victorian commercial

Description of physical appearance & significant architectural features:

(Include additions, alterations, ancillary structures, and landscaping if applicable)

This is a two-story Victorian commercial building. It has a flat roof surrounded by a brick parapet. The brick front (south) facade is divided vertically into two unequal parts by the brick pilasters which extend above the cornice. The corbelled brick cornice has a different pattern on the smaller west portion of the facade than it does on the cast. The second story front windows, two on the east, one on the west, have brick arched openings with projecting drip molding. The windows themselves are 1-over-1 pane double hung wooden units with arched top upper sash. The first story has wooden store fronts that are probably original, with a band of vertical transam windows above. On the west is the door for the stairs that lead to the upstairs lodge rooms, while on the east is the main commercial store front with a recessed center entry.

Statement of Historical Significance:

- □ Aboriginal Americans
- $\quad \square \ \, \mathsf{Agriculture}$
- □ Architecture
- ☐ The Arts
- □ Commerce

- □ Communication
- □ Conservation
- ☐ Education
- ☐ Exploration/Settlement
- □ Industry
- □ Military
- □ Mining
- ☐ Minority Groups
- □ Political
 □ Recreation
- □ Religion
 □ Science
- ☐ Socio-Humanitarian
- ☐ Transportation

This building was built in approximately 1899 for August Lundberg and may have been in two separate sections in as much as the cornice work on the far left portion of the building is different from that found on the right hand section of the building. Old photographs show that Doctor A. Lundberg, dentist, occupied the upper floor of the western portion of the building. The bottom floor was occupied by PASTIME Billiards hall and was also a saloon. A sign over the front entry said "Dr. Lundberg's Dental Parlors". The building was later occupied by New Resort Saloon and Charlie Holbergs' Saloon. Later the International Order of Oddfellows or I.O.O.F. occupied the small western part of the building while the Utah State Liquor Agency occupied the right or eastern part of the building.



Researcher: Date:

Utah State Historical Society Historic Preservation Research Office

Structure/Site Information Form

1							
NO.	Street Address:	14 West Main			Plat	Bl.29	Lot ₄₋₂₀ ,
САТ	Name of Structure	9: Gamble's			T.	R.	S.
HE	Present Owner:	Jack Rowlett			UTM	l:	
IDENTIFICATION -	Owner Address:	Box V, Mt. Pleasant			Tax #	‡ :	
2	Original Owner:	Consolidated Furniture	Construction I	Date: 1927	Demoli	tion Da	ate:
	Original Use:	Furniture store					
AGE/CONDITION/USE	Present Use: Single-Family Multi-Family Public Commercial	□ Park □ Industrial □ Agricultural	□ Vacant □ Religious □ Other		Оссі	upants:	
	Building Condition Excellent Good Deteriorated	ON: □ Site □ Ruins	Integrity: Unaltered Minor Alterations Major Alterations				
3	Preliminary Eval	uation:	Fi	nal Register s	Status:		
STATUS Q	☐/Significant ☑ Contributory ☐ Not Contributory ☐ Intrusion			National Landmark National Register State Register		urce	
4	Photography: Date of Slides: ,5/7 Views: Front (1) Side	8 □ Rear □ Other □	Date of Pho Views: Fron	otographs: 8/7 ot ♂ Side □ Rear			
ATIC	Research Sources	s:					
DOCUMENTATION	☐ Abstract of Title Plat Records Plat Map Tax Card & Photo Building Permit Sewer Permit Sanborn Maps	City Directories Biographical Encyclo Cobituary Index County & City Historic Personal Interviews Newspapers Utah State Historical	es	□ LDS Church Ard □ LDS Genealogic □ U of U Library □ BYU Library □ USU LIbrary □ SLC Library □ Other			

Bibliographical References (books, articles, records, interviews, old photographs and maps, etc.):

Sanpete County Records.

Hilda Madsen Longsdorf, Mount Pleasant, 1859-1939. (Salt Lake City, Utah: Mt. Pleasant Pioneer Historical Association, 1939), p. 203.

Building Materials: brick

Building Type/Style:

Prairie Style

Description of physical appearance & significant architectural features:

(Include additions, alterations, ancillary structures, and landscaping if applicable)

This is a one and a half story commercial structure that shows influence of the Prairie Style. It is built of dark brown brick and has horizontal proportions. There is a horizontal band of windows above the canopy that shelters the sidewalk. Inside, the furniture showroom is a tall, one story space with a mezzanine at the rear. A large plastic sign was added to the building in 1978, obscuring much of the front facade.

Statement of Historical Significance:

- ☐ Aboriginal Americans
- □ Agriculture
- □ Architecture
- □ The Arts
- ☐ Commerce

- □ Communication
- □ Conservation
- ☐ Education
- □ Exploration/Settlement
- □ Industry

- □ Military
- □ Mining
- ☐ Minority Groups
- □ Political
- □ Recreation

- □ Religion
- □ Science
- ☐ Socio-Humanitarian
- ☐ Transportation

This building was constructed in 1927 by the Consolidated furniture Co. It was erected by F.C. Jensen. It replaced an earlier two story frame building in which the furniture company had formerly operated. The building was owned until a few years ago by the original tenant. In 1973 it was sold and now (1979) is operated as "Gamble's," a furniture store.



Site No. SP 16-24

Researcher: Allen Roberts

Date: May 1978

Utah State Historical Society Historic Preservation Research Office

Structure/Site Information Form

Street Address:				Plat	BI.	29Lot	4
Name of Structure: Dairy	Freez			T.	R.	S.	
Present Owner: Jack Je	ensen			UTM	:		
Owner Address: Mt. Ple	easant, Utah			Tax #	ŧ:		
Original Owner:		Construction	on Date: 1960	Demoli	tion	Date:	
Original Use:							
Present Use: Single-Family Multi-Family Public Commercial	☐ Park ☐ Industrial ☐ Agricultural	□ Vacant □ Religiou □ Other	s	Оссі	ıpant	is:	
Building Condition: Excellent Good Deteriorated	□ Site □ Ruins						
Preliminary Evaluation: Significant Contributory Not Contributory Intrusion			•	k □ District	urce		
Photography: Date of Slides: 5/78 Views: Front Side Rear Rear			Front ➡Side □ Rear	□ Other □			
☐ Plat Records ☐ Plat Map ☐ Tax Card & Photo ☐ Building Permit ☐ Sewer Permit ☐ Sanborn Maps	☐ Biographical Encyclop ☐ Obituary Index ☐ County & City Historie ☐ Personal Interviews ☐ Newspapers	es	☐ LDS Genealog☐ U of U Library☐ BYU Library☐ USU Library☐ SLC Library☐ Other	ical Society			
	Name of Structure: Dairy Present Owner: Jack Je Owner Address: Mt. Ple Original Owner: Original Use: Present Use: Single-Family Multi-Family Public Commercial Building Condition: Excellent Good Deteriorated Preliminary Evaluation: Significant Contributory Not Contributory Intrusion Photography: Date of Slides: 5/78 Views: Front Side Rear Research Sources: Abstract of Title Plat Records Plat Map Tax Card & Photo Building Permit Sewer Permit	Name of Structure: Dairy Freez Present Owner: Jack Jensen Owner Address: Mt. Pleasant, Utah Original Owner: Original Use: Present Use: Single-Family Park Industrial Public Agricultural Commercial Public Ruins Building Condition: Excellent Site Ruins Preliminary Evaluation: Significant Contributory Not Contributory Not Contributory Vintrusion Photography: Date of Slides: 5/78 Views: Front Side Rear Other Research Sources: Abstract of Title City Directories Biographical Encyclop Obituary Index Plat Records Biographical Encyclop Obituary Index Plat Records Biographical Encyclop Plat Map Obituary Index Tax Card & Photo County & City Histories Building Permit Personal Interviews Sewer Permit Newspapers	Name of Structure: Dairy Freez Present Owner: Jack Jensen Owner Address: Mt. Pleasant, Utah Original Owner: Construction Original Use: Present Use: Single-Family Park Vacant Religiou Agricultural Other Gommercial Religiou Other Facellent Site Unaltered Minor Alterat Minor Alterat Major Alterat Major Alterat Freliminary Evaluation: Significant Contributory Not Contributory Not Contributory Not Contributory Photography: Date of Slides: 5/78 Views: Front Side Rear Other Date of Views: Research Sources: Abstract of Title Side Rear Other Date of Views: Research Sources: Abstract of Title Side Rear Other Date of Views: Plat Records Sides Rear Other Personal Interviews Building Permit Personal Interviews Sewer Permit Newspapers	Name of Structure: Dairy Freez Present Owner: Jack Jensen Owner Address: Mt. Pleasant, Utah Original Owner: Construction Date: 1960 Original Use: Present Use: Single-Family Park Peligious Religious Public Agricultural Other Commercial Building Condition: Integrity: Excellent Site Unaltered Good Ruins Minor Alterations Preliminary Evaluation: Final Register Significant Major Alterations Preliminary Evaluation: Site National Agricultural Contributory Not Contributory Not Contributory State Register Photography: Date of Slides: 5/78 Date of Photographs: 8/Views: Front Side Rear Other Date of Photographs: 8/Views: Front Side Rear Other Date of Photographs: 1/2 Views: Front Side Rear Other Date of Photographs: 1/2 Views: Front Side Rear Other Date of Photographs: 1/2 Views: Front Side Rear Other Date of Photographs: 1/2 Views: Front Side Rear Other Date of Photographs: 1/2 Views: Front Side Rear Other Date of Photographs: 1/2 Views: Front Side Rear Date of Photograp	Name of Structure: Dairy Freez Present Owner: Jack Jensen Owner Address: Mt. Pleasant, Utah Original Owner: Construction Date: 1960 Demoli Original Use: Present Use: Occu Single-Family Park Pleasant Religious Public Agricultural Religious Public Other Commercial Building Condition: Integrity: Excellent Site Unaltered Major Alterations Deteriorated Ruins Major Alterations Preliminary Evaluation: Final Register Status: Significant Ontributory Side Rear Other Mational Register Multi-Resort State Register Photography: Date of Slides: 5/78 News: Front Side Rear Other Date of Photographs: 8/78 News: Front Side Rear Date of Photographs: 8/78 News: F	Name of Structure: Dairy Freez Present Owner: Jack Jensen Owner Address: Mt. Pleasant, Utah Original Owner: Original Owner: Original Use: Present Use: Single-Family Park Seligious Other Single-Family Industrial Religious Other Commercial Religious Other Commercial Public Major Alterations Deteriorated Ruins Major Alterations Preliminary Evaluation: Significant Major Alterations Significant National Register Status: Significant National Register Multi-Resource Not Contributory State Register Multi-Resource Photography: Date of Slides: 5/78 News: Front Side Rear Other Deteriorated Research Sources: Abstract of Title Sigraphical Encyclopedias Significal Rear Other Deteriorated Research Sources: Abstract of Title Sigraphical Encyclopedias Detards Side Rear Other Detards Side Rear Other Side Rear Other Side Rear Sources: Abstract of Title Sigraphical Encyclopedias Detards Substract of Title Research Oblituary Index Detards Substract Society Plat Map Oblituary Index Detards Substract Substract Substract Substract Presonal Interviews Substract Substract Substract Substract Presonal Interviews Substract S	Name of Structure: Dairy Freez Present Owner: Jack Jensen Owner Address: Mt. Pleasant, Utah Original Owner: Original Owner: Original Use: Present Use: Single-Family Park Public Agricultural Other Public Agricultural Other Commercial Building Condition: Excellent Site Unaltered Major Alterations Deteriorated National Landmark District Significant National Agricultural National Register Not Contributory National Register Multi-Resource National Register National Register Multi-Resource National Register National Registe

Bibliographical References (books, articles, records, interviews, old photographs and maps, etc.):

Sanpete County Records.

5	Architect/Builder:
Ä	Building Materials

uilding Materials: Building Type/Style:

Description of physical appearance & significant architectural features:

(Include additions, alterations, ancillary structures, and landscaping if applicable)

See attached photograph.

6	Statement of Histori	cal Significance:		
J	□ Aboriginal Americans	□ Communication	☐ Military	☐ Religion
≿	□ Agriculture	□ Conservation	☐ Mining	□ Science
Ö	□ Architecture	☐ Education	☐ Minority Groups	☐ Socio-Humanitarian
ST	☐ The Arts	□ Exploration/Settlement	□ Political	□ Transportation
豆	☐ Commerce	□ Industry	□ Recreation	·

This drive-in represents an intrusion into the historic district.



Site No. SP 16-25

Researcher: Allen Roberts

Date: May 1978

Utah State Historical Society Historic Preservation Research Office

Structure/Site Information Form

1 NO	Street Address: 19 Nort	h State			Plat _A Bl. ₂₉ Lot ₄
CATI	Name of Structure: Mil		nop		T. R. S.
TIF	Present Owner: Dail E				UTM:
IDENTIFICATION	Owner Address: 287 No	rth 100 East, M	. Pleasant		Tax #:
2	Original Owner: E.G. M	ills	Construction	on Date: ca. 19	Demolition Date:
	Original Use: optome	try shop			
AGE/CONDITION/USE	Present Use: Single-Family Multi-Family Public Commercial	□ Park □ Industrial □ Agricultural	□ Vacant □ Religiou □ Other	s	Occupants:
	Building Condition: Excellent Good Deteriorated	□ Site □ Ruins	Integrity: Unaltered Milnor Alterat Major Alterat		
STATUS 📞	Preliminary Evaluation Significant Contributory Intrusion	:		Final Register National Landmark National Register State Register	
4	Photography: Date of Slides: 5/78 Views: Front Side □ Rear	□ Other □	Date of Views:	f Photographs: 8/79 Front □ Side □ Rear	□ Other □
DOCUMENTATION	Research Sources: Abstract of Title Plat Records Plat Map Tax Card & Photo Building Permit Sewer Permit Sanborn Maps	☐ City Directories ☐ Biographical Ency ☐ Obituary Index ☐ County & City His ☐ Personal Interview ☐ Newspapers ☐ Utah State Historie	rclopedias tories vs	□ LDS Church Arc □ LDS Genealogic □ U of U Library □ BYU Library □ USU LIbrary □ SLC Library □ Other	chives

Bibliographical References (books, articles, records, interviews, old photographs and maps, etc.):

Sanpete County Records.

Interview with Mrs. Ruth Jones by Tom Carter, August 13, 1979.

Building Materials: brick

Building Type/Style: Commercial

Description of physical appearance & significant architectural features:

(Include additions, alterations, ancillary structures, and landscaping if applicable)

This is a one story brick commercial building. The facade is divided into two sections, each containing two separate businesses. Brick pilasters accent the facade divisions. The flat roof is fronted by a plain brick parapet.

Statement of Historical Significance:

☐ Aboriginal Americans

☐ Agriculture

☐ Architecture☐ The Arts

ine Ans

□ Commerce

☐ Communication

☐ Conservation

 \square Education

☐ Exploration/Settlement

□ Industry

□ Military

☐ Mining

☐ Minority Groups

☐ Political ☐ Recreation

☐ Religion

☐ Science

☐ Socio-Humanitarian

☐ Transportation

This structure contributes to the historic district because of its early building date and its commercial architectural style.

The building was probably built by Elmer Miller in 1913. Older residents remember that Dr. E.G. Mills the town optometrist was operating here before the 1918 flood which partially destroyed the building. Mills probably rented the south half of the building while Rex Madsen's electrical appliance shop was located in the north half.

E.G. Mills bought the building in 1930. Dail P. Averett was trained in optometry by Mills and took over the building and the practice in 1953.



Researcher: Allen Roberts

Date: May 1978

Site No. _ SP 16-26

Utah State Historical Society Historic Preservation Research Office

Structure/Site Information Form

IDENTIFICATION	Street Address:	155 Harris Martin			Diet	Di	l at
2		155 West Main			Plat	BI.	Lot
[CA]	Name of Structure:	trailer			Т.	R.	S
F	Present Owner:	Dr. J. Bruce _H arless			UTM	:	
IDEI	Owner Address:	Mt. Pleasant, Utah			Tax #	<u>:</u>	
2	Original Owner:	J.B. Harless	Construction	on Date: 1965	Demoli	tion D	ate:
	Original Use:	trailer					
iON/NO!	Present Use: □ Single-Family	□ Park	□ Vacant		Occu	ıpants	S :
AGE/CONDITION/USE	☐ Multi-Family☐ Public☐ Commercial	□ Industrial □ Agricultural	□ Religious □ Other	5			
GE/C	Building Conditio		Integrity:				
•	□ Excellent ☑ Good	□ Site □ Ruins	☐ Unaltered ☐ Minor Alterat	ione			
	□ Deteriorated	L Ruins	□ Major Alterat				
3	Preliminary Evalu	ation:		Final Register S	Status:		
S	□ Significant			☐ National Landmark			
Ë	□ Contributory			□ National Register	□ Multi-Resou	ırce	
STATUS C	☐ Not Contributory ☐ Intrusion			☐ State Register	☐ Thematic		
4	Photography:						
	Date of Slides:	5/78	Date of	Photographs: 8/79			
DOCUMENTATION	Views: Front 🗹 Side		Views:	Front Side 🗆 Rear I	□ Other □		
Ι¥Ι	Research Sources:						
Z	☐ Abstract of Title	☐ City Directories		□ LDS Church Arc			
Σ	☐ Plat Records ☐ Plat Map	☐ Biographical Encyclo ☐ Obituary Index	pedias	□ LDS Genealogic□ U of U Library	ai Society		
ပ္က	☐ Tax Card & Photo	□ County & City Historie	es	☐ BYU Library			
ă	☐ Building Permit	Personal Interviews		□ USU LIbrary			
	□ Sewer Permit	□ Newspapers		☐ SLC Library			
	□ Sanborn Maps	☐ Utah State Historical S	Society Library	□ Other			

Bibliographical References (books, articles, records, interviews, old photographs and maps, etc.):

•		4
-	_	_
	щ	ı
	α	:
	=	•
	۲	•
	C)
	ш	ı
	۰	•
	=	:
	1	
		١

Architect/Builder:		
Building Materials:	Building Type/Style:	-

Description of physical appearance & significant architectural features:

(Include additions, alterations, ancillary structures, and landscaping if applicable)

See attached photograph.

3	Statement	of Historical	Significance:


- ☐ Aboriginal Americans
- ☐ Agriculture
- □ Architecture
- ☐ The Arts
- □ Commerce

- $\hfill\Box$ Communication
- □ Conservation
- □ Education
- ☐ Exploration/Settlement
- □ Industry

- ☐ Military
- ☐ Mining
- ☐ Minority Groups
- □ Political
- ☐ Recreation

- ☐ Religion
- ☐ Science
- ☐ Socio-Humanitarian
- ☐ Transportation

Non-contributory due to style and age.



Researcher: Date:

Site No. SP 16-27

Utah State Historical Society Historic Preservation Research Office

Structure/Site Information Form

1 NO	Street Address:	115 West Main Street			Plat	BI.	Lot
ATI	Name of Structure	City Hall			Т.	R.	S.
TE	Present Owner:	City		,	UTM	:	
IDENTIFICATION	Owner Address:	115 West Main Street,	Mt. Pleasant		Tax #	ŧ:	
2	Original Owner:	Mt. Pleasant City	Construction	Date: 1939	Demoli	tion D	ate:
	Original Use:	City Hall					
AGE/CONDITION/USE	Present Use: Single-Family Multi-Family Public Commercial	□ Park □ Industrial □ Agricultural	□ Vacant □ Religious □ Other		Occı	ıpants	::
AGE/(Building Condition Excellent Good Deteriorated	DN: □ Site □ Ruins	Integrity: □ Unaltered Minor Alteration □ Major Alteration				
STATUS C	Preliminary Evaluation Significant Contributory Not Contributory Intrusion	uation:	0	Final Register Status: National Landmark District National Register District State Register Thematic			
4	Photography: Date of Slides: Views: Front Side	5/78 □ Rear □ Other □	Date of Ph Views: Fro	otographs: 8/79 nt ➡Side □ Rear	□ Other □		
DOCUMENTATION	Research Sources Abstract of Title Plat Records Plat Map Tax Card & Photo Building Permit Sewer Permit Sanborn Maps	City Directories County Biographical Encycle County & City Histor Personal Interviews Newspapers Utah State Historical	ries I Society Library	□ LDS Church Ard □ LDS Genealogid □ U of U Library □ BYU Library □ USU LIbrary □ SLC Library □ Other	al Society		

Sanpete County Records.

Hilda Madsen Longsdorf, <u>Mount Pleasant</u>, 1859-1939. (Salt Lake City, Utah: Mt. Pleasant Pioneer Historical Association, 1939), p. 206.

WPA

Building Materials:

Building Type/Style: International

Description of physical appearance & significant architectural features:

(Include additions, alterations, ancillary structures, and landscaping if applicable)

This two-story building shows influence of the International Style. Its strong, simple rectangular massing and metal frame windows, and minimal decoration are characteristic of the style.

Statement of Historical Significance:

- □ Aboriginal Americans
- □ Agriculture
- □ Architecture
- ☐ The Arts
- □ Commerce

- □ Communication
- □ Conservation
- ☐ Education
- □ Exploration/Settlement
- □ Industry

- ☐ Military
- ☐ Mining
- ☐ Minority Groups
- □ Political □ Recreation

- □ Religion
- □ Science
- □ Socio-Humanitarian
- ☐ Transportation

This city hall building was dedicated August 23, 1939. The building was part of the Works Progress Administration construction program.



Researcher: Allen Roberts Date: May 1978

Site No. SP 16-28

Utah State Historical Society Historic Preservation Research Office

Structure/Site Information Form

1 NOI	Street Address:	97 West Main Street			Plat _A	BI.	40Lot2-1
САТ	Name of Structure	e: Conoco Gas Station			T.	R.	S.
HE	Present Owner:	Edith Elswood			UTM:		
IDENTIFICATION	Owner Address:	294 West 300 North, Mt.	Pleasant, U	Jtah	Tax#	161	.56
2	Original Owner:	Thelma Beaumann	Construction	on Date: 1937	Demolit	ion [Date:
	Original Use:	gas station					
AGE/CONDITION/USE	Present Use: Single-Family Multi-Family Public Commercial	□ Park □ Industrial □ Agricultural	□ Vacant □ Religious □ Other		Occu	pant	s:
	Building Condition Excellent Good Deteriorated	On: □ Site □ Ruins	Integrity: Unaltered Minor Alterati Major Alterati				
STATUS C	Preliminary Evalu Significant Contributory Not Contributory Intrusion	uation:		Final Register National Landmark National Register State Register		rce	
4	Photography: Date of Slides: Views: Front □ Side	□ Rear □ Other □		Photographs: 8/ Front □ Side □ Rear	⁷ 9/79 □ Other □		
ATIC	Research Sources	S:					
DOCUMENTATION	☐ Abstract of Title ☐ Plat Records ☐ Plat Map ☐ Tax Card & Photo ☐ Building Permit ☐ Sewer Permit ☐ Sanborn Maps	☐ City Directories ☑ Biographical Encyclop ☐ Obituary Index ☑ County & City Historie ☑ Personal Interviews ☑ Mewspapers ☑ Utah State Historical S	es	☐ LDS Church Are ☐ LDS Genealogie ☐ U of U Library ☐ BYU Library ☐ USU LIbrary ☐ SLC Library ☐ Other			

Sanpete County Records.

Architect/Builder: Continental Oil Co.

Building Materials: brick

Building Type/Style: commercial

Description of physical appearance & significant architectural features:

(Include additions, alterations, ancillary structures, and landscaping if applicable)

This is a one story brick commercial structure that was originally a gas station. The building was located diagonally on the corner lot so as to face into the intersection and be accessible to traffic.

The building has a square plan and hip roof. The front has an extending canopy which was supported by two brick piers. this overhang was long enough for a car to drive under.

The front extension has now been enclosed.

Statement of	His	storic	cal	Siar	ific	an	ce:

□ Aboriginal Americans

□ Agriculture

□ Architecture

☐ The Arts

□ Commerce

□ Communication

□ Conservation

□ Education

☐ Exploration/Settlement

□ Industry

□ Military

□ Mining

☐ Minority Groups

□ Political

□ Recreation

□ Religion

□ Science

☐ Socio-Humanitarian

□ Transportation

Though a late addition to Main Street, this small gas station's commercial architecture contributes to the general historic character of the district.

This building was constructed in 1937 by Continental Oil Company. The land was leased from Thelma Beauman. In earlier years this lot contained the large frame Presbyterian "home," where teachers from the Wasatch Academy boarded.



Date:

Utah State Historical Society Historic Preservation Research Office

Structure/Site Information Form

						
Street Address:	51 West Main Street			Plat ^A	BI. ⁴⁰ Lc	t 2-12
Name of Structure	9: Liberal Hall			T.	R. S.	
Present Owner:		Mt. Pleasant Senior	Citizens	UTM:		
Owner Address:	123 East 200 North	Mt. Pleasant, UT		Tax #	: 16157	
Original Owner:	Henry McKenna	Construction Da	e: ca: 18			
Original Use:	Religious Services					
Present Use: Single-Family Multi-Family Public Commercial	□ Park □ Industrial □ Agricultural	□ Vacant □ Religious □ Other		Occu	pants:	
Building Conditi Excellent Good Deteriorated	On: □ Site □ Ruins	Integrity: ☐ Unaltered ☐ Minor Alterations ☐ Major Alterations				
Preliminary Eval Significant Contributory Not Contributory Intrusion	uation:	□ Nati □ Nati	onal Landmark onal Register	☐ District	rce	
Photography: Date of Slides:	e □ Rear □ Other □	Date of Photogi Views: Front は	aphs:			: -
□ Abstract of Title ✓ Plat Records ✓ Plat Map ✓ Tax Card & Photo □ Building Permit □ Sewer Permit ✓ Sanborn Maps	City Directories City Directories Biographical Ency Cobituary Index County & City His Personal Interview Newspapers Utah State Histori	yclopedias	□ LDS Church Archives □ LDS Genealogical Society □ U of U Library □ BYU Library □ USU Library □ SLC Library □ Other			
	Name of Structure Present Owner: Owner Address: Original Owner: Original Use: Present Use: Single-Family Multi-Family Commercial Building Conditi Excellent Good Deteriorated Preliminary Eval Significant Contributory Not Contributory Intrusion Photography: Date of Slides: Views: Front Side Research Source: Plat Records Plat Map Tax Card & Photo Building Permit Sewer Permit Sanborn Maps	Name of Structure: Liberal Hall Present Owner: Loren Jackson, Pres. Owner Address: 123 East 200 North Original Owner: Henry McKenna Original Use: Religious Services Present Use: Single-Family	Name of Structure: Liberal Hall Present Owner: Loren Jackson, Pres. Mt. Pleasant Senior Owner Address: 123 East 200 North Mt. Pleasant, UT Original Owner: Henry McKenna Construction Date Original Use: Religious Services Present Use: Single-Family Park Personal Religious Other Multi-Family Park Religious Public Agricultural Religious Other Multi-Family Park Religious Public Religious Public Religious Other Multi-Family Park Religious Public Religious Other Major Alterations Preliminary Evaluation: Integrity: Major Alterations Peteriorated Ruins Major Alterations Major Alterations Preliminary Evaluation: Final Significant National Religious Other Nations National Religious Other Preliminary Evaluation: Preliminary Evaluation: Final Significant National Religious Other National Research Sources: Date of Photography: Date of Slides: Views: Front Research Sources: Date of Photography: Date of Slides: Views: Front Date of Slides: Views: Front Date of Photography: Date of Slides: Date of Photography: Date of Photography: Date of Slides: Date of Photography: Date of Ph	Name of Structure: Liberal Hall Present Owner: Loren Jackson, Pres. Mt. Pleasant Senior Citizens Owner Address: 123 East 200 North Mt. Pleasant, UT Original Owner: Henry McKenna Construction Date: ca: 18 Original Use: Religious Services Present Use: Single-Family Park Religious R	Name of Structure: Liberal Hall Present Owner: Loren Jackson, Pres. Mt. Pleasant Senior Citizens Owner Address: 123 East 200 North Mt. Pleasant, UT Original Owner: Henry McKenna Construction Date: ca: 1875 Demolit Original Use: Religious Services Present Use: Occu Single-Family	Name of Structure: Liberal Hall

Sanpete County Records

Hilda Madsen Longsdorf, Mt. Pleasant, 1859-1939 (Salt Lake City: Mt. Pleasant Pioneer Historical Assoc., 1939), pp. 248-252.

D.J. McMillan, <u>Historical Sketch</u>, Minutes of Session, First Presbyterian Church, Mt. Pleasant, Utah.

Building Materials: stucco over adobe Building Type/Style: Vernacular

Description of physical appearance & significant architectural features:

(Include additions, alterations, ancillary structures, and landscaping if applicable)

The Liberal Hall is the oldest building in the Mt. Pleasant Historic Commercial District. The structure is a vernacular stuccoed building with a gable roof facing Main Street. The Liberal Hall is the only building in the district with Greek Revival detailing. The simple moulded cornice of the roof is done without returns and the porch is a pedimented roof with wooden doric columns. The single front entrance door is flanked by partial sidelights, with a 2/2 sash window on either side.



Statement of Historical Significance:

- □ Aboriginal Americans
- □ Agriculture
- ☐ Architecture

HISTORY

- ☐ The Arts
- □ Commerce

- □ Communication
- □ Conservation
- □ Education
- ☐ Exploration/Settlement
- □ Industrỳ

- ☐ Military
- ☐ Mining
- ☐ Minority Groups
- □ Political
- □ Recreation

- ☐ Religion
- □ Science
- ☐ Socio-Humanitarian
- □ Transportation

The Liberal Hall is architecturally significant as a fine example of vernacular public architecture and as the oldest building in the Historic District. Historical significance of the Hall rests with its pivotal role in the community as a center of religious dissidence that produced a missionary school system instrumental in bringing about quality public education in Mt. Pleasant.

The Liberal Hall in Mt. Pleasant occupies an unusually significant place in Sanpete County History. In the early 1870's, a number of Mt. Pleasant citizens became disenchanted with the authoritarian style of the local Mormon ecclesiastical authorities. They either separated voluntarily from the LDS Church or were excommunicated and were soon joined by a number of Swedish Mormons unhappy over the ban on Swedish Language Church Services. In order to have a focus for their own social and religious activities, this apostate group built a meeting place, the "Liberal Hall". Henry McKenna was one member of this group and the man who secured title to the building lot in 1872. The building was begun in 1874 but was still uncompleted by the spring of 1875.

In March of 1875 a Presbyterian minister from Illinois, traveling west in search of a healthful environment, visited Mt. Pleasant. This minister, Duncan McMillan from Alton, Illinois, arrived in Mt. Pleasant to find the presence of a large and organized group of former Mormons who solicited his services as a minister and school teacher. In 1875 the Liberal Hall was still incomplete and the group in debt. McMillan later rec nted that "they offered to give me the building,

SP-16-29 51 West Main St. - 1875 #6 Continued

subject to mortgage, and assume the debt, complete the building and maintain a school." McMillan secured the Liberal Hall in 1875 and proceeded in establishing a Presbyterian Church and Mission School. In 1876 the Presbyterian Board of Home Missions began to contribute to the maintenance of the effort and in 1881 purchased the building from McMillan. A large frame residence hall was constructed in the 1875-1881 period on the lot just to the west.

Using the Liberal Hall as his base of operations, McMillan moved quickly to capitalize on religious discontent in the Sanpete and Sevier region and to offer much needed high-quality schools. While Sanpete, as with most Mormon settlement regions, had made some provision for education of the young, their commitment was largely at the level of rhetoric. The schools available during this early pioneer period were characterized by erratic school years, insufficiently educated teachers, and an inadequate curriculum. The Presbyterian Church saw in the poor quality of schooling available in Utah a means by which they could make their missionary activities more productive of converts; their theory being that an educated citizenry would eschew Mormonism and overthrow the un-American nature of Utah society and politics. The missionary schools, staffed by well-trained female teachers, were eventually established in many Utah communities and provided education of such high quality that it stimulated the development of a public education system for the entire state.

As a missionary tool the schools were less effective. When the Presbyterian Church reduced and eventually withdrew its financial support of these village schools, it did so because the harvest of converts was meager and because, as one Synodal critic put it, "we are merely educating future Mormon bishops and Sunday School teachers at Presbyterian expense".

In 1920 the Hall burned and since the old building was already considered too small to meet the needs of the expanded congregation, a new church was begun on the corner of 1st West 1st South, just across the street from the Wasatch Academy. The Liberal Hall was sold to the Damascus Lodge #10 in 1926. The Masons held the building until 1972.

Site No. SP 16-30

Researcher: Allen Roberts

Date: May 1978

Utah State Historical Society Historic Preservation Research Office

Structure/Site Information Form

IDENTIFICATION -	Street Address: 49 1	./2 West Main			Plat A	Bl.40	Lot 2-10
CATIC	Name of \$tructure:	store		······································		R.	S.
TIFIC	Present Owner: Vale	ne Johansen			UTM:		
DEN	Owner Address: Mt.	Pleasant, Utah		,	Tax #:	161	.55
AGE/CONDITION/USE 2	Original Owner: Ray	K. Bohne	Construction E	Date: 1937	Demoliti	on Da	ate:
	Original Use: comm	ercial					
	Present Use:				Occup	ants:	
	☐ Single-Family ☐ Multi-Family ☐ Public ☑ Commercial	□ Park □ Industrial □ Agricultural	□ Vacant □ Religious □ Other		Valene's	F1ow	er Shop
AGE/0	Building Condition: Excellent Good Deteriorated	□ Site □ Ruins	Integrity: □ Unaltered Minor Alterations □ Major Alterations				
STATUS C	Preliminary Evaluation Significant Contributory Intrusion	า:	□ N	nal Register S National Landmark National Register State Register		ce	
4	Photography: Date of Slides: 5/78 Views: Front Side □ Rea	r □ Other □	Date of Phot Views: Front	ographs: 8/79 : BSide □ Rear [□ Other □		
DOCUMENTATION	Research Sources: Abstract of Title Plat Records Plat Map Tax Card & Photo Building Permit Sewer Permit Sanborn Maps	□ LDS Church Archives □ LDS Genealogical Society □ U of U Library ories □ BYU Library s □ USU Library □ SLC Library al Society Library □ Other					
	Bibliographical Refere	ences (books, articles, reco	rds, interviews, old photo	ographs and maps,	etc.):		. 1

Sanpete County Records.

W.H. Lever, History of Sanpete and Emery Counties. (Ogden: W.H. Lever, 1898) pp. 251-258.

Ray K, Bohne

Building Materials: brick

Building Type/Style: Commercial

Description of physical appearance & significant architectural features:

(Include additions, alterations, ancillary structures, and landscaping if applicable)

Valene's Flower Shop is a one story brick commercial building.

Statement of Historical Significance:

☐ Aboriginal Americans

□ Agriculture□ Architecture

☐ The Arts

□ Commerce

□ Communication

□ Conservation

□ Education

 $\ \square \ \ Exploration/Settlement$

□ Industry

□ Military

☐ Mining

☐ Minority Groups

□ Political
□ Recreation

□ Religion

□ Science

□ Socio-Humanitarian

□ Transportation

Though a later addition to Main Street, the early twentieth century commercial architectural style of this store contributes to the historic character of the district. This structure was completed in 1937 by Ray Bohne as a retail establishment. Thi

store replaced an earlier building which was one of the outlets for the Mt. Pleasant Creamery.



Researcher: Allen Roberts

Date: May 1978

Utah State Historical Society Historic Preservation Research Office

Structure/Site Information Form

er Address: nal Owner:	Ericksen's Meat an Roger F. Christensen Mt. Pleasant, Utah Ericksen's Meat & Grocommercial Park Industrial Agricultural		n Date: 1892–18	T. UTM Tax # 393 Demoli	R. : [!] : 1614	ate:
er Address: nal Owner: 1 nal Use: cent Use: le-Family ic mercial ing Condition	Mt. Pleasant, Utah Ericksen's Meat & Gro commercial Park Industrial Agricultural	□ Vacant □ Religious	n Date: 1892-18	Tax #	^{1:} 1614 tion D	ate:
nal Owner: Inal Use: ont Use:	Ericksen's Meat & Gro commercial	□ Vacant □ Religious	n Date: 1892–18	393 Demoli	tion D	ate:
nal Use: cent Use: cent Use: le-Family lic mercial ing Condition	commercial ☐ Park ☐ Industrial ☐ Agricultural	□ Vacant □ Religious	n Date: 1892–18	393 Demoli	tion D	ate:
ent Use: le-Family -Family ic mercial ing Condition	□ Park □ Industrial □ Agricultural	☐ Religious		Occu	ıpants	::
e-Family -Family ic mercial ing Conditior	□ Industrial □ Agricultural	☐ Religious		Occu	ıpants	: :
-Family ic mercial ing Condition	□ Industrial □ Agricultural	☐ Religious				
mercial ing Conditior		□ Other				
	٦٠					
t	□ Site □ Ruins	Integrity: Unaltered Minor Alteratio				
	11			01-1		
_	ation:		•			
ributory Contributory		(□ National Register		ırce	
e of Slides: 5/78	3 □ Rear □ Other □	Date of P Views: Fr	hotographs: 8/79) □ Other □		
arch Sources:						
ract of Title Records Map Card & Photo ding Permit per Permit	IV Obituary Index IV County & City Hist IV Personal Interview IV Newspapers	tories ⁄s	□ LDS Genealogic □ U of U Library □ BYU Library □ USU Library □ USU Library □ SLC Library			
	ficant ributory Contributory sion Ography: e of Slides: 5/78 ws: Front Side Carch Sources: ract of Title Records Map Card & Photo ling Permit	riorated minary Evaluation: ficant ributory Contributory sion Dgraphy: e of Slides: 5/78 ws: Front	minary Evaluation: ficant ributory Contributory sion Dgraphy: e of Slides: 5/78 ws: Front	minary Evaluation: ficant ributory Contributory sion Date of Photographs: Wes: Front Side Rear Other Wiews: Front Side Rear Arch Sources: Fact of Title Facords Major Alterations Final Register National Landmark National Register State Register Date of Photographs: 8/79 Views: Front Side Rear City Directories Fact of Title Facords Map Footbluary Index Foot	minary Evaluation: ficant ributory Contributory graphy: e of Slides: 5/78 ws: Front	minary Evaluation: ficant ributory Contributory Contributory e of Slides: 5/78 ws: Front Side Rear Other march Sources: ract of Title Records App

Sanpete County Records.

W.H. Lever, History of Sanpete and Emery Counties. (Ogden: W.H. Lever, 1898) pp. 236-238

Hilda M. Longsdorf, <u>Mount Pleasant</u>, 1859-1939. (Salt Lake City: Mt. Pleasant Pioneer Historical Association) p. 162.

Architect/Builder: Ericksen's Meat and Grocery

Building Materials: brick Building Type/Style: Victorian commercial

Description of physical appearance & significant architectural features:

(Include additions, alterations, ancillary structures, and landscaping if applicable)

This is a two story square front commercial structure which has a flat roof. The parapet cornice is corbeled with fancy brickwork. The three bay facade has round arched windows. A metal cornice separates the first story store front from the upper facade. The wooden store front has two recessed entries, one on either side of the main show window.



Statement of Historical Significance:

- □ Aboriginal Americans
- □ Agriculture
- □ Architecture
- ☐ The Arts
- □ Commerce

- ☐ Communication
- □ Conservation
- ☐ Education
- □ Exploration/Settlement
- □ Industry

- □ Military
- □ Mining
- ☐ Minority Groups
- □ Political
- □ Recreation

- ☐ Religion
- □ Science
- ☐ Socio-Humanitarian☐ Transportation☐

The Ericksen Grocery is architecturally significant as one of the outstanding examples of Victorian commercial architecture on Main Street and sets the general visual character of the district.

Built in 1892 and 1893 as Ericksen's Grocery, the firm was started in 1885 by Henry Ericksen and his brother Alif. Henry managed the store and Alif ran the farm and the livestock ranch in connection with the store during the buying of livestock for meat and the slaughtering. In 1893 another partner, Judge Ferdinand Ericksen, was taken into the company and the company was incorporated with the present name of Erickson Meat and Grocery Company. It was in 1893 that the two story brick structure was completed. The Company prepared and sold lunchmeats, bologna, minced ham, corned beef, dried beef, head cheese, hamburger, sausage links and so forth for the first twenty years of its operation until meat packing companies came into the area. They sent out dressed meat to \$alt Lake City, Bingham, Eureka, and Carbon County. In 1915, they installed modern refrigeration equipment and began manufacturing ice until the advent of electric refrigeration. A good history of the company was prepared for a publication made in July of 1947 and is in the possession of Mrs. Purdy who is a granddaughter of one of the original Erickson's. She lives in Mt. Pleasant. The article also has an excellent original photograph of the building taken in 1895. The Ericksen family holds the property until 1976.

NATIONAL' REGISTER

Utah State Historical Society Historic Preservation Research Office

Name of Structure Present Own		irview Bank h Sanpete School	Board	·		T. UTM:	R. S.
Owner Addre		est Main	. Doard			Tax #	•
Original Own	er: _{Fair}	view Bank	Constructi	on Date:	1937	Demolit	tion Date:
Original Use:	bank						
Present Use: Single-Family Multi-Family Public Commercial		□ Park □ Industrial □ Agricultural	□ Vacant □ Religiou □ Other	ıs		Occu	pants:
Building Cor Excellent Good Deteriorated	dition:	☐ Site ☐ Ruins	Integrity: □ Unaltered ☑ Minor Altera □ Major Altera				
Preliminary E Significant Contributory Not Contributor Intrusion		1:			l Register	Status: District Multi-Resou Thematic	irce
Photography Date of Slides: Views: Front	5/78 ر	r □ Other □	Date o Views	f Photograph ∶Front ௴ Sid	ıs: 8/7 le □ Rear [
Research Sou Abstract of Title Plat Records Plat Map Tax Card & Phot Building Permit Sewer Permit Sanborn Maps		☐ City Directories☐ Biographical Enc☐ Obituary Index☐ County & City His☐ Personal Intervier☐ Newspapers☐ Utah State Histor	stories ws	□ LDS	LIbrary Library		
	cal Refere	PNCES (books, articles, I	records, interviews, old	photographs	s and maps,	etc.):	

Building Materials: brick, terra cotta / Building Type/Style: Commercial-International

Description of physical appearance & significant architectural features:

(Include additions, alterations, ancillary structures, and landscaping if applicable)

This is a one story flat facade commercial building with International Style The brown brick facade is now covered with a cream-colored terra cotta The three bay facade is pierced by large square windows with sidelights and a front door which has sidelights and a large transom. The structure has a classical spandrel and the original wall lamps.

Recent internal modifications have partially closed the windows but such alterations do not detract significantly from the original appearance of the structure.

Statement of Historical Significance:

- ☐ Aboriginal Americans
- □ Agriculture
- □ Architecture
- ☐ The Arts
- □ Commerce


- □ Communication
- ☐ Conservation
- ☐ Education
- ☐ Exploration/Settlement
- □ Industry

- □ Military
- ☐ Mining
- ☐ Minority Groups
- □ Political □ Recreation
- ☐ Religion
- □ Science
- ☐ Socio-Humanitarian
- ☐ Transportation

This structure was built in 1938 as the Fairview Bank. This was the bank that had previously located on the north side of West Main Street.

Utah State Historical Society Historic Preservation Research Office

IDENTIFICATION	Street Address: 23 West Name of Structure: Fran					Plat A T.	BI.	40Lot 2 S.
TIFIC	Present Owner: Justus	nz' 5¢-\$1 Store Seely				UTM:		
DEN	Owner Address: 457 I	West Main, Mt. Pi	leasant	 		Tax #	:	
2	Original Owner: M.E. Nie		Constructio	n Date:	1937	Demolit	ion D	ate:
	Original Use: Store				<u> </u>			
AGE/CONDITION/USE	Present Use: Single-Family Multi-Family Public Commercial	□ Park □ Industrial □ Agricultural	□ Vacant □ Religious □ Other	S		Occu	pants	:
AGE/C	Building Condition: Excellent Good Deteriorated	□ Site □ Ruins	Integrity: Unaltered Minor Alterati Major Alterati					
STATUS C	Preliminary Evaluation: Significant Contributory Intrusion			Final Re National National State Reg	Landmark Register	Status: □ District □ Multi-Resou □ Thematic	rce	
4	Photography: May 1978 Date of Slides: Views: Front Side □ Rear □	Other □	Date of Views: F	Photographs Front û Side	· .	t 1979 □ Other □		
DOCUMENTATION	Research Sources: Abstract of Title Plat Records Plat Map Tax Card & Photo Building Permit Sewer Permit Sanborn Maps Bibliographical Reference Sanpete County Records	City Directories Biographical Encycle Obituary Index County & City Histori Personal Interviews Newspapers Utah State Historical	es Society Library	□ LDS G □ U of U □ BYU L □ USU L □ SLC L □ Other	Library Library Library Library	cal Society		



5	

Building Materials: brick

Building Type/Style:

Commercial

Description of physical appearance & significant architectural features:

(Include additions, alterations, ancillary structures, and landscaping if applicable)

This is a one-story commercial brick building. The building has a flat facade and flat roof with little external decoration. The front is divided into two major sections which sport large square storefront windows. Below the windows is a bank of glazed red tile. Brick pilasters are the only break in this largely horizontal building.

Alterations include 2 large signs which now covers most of the upper facade.

_	~				
A	Stateme	nt At Hiet	Orical S	ianiticar	100
	Stateme	111 01 1 1131	.UIIUAI O	nummuan	IUC

street" character of the area.

- ☐ Aboriginal Americans
- □ Agriculture
- $\ \square$ Architecture
- □ The Arts
- □ Commerce

- ☐ Communication
- □ Conservation
- □ Education
- ☐ Exploration/Settlement
- □ Industry

- □ Military
- □ Mining
- ☐ Minority Groups
- ☐ Political☐ Recreation☐
- ☐ Religion
- ☐ Science
- ☐ Socio-Humanitarian☐ Transportation☐
- The early 20th Century commercial building style of this store is compatible with the general flavor of the historic district and contributes to the "main

This structure was built in 1937. The building was occupied by Franz 5c - \$1 Stores and also Safeway stores occupied the building. The building is still used as a food store and variety store and is presently occupied by Terrell's Food Town and Variety Store.

Andrew Beckstrom owned the property from 1870 until M.E. Nielsen purchased it in 1937 to build this store.

Researcher: Allen Roberts

Date: May 1978

NATIONAL REGISTER

Utah State Historical Society Historic Preservation Research Office

					····	
2 IDENTIFICATION	Street Address:	1 West Main Street			Plat A	BI.40 Lot1-1
CATI	Name of Structure	Conston Drug			T. F	R. S.
ĪĒ	Present Owner:	John K. Anderson			UTM:	
IDEN	Owner Address:	Box 10, Mt. Pleasant,	Utah		Tax #:	
2	Original Owner:	Edwin M. Johnston	Constructi	on Date: 1920-19	922 Demolitio	on Date:
	Original Use:	drug store				
AGE/CONDITION/USE	Present Use: Single-Family Multi-Family Public Commercial	□ Park □ Industrial □ Agricultural	□ Vacant □ Religiou □ Other	S	Occup	ants:
AGE/C	Building Condition Excellent Good Deteriorated	On: □ Site □ Ruins	Integrity: □ Unaltered ➡ Minor Altera □ Major Altera			
STATUS C	Preliminary Evaluation Significant Contributory Not Contributory Intrusion	uation:		Final Register National Landmark National Register State Register		e
4	Photography: Date of Slides: Views: Front Slide	5/78 □ Rear □ Other □		f Photographs: Front □ Side □ Rear	□ Other □	
ATIC	Research Sources	:				
DOCUMENTATION	□ Abstract of Title Plat Records Plat Map Tax Card & Photo □ Building Permit □ Sewer Permit □ Sanborn Maps	 ☑ City Directories ☑ Biographical Encyc ☑ Obituary Index ☑ County & City Histories ☑ Personal Interviews ☑ Newspapers ☑ Utah State Historica 	ories s	□ LDS Church Art □ LDS Genealogic □ U of U Library □ BYU Library □ USU Library □ SLC Library □ Other		
YE!	Sanpete County	References (books, articles, red Records. dorf, Mount Pleasant, cal Association, 1939)	<u> 1858–1939</u> . (photographs and maps		nt Pioneer

Building Materials: brick

Building Type/Style: Commercial

Description of physical appearance & significant architectural features:

(Include additions, alterations, ancillary structures, and landscaping if applicable)

This is a one story commercial structure on the corner of West Main and State (Utah 89) Streets. It is built of dark brown brick and has the horizontal massing common to commercial buildings of the period. Much of the original storefront remains, with a recessed corner entry at the northeast. The west bay of the storefront on West Main has recently been bricked up with ornamental concrete block.

Statement of Historical Significance:

- ☐ Aboriginal Americans
- □ Agriculture
- ☐ Architecture
- ☐ The Arts

HISTORY

□ Commerce

- □ Communication
- □ Conservation
- ☐ Education
- ☐ Exploration/Settlement
- ☐ Minority Groups
- □ Industry □ Recreation
- □ Political

☐ Military

□ Mining

- □ Religion
- ☐ Science
- ☐ Socio-Humanitarian
- ☐ Transportation

The early twentieth century commercial architectural style of this drugstore is compatible with the historic "Main Street" character of the Mt. Pleasant district. This structure was built in 1922 as the Johnston Drugstore. It is now the Mt. Pleasant Durgs and has been a drugstore ever since initial construciton. Edwin M. Johnston was the original owner and proprietor of this drugstore. The lot was once the site of the Mt. Pleasant ZCMI Co-op Building.


Researcher: Allen Roberts

Date:

May 1978

Utah State Historical Society Historic Preservation Research Office

NO O	Street Address:	South State Str	eet		Plat	BI.	Lot
CATI	Name of Structure:				T.	R.	S.
TIFIC	Present Owner:				UTM	l:	······································
IDENTIFICATION	Owner Address:				Tax #	‡ :	
2	Original Owner:		Construction	on Date:	Demoli	tion D	ate: 1978
	Original Use:						
AGE/CONDITION/USE	Present Use: Single-Family Multi-Family Public Commercial	☐ Park ☐ Industrial ☐ Agricultural	□ Vacant □ Religious □ Other	s	Оссі	upants	: :
AGE/(Building Condition: Excellent Good Deteriorated	☐ Site ☐ Ruins	Integrity: Unaltered Minor Alterat Major Alterat				
STATUS C	Preliminary Evaluation: Significant Contributory Intrusion			Final Register S National Landmark National Register State Register		urce	
4	Photography: Date of Slides: Views: Front □ Side □ Rear □	Other □		Photographs:	□ Other □		
ATIC	Research Sources:						
DOCUMENTATION	 □ Abstract of Title □ Plat Records □ Plat Map □ Tax Card & Photo □ Building Permit □ Sewer Permit □ Sanborn Maps 	 □ City Directories □ Biographical Encyclog □ Obituary Index □ County & City Historie □ Personal Interviews □ Newspapers □ Utah State Historical State 	es	□ LDS Church Arc □ LDS Genealogic □ U of U Library □ BYU Library □ USU LIbrary □ SLC Library □ Other			



	,	٠
•		z
•	•	_
	ш	ı
	Ξ)
	۲	-
	L)
	ш	ı
	۲	•
	7	=
	7	5
	ř	-
	z	7
	•	

Architect/Builder:		
Building Materials:	Building Type/Style:	
Description of physical capac	range & cignificant explitantural features	

Description of physical appearance & significant architectural features:

(Include additions, alterations, ancillary structures, and landscaping if applicable)

Statement of Historical Significance: □ Communication ☐ Aboriginal Americans □ Military □ Religion ☐ Agriculture ☐ Conservation ☐ Mining □ Science ☐ Architecture ☐ Education ☐ Minority Groups ☐ Socio-Humanitarian ☐ Exploration/Settlement □ Political ☐ The Arts ☐ Transportation □ Commerce □ Industry ☐ Recreation

Utah State Historical Society Historic Preservation Research Office

Structure/Site Information Form

NO	Street Address:	South State Str	eet		Plat	BI.	Lot	t
CATI	Name of Structure:				T.	R.	S.	
Ē	Present Owner:				UTM			
IDENTIFICATION	Owner Address:				Tax #	‡ :		
2	Original Owner:		Construction	on Date:	Demoli	tion D	ate:	1978
	Original Use:							
AGE/CONDITION/USE	Present Use: Single-Family Multi-Family Public Commercial	□ Park □ Industrial □ Agricultural	□ Vacant □ Religiou: □ Other	S	Оссі	upants	S :	
AGE/	Building Condition: Excellent Good Deteriorated	□ Site □ Ruins	Integrity: Unaltered Minor Alterat Major Alterat	······				
STATUS C	Preliminary Evaluation: Significant Contributory Intrusion			Final Register S National Landmark National Register State Register		urce		
4	Photography: Date of Slides: Views: Front □ Side □ Rear □	Other □		Photographs: Front □ Side □ Rear	□ Other □			
ATIC	Research Sources:							
DOCUMENTATION	 □ Abstract of Title □ Plat Records □ Plat Map □ Tax Card & Photo □ Building Permit □ Sewer Permit □ Sanborn Maps 	 □ City Directories □ Biographical Encyclog □ Obituary Index □ County & City Historie □ Personal Interviews □ Newspapers □ Utah State Historical S 	es	□ LDS Church Ard □ LDS Genealogid □ U of U Library □ BYU Library □ USU Library □ SLC Library □ Other				

Bibliographical References (books, articles, records, interviews, old photographs and maps, etc.):



C
ш
5
ECT
Ë
슟
Ā

Architect/Builder:	
Building Materials:	Building Type/Style:
	ance & significant architectural features: ions, alterations, ancillary structures, and landscaping if applicable)

6	Statement of Histori	cal Significance:		
	☐ Aboriginal Americans	□ Communication	☐ Military	□ Religion
≿	☐ Agriculture	□ Conservation	☐ Mining	□ Science
Ö	☐ Architecture	□ Education	☐ Minority Groups	☐ Socio-Humanitarian
ST	☐ The Arts	□ Exploration/Settlement	□ Political	☐ Transportation
Ξ	☐ Commerce	☐ Industry	☐ Recreation	·

Researcher: Allen Roberts

Date:

May 1978

Site No. <u>SP-16-37</u>

Utah State Historical Society Historic Preservation Research Office

Structure/Site Information Form

IDENTIFICATION	Street Address: 50	South State Stre	o.t		Plat	BI.	Lot
;ATIC	Name of Structure:		CC		T.	R.	S.
TIFIC	Present Owner:	re		~ ~~~~~~~~~~~~~~~~~~~~~~~~~~~~~~~~~~~~	UTM	•	
IDEN	Owner Address:				Tax #	•	
2	Original Owner:		Construction	on Date: _{c. 1935}	Demoli	tion D	ate:
	Original Use: store						
AGE/CONDITION/USE	Present Use: Single-Family Multi-Family Public Commercial	□ Park □ Industrial □ Agricultural	☑ Vacant □ Religious □ Other	3	Occu	ipants	:
AGE/	Building Condition: Excellent Good Deteriorated	□ Site □ Ruins	Integrity: Unaltered Minor Alterat Major Alterat				
STATUS C	Preliminary Evaluation: Significant Contributory Not Contributory Intrusion			Final Register S National Landmark National Register State Register		ırce	
4	Photography: Date of Slides: Views: Front Side Rear	Other □		Photographs: Front □ Side □ Rear □	□ Other □		
DOCUMENTATION	Research Sources: Abstract of Title Plat Records Plat Map Tax Card & Photo Building Permit Sewer Permit Sanborn Maps	☐ City Directories ☐ Biographical Encyclop ☐ Obituary Index ☐ County & City Historie ☐ Personal Interviews ☐ Newspapers ☐ Utah State Historical S	s	□ LDS Church Arch □ LDS Genealogica □ U of U Library □ BYU Library □ USU LIbrary □ SLC Library □ Other			

Bibliographical References (books, articles, records, interviews, old photographs and maps, etc.):

)	Architect/Builder:
,	Building Materials:

Building Type/Style:

Description of physical appearance & significant architectural features:

(Include additions, alterations, ancillary structures, and landscaping if applicable)

This is a one story commercial building. The simple facade has been covered with aluminum siding.

•	
•	•
•	

Statement of Historical Significance: ☐ Aboriginal Americans

- ☐ Agriculture
- ☐ Architecture
- ☐ The Arts
- □ Commerce

- □ Communication
- □ Conservation
- □ Education
- ☐ Exploration/Settlement
- □ Industry

- ☐ Minority Groups □ Political
 - □ Recreation

□ Military

□ Mining

- □ Religion
- ☐ Science
- ☐ Socio-Humanitarian
- ☐ Transportation

This building has received major alternations which preclude its inclusion within the historic district catagory.



Site No.SP 16-38

Researcher: Allen Roberts

Date: May 1978

Utah State Historical Society Historic Preservation Research Office

Structure/Site Information Form

1 NOI	Street Address:	54 South State Street			Plat A	BI.4	o Lot ₁
CAT	Name of Structure	c: store			T.	R.	S.
IDENTIFICATION	Present Owner:	Jack H. Shepherd			UTM:		
IDE	Owner Address:	508 East 200 North, Mt.	Pleasant, U	Jtah	Tax #		
2	Original Owner:	Christian N. Lund	Construction	on Date: ca. 18	₃₉₄ Demolit	ion [Date:
	Original Use:	commercial					
AGE/CONDITION/USE	Present Use: Single-Family Multi-Family Public Commercial	□ Park □ Industrial □ Agricultural	□ Vacant □ Religious □ Other	3	Occu	pants	s:
	Building Condition Excellent Good Deteriorated	ON: □ Site □ Ruins	Integrity: □ Unaltered ➡ Minor Alterat □ Major Alterat				
STATUS S	Preliminary Evaluation Significant Contributory Not Contributory Intrusion	uation:		Final Register National Landmark National Register State Register		rce	
4 z	Photography: Date of Slides: 5/7 Views: Front Side	8 □ Rear □ Other □	Date of Views: I	Photographs: 8/79 Front ⊠ Side □ Rear	□ Other □		
DOCUMENTATION	Research Sources: Abstract of Title Plat Records Plat Map District Aphoto Building Permit Sewer Permit Sanborn Maps City Directories Biographical Encyclope City Directories Biographical Encyclope County & City Histories Personal Interviews Newspapers Utah State Historical Science		pedias es	□ LDS Church Are □ LDS Genealogie □ U of U Library □ BYU Library □ USU LIbrary □ SLC Library □ Other	chives		

Bibliographical References (books, articles, records, interviews, old photographs and maps, etc.):

Sanpete County Records.

Building Materials: brick

Building Type/Style: Commercial

Description of physical appearance & significant architectural features:

(Include additions, alterations, ancillary structures, and landscaping if applicable)

This is a two story brick commercial building which has a flat roof. front parapet contains decorative corbelling. There is a central second story door, indicating that the store may once have had a front porch. It is flanked by two brick arched openings, each containing a pair of double-hung one over onve pane windows. wooden first story storefront has been somewhat altered.

Statement of Historical Significance:

- ☐ Aboriginal Americans
- □ Agriculture
- □ Architecture
- ☐ The Arts
- □ Commerce

- □ Communication
- ☐ Conservation
- □ Education
- ☐ Exploration/Settlement
- □ Industry

- □ Military
- □ Mining
- ☐ Minority Groups
- □ Political
- □ Recreation

- ☐ Religion
- ☐ Science
- ☐ Socio-Humanitarian
- □ Transportation

The late 19th century commercial style of this store contributes to the historic "Main Street" character of the district. This building is one of the key architectural examples within the district.


This store was built in the 1891-1894 period by C.N. Lund. Later owners were Lauritz Larsen, V.L. Anderson, and Doral Madsen.



Site	No	SP 16-39
Oile	1 10.	

Utah State Historical Society Historic Preservation Research Office

N N O	Street Address:	60 South State Street			Plat A	BI.40	Lot4-23
CATI	Name of Structure	e: Studebaker Bros. Auto)		T.	R.	S.
ITIFI	Present Owner:	L. Udell Christensen			UTM:		
IDENTIFICATION	Owner Address:	56 South 100 West, Mt.	Pleasant, Utah		Tax #	161	.63
2	Original Owner:	Lauritz Larsen	Construction I	Date: 1906	Demolit	ion Da	ate:
	Original Use:	auto showroom and garas	ge				
AGE/CONDITION/USE	Present Use: Single-Family Multi-Family Public Commercial	□ Park □ Industrial □ Agricultural	✓ Vacant ☐ Religious ☐ Other		Occu	pants:	
AGE/(Building Condition Excellent Good Deteriorated	On: □ Site □ Ruins	Integrity: Unaltered Minor Alterations Major Alterations				
STATUS Q	Preliminary Evaluation Significant Contributory Not Contributory Intrusion	uation:		nal Register (National Landmark National Register State Register		rce	
4	Photography: Date of Slides: Views: Front Side	5/78 - Bear - Other -	Date of Pho Views: Fron	otographs: 8/79 at □ Side □ Rear	□ Other □		
DOCUMENTATION	Research Sources Abstract of Title Plat Records Plat Map Tax Card & Photo Building Permit Sewer Permit Sanborn Maps	City Directories City Directories Signaphical Encyclo Cobituary Index County & City Histori Personal Interviews Newspapers Utah State Historical	es	□ LDS Church Ard □ LDS Genealogid □ U of U Library □ BYU Library □ USU Library □ USU Library □ SLC Library			
	Bibliographical F	References (books, articles, reco	rds. interviews. old phot	ographs and maps.	. etc.):		



Building Materials: brick

Building Type/Style: Commercial

Description of physical appearance & significant architectural features:

(Include additions, alterations, ancillary structures, and landscaping if applicable)

This is a one story brick commercial building. The store has a flat roof and symmetrical three bay facade. The parapet is graced with corbelled dentiling with recess wooden sign. All of the original storefront remains intact, including the wooden double doors, wood framed vertical show windows, and transoms. Signs painted on the show window glass, probably in the 1930's or 1940's, still advertise radios, ranges, and waterheaters.

Statement of Historical Significance:

- ☐ Aboriginal Americans
- ☐ Agriculture
- □ Architecture
- ☐ The Arts
- □ Commerce

- □ Communication
- □ Conservation
- □ Education

□ Industry

- □ Exploration/Settlement
- □ Mining ☐ Minority Groups
- ☐ Political □ Recreation

□ Military

- ☐ Religion
- ☐ Science
- ☐ Socio-Humanitarian
- ☐ Transportation

This early 20th century store displays the basic commercial architectural style which characterizes the Mt. Pleasant historic district.

Lauritz Larsen bought this city lot in 1895. In 1906 he took out a \$3200 mortgage with the Mt. Pleasant C ommercial Bank to build this structure which he leased in that year to the Studebaker Bros. Auto dealership. The building was a car showroom and garage until 1923 when it was purchased by Mt. Pleasant City.

Researcher: Allen Roberts

Date: May 1978

Utah State Historical Society Historic Preservation Research Office

Structure/Site Information Form

sent Owner: ner Address: ginal Owner: ginal Use: sent Use:	Henry C. Jacobs 124 South State Rasmus Anderson commercial	Construction Date:	UTM: Tax #:	
ginal Owner: ginal Use:	Rasmus Anderson	Construction Date:		
ginal Use:		Construction Date:	na 1010 Demolition Dat	_
	commercial		ca. 1910 Demontion Dat	te:
sent Use:	COMMICE CEGE			
ngle-Family ulti-Family ublic ommercial	□ Park □ Industrial □ Agricultural	□ Vacant □ Religious □ Other	Occupants:	
Iding Condition collection collections collections collections collections collections collections collection collections coll	On: □ Site □ Ruins	Integrity: Unaltered Minor Alterations Major Alterations		
Iliminary Evalu Ignificant ontributory ot Contributory Itrusion	uation:	☐ National ☐ National	Landmark District Register Multi-Resource	
otography: Date of Slides: 5/ Views: Front Side	78 □ Rear □ Other □			
search Sources bstract of Title lat Records lat Map ax Card & Photo uilding Permit ewer Permit anborn Maps	City Directories Biographical Ei Cobituary Index County & City I Personal Interv Newspapers	ncyclopedias	Genealogical Society J Library Library Library Library	
	Iding Condition (cellent cood eteriorated) Iiminary Evaluation (cellent cood eteriorated) Iiminary Evaluation (cellent contributory c	Iding Condition: ccellent	Iding Condition: Cocellent	Integrity: Int

RECEIVED

6 SEP 1979

NATIONAL REGISTER

Building Type/Style: Commercial Building Materials: stamped sheet metal

Description of physical appearance & significant architectural features:

(Include additions, alterations, ancillary structures, and landscaping if applicable)

This is a two story commercial structure with a stamped sheet steel facade. facade was produced by the Mesker Brothers Company of St. Louis, Missouri. The characteristic "fleur de lis" motif of the company may be found at the upper left corner of the front. The metal facade includes a cornice with modillion brackets, a variety of decorative panelleds, and columnar pilasters by the paired second story windows. This facade is the only remaining section of a longer storefront. There is a wood and brick first story with large windows.

Statement of Historical Significar	3	Statement	of Historical	Significance
------------------------------------	---	-----------	---------------	--------------

- □ Aboriginal Americans
- □ Agriculture
- ☐ Architecture
- ☐ The Arts
- □ Commerce

- □ Communication
- □ Conservation
- □ Education
- ☐ Exploration/Settlement
- □ Industry

- □ Military
- □ Mining
- □ Minority Groups
- □ Political
- □ Recreation
- ☐ Religion
- ☐ Science
- ☐ Socio-Humanitarian
- ☐ Transportation

This structure was built ca. 1910 with a false front facade of stamped sheet metal similar to that once found on the two buildings to the north, since obliterated. This site was originally built as a store, probably by Rasmus Anderson, but was subsequently occupied by Bent Hansen, an undertaker, who owned the property from 1915 until 1929 The building has been occupied by Jacob's Mortuary since 1933.

Site No. SP-16-44

Utah State Historical Society Historic Preservation Research Office

Structure/Site Information Form

	Street Address:	116 South State Street			Plat	BI.	Lot
IDENTIFICATION	Name of Structure				T.	R.	S.
TIE!	Present Owner:	Rex-Elite Theatre Corp.			UTM		
IDEN	Owner Address:	116 South State			Tax #	# :	
2	Original Owner:		Construction	n Date:	Demoli	tion D	ate:
	Original Use:						
AGE/CONDITION/USE	Present Use: Single-Family Multi-Family Public Commercial	□ Park □ Industrial □ Agricultural	□ Vacant □ Religious □ Other	3	Оссі	upants	S :
	Building Condition Excellent Good Deteriorated	on: □ Site □ Ruins	Integrity: □ Unaltered □ Minor Alterati □ Major Alterati				
\	Preliminary Evalu	ation:		Final Register S	Status:		
3 SOLATE	☐ Significant ☐ Contributory ☐ Not Contributory ☐ Intrusion			☐ National Landmark☐ National Register☐ State Register☐	☐ District☐ Multi-Resor	urce	
1	Photography: Date of Slides: Views: Front Side	□ Rear □ Other □		Photographs: Front □ Side □ Rear I	□ Other □		
<u> </u>	Research Sources	•					
DOCUMENTATION	 □ Abstract of Title □ Plat Records □ Plat Map □ Tax Card & Photo □ Building Permit □ Sewer Permit □ Sanborn Maps 	 □ City Directories □ Biographical Encyclop □ Obituary Index □ County & City Historie □ Personal Interviews □ Newspapers □ Utah State Historical S 	es	□ LDS Church Ard □ LDS Genealogic □ U of U Library □ BYU Library □ USU LIbrary □ SLC Library □ Other			

Bibliographical References (books, articles, records, interviews, old photographs and maps, etc.):



Building Materials: brick

Building Type/Style:

Commercial

Description of physical appearance & significant architectural features:

(Include additions, alterations, ancillary structures, and landscaping if applicable)

See attached photograph.

State	ment	of H	istorical	Sign	ificance:

☐ Aboriginal Americans

□ Agriculture

□ Architecture ☐ The Arts

□ Commerce

□ Communication

□ Conservation

☐ Education

☐ Exploration/Settlement

□ Industry

□ Minority Groups □ Political ☐ Recreation

□ Military

□ Mining

☐ Religion

□ Science

☐ Socio-Humanitarian ☐ Transportation

Built in 1915 or perhaps 1910, this building had the same architectural design and was probably built at the same time as Site No. 43 and possibly even Site No. 45. This building, No. 44, had a stamped metal facade which was even more decorative, including leaded colored glass windows, than the two adjoining buildings on either side. The original name of the building was shown on a sign; it was the H and the other letters are obliterated. It could have been the Hansen or some other name starting with H. Block. The building was a theater and later even a moving picture theater. It had a stage at the rear of the building with an entry and storage rooms at the front of the building.

Utah State Historical Society Historic Preservation Research Office

1	Market of the Contract of the	pat			5 .	-	
IDENTIFICATION	Street Address:	110 South State Street			Plat	BI.	Lot
ic A.	Name of Structure	e: Queen City Theater			Т.	R.	S.
Ĕ	Present Owner:	Nada Lund			UTM	•	
IDE	Owner Address:	110 South State			Tax #	<u>:</u>	
2	Original Owner:	Queen City Theater	Construction	Date: ca. 19	₉₁₅ Demoli	tion D	ate:
	Original Use:	theater					
AGE/CONDITION/USE	Present Use: Single-Family Multi-Family Public Commercial	□ Park □ Industrial □ Agricultural	□ Vacant □ Religious □ Other		Occi	ipants	: :
	Building Condition Excellent Good Deteriorated	On: □ Site □ Ruins	Integrity: □ Unaltered □ Minor Alteration ☑ Major Alteration				
STATUS C	Preliminary Eval	uation:	_ _	inal Register National Landmark National Register State Register		urce	
4	Photography: Date of Slides: Views: Front Side	5/78 e □ Rear □ Other □		otographs: 8/78	□ Other □		
ATIC	Research Sources	s:					
DOCUMENTATION	☐ Abstract of Title Plat Records Plat Map Tax Card & Photo ☐ Building Permit ☐ Sewer Permit ☐ Sanborn Maps	☐ City Directories ☐ Biographical Encyclop ☐ Obituary Index ☐ County & City Historie ☐ Personal Interviews ☐ Newspapers ☐ Utah State Historical S	es	□ LDS Church Ar □ LDS Genealogi □ U of U Library □ BYU Library □ USU LIbrary □ SLC Library □ Other			
	Bibliographical F	References (books, articles, recor	ds, interviews, old pho	otographs and maps	s, etc.):		



)	Architect/Builder

Building Materials: brick

Building Type/Style: Commercial

Description of physical appearance & significant architectural features:

(Include additions, alterations, ancillary structures, and landscaping if applicable)

See attached photograph.

	6	Statement	of Historica	l Significance
--	---	-----------	--------------	----------------

- ☐ Aboriginal Americans
- □ Agriculture
- ☐ Architecture
- ☐ The Arts

HISTORY

□ Commerce

- □ Communication
- □ Conservation
- □ Education
- □ Exploration/Settlement
- □ Industry


- □ Military
- □ Mining
- ☐ Minority Groups
- □ Political □ Recreation

- □ Religion □ Science
- ☐ Socio-Humanitarian
- ☐ Transportation

This structure was built in about 1915 or perhaps as early as 1910. The building was originally Queen City Theater. It was remodeled in 1948 at which time the entire pressed tin facade was destroyed. The building was later used as a dance hall and at the present time houses a clothing manufacturing firm.

Utah State Historical Society Historic Preservation Research Office

IDENTIFICATION —	Street Address:				Plat		₉ Lot _{1–8}
	Name of Structure:				Т.	R.	S
F -	Present Owner: Nada I	und			UTM	•	
	Owner Address: Mt. P1	easant, Utah.			Tax #	‡ :	
2	Original Owner:		Constructio	n Date:	Demoli	tion D	ate:
	Original Use:						
AGE/CONDITION/USE	Present Use: Single-Family Multi-Family Public Commercial	□ Park □ Industrial □ Agricultural	□ Vacant □ Religious □ Other		Occi	upants	S :
AGE/(Building Condition: Excellent Good Deteriorated	□ Site □ Ruins	Integrity: ☐ Unaltered ☐ Minor Alterati ☐ Major Alterati				
STATUS 3	Preliminary Evaluation: Significant Contributory Intrusion			Final Register S National Landmark National Register State Register		urce	
4	Photography: Date of Slides: Views: Front Side Bear D	□ Other □	Date of I Views: F	Photographs: 8/79 ront Side 🛭 Rear	□ Other □		
DOCUMENTATION	Research Sources: Abstract of Title Plat Records Plat Map Tax Card & Photo Building Permit Sewer Permit Sanborn Maps	☐ City Directories ☐ Biographical Encyc ☐ Obituary Index ☐ County & City Histo ☐ Personal Interviews ☐ Newspapers ☐ Utah State Historica	lopedias vries	□ LDS Church Ard □ LDS Genealogid □ U of U Library □ BYU Library □ USU LIbrary □ SLC Library □ Other	chives		



i		
•		
	٠.	
	ä	4
	Ξ	5
	F	•
	C)
	μ	J
		:
	I	:
	Č	2
	a	5

Architect/Builder:			
Building Materials: brick	Building Type/Style:	Commercial	
Description of physical appearanc	e & significant architectural fea		

See attached photograph.

6	Statement of Histori	cal Significance:		
	 Aboriginal Americans 	□ Communication	□ Military	☐ Religion
⋩	□ Agriculture	□ Conservation	☐ Mining	□ Science
Ö	□ Architecture	□ Education	Minority Groups	□ Socio-Humanitarian
ST	□ The Arts	□ Exploration/Settlement	☐ Political	□ Transportation
포	□ Commerce	□ Industry	☐ Recreation	

This structure was built sometime before 1889 and is one of the two or three oldest buildings remaining in the district. The building was originally a wagon and buggy shop and since has been used for storage of automobiles.

Utah State Historical Society Historic Preservation Research Office

Structure/Site Information Form

1 NO	Street Address: 96 S	outh State Street			Plat A	BI.40	Lot 4-22
CAT	Name of Structure: Lar	son and Norman Auto	Company		Т.	R.	S.
IDENTIFICATION	Present Owner: Morr	is Crisp Ford-Edgar	E. Larson		UTM:		
IDE	Owner Address: 96 S	outh State			Tax #	•	
2	Original Owner: Larse	on & Norman Auto Co	, Constructio	n Date: 1945	Demolit	ion Da	ate:
	Original Use:						
N/NC	Present Use:				Occu	pants	•
₫	☐ Single-Family	□ Park	□ Vacant				
<u> </u>	☐ Multi-Family	□ Industrial	☐ Religious				
AGE/CONDITION/USE	□ Public□ Commercial	□ Agricultural	□ Other				
	Building Condition:		Integrity:				
	☐ Excellent	☐ Site	□ Unaltered				
	□ Good	□ Ruins	☐ Minor Alterati				
	□ Deteriorated		☐ Major Alterati		·		
STATUS C	Preliminary Evaluation	ո:		Final Register			
)S(□ Significant			□ National Landmark	-		
Ħ	□ Contributory□ Not Contributory			□ National Register□ State Register	☐ Multi-Resou☐ Thematic	rce	
STA	☐ Intrusion			State negister	□ mematic		
4	Photography:						
	Date of Slides:		Date of	Photographs:			
N O	Views: Front □ Side □ Rear	Other 🗆	Views: F	ront □ Side □ Rear	□ Other □		
DOCUMENTATION	Research Sources:						
Ž	□ Abstract of Title	□ City Directories		□ LDS Church Ard	chives		
¥	☐ Plat Records	□ Biographical Encyclo	pedias	□ LDS Genealogic	cal Society		
2	□ Plat Map	☐ Obituary Index		□ U of U Library			
Õ	□ Tax Card & Photo□ Building Permit	☐ County & City Historie☐ Personal Interviews	es	□ BYU Library□ USU LIbrary			
_	□ Sewer Permit	□ Newspapers		☐ SLC Library			
	□ Sanborn Maps	☐ Utah State Historical S	Society Library	☐ Other			
	· · · · · · · · · · · · · · ·		-	-			

Sanpete County Records.



5	Architec	t/B
Ш	Building	Ma

Builder:

aterials:

Building Type/Style:

Description of physical appearance & significant architectural features: (Include additions, alterations, ancillary structures, and landscaping if applicable)

See attached photograph.

	6)
	>	_	

Statement of Historical Significance:

- □ Aboriginal Americans
- □ Agriculture
- ☐ Architecture
- ☐ The Arts
- □ Commerce

- □ Communication
- □ Conservation
- ☐ Education
- □ Exploration/Settlement
- □ Industry

- ☐ Military
- ☐ Mining
- ☐ Minority Groups
- □ Political □ Recreation
- □ Religion □ Science
- □ Socio-Humanitarian ☐ Transportation

This structure was built in 1945 by Larson and Norman Auto Company. The building is now used by Morris Crisp Ford.

The building is non-contributing because its building date falls outside the historic period.

Utah State Historical Society Historic Preservation Research Office

Structure/Site Information Form

	et Address: ne of Structur		ch State Stree Leasant Creame		,		T.	R.	10 Lot 4-2 S.
	sent Owner:		Ruesch				UTM		
Owr	ner Address:	23 East	: Main Street,	Mt. Pleasant	, Utah		Tax #	[‡] : 161	.62
Orig	inal Owner:	Ole Hanse	en/Elisha K. B	arto@onstruct	ion Dat	e: ca. 18	95 Demoli	tion [Date:
Orig	ginal Use:	Mt. Ple	easant Creamer	У					···
□ Sin □ Mu □ Pul	sent Use: ngle-Family ulti-Family blic mmercial		□ Park□ Industrial□ Agricultural	□ Vacan □ Religio □ Other			Оссі	ıpantı	s:
□ Exc ☑ Go	ding Conditi cellent cod teriorated	ion:	□ Site □ Ruins	Integrity: □ Unaltered □ Minor Alter □ Major Alter					
□ Sig □ Co	iminary Eval gnificant ntributory t Contributory rusion	luation:			□ Natio	Register S onal Landmark onal Register Register		urce	
D	tography: pate of Slides: liews: Front Sid	5/78 e □ Rear □	Other □	Date View	of Photogra s: Front	aphs: 8/79 Śide □ Rear [□ Other □		
☐ Abs	earch Source stract of Title at Records at Map x Card & Photo ilding Permit wer Permit nborn Maps	98:	City Directories Biographical Enc Obituary Index County & City His Personal Interview Newspapers Utah State Histor	stories ws	L U B U S	DS Church Arc DS Genealogic of U Library YU Library SU LIbrary LC Library Ither			
Bibl		Referenc	es (books, articles, r	ecords, interviews, o	d photogra	phs and maps,	etc.):		

Hilda Mangson Pioneer RECEIVED

6 SEP 1979

NATIONAL REGISTER

Building Materials: brick

Building Type/Style:

Commercial

Description of physical appearance & significant architectural features:

(Include additions, alterations, ancillary structures, and landscaping if applicable)

This is a one and a half story flat-roofed brick commercial building. pilasters divide the front into two equal bays. The front has a brick parapet wall with simple corbelling and two recessed sign areas. The sign area of the east bay still bears the legend "Square Deal Buggy." Much of the wooden first story storefronts remain, except for a recent large door in the east bay, with diamond-shaped windows.

6	Statement of Historical Significance:								
	 Aboriginal Americans 	□ Communication	☐ Military	□ Religion					
≿	□ Agriculture	□ Conservation	☐ Mining	☐ Science					
Ö	☐ Architecture	☐ Education	☐ Minority Groups	☐ Socio-Humanitarian					
ST	□ The Arts	□ Exploration/Settlement	□ Political	□ Transportation					
至	☐ Commerce	□ Industry	☐ Recreation	•					

This building was constructed in the 1892-1895 period to house the Mt. Pleasant Creamery Co. business. Ole Hansen and Elisha K. Barton were the owners and operators of this business, reportedly the third such establishment in the state. Later owners of the building were Square Deal Company and the Crystal Food Bank and Sheet Metal and Heating Shop. After 1968, Ruesch Monument Company was located here.