

4. 9/79

1. North Side of Western Drive looking west below Lobos Street 2. RICHMOND, CA 3. Tom Butt OCT 3 0 1979

5. Point Richmond Historical Assn. See Exhibit 7

7. 7.42 Contra Costa County # 1963



41

- 1. North side of Western Drive looking west between clarence Street and Marine Street
- 2. RICHMOND, CA
  3. Tom Butt
- 3. Tom Butt OCT 3 0 1979
  4. 9/79
  5. Point Richmond Historical Assn.
  - 6. See Exhibit 7
    7. 7.41
    #2463



1. Residence on Lobos Court

2. RICHMOND, CA 3. Tom Butt 4. 9/79 OCT 3 0 1979

5. Point Richmond Historical Assn.
6. See Exhibit 7
7. 7.40

Contra Costa County

#3963



- 1. Residence on Lobos Court
- 2. RICHMOND, CA.
  - 3. Tom Butt
- 6. See Exhibit 7
- 7. 7.39
- 4. 9/79 OCT 3 0 1979
  5. Point Richmond Historical Assn.
- Contra Costa County



1. Residence on north side of Eddy Street between Hillside and Highway 17 2. RICHMOND CA 3. Tom Butt OCT 3 0 1979 4.9/795. Point Richmond Historical Assn. 6. See Exhibit 7 7.7.36 Contra Costa County #50/63



## 7.3

Residence on northwest corner of Eddy Street and Hillside
 RICHMOND, CA
 Tom Butt QCT 3 0 1979

4. 9/79

5. Point Richmond Historical Assn.
6. See Exhibit 7

7. 7.37

Contra Costa County 6 9 63



- 1. Looking north along Washington Avenue from intersection with Park Place RICHMOND CA
  - 3. Tom Butt OCT 3 0 1979 4.9/79
- 5. Point Richmond Historical Assn:

See Exhibit 7

7. 7.35 Contra Costa County



- 1. Looking south on Washington Avenue from intersection with Park Place 2. RICHMOND, CA,
- Tom Butt 4. 9/79
- 5. Point Richmond Historical Assn.
- See Exhibit 7 Contra Costa County #8963 7. 7.32



- 1. Looking south along sidewalk on east side of Park Place (The Baltic in foreground)
- 2. RICHMOND, CA
- 3. Tom Butt
- 9/1979 Restrict
   Point Richmond Historical Assn.
- 6. See Exhibit 7
- 7. 7.26

Contra Costa County



7,38

1. Residence on Lobos Court

2. RICHMOND, CA 3. Tom Butt

9/79

5. Point Richmond Historical Assn: 6. See Exhibit 7

7. 7.38 Contra Costa County, California

OCT 3 0 1979



1. Looking west on West Richmond Avenue from intersection with Santa Fe Avenue

2. RICHMOND, CA 3. Tom Butt OCT 3 0 1979

9/79 Point Richmond Historical Assn. See Exhibit 7

7. 7.33

Contra Costa County, California



# 1.25

1. Looking west on West Richmond Avenue from intersection with Park Place

2. RICHMOND, CA
3. Tom Butt OCT 3 0 1979
4. 9/79
5. Point Richmond Historical Assn. #10 fld
6. See Exhibit 7

5. Point Richmond Historical Assn. 47.
6. See Exhibit 7
7. 7.34

Contra Costa County California



30

1. Looking north on Washington Avenue from intersection with West Richmond Avenue. Contra Costa County Colfornia 2. RICHMOND, CA

3. Tom Butt OCT 3 0 1979
4. 9/79
5. Point Richmond Historical Assn.

6.7.30 # 12463



# 131

1. Looking west on West Richmond
Avenue from intersection with
Washington Avenue Consta Couta County
2. RICHMOND, CA
3. Tom Butt
OCT 3 0 1979

5. Point Richmond Historical Assn.
6. See Exhibit 7
7. 7.31 #/3963



1. Looking north along sidewalk on east side of Park Place (115-119 Park Place in foreground), Contro Costa County, California 2 RICHMOND, CA 907 3 0 1979

3. Tom Butt4. 9/19795. Point Richmond Historical Assn.

6. See Exhibit 7



## 7,28

1. Looking north on Washington Avenue at intersection with Park Place (Hotel Mac to left) Contra Costa County, California

2. RICHMOND, CA

3. Tom Butt

4. 9/1979

5. Point Richmond Historical Assn.

6. See Exhibit 7

7. 7.28

DOE



1. Looking south on Park Place at intersection with Washington Avenue 2. RICHMOND, CA, Contra Costa County, California
Tom Butt OCT 3 0 1979

. Tom Butt

9/79 5. Point Richmond Historical Assn.

6. See Exhibit 7

7 7.29

# 16/63





## 1.29

1. Looking South on Park Place (The Baltic and Old Firehouse in left foreground)
Point Richmond Contra Costs County

- 2. RICHMOND, CA.
  3. Tom Butt
- 4. 9/1979
- 5. Point Richmond Historical Assn.
- 6. See Exhibit 7
- 7. 7.25 # 17463





## 1,7,24

1. Looking north on Park Place near intersection with West Richmond Avenue Point Richmond

2. RICHMOND, CA. OCT 3 0 1979

1. Tom Butt Contra Costa County
1. 9/1979

5. Point Richmond Historical Assn.

6. See Exhibit 7 7. 7.24



255 Water St. NOV 5 1979 Pois & Richmond Historia Ristrict Contra Costa County, California # 190/83



258-256-260 hater St. NOV 5 1979 252-254 Point Richmond Historia District Contra Costa County, California #20 163



NOV 5 1979 290,48,44,46 WAGS Point Richmond Historic District Contra Costa County, California # 21963



NOV 5 1979 240 Water St. Point Rechmond Historia Destrict Contra Costa County, California #22963




234 Water St. NOV 5 1979 Point Richmond Historic District Contra Costa County, California #23/63



222 Water St-NOV 5 1979 Point Richmond Historia District Contra Costa County, California

# 24/63



NOV 5 1979 218 Water St-Point Richmond Historia District Contra Costa County, California #25 963



134 Santa Fre Point Richmond Historia District Contra Casta County, California #26963



136 Santa Fe Point Richmond Historic District Contra Costa County, California

#27/63



525 Tremont Point Richmond Historic Destrict Contra Costa Camby, California 5 1979 #23963



514 Western Point Richmond Historic District Contra Costa County, California NOV DE 5 1979 # 29963



Point Richmond Historic Restrict 509 THENNING Cortra Costa County, California, DEE 5 1979 # 200/63



Point Richmond Historic District Contra Costa County, California NOV 5 1970 506 hashington Are #31/1/3



510 Washington Point Richmond Historic District

Contra Costa County, California

#32963



270 Washington Ct-£ 1979 5 1979 Point Richmond Historic Destrict Contra Costa County, California #33963



NOV 5 1979 280 Washington Ct. Point Richmond Historia District Contra Costa County, California #34763



433 High St. NOV 5 1979 Point Richmond Kestonic District Contra Costa Country, California # 35963



NOV 5 1979 423 High St Point Richmond Historia Destrict Contra Costa County, California #360/37



NOV 5 1979 17 High St. Point Richmond Historic District Contra Costa County, California #37963



355 Golden Gale Point Richmond Kistoric District Contra Costa County, California #38963



329 Golden Gate NOV 5 1979 Point Richmond Historia District Contra Costa Countys California # 39/63



319 Golden Gate Point Richmond Historia District Contra Costa County, California 740/63



309 Golden Gote 209 Coiden Cotte

Point Richmond Historic District

Contrar Costa County, California # 41/63




210 Pautic NOV 5 1979 Point Richmond Historic District Contra Costa County, California # 12 1/3.




217 Water St-NOV 5 1979 Point Richmond Historic District Contra Costa County, Colifornia

# 43763



229 Water St. NOV 5 1979 Point Richmond Historia District Contra Costa County, California # 44/63



233 Water St. DE Point Richmond Historic District 5 1979 Contra Costa County, California # 45963



239 Notes St. NOV 5 1979 Point Richmond Historic District Contra Costa County, California 46963



432 Pacific Point Rechmond Historia District Contra Costa County, Calefornia & NOV 5

# 47963

5 1979





Point Richmond Historic District Contra Costa Country, California Doc.
NOV 5 1979

# 49963



516 Tremout Point Richmond Historia District Contra Costa County California **5** 1979 A 50 /63



411 Contra Costa Point Ruchmond Historic District Contra Costa County, California 20€ NOV 5 1979 #51963



457 goldengate Point Richmond Historic Dustrict Contra Costa County, Calefornica DOE #52963



453 golden gate Point Richmond Historia District Contra Costa County, California NOV 5 1979 #53952



Point Richmond Kistous District Contra Costa County, California DOE #54963 5 1979



494 Western Point Richmond Historia District Contra Couta County, Calfornia 1 5 1979 # 550/63 R



Point Richmond Historic Statust 449 golden gate Contra Costa County, California #56863



Point Richmond Historic District 433 golden gate Contra Costa County, California Doc NOV 5 1979 57963



415 goden gate Point Richmond Historic District Contra Cata County, California NOV 5 1979

453963



Point Richmond Historia District Golden gate Contra Costa County, California #59763 NOV



Point Richmond Historic District Contra Costa County, California NOV 5 1979 #60963



404 goldengate Point Rishmound Historis District I ontra Costa Country California NOV 46/963



Point Richmond Historic Ristrict Aro gildengate Contra Costa Country California DDE #62963 NOV 5 1979



l.	535 Casey Street (buildin	g outs	side	district)
	Pt. Richmond			
2.	RICHMOND, CA, Contra	Costo	e a	centy
3.	Josephine Coatsworth	~		
4.	July 1978	Distr	int	
5.	Point Richmond Historica	l Asso	ciat	ion
6.	See Exhibit 7	NOV	000	2
7.	7.23	NOA	5	1979
	#1961			



1. 399 Western Drive (building outside district) Pt. Richmond 2. RICHMOND, CA, Contra Costa County 3. Josephine Coatsworth 4. Tuly 1978 5. Point Richmond Historical Association
6. See Exhibit 7
NOV 5 1979 7.7.22 #2016\$



1. 399 Western Drive (building out side district) Pt. Richmond 2. RICHMOND, CA, Contra Costa County 3. Josephine Coatsworth 4. July 1978 5. Point Richmond Historical Association 6. See Exhibit 7 7.7.21 #39/1/ NOV 5 1979



1. 469 Western Drive (Building outside district) Pt. Richmond 2. RICHMOND, CA, Contra Costa County 3. Josephine Coatsworth 4. July 1978 5. Point Richmond Historical Association 6. See Exhibit 7 7.7.20 #4461 NOV 5 1979



1. Retaining walls at 19 Stairley. Typical of older residences which were not auto oriented, Pt. Richmond. 2. RICHMOND, CA., Contra Costa County 3. Dave Gardner, Caltrans 4. February 1978 5. Caltrans District 04. San Francisco 6. See Exhibit 7 Point Richmond Historia Destrict



multiple family dwellings front on Scenic Avenue. Pt. Richmond 2. RICHMOND, CA., Contra Costa County
3. Dave Gardner, Caltrans 4. February 1978 5. Caltrans District 04, San Francisco 6. See Exhibit 7 7. 7.8 #6461 Point Rechmond Historic District

1. 150 and 156 Scenic. Modern single and



1. Washington Court intrusion showing modern garage and architecture. Pt. Richmord 2. RICHMOND, CA, Contra Costa County 3. Dave Gardner, Caltrans 4. February 1978 5. Caltrans District 04, San Francisco 6. See Exhibit 7 7. 7.9 # 7461 Point Richmond Historic District



1. View of 201, 203, and 209 Marine Street showing row of simple workers cottages. Note orientation to street. Pt. Richmond RICHMOND, CA, Contra Costa County Dave Gardner February 1978 5. Caltrans District 04, San Francisco 6. See Exhibit 7 7. 7.11 #80/6/ Point Richmond Historia District

DDE



1. 748 Golden Gate Ave. Pt. Richmond 2. RICHMOND, CA. 3. Tosephine Coatsworth 4. July 1978 5. Point Richmond Historical Association 6. See Exhibit 7 7.7.14 #9961 Point Richmond Historic District



1. 742 Golden Gate Ave. #7.15 is a remodeled version of #7.14. Pt. Richmond 2. RICHMOND, CA, Contra Costa County 3. Josephine Coatsworth 4. July 1978 5. Point Richmond Historical Association 6. See Exhibit 7 7.7.15 1096/ MAY 3 0 1979 Point Richmond Historia Ristrict



1. Modest turn of the century residence -2. RICHMOND, CA, Contra Costa County 3. Josephine Coatsworth 4. July 1978 5. Point Richmond Historical Association 6. See Exhibit 7 7.7.16 Point Richmond Historia Destruct #110/6/




1. 530 Golden Gate Avenue, Pt. Richmond 2. RICHMOND, CA, Contra Costa County 3. Josephine Coatsworth 4. July 1978 5. Point Richmond Historical Association 6. See Exhibit 7 7.7.17 #12/6/ MAY 3 0 1979 Point Richmond Historic District



1. 519 Golden Gate Ave. Pt. Richmond
2. RICHMOND, CA, Contra Country 3. Josephine Coatsworth 4. July 1978 5. Point Richmond Historical Association 6. See Exhibit 7 7.7.18 #13461 Point Richmond Historia District



1. 509 Golden Gate Ave. Pt. Richmond 2. RICHMOND, CA, Contra Costa County 3. Tosephine Coatsworth 4. Tuly 1978 5. Point Richmond Historical Assocation 6. See Exhibit 7 DOE. 7.7.19 #140/61 MAY 3 0 1979 Point Rechmond Historia District



1. Old scored sidewalks, concrete retaining walls, curb platings, Pt. Richmond 2. RICHMOND, CA, Contra Costa County 3. Dave Gardner, Caltrans 4. February 1978 5. Caltrans District 04, San Francisco 6. View South on Avarado from intersection with Nevada 7.7.1 #/5%/6/ MAY 3 0 1979 Point Richmond Historic District

*DOE* NOV 5 1979



1. Typical late 19th century shops with living units above. Clerestory windows provided more interior light in pre-electric periods. Pt. Richmond 2. RICHMOND, CA, Contra Costa County 3. Dave Gardner, Caltrans 4. February 1978 5. Caltrans District 04, San Francisco
6. See Exhibit 7 #/6/6/
MAY 3 0 19 MAY 3 0 1979 7.7.4 Point Richmond Historia District



1. View north from Scenic Avenue giving overview of District from the Potrero. 2. RICHMOND, CA, Contra Costa County 3. Dave Gardner, Caltrans 4. February 1978 5. Caltrans District 04. San Francisco 6. See Exhibit 7 7. 7.5 #/746/ Point Richmond Historic Dustrist



1. View from Buena Vista Avenue, Placement of structures reflected lack of grid street system necessitated by steepness of the Potrera. Pt. Richmond 2. RICHMOND, CA, Contra Costa County 3. Dave Gardner, Caltrans 4. February 1978 5. Caltrans District 04, San Francisco 6. See Exhibit 7 MAY 3 0 1979 7.7.3 #18861 Point Rechmond Historic District



1. View from Golden Gate Avenue toward Community Center, showing close relationship between commercial buildings, churches, and residences. Pt. Richmond 2. RICHMOND, CA, Contra Costa County 3. Dave Gardner, Caltrans 4. February 1978 5. Caltrans District 04. San Francisco 6. See Exhibit 7 7.7.6 # 1946/ Point Richmond Historia Destruct




1. View of residences along Golden Gate Ave. Note clapboard sheathing and use of fishscale shingle in gable, Pt. Richmond 2. RICHMOND. CA., Contra Costa County 3. Dave Gardner 4. February 1978 5. Caltrans District 04, San Francisco 6. See Exhibit 7 7.7.13 #20961 MAY 3 0 1979 Point Richmond Historic Ristrict



101 Santa Fe. Modern multiple family dwell ling with flat roof, stucco finish, and lack of ornamentation. Pt. Richmond 2. RICHMOND, CA 3. Dave Gardner 4. February 1978 5. Caltrans District 04, San Francisco 6. See Exhibit 7 7. 7.10 # # 21961 MAY 3 0 1979 Point Richmond Historic District



- 1. 23 Crest Avenue. Single family dwelling which fronts on Crest has downslope orientation away from street. Pt. Richmond 2. RICHMOND, CA, Contra Costa County
- 3. Dave Gardner, Caltrans
- 4. February 1978 5. Caltrans District 04. San Francisco 6. See Exhibit 7
- 7.7.7 # 22/6/ Point Richmond Historia District



1. 754 Golden Gate Ave. Bay Area shingle style house. Note craftsman style brackets under eaves. Pt. Richmond 2. RICHMOND, CA, Costa Courty
3. Dave Gardner Contra Costa Courty 4. February 1978 5. Caltrans District 04, San Francisco 6. See Exhibit 7 7. 7.12 # 230/6/ MAY 3 0 1979 Point Richmond Historic District



1. Apartment House, 18 Washington Avenue Point Richmond 2. RICHMOND, CA 3. Josephine Coatsworth Cantra Costa Countes 4. July 1978 5. Point Richmond Historical Association 6. See Exhibit 6 7.6.37 # 24/6/ Point Rickmond Historic District



1. The Spot, Bar and Liquor Store, 1 Standard Avenue, Point Richmond 2.RICHMOND, CA 3. Josephine Coatsworth 4. July 1978 Contra Costa County 5. Point Richmond Historical Association 6. See Exhibit 6 7.6.36 #25461 point Richmond Historic District



1. The Point Bar and Lunches, 32 Washington Avenue, Point Richmond 2.RICHMOND, CA 3. Josephine Coatsworth 4. July 1978 Contra Costa County, Cal. 5. Point Richmond Historical Association 6. See Exhibit 6 MAY 3 0 1979 7.6.35 #26 0/6/ POINT Richmond Historic District



1. Our Lady of Mercy Catholic Church Point Richmond 2. RICHMOND, CA 3. Josephine Coatsworth
4. July 1978 / Contra Costa County, Cal. 5. Point Richmond Historical Association 6. See Exhibit 6
7. 6.34 HS 96/ MAY 3 0 1979
Point Richmond Historic District



1. Our Lady of Mercy Catholic Church Point Richmond 2. RICHMOND, CA 3. Josephine Coatsworth 4. July 1978 Contra Corta County 5. Point Richmond Historical Association 6. See Exhibit 6 7.6.33 #28 861 Point Richmond Historic District



1. 1st United Methodist Church, Pt. Richmond 2. RICHMOND, CA, Contra Costa County 3. Josephine Coatsworth 4. July 1978 5. Point Richmond Historical Association

7. 6.32 # 29961
Point Richmond Historia District

6. See Exhibit 6



1. Baptist Churc, 304 Washington Ave Point Richmond, 2. RICHMOND, CA 3. Josephine Coatsworth
4. July 1978 Contra Corta County 5. Point Richmond Historical Association 6. See Exhibit 6 7.6.31 # 20 861 Print Richmond Historic District



1. Masquers Playhouse, 105 Park Place Point Richmond 2. RICHMOND, CA 3. Josephine Coatsworth,
4. July 1978 Contra Costa County 5. Point Richmond Historic Association 6. See Exhibit 6 7. 6.29 Point Richmond Historia District



1. Masonic Lodge, 210 Washington Ave. Point Richmond 2. RICHMOND, CA 3. Josephine Coatsworth
4. July 1978 Contra Costa County 5. Point Richmond Historical Association 6. See Exhibit 6 7.6.29 # 32/6/



1. Stores, 111 Park Place, Point Richmond 2. RICHMOND, CA, Contra Costa Cousty 3. Tosephine Coatsworth 4. July 1978 5. Point Richmond Historic Association 6. See Exhibit 6 MAY 3 0 1979 7.6.28 #3396/



1. Stores, 115, 117, 119 Park Place, Pt. Richmond
2. RICHMOND, CA, Contine Costa County 3. Josephine Coatsworth 4. July 1978 5. Point Richmond Historic Association 6. See Exhibit 6 7.6.27 #3446/ Point Rechmond Historia District



1. Richmond Municipal Natatorium, Pt. Richmond 2. RICHMOND, CA, Contra Costa County 3. Josephine Coatsworth 4. July 1978 5. Point Richmond Historic Association 6. See Exhibit 6 7.6.25 # 350/61 Point Richmond Historic Destrict



1. New Todd Hotel, 3 W. Richmond Ave. Point Richmond, 2. RICHMOND, CA 3. Josephine Coatsworth 4. July 1978 Contra Conta County 5. Point Richmond Historic Association 6. See Exhibit 6 7. 6.24 # 36961 Point Richmond Historia Diatrict



1. Stores, 109 W. Richmond, Ave. Pt. Richmond 2. RICHMOND, CA, Contra Costa County 3. Josephine Coatsworth 4. July 1978 5. Point Richmond Historic Association 6. See Exhibit 6 7.6.23 #37461 Point Richmond Historic District



1. Fire Station, Point Richmond 2. RICHMOND, CA, Contra Costa County 3. Josephine Coatsworth 4. July 1978 5. Point Richmond Historic Association

6. See Exhibit 6. 7. 6.21 #38 Point Richmond Historic District



1. Stores, 145 W. Richmond Ave. Pt. Richmond 2. RICHMOND, CA, Contra Costa County 3. Josephine Coatsworth 4. July 1978 5. Point Richmond Historic Association 6. See Exhibit 6 7.6.22 # 39961 Point Richmond Historic District



1. Santa Fe Market, 149 W. Richmond Ave. Point Richmond 2. RICHMOND, CA 3. Josephine Coatsworth 4. July 1978 5. Point Richmond Historic Association #40961 6. See Exhibit 6 7. 6.20 Contra Costa Counter Point Richmond Historic District



1. Store, 201 Washington Ave. Pt. Richmond 2. RICHMOND, CA, Contra Costa County 3. Josephine Coatsworth 4. July 1978 5. Point Richmond Historic Association 6. See Exhibit 6
7. 6.19 #4/1/6/ 7.6.19 Point Richmond Historic District



1. Hotel Mac, 50 Washington Ave. Pt. Richmond 2. RICHMOND, CA, Contra Costa Country 3. Josephine Coatsworth 4. July 1978 5. Point Richmond Historic Association 6. See Exhibit 6 7.6.17 # 42 961 Point Richmond Historic District



- 1. 39 Nicholl Avenue, Point Richmond 2. RICHMOND, CA 3. Tosephine Coatsworth 4. July 1978 5. Point Richmond Historic Association
  - Soo Exhibit 6
- 6. See Exhibit 6 7. 6.16A #43 /6/



1. 218 Castro Street, Point Richmond 2. RICHMOND, CA, Contra Costa County 3. Tosephine Coatsworth 4. July 1978 5. Point Richmond Historic Association 6.See Exhibit 6 7.6.16 #44/0/6/ Point Richmond Restoric District



- 1. 66 Terrace Avenue, Point Richmond 2. RICHMOND, CA, Contra Costa County 3. Josephine Coatsworth 4. Tuly 1978
- 5. Point Richmond Historic Association 6. See Exhibit 6

7. 6.15 #450/60



- 1. 219 East Richmond Avenue, Point Richmond 2. RICHMOND, CA, Centra Costa County 3. Josephine Coatsworth 4. July 1978 5. Point Richmond Historic Association 6. See Exhibit 6 7. 6.14 # 46 461
  - · Point Richmond Historic Destrict




1. 239 Nevada Avenue, Point Richmond 2. RICHMOND, CA, Contra Costa County 3. Josephine Coatsworth 4. July 1978 5. Point Richmond Historic Association 6. See Exhibit 6 7.6.13 #470/6/ Point Richmond Historia District



1. 219 Piedmont Place, Point Richmond
2. RICHMOND, CA, Contra Conta County 3. Josephine Coatsworth 4. July 1978 5. Point Richmond Historic Association 6. See Exhibit 6 7.6.12#48461 Point Richmond District



1. 123 Nicholl Avenue, Point Richmond, 2. RICHMOND, CA, Contra Costa County 3. Josephine Coatsworth 4. July 1978 5. Point Richmond Historic Association 6. See Exhibit 6 MAY 3 0 1979 7. 6.11 #49 \$61 Pount Richmond Historic District




1. 104 Micholl Avenue, Point Richmond
2. RICHMOND, CA., Contra Costa County 3. Josephine Coatsworth 4. July 1978 5. Point Richmond Historic Association 6. See Exhibit 6 7. 6.10 # 50 % 61 Point Richmond Historic District



1. 17-19 Montana Street, Point Richmond 2. RICHMOND, CA, Contra Costa County 3. Josephine Coatsworth 4. July 1978 5. Point Richmond Historic Association 6. See Exhibit 6 7.6.9\*51861 Point Richmond Historic District



1. 221 Scenic Avenue, Point Richmond 2. RICHMOND, CA, Contra Costa Courte 3. Josephine Coatsworth 4. July 1978 5. Point Richmond Historic Association 6. See Exhibit 6 7. 6.8 # 524 6/ Point Richmond Historic District




1. Pedestrian Stairwell adjacent to 19 Stairley St. Pt. Richmond, Z. RICHMOND CA. 3. Josephine Coatsworth, Contra Coata County 4. July 1978 5. Point Richmond Historic Association 6. See Exhibit 6 7.6.7 #53 861



1. 402 West Richmond Avenue, Point Richmond 2. RICHMOND, CA, Contra Costa County 3. Josephine Coatsworth 4. July 1978 5. Point Richmond Historic Association 6. See Exhibit 6 7.6.5#540/6/ Point Richmond Histories District



1. 84 Scenic Avenue, Point Richmond 2. RICHMOND, CA, Contra Costa County 3. Josephine Coatsworth 4. July 1978 5. Point Richmond Historic Association 6. See Exhibit 6 7.6.3 # 55 9 61 Point Richmond Historic District



1. 135 Buena Vista Avenue, Point Richmond 2. RICHMOND, CA Contra Costa County 3. Josephine Coatsworth 4. July 1978 5. Põint Richmond Historic Association 6. See Exhibit 6 MAY 3 0 1979 7.6.2 456961 Point Richmond Historia District



1. 339 E. Richmond Avenue, Point Richmond 2. RICHMOND, CA, Contra Costa County 3. Josephine Coatsworth 4. Tuly 1978 5. Point Richmond Historic Association 6. See Exhibit 6 7. 6.1 #5796/ Point Richmond Historic District



1. 126 Santa Fe Avenue, Point Richmond 2. RICHMOND, CA, Contra Costa County 3. Josephine Coatsworth 4. July 1978 5. Point Richmond Historic Association 6. See Exhibit 6 #580/6/ 7. 6.44 Point Richmond Heatoric District



1. 19 Stairley Street, Point Richmond 2. RICHMOND, CA, Contra Costa County 3. Josephine Coatsworth 4. Tuly 1978 5. Point Richmond Historic Association 6. See Exhibit 6 7. 6.6



1. Hotel Mac, 50 Washington Ave. Pt. Richmond 2. RICHMOND, CA, Contra Costa County 3. Josephine Coatsworth 4. July 1978 5. Point Richmond Historic Association 6. See Exhibit 6 MAY 3 0 1979 7.6.18 # 60961 Point Richmond Historia Dietrist



1. Baltic Tavern, 135-139 Park Place Point Richmond, 2. RICHMOND, CA 3. Josephine Coatsworth; Contra Costa County 4. July 1978 5. Point Richmond Historic Association #61961 6. See Exhibit 6 7.6.26 Point Richmond Hestoric District