1. SITE I.D. NO 19	HAE	HAER INVENTORY		Historic American Engineering Record Department of the Interior, Washington, D.C. 20240				
2. INDUSTRIAL CLASSIFICATION	3. PRIORIT	(SPECIFY THREA		YES	<b>X</b> NO			
	5. DATE 19	6. GOVT SOURCE OF		OWNE	A	ADMIN		
·		Bourdon,					<b>\</b>	
8. NAME(S) OF STRUCTURE		9. OWNER'S ADDRE	SS					
Warehouse No. 34, Sullivan Machinery Co.			ourdon					
Bourdon's Warehouse			reet					
		Claremont,		43				
10. STATE N H COUNTY NAME CITY/V	CINITY CONG.	STATE N H			CITY/VICINITY		·	
	aremont	COUNTY	Sullivan		Claremo		CONG. DIST.	
11. SITE ADDRESS (STREET & NO )		12. EXISTING		CHABS [	HAER-1	HAER	DNPS DCL6	
43 River Street		. SURVEYS		STATE		LOCAL		
Claremont, N. H. 03743		13. SPECIAL FEATUR	ES (DESCRIBE BELOW)					
			NTACT		INTACT		DENVIRONS INTACT	
14. UTM ZONE EASTING NORTHING	. SIGN	SCALE . 1:24 1:	32.5			·		
				QUAD				
UTM ZONE EASTING , NORTHING	SIGN	SCALE 1:24 1	62.5					
				QUAD NAME	·			
15. CONDITION 70 EXCELLENT 71 GOOD 7	2 FAIR 73 DETERIOR	ATED 74 RUINS	75 UNEXPOSED	76 ALTERE	D 82	DESTROYED	85 DEMOLISHED	
16. INVENTORIED BY Ann Henderson	AFI	FILIATION HAER/TPS	Claremont Pro	oject	DAT	E August 2	5, 1978	

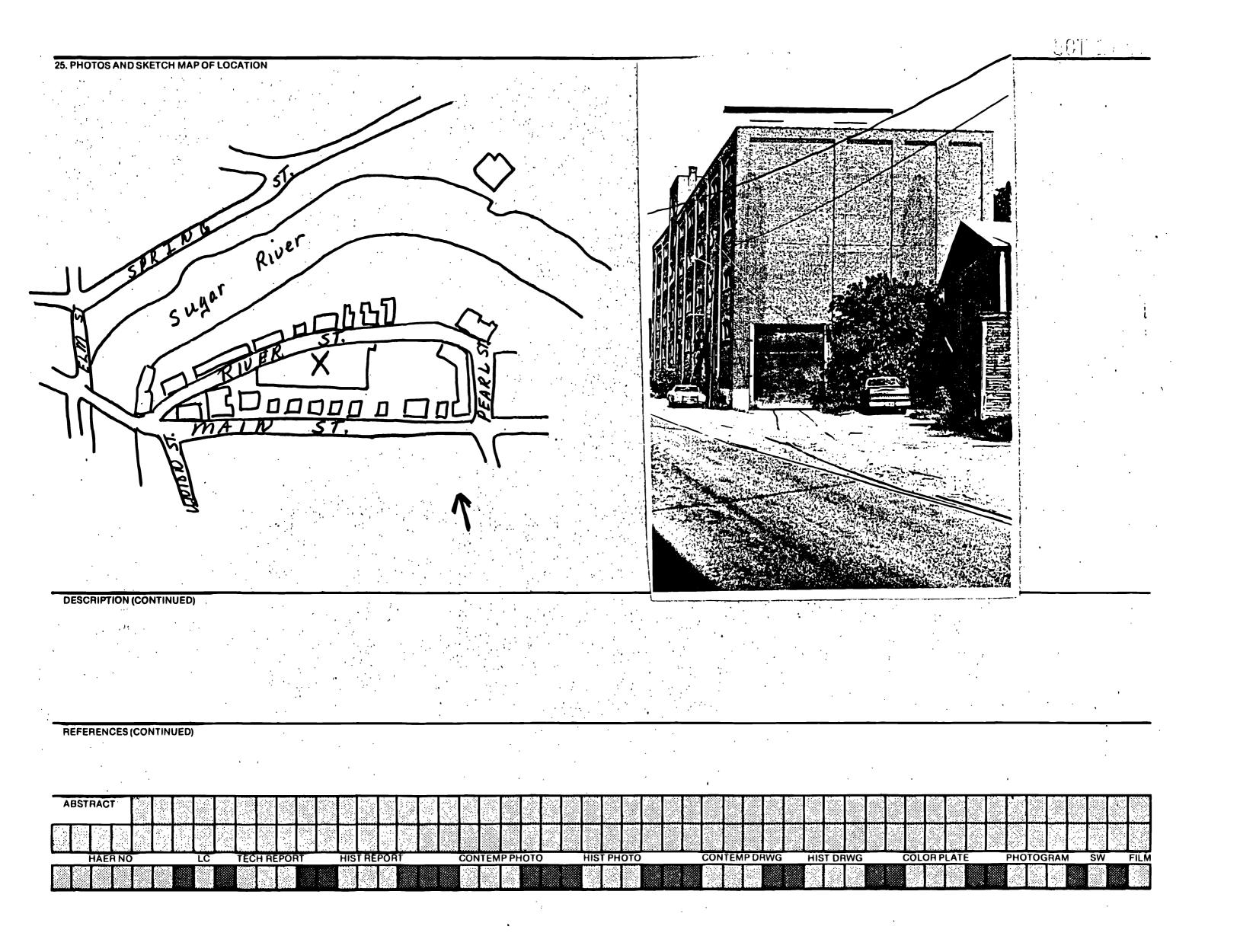
MATERIALS, EXTANT EQUIPMENT, AND IMPORTANT BUILDERS, ENGINEERS, ETC.

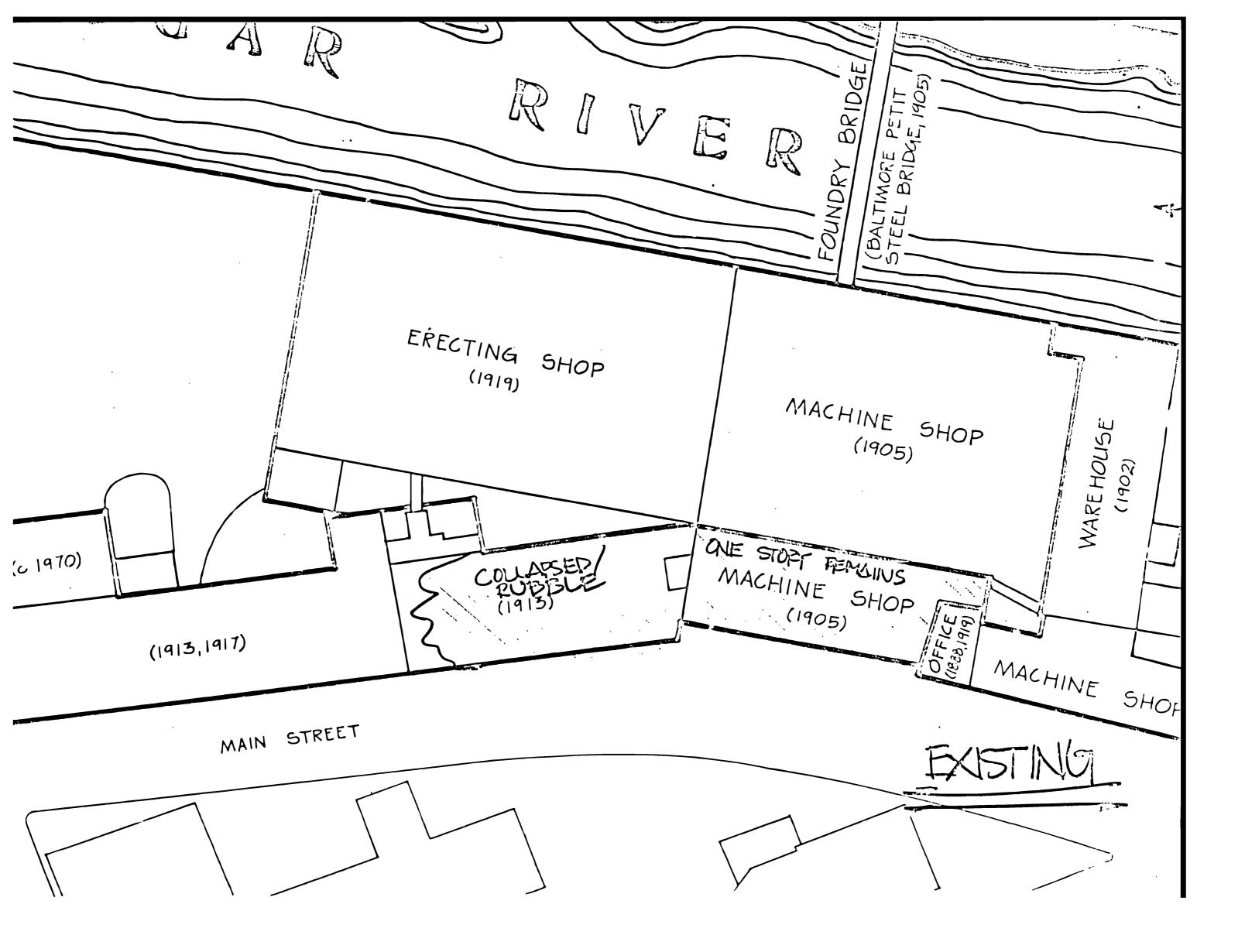
This high one story brick building stands in an area where a nearby Saw Mill once stored its logs. Designed by Arthur S. Coffin, it was built in 1912 by the Sullivan Machinery Company, manufacturers of quarrying and mining equipment. A trolley track ran inside the warehouse to facilitate loading. Although there was a welding department on the first floor in the 1930's, it was principally used as a warehouse until 1967. The warehouse was sold by Sullivan Machinery's successor firm, Joy Manufacturing Company, to the city of Claremont; it was then resold in 1974 to Bourdon, Inc. a mattress manufacturing concern. The windows of the building are presently bricked in or covered with plywood. 

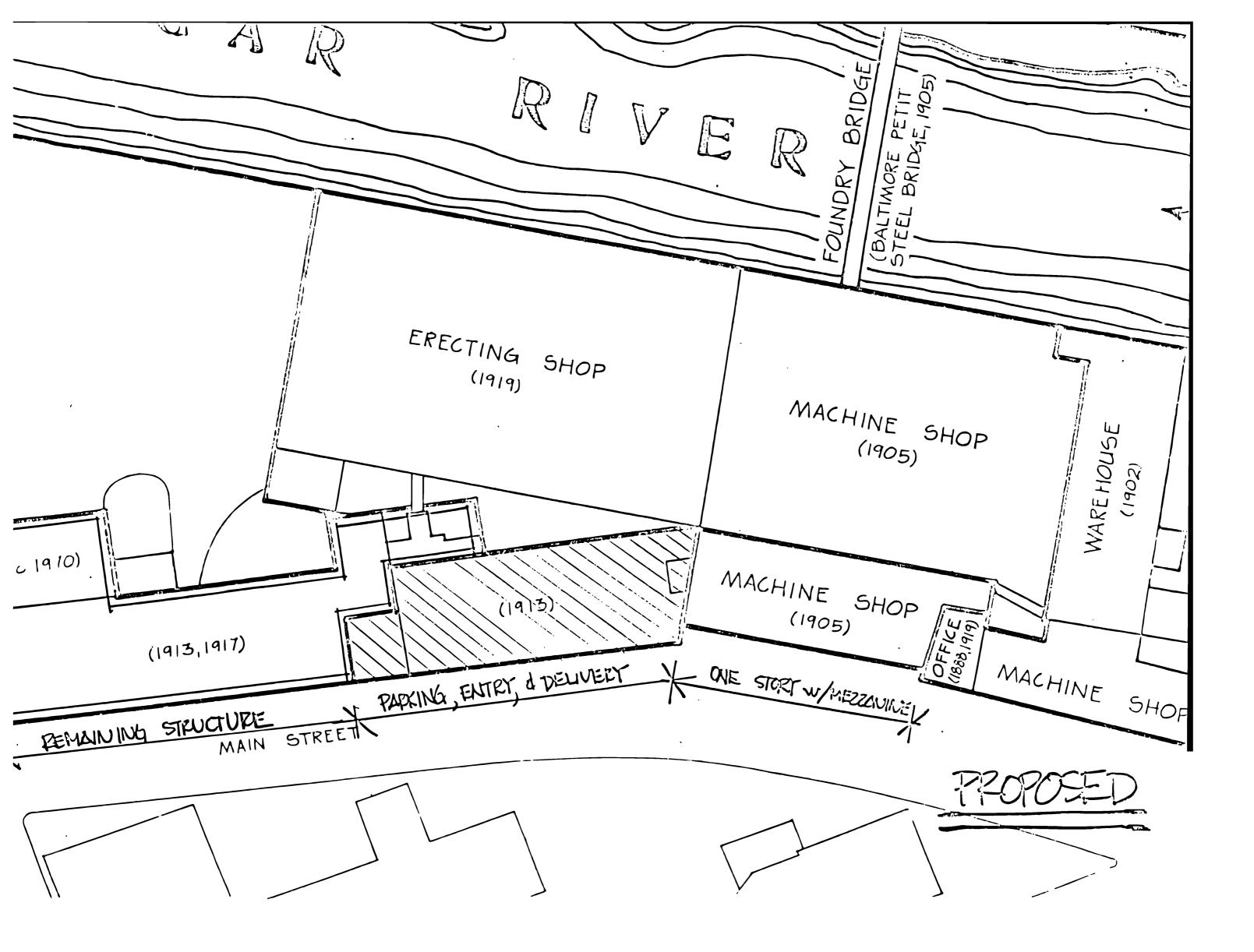
	· ·		!		UNIOVER
18. ORIGINAL USE	• • •	ADAPTIVEUSE			
Warehouse	Warehouse			•	
19. REFERENCES-HISTORICAL REFERENCES, PERSONAL CONTACTS, AND/OR OT	HER		· ·		
Maps: Sanborn: 1904, 1918, 1963					
Joy Manufacturing Company, Factory Insur	ance Assocation Map, 1962				
Sullivan County Registry of Deeds, Newpo	rt, N. H.				
Oral Interview, Leslie Currier, 7/18/197			·	(CO)	NT OVER)
20. URBAN AREA 50,000 POP. OR MORE? YES NO 21. NPS REGION 22. PI	BLIC ACCESSIBILITY	YES, UNLIMITED		23. EDITOR	
	DNO			INDEXER	
24. LOCATED IN AN HISTORIC DISTRICT?			DISTRICT I.D. NO		


(CONTOURD)


USDI-NATIONAL PARK SERVICE FORM 10-292 (10/77)












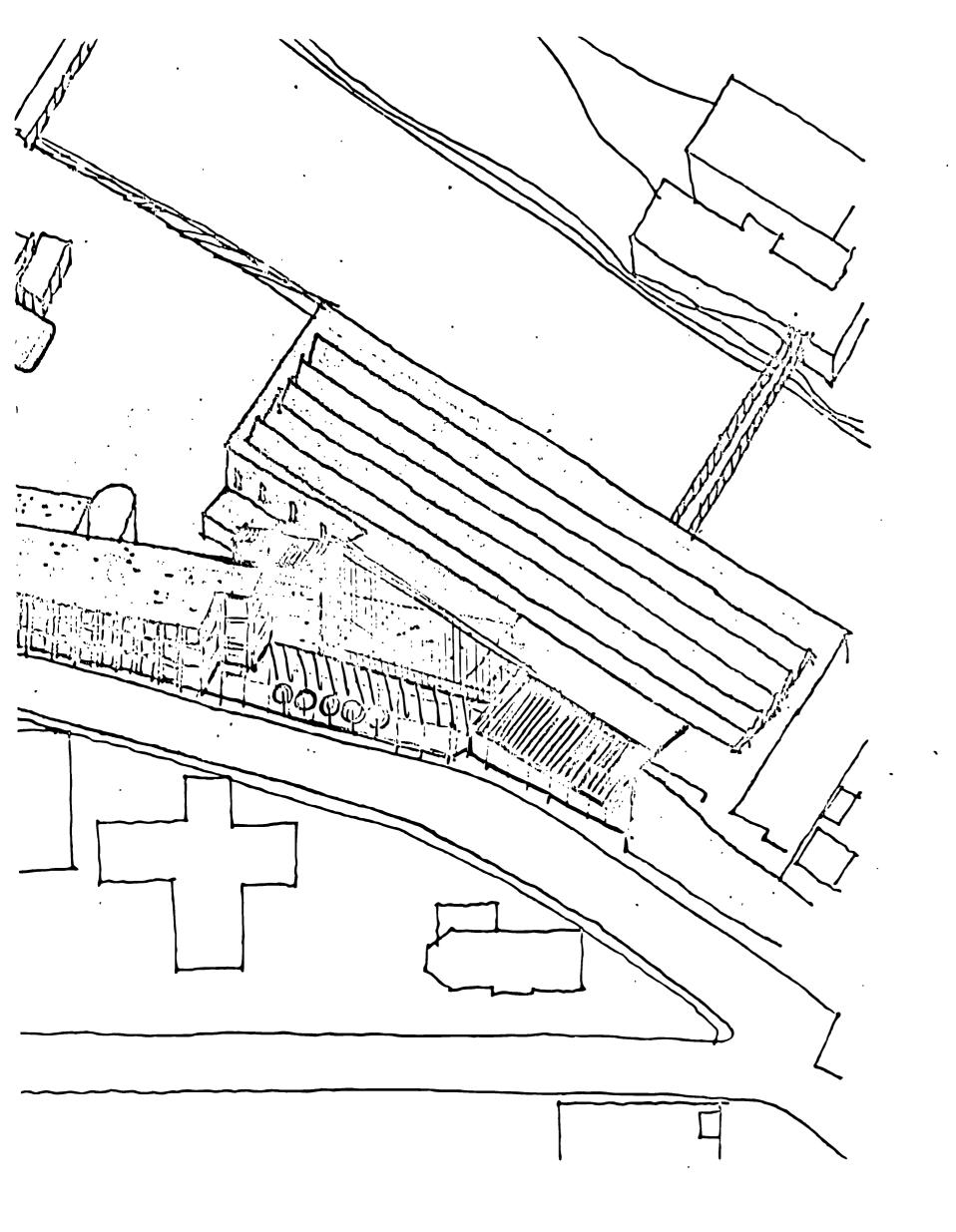












Remaining structure finished with a stairwell and lavatory tower.

.

Burnt out section capped with impervious slab to provide for parking--two levels below leasable space.

•

One story with mezanine built behind remaining facade/or entirely new construction.

```
step-back end to connect to remaining
```

.