UNITED STATES DEPARTMENT OF THE INTERIOR NATIONAL PARK SERVICE

NATIONAL REGISTER OF HISTORIC PLACES INVENTORY -- NOMINATION FORM

FOR NPS USE ONLY

RECEIVED

MAY 2 4 1978

Connecticut

INVENTORY	NOMINATION	FORM DA	TE ENTERED NOV	2 9 1978
SEE II	NSTRUCTIONS IN HOW T TYPE ALL ENTRIES (18
1 NAME	. II E A CE EIVINIEG			
HISTORIC				
Elisha Bush	nell House			
and/orcommon Older Bushn	ell House			
2 LOCATION				
STREET & NUMBER				
1445 Boston	Post Road		NOT FOR PUBLICATION	
city, town 01d Saybroo	k		CONGRESSIONAL DIS	
STATE		VICINITY OF CODE	Second - Christ	CODE
Connecticut			Middlesex	g on
3 CLASSIFIC	ATION			
CATEGORY	OWNERSHIP	STATUS	PRE	SENT USE
DISTRICT	PUBLIC	_OCCUPIED	AGRICULTURE	MUSEUM
X_BUILDING(S)	X PRIVATE	X _UNOCCUPIED	COMMERCIAL	PARK
STRUCTURE	_BOTH	WORK IN PROGRESS	EDUCATIONAL	PRIVATE RESIDENC
SITE OBJECT	PUBLIC ACQUISITION	ACCESSIBLE	ENTERTAINMEN	
OBJECT	IN PROCESSBEING CONSIDERED	YES: RESTRICTEDYES: UNRESTRICTED	GOVERNMENT	SCIENTIFIC
	BEING CONSIDERED	NO	INDUSTRIAL MILITARY	_TRANSPORTATION X_OTHER:
4 OWNER OF	PROPERTY		1	
				\checkmark
	and Margaret C. 01	liphant		
street & number Neck Road				
CITY, TOWN			STATE	
Lyme		VICINITY OF	Connecticut C	06371
5 LOCATION	OF LEGAL DESCR	RIPTION		
COURTHOUSE, REGISTRY OF DEEDS,E	rc. Town Hall			
STREET & NUMBER	302 Main Stree	et		
CITY, TOWN			STATE Connecticut (06371
6 REPRESEN	TATION IN EXIST	ING SURVEYS		
TITLE				
	ess Administration	n Census of 01	d Buildings	
DATE 1930s		X_FEDERAL	STATECOUNTYLOCA	AL
DEPOSITORY FOR SURVEY RECORDS CO	onnecticut State I			
CITY, TOWN			STATE	

Capitol Avenue, Hartford



CONDITION

CHECK ONE

CHECK ONE

X_EXCELLENT
_GOOD

__FAIR

__DETERIORATED
__RUINS
__UNEXPOSED

X_UNALTERED
__ALTERED

X_ORIGINAL SITE

__MOVED DATE_____

DESCRIBE THE PRESENT AND ORIGINAL (IF KNOWN) PHYSICAL APPEARANCE

The Older Bushnell House is located on the north side of the Boston Post Road (Route 1) just east of the Westbrook town line in Old Saybrook, Connecticut, on a 19 acre parcel of land. The land fronts on the Boston Post Road for about 690 feet and runs back to the north about 1,285 feet through Inland Wetlands to the railroad main line. Although this acreage has been associated with the house for many years, the town map also sets off a two acre house lot immediately surrounding the house and it is this two acre plot, only, which in conjunction with the house itself is the subject of the present nomination.

The house, which has recently been painted a blue green, is separated from the busy highway by a tall, thick hedge. Within the two acre house lot there is a large barn in good condition which with several other out buildings and the rocky, uneven terrain give the overall site a farm-like appearance.

As originally built in 1678 the house was small, consisting of two rooms and an attic around a stone chimney stack. Early in its history, possibly soon after 1700, the roof was raised as shown by J. Frederick Kelly's sketch described below, a lean-to was added, and an ell was built on to the east. More recently a shed dormer has been constructed across almost the full width of the back of the original house.

The Front (south) facade has a center doorway with no decorative embellishments under a hood added long after original construction. On either side of the door at the first floor level are two windows with six-over-nine sash. Presumably, these windows replace original casement windows of which there is no trace. At the second story are three six-over-six windows, one above the door and one over the space between the two first floor windows on each side. The ell to the right (east) has a six-over-six at ground level and a small two-over-two above, where the ell's shed roof joins the main house. (Photo 1). The west facade has a six-over-nine sash at the first floor and a two-over-two window in the attic gable above it, with a six-over-six sash at the second floor, off center to the rear. In the ell are a modern door and another two-over-two sash window comparable to that in the attic gable (Photo 2).

The rear (north) facade shows the most changes. The shed dormer, bow window and other windows appear to be twentieth century work. On the other hand, the change in the level of the eaves may well date from the time when these alterations first were made (Photo 3). The east elevation shows the ell. Stone steps lead up to the wall to the left of the door, indicating that the door has been moved. Possibly, this ell initially did not extend all the way across to the back of the house (Photo 4).

The great stone chimney is a striking feature of the house. It is all stone from the cellar floor up through the ridge of the roof to its open work and molded top (Photo 5). There are fireplaces only in the two first floor front rooms; no fireplace in the lean-to; no fireplaces in the second floor rooms -- indicating that the house originally consisted of only two rooms and garret. The chimney provides the stairs from the second floor to the attic; at its northeast corner its raking edge is shaped as steps, accessible because on the east side on the second floor the

Form No. 10-300a (Rev. 10-74)

UNITED STATES DEPARTMENT OF THE INTERIOR NATIONAL PARK SERVICE

FOR NPS USE ONLY

RECEIVED MAY 2 4 1978

DATE ENTERED NOV 2 9 1978

NATIONAL REGISTER OF HISTORIC PLACES INVENTORY -- NOMINATION FORM

Older Bushnell House
CONTINUATION SHEET Surveys

ITEM NUMBER 6

PAGE 1

State Register of Historic Places 1967 State Connecticut Historical Commission 59 South Prospect Street Hartford, Connecticut 06106

UNITED STATES DEPARTMENT OF THE INTERIOR NATIONAL PARK SERVICE

NATIONAL REGISTER OF HISTORIC PLACES INVENTORY -- NOMINATION FORM

FOR NPS USE ONLY
RECEIVED MAY 24 1978
DATE ENTERED NOV 2 9 1978

Eliza Bushnell House
Old Saybrook, CT
CONTINUATION SHEET Addendum

ITEM NUMBER

PAGE 1

7

One of the dependencies on the grounds is a small structure referred to as the slave house. This building is one story high, 14 feet 6 inches deep, and 18 feet 6 inches wide. It has a gable roof covered with asbestos shingles, clapboard siding and, at one end, a brick chimney with moolded cap. There are two windows on the west and east sides of the house, one on the north side, and a door and one window on the south side. The windows are all 27 inches square, made up of three rows of four lights. Each pane is $5\frac{1}{2}$ inches by 8 inches. Foundations of the house are built of stone. Hewn beams make up the interior framing of the structure.

UNITED STATES DEPARTMENT OF THE INTERIOR NATIONAL PARK SERVICE

NATIONAL REGISTER OF HISTORIC PLACES INVENTORY -- NOMINATION FORM

FOR NPS USE ONLY

RECEIVED

MA: 241978

DATE ENTERED

NOV 29 1978

Older Bushnell House

CONTINUATION SHEET Description

ITEM NUMBER 7

PAGE 1

chimney is not covered over or cased in.

The cellar is under the east room and the ell, while under the west room is a crawl space only. Moreover, the floor joists for the east room are smoothly sawn while the floor joists for the ell are round, unfinished timbers -- the opposite of what might be expected assuming that the ell was a later addition.

The cellar walls and foundations of the house are fieldstone. The exterior walls are clapboards thought to be old if not original but there is no hard evidence on this point. The roof has been covered in the twentieth century with wood shingles; the presence of many small purlins in the roof framing indicates that originally the house had a thatch roof.

Stairs from the cellar to the west room run in front of the chimney under the stairs from first to second floor, which are in the usual position in the interior porch running up from right to left. The first step faces the front door and is followed by four winders and then by a straight run to the west second floor room. There is no balustrade; the stairs are closed in by vertical boarding.

Vertical boarding, feather edged and beaded, lines the walls of all the rooms on the ground floor and is of excellent quality.

The west room has the larger of the two fireplaces. It has an oak lintel 10 feet 9 inches long by 15 inches high by 12 inches deep. This tremendous timber appears to have been charred over the centuries for it is now supported by a steel "I" beam unobtrusively fitted behind the front of the wood. The lower front edge of the lintel is chamferred with lamb's tongue stops. There are no summer beams in the house. The fireplace is stone, with an oven in the upper right corner of its back wall.

In the east room the fireplace, with crane in place, is smaller and is built of brick. Its oven is brought out to the plane of the wall to the right; in effect it is built into the wall of the room to the right of the fireplace. This fireplace has a stone lintel. The fireplace and stairway take up one wall of the room, the other three walls being covered by the feathered, beaded vertical boarding which is used throughout the first floor rooms.

The two front rooms have flared corner posts as does the lean-to, indicating that the lean-to was added at an early date. A door between two rooms in the lean-to has vertical boards and curved H shaped hinges with chicken heads at the tops. The inside of the front door to the house has wide horizontal boards. The first floor joists are supported directly by the foundation walls, the flooring laid on them, and the sills laid on top of the flooring. Thus, the sills project into the first floor rooms.

While the ceiling joists of the first floor run from side to side, upstairs they run from front to back. At chair rail height in the upstairs rooms are the original end girts installed for the original roof and supported by posts which are shouldered not gun stock, that is, the wider section is shaped to be parallel to the principal section of the post. The

Form No. 10-300a (Rev. 10-74)

UNITED STATES DEPARTMENT OF THE INTERIOR NATIONAL PARK SERVICE

FOR NPS USE ONLY

RECEIVED

MAY 24 1978

NOV 2 9 1978

NATIONAL REGISTER OF HISTORIC PLACES INVENTORY -- NOMINATION FORM

DATE ENTERED

Older Bushnell House

CONTINUATION SHEET Description

ITEM NUMBER 7

PAGE 2

upstairs rooms are sheathed with horizontal boarding, beaded, and 18 to 19 inches wide. In the attic the change in the roof framing at the time the roof was raised is apparent, as shown by the Kelly sketch discussed below.

The house has been well maintained and is in excellent condition although new wooden gutters have been added, supported by unsuitable brackets (Photo 5). The premises are now vacant and the property is for sale.

PERIOD	AR	EAS OF SIGNIFICANCE CH	ECK AND JUSTIFY BELOW	
PREHISTORIC	ARCHEOLOGY-PREHISTORIC	COMMUNITY PLANNING	LANDSCAPE ARCHITECTURE	RELIGION
1400-1499	ARCHEOLOGY-HISTORIC	CONSERVATION	LAW	SCIENCE
_1500-1599	AGRICULTURE	ECONOMICS	LITERATURE	SCULPTURE
<u>X</u> 1600-1699	X_ARCHITECTURE	EDUCATION	MILITARY	SOCIAL/HUMANITARIAN
1700-1799	ART	ENGINEERING	MUSIC	THEATER
1800-1899	COMMERCE	EXPLORATION/SETTLEMENT	PHILOSOPHY	TRANSPORTATION
1900-	COMMUNICATIONS	INDUSTRY	POLITICS/GOVERNMENT	OTHER (SPECIFY)
		INVENTION		
			·	

SPECIFIC DATES 1678

BUILDER/ARCHITECT Elisha Bushnell

STATEMENT OF SIGNIFICANCE

The Older Bushnell House is one of the few seventeenth century houses in Connecticut whose authenticity is confirmed and whose original fabric clearly has integrity. The 1678 date for this house is confirmed by J. Frederick Kelly in his <u>Early Domestic Architecture of Connecticut</u>. The early date, combined with the original stone chimney, the original two rooms, the early evidence of raising the roof, and other features make the Older Bushnell House one of unusual significance. Its unique combination of antiquarian elements qualify the house as one of the finest resources in Connecticut's architectural history.

Kelly devotes two illustrations to the Older Bushnell House. The first of these (Kelly Figure 3, attached) shows the floor plan of the original two room structure. There is only one front window per room, and the two fireplaces are the same size, indicating that the fenstration has been changed and the oven in the east room brought forward as modernization improvements after the house was built.

The second illustration (Kelly Figure 26, attached) shows the change in the framing at the time the roof was raised and the lean-to added, plus details of the sills projecting into the first floor rooms and the shouldered post supporting the end girt.

With respect to the plan Kelly says, "The older Bushnell house near Saybrook (1678-1679) and the older Williams house in Wethersfield (circa 1680), Figures 3 and 4, furnish us with typical examples of the period. It will be seen that in each the chimney occupies its central position behind the stair porch.... In both the Older Bushnell and the older Williams houses a flight of steps leads down to the cellar from the hall. In each it is placed in front of the chimney and beneath the stairs to the second floor. In the Bushnell house the stairs are of stone, enclosed on either side by masonry walls. Such an arrangement is always indicative of very early work. In both of these houses the cellar extends beneath only one room."

With respect to the sills projecting into the first floor rooms Kelly explains that in general in houses of this era "The joists of the first floor spanned the width of each room, and as a rule their ends were framed into the sills and the cellar girts. In a few houses, however, of very early date, the first-floor joists were built into the foundation walls, and the house sills laid over them.... As a result of such an arrangement, the sills necessarily projected into the rooms of the first floor...as may be seen from the cross section of the older Bushnell house..."

In addition, Kelly₄refers to the shouldered posts in the Bushnell House as "a rare device," and to the "very heavy" wood lintel spanning the fireplace of the west room. ⁵ (continued)

9 MAJOR BIBLIOGRAPHICAL REFERENCES

J. Frederick Kelly, <u>Early Domestic Architecture of Connecticut</u>, New Uork: Dover Publications, Inc, 1963 (republication of work first published by Yale University Press, 1924).

10 GEOGRAPHICAL			
ACREAGE OF NOMINATED PROPI	ERTYTWO acres		
UTM REFERENCES			
ZONE EASTING C	4,5,7,3,6,6,0 NORTHING	B L L L ZONE EAS	ITING NORTHING
VERBAL BOUNDARY DESC		a agra houga	lot set off as part of
parcel 26-11 on t		dere nouse	iot set oil as pait of
LIST ALL STATES ANI	D COUNTIES FOR PROPER	TIES OVERLAPPING S	TATE OR COUNTY BOUNDARIES
STATE	CODE	COUNTY	CODE
STATE	CODE	COUNTY	CODE
STREET & NUMBER 59 South CITY OR TOWN	cut Historical (8 October 1977 TELEPHONE 203 566-3005 STATE
Hartford		N OFFICER C	CT 06106
12 STATE HISTORIC			
	LUATED SIGNIFICANCE OF	TE X	
			LOCAL
hereby nominate this property for criteria and procedures set forth be	Preservation Officer for the Nor inclusion in the National by the National Park Service	National Historic Presei Register and certify tha	rvation Act of 1966 (Public Law 89-665), I at it has been evaluated according to the
As the designated State Historic hereby nominate this property for criteria and procedures set forth by STATE HISTORIC PRESERVATION O	Preservation Officer for the Por inclusion in the National by the National Park Service	National Historic Preser Register and certify the	evation Act of 1966 (Public Law 89-665), I at it has been evaluated according to the
As the designated State Historic hereby nominate this property for criteria and procedures set forth by	Preservation Officer for the Por inclusion in the National by the National Park Service	National Historic Preser Register and certify the	rvation Act of 1966 (Public Law 89-665), I
As the designated State Historic hereby nominate this property for criteria and procedures set forth by STATE HISTORIC PRESERVATION O	Preservation Officer for the Por inclusion in the National by the National Park Service OFFICER SIGNATURE Cticut Historical (National Historic Preser Register and certify the Commission	evation Act of 1966 (Public Law 89-665), I at it has been evaluated according to the DATE 5/19/78
As the designated State Historic hereby nominate this property for criteria and procedures set forth the STATE HISTORIC PRESERVATION OF TITLE Director, Connetted the Connetted Research Connetted Research Connetted Research	Preservation Officer for the Por inclusion in the National by the National Park Service OFFICER SIGNATURE Cticut Historical (National Historic Preser Register and certify the Commission	DATE 5/19/78

Form No. 10-300a (Rev. 10-74)

UNITED STATES DEPARTMENT OF THE INTERIOR NATIONAL PARK SERVICE

FOR NPS USE ONLY

RECEIVED

MAY 24 1978

ดียั¥ ม.ศ. 1978

NATIONAL REGISTER OF HISTORIC PLACES INVENTORY -- NOMINATION FORM

DATE ENTERED

Older Bushnell House

CONTINUATION SHEET Significance ITEM NUMBER 8 PAGE 1

Such detailed recognition by Kelly enabnces the clearly visible architectural and historic significance of the house. The clearly visible construction characteristics set for in the Description have been damaged relatively little over the centuries by thoughtless alterations, a fortunate circumstance. Altogether, the Older Bushnell House occupies an important place in Connecticut's limited inventory of authentic seventeenth century structures.

- 1. J. Frederick Kelly, A.I.A., <u>Early Domestic Architecture of Connecticut</u>, New York: Dover Publications, Inc., 1963 (republication of work first published by Yale University Press, 1924), p. 26.
 - 2. Ibid., p. 8.
 - 3. <u>Ibid</u>., p. 25.
 - 4. Ibid., p. 30.
 - 5. Ibid., p. 75.

The Thomas Lee house in East Lyme, which was begun in 1664, is, in its first stage, a perfect illustration of this type of plan. From A, Figure 1, it will be seen that the plan of this house was originally that of a single room, facing south, with a great stone

chimney at the western end. It is probable that this chimney showed on the outside of the house for its entire height, as it does in the Norton house in Guilford to-day. (Plate I.) The stairs to the second floor were, at this stage, in the southwest corner, in front of the chimney stack. This plan of the Lee house in its first stage may be regarded as typical of the first or one-room period.

The Norton house in the town of Guilford (circa 1690), though essentially a house of one-room plan, indicates, by reason of its lean-to room at the rear, a slightly later development. (Figure 2.) Here, as in the Lee house originally, a tremendous stone chimney, exposed on the exterior, forms the entire west wall of the first story; and although the stairs are not in

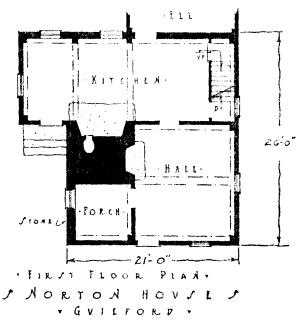


FIGURE 2.

front of the chimney, there is a space for them there. This house faces south, as did the free house originally.

A house of one-room plan, however, was but ill suited to the domestic usages of any except the smallest of families, living in the simplest possible manner; and additional space soon became necessary. It was obtained simply by adding another room, or unit of construc-

tion, on the opposite side of the chimney, which thus became enclosed. This change actually took place in the Lee house about 1690; so that the house then became of two-room plan, with a central chimney, in front of which was the "porch," containing the stairs to the second floor. (See B, Figure 1.) The framing of this second room is quite independent of the original hall, and, when built, was simply butted up against the original structure. It is, in fact, merely that of a single room; whereas that of the hall is the framing of a com-

the sale of the sa

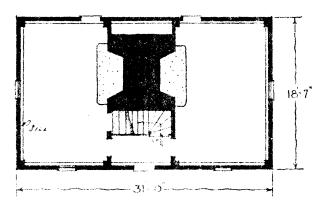
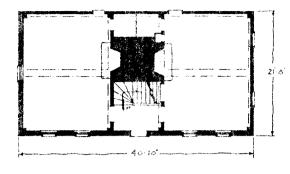


FIGURE 3.

FIGURE 3.

RECEIVED

NATIONA
REGISTER



JOLDER WILLIAMS HOYSE - WETHERSFIELD S FIGURE 4.

plete one-room house, inasmuch as it has a space for the stack, which the later room has not.

医复数性 计标识字 (1) 《

The house of two-room plan—it soon became established as a type—forms the second stage in the development of the Connecticut house plan. The older Bushnell house near Saybrook (1678-1679) and the older Williams house in Wethersfield (circa 1680), Figures 3 and 4, furnish us with typical examples of the period. It will be seen that in each the chimney occupies its central position behind the stair porch. Once

arrived at, this arrangement became firmly fixed, and the chimney stack became the center or pivotal point about which the plan revolved in its development. In both the older Bushnell and the older Williams houses a flight of steps leads down to the cellar from the hall. In each it is placed in front of the chimney and beneath the stairs to the second floor. In the Bushnell house the steps are of stone, enclosed on either side by masonry walls. Such an arrangement is always indicative of very early work. In both of these houses the cellar extends beneath only one room. The second-floor plan is, of course, identical with that

Room

FIRST FLOOR PLAN. CHIMNI J CLATRAL FIGURE 5.

of the first or ground floor. To meet the constantly increas-

ing demand for more room after the two-room plan had become firmly established as a type, the simple expedient of adding a lean-to across the rear of the house was resorted to; which addition resulted in the provision of three additional rooms on the first floor and a large attic on the second. (Figure 5.) This was accomplished by continuing the main house roof in back of the ridge down to the ceiling level of the first floor. (Figure 6.) The rafters of the new lean-to roof were usually a separate set from those of the main house roof, and were framed at their upper ends into the original rear

words, laid flatwise. The corners were generally framed together by means of a mortise-aud-tenon joint, such as that shown in Figure 24. Another and less common form of sill jointing is that illustrated in Figure 25.

The joists of the first floor spanned the width of each room, and as a rule their ends were framed into the sills and cellar girts. In a few houses, however, of very early date, the first-floor joists were built into the foundation walls, and the house sills laid over them. Lambert states, in his *History of the Colony of New Haven*, that "The ground

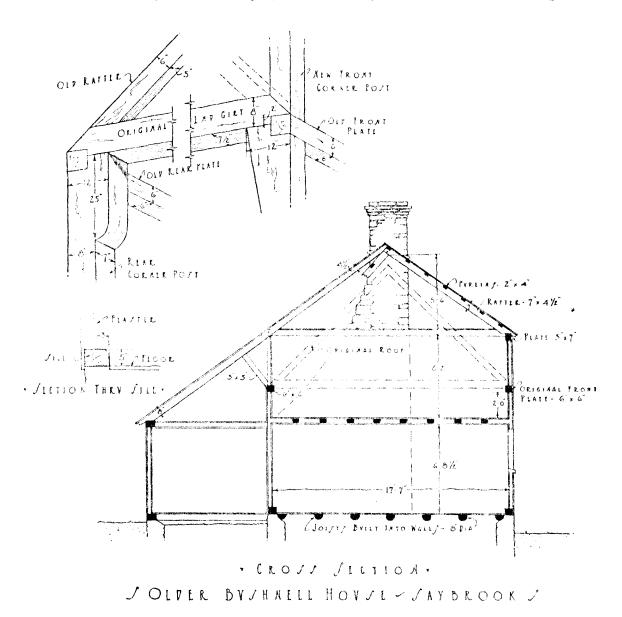


FIGURE 26.