

PROPERTY OF THE NATIONAL MAIN

1200 block of Kanawha Boulevard, East, NAME:

East End Historic District

LOCATION: Charleston, Kanawha County,

West Virginia

PHOTO CREDIT: James E. Harding APR 12 1977

DATE OF PHOTO: 1977

NEGATIVE FILED AT: West Virginia Antiquities

Commission, P.O. Box 630,

Morgantown, WV 26505 VIEW: Northwest and southwest (front) eleva-

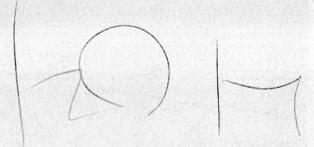
tions of 1208 Kanawha Boulevard, East (center) and 1210 Kanawha Boulevard,

East (right). Apartment building at 1 Morris Street is at extreme right.

DIRECTION: Looking east.

PHOTO NO .: 1 8 18

APP 20 1978





NAME: Kanawha Boulevard, East at Ruffner

Avenue, East End Historic District

LOCATION: Charleston, Kanawha County,

West Virginia

APR 1 2 1977

PHOTO CREDIT: James E. Harding

DATE OF PHOTO: 1977

NEGATIVE FILED AT: West Virginia Antiquities Commission, P.O. Box 630,

Morgantown, WV 26505

VIEW: Southwest (front) elevation of 1426

Kanawha Boulevard, East (left), northwest (front) and southwest elevations of 1500 Kanawha Boulevard, East (extreme right), and Ruffner Avenue residences (to left

of 1500 Kanawha Boulevard).

DIRECTION: Looking northeast

PHOTO NO .: 2 418





NAME: 1546 and 1550 Kanawha Boulevard, East,

East End Historic District

LOCATION: Charleston, Kanawha County,

West Virginia

PHOTO CREDIT: James E. Harding APR 1 2 1977

DATE OF PHOTO: 1977

NEGATIVE FILED AT: West Virginia Antiquities

Commission, P.O. Box 630,

Morgantown, WV 26505

VIEW: Southeast and southwest (front) elevations


of 1546 (high rise) and 1550 (to right

of 1546) Kanawha Boulevard, East.

DIRECTION: Looking north

PHOTO NO.: 3 918

APR 9 0 1978





NAME: 2300 block of Kanawha Boulevard, East,

East End Historic District

LOCATION: Charleston, Kanawha County,

West Virginia

PHOTO CREDIT: James E. Harding APR 1 2 1977

DATE OF PHOTO: 1977

NEGATIVE FILED AT: West Virginia Antiquities

Commission, P.O. Box 630,

Morgantown, WV 26505

VIEW: South (front) and west elevations of

(from left to right) 2300, 2306, 2308,

2310 and 2316 Kanawha Boulevard, East.

DIRECTION: Looking northeast

PHOTO NO .: 5 9 18



NAME: 2400 block of Kanawha Boulevard, East,

East End Historic District

LOCATION: Charleston, Kanawha County,

West Virginia

PHOTO CREDIT: James E. Harding APR 1 2 1077

DATE OF PHOTO: 1977

NEGATIVE FILED AT: West Virginia Antiquities

Commission, P.O. Box 630, Morgantown, WV 26505

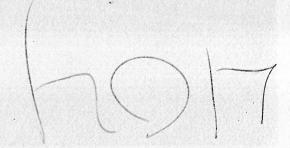
VIEW: South (front) and west elevations of

(from left to right) 2406, 2408, 2410

and 2412 Kanawha Boulevard, East.

DIRECTION: Looking northeast

PHOTO NO .: 6 8 18





NAME: 1300 block of Virginia Street, East,

East End Historic District

LOCATION: Charleston, Kanawha County,

West Virginia

APR 1 2 1977 PHOTO CREDIT: James E. Harding

DATE OF PHOTO: 1977

NEGATIVE FILED AT: West Virginia Antiquities

Commission, P.O. Box 630,

Morgantown, WV 26505

VIEW: Northwest and southwest (front) elevations

of 1306 Virginia Street, East (center)

and houses to its east.

DIRECTION: Looking east

PHOTO NO.: 7 , 18





NAME: 1300 block of Virginia Street, East,

East End Historic District

LOCATION: Charleston, Kanawha County

West Virginia

APR 1 2 1977

PHOTO CREDIT: James E. Harding

DATE OF PHOTO: 1977

NEGATIVE FILED AT: West Virginia Antiquities

Commission, P.O. Box 630,

Morgantown, WV 26505

VIEW: Northeast (front) and southeast elevations

of (from left to right) 1337, 1335, 1333

and 1331 Virginia Street, East.

DIRECTION: Looking northwest

PHOTO NO .: 8 4 18





NAME: 1500 block of Virginia Street, East

East End Historic District

LOCATION: Charleston, Kanawha County,

West Virginia

APR 1 2 1977

PHOTO CREDIT: James E. Harding

DATE OF PHOTO: 1977

NEGATIVE FILED AT: West Virginia Antiquities

Commission, P.O. Box 630, Morgantown, WV 26505

VIEW: Northeast (front) elevations of (from

left to right) 1507, 1505, 1503 and 1501

Virginia Street, East.

DIRECTION: Looking west

PHOTO NO.: 9 8 18





NAME: 1500 block of Virginia Street, East,

East End Historic District

LOCATION: Charleston, Kanawha County,

West Virginia

PHOTO CREDIT: James E. Harding APR 12 1977

DATE OF PHOTO: 1977.

NEGATIVE FILED AT: West Virginia Antiquities

Commission, P.O. Box 630,

Morgantown, WV 26505

VIEW: Southeast and southwest (front) eleva-

tions of 1580 Virginia Street, East

(at right) and houses to the west.

DIRECTION: Looking north

PHOTO NO.: 1148



NAME: 1600 block of Virginia Street, East,

East End Historic District

LOCATION: Charleston, Kanawha County,

West Virginia

PHOTO CREDIT: James E. Harding APR 1 2 1977

DATE OF PHOTO: 1977

NEGATIVE FILED AT: West Virginia Antiquities

Commission, P.O. Box 630,

Morgantown, WV 26505

VIEW: Southeast and southwest (front) eleva-

tions of 1600 (at left) and 1604

Virginia Street, East.

DIRECTION: Looking north

PHOTO NO.: 12 & 18

APR 20 19/8





NAME: 1400 block of Quarrier Street, East

End Historic District

LOCATION: Charleston, Kanawha County,

West Virginia

PHOTO CREDIT: James E. Harding APR 1 2 1977

DATE OF PHOTO: 1977

NEGATIVE FILED AT: West Virginia Antiquities

Commission, P.O. Box 630,

Morgantown, WV 26505

VIEW: Northeast (front) and southeast eleva-

tions of (from left to right) 1425, 1423

and 1421 Quarrier Street.

DIRECTION: Looking northwest

PHOTO NO.: 148 18





NAME: 1500 block of Quarrier Street, East

End Historic District

LOCATION: Charleston, Kanawha County,

West Virginia

PHOTO CREDIT: James E. Harding APR 12 1977

DATE OF PHOTO: 1977

NEGATIVE FILED AT: West Virginia Antiquities

Commission, P.O. Box 630,

Morgantown, WV 26505

VIEW: Northeast (front) and southeast eleva-

tions of (from left to right) 1511, 1509

and 1507 Quarrier Street.

DIRECTION: Looking west

PHOTO NO.: 15 818





NAME: 1500 block of Quarrier Street, East

End Historic District

LOCATION: Charleston, Kanawha County,

West Virginia

PHOTO CREDIT: James E. Harding APR 121977

DATE OF PHOTO: 1977

NEGATIVE FILED AT: West Virginia Antiquities

Commission, P.O. Box 630,

Morgantown, WV 26505

VIEW: Northeast (front) elevations of 1577

Quarrier Street (at left) and houses to

its west.

DIRECTION: Looking west,

PHOTO NO.: 16 618





NAME: 1600 block of Quarrier Street, East

End Historic District

LOCATION: Charleston, Kanawha County,

West Virginia

PHOTO CREDIT: James E. Harding APR 1 2 1977

DATE OF PHOTO: 1977

NEGATIVE FILED AT: West Virginia Antiquities

Commission, P.O. Box 630,

Morgantown, WV 26505

VIEW: Northeast (front) elevations of apartment

buildings from 1623 Quarrier Street (at

left) to its west.

DIRECTION: Looking west

PHOTO NO .: 17 8 18



NAME: 26 and 28 Bradford Street, East End

Historic District

LOCATION: Charleston, Kanawha County,

West Virginia

PHOTO CREDIT: James E. Harding APR 1 2 1977

DATE: OF PHOTO: 1977

NEGATIVE FILED AT: West Virginia Antiquities

Commission, P.O. Box 630,

Morgantown, WV 26505

VIEW: Northwest (front) and southwest eleva-

tions of 26 (at right) and 28 Bradford

Street.

DIRECTION: Looking east

PHOTO NO.: 18 318

